Queens Bus Network Redesign

Proposed Final Plan Addendum | December 2024



	Contents
Executive Summary	3
Addendum	10
Individual Route Profiles	29
Appendix	639



ontonte

0



Executive Summary

The Queens Bus Network Redesign represents a historic effort, bringing new and improved transit service to New York's largest borough. For the past five years, the MTA has worked iteratively to develop proposals that meet riders' needs, modernize service, and improve operations. The third and most recent vision for the bus network, the Proposed Final Plan, was released in December 2023. Following extensive public outreach, the network was further refined to create this Proposed Final Plan Addendum (Addendum). This Addendum reflects the wealth of community input the MTA received on the Proposed Final Plan and is the last report for the redesign initiative in Queens. Next, this Addendum will be presented to the MTA Board for a vote. Upon receiving approval, the MTA will begin the months-long process of implementing the Final Plan supported by a robust public education campaign.





The Queens Bus Network Redesign is informed by four key rider priorities:



Riders want the bus to arrive dependably and consistently



Riders want shorter travel times with less congestion



Riders are looking for improved connections to other transit lines, major destinations, and boroughs

Simplified Service:

Riders want the bus network to be easily understandable

Executive Summary



These priorities inform some of the key route improvements riders will see throughout the Proposed Final Plan Addendum:



The planning process has taken the project team across Queens to listen to the diverse array of stakeholders that depend on bus service. Throughout 2023 and 2024, the MTA completed over 70 events to talk to stakeholders and riders about the Proposed Final Plan. This feedback helped give our planning team a better understanding of where the plan met riders' needs, and where the proposals needed revisions. This Proposed Final Plan Addendum directly responds to several key pieces of feedback the team heard.

Some highlights from the Addendum include:

Changes on Lefferts Blvd

Restored the existing **Q10** local branch as a Rush route, giving South Ozone Park riders a familiar travel path with faster rail connections

Q80 Limited replaces **Q10** limited branch with NEW overnight service on the length of Lefferts Blvd

Revised routings for Long Island City, Roosevelt Island, and Astoria

Q102 restored with more direct routing to Queens Plaza

Q100 restored with revised stops on 20 Av

Extensions in The Rockaways

Introduced a limited number of Q22 trips to Bayswater

Edgemere extension of Q52 SBS to Beach 50 St

Revised routings in Northeast Queens

NEW Q74 linking Forest Hills to Queens College and Queensborough Community College

Restored and extended Q31 service along Bell Blvd

Restored Q20 connection from 20 Av to Flushing

Updated Express bus routes

Queens-bound QM11 routing streamlined through Forest Hills

Restored QM12 and QM42 service along Metropolitan Av

To learn more about how public feedback was incorporated in the Addendum, check out the Comments by Route table in Appendix A.

The Addendum network

The Addendum network includes 94 local and 30 express routes, including four new local routes: the **Q74**, **Q80**, **Q89**, and **Q90**. These routes are complemented by three restored existing routes, the **Q100**, **Q102**, and **Q113**. The proposals for the **Q62** and **Q105** have been withdrawn due to public feedback, and the **Q68** planning process has been shifted to the Brooklyn Bus Network Redesign. Alongside these changes, the planning team updated some bus stops, routings, and schedules in response to feedback. Check out your specific route profiles in this report and test out your trip on the Future Trip Planner at <u>futuretrips.mta.info</u>.

Equity-informed approach

The planning process has been informed by equity from the start of the project. The MTA's team extensively studied demographic characteristics and equity areas of concentrated need in the Existing Conditions Report. The MTA's approach to equity expands beyond the federal requirements of Title VI of the Civil Rights Act of 1964 (Title VI), examining a broader set of socioeconomic indicators.

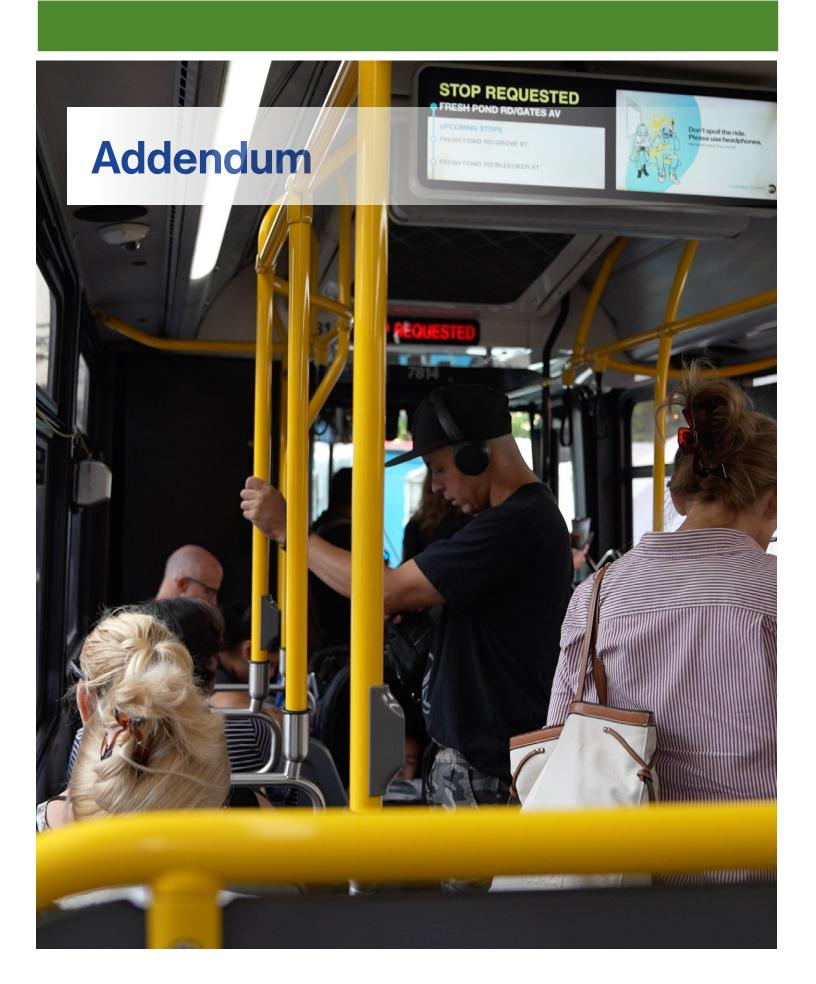
In tandem with rigorous data analysis, the project team has been out in communities learning about how transit can better meet riders' needs, particularly focusing on communities far from the subway system. This has led to the development of this Proposed Final Plan Addendum that holistically works to mitigate adverse impacts and invest in service in areas with greater need. The MTA will release an equity analysis of the Proposed Final Plan Addendum following this report.

Next steps

Following an affirmative MTA Board vote, the project team will implement the Queens Bus Network Redesign. Implementation will occur in two phases in 2025. These changes will coincide with the MTA's regular seasonal bus schedule updates. Bus stop and routing changes to Brooklyn interborough routes, except the **Q7**, **Q35**, and **Q112**, will occur later with the Brooklyn Bus Network Redesign. Review the latest updates on the Brooklyn Bus Network Redesign and get involved. Specific details regarding phasing will be released soon on the Queens Bus Network Redesign project webpage.

Queens riders deserve a modern, reliable, and efficient bus system. The MTA's extensive fiveyear planning process has worked to balance equity considerations, stakeholder feedback, and operational needs to produce a comprehensive vision for the Queens bus network. The redesign delivers a modernized bus system and lays a solid foundation for future expansion and investment.

The progress made over the past 5 years of work would not have been possible without the robust involvement of the Queens public. Thank you to everyone who has contributed their time to share their transit experiences and raise awareness of this project. The team looks forward to seeing you out on the bus!





At the launch of the Queens Bus Network Redesign in April 2019, the MTA set forth a bold intention to take a fresh look at the World's Borough, its people, their travel needs, and what can be done to improve bus service. The Queens bus network has not substantially changed in several decades, leading to declines in ridership, bus speeds, and reliability. Over those same decades, riders' needs have changed dramatically. The Queens Bus Network Redesign aims to meet those needs.

Many of the issues identified in 2019 remain the same today. Buses are still slow and unreliable, congestion continues to cost New Yorkers countless hours and dollars each day, and the network with its many variants is still confusing to new and returning riders. Queens bus riders continue to advocate for faster, more reliable, and simplified service with better connections.

The Queens Bus Network Redesign has followed an extensive planning and outreach process to understand rider needs down to the stop level. Each step along the way is detailed below and all reports are available on the <u>project page</u>:

Existing Conditions Report (September 2019): This report used customer surveys and data to establish an important baseline of the borough's demographics and transit needs.

Draft Plan (December 2019): The Draft Plan presented an entirely new model for the Queens bus network. Feedback from outreach conducted in the first quarter of 2020 made it clear to the project team that these proposals departed too far from existing service for riders and other stakeholders. Although this plan was withdrawn in 2021, the wealth of community feedback was used in developing future proposals.

<u>New Draft Plan (March 2022)</u>: The New Draft Plan was added to the project phasing and marked the restart of outreach after the COVID-19 Pandemic-related pause. This report incorporated public input to propose an improved yet more familiar network.

Proposed Final Plan (December 2023): The Proposed Final Plan revised the New Draft Plan based on public feedback and included full schedules.

Proposed Final Plan Addendum (December 2024): The Addendum further refines the network to meet customer and community needs emphasized during Proposed Final Plan outreach.

Future Milestones

MTA Board Vote: Finalizes the plan to move forward with implementation.

Implementation: To occur in two phases as part of seasonal updates to the network with broad public education and outreach.

Equity-informed approach

The Queens Bus Network Redesign has worked to improve transit equity throughout the planning process. The planning team has focused improvements on the most transit-dependent communities, looking at Equity Areas to inform planning decisions. Equity Areas, defined as locations where vulnerable and historically disadvantaged populations reside, are determined by combining Title VI areas and Areas of Concentrated Need within the MTA service area. Title VI areas are characterized by a high concentration of low-income or minority populations specific to each MTA operator's service area. Areas of Concentrated Need, on the other hand, are identified using a broader set of socioeconomic indicators, including poverty level, education, language proficiency, vehicle ownership, commute time, race, age, and population with a disability.

These metrics go beyond the statutory requirements of our current federal mandate, Title VI, by incorporating several additional data points. The Existing Conditions Report, published in 2019, established an important baseline for many of the above metrics (income level, minority population, age, disability, vehicle ownership). These demographic analyses were instrumental in developing the proposals in the New Draft Plan and Proposed Final Plan. Each iteration of proposals has worked to equitably distribute the resource reallocations and investment Redesign will bring to the bus network. This and all previous reports are available on the project website.

The Queens Bus Network Redesign Team is excited to fill network gaps and bring new service to historically under-resourced communities. The new **Q51** Linden Boulevard route will connect Cambria Heights and South Jamaica to Ozone Park and create a new connection to the A train. In Flushing, the new **Q98** will provide a faster trip to Ridgewood and Bushwick. Riders on Merrick Blvd routes far from Jamaica will see faster, simpler service to key destinations on the **Q5**, **Q85**, **Q86**, **Q87**, and **Q89**.

Equity-informed approach continued

Bus stop changes were carefully considered using data, field visits, and stakeholder input. The planning team holistically examined the surrounding land use and accessibility for each bus stop, taking into consideration key community destinations. This includes stops serving senior centers, hospitals, libraries, community centers, and other important neighborhood sites. Reducing the number of stops speeds up trips for everyone and improves reliability, making the bus a more attractive transportation option.

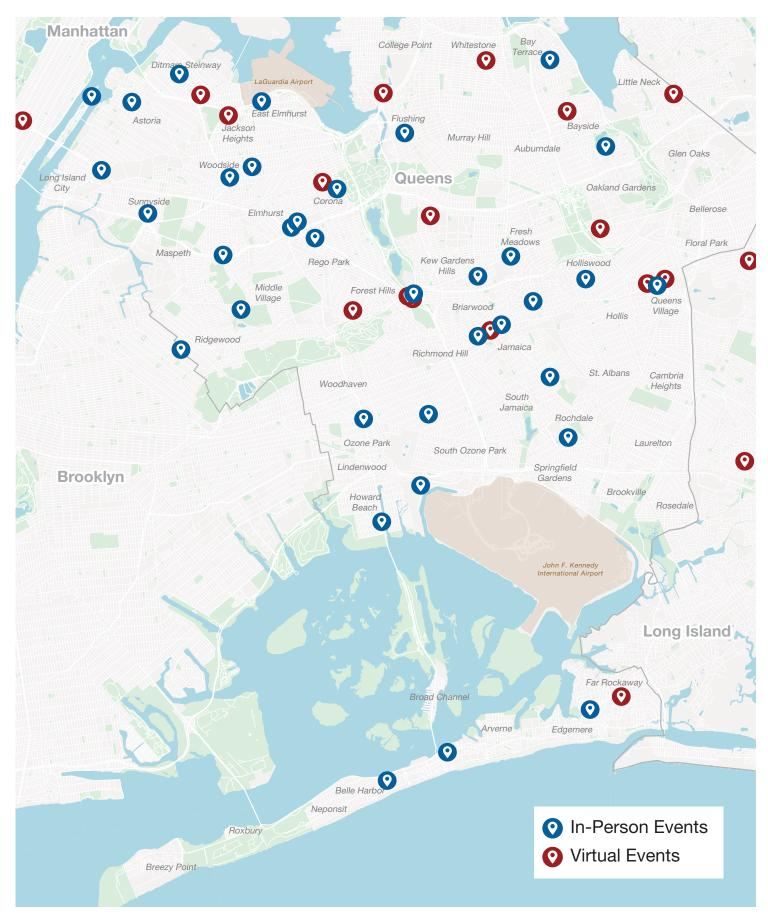
Since launching the project in 2019, the team has met with riders at key transit hubs and community meeting spaces to learn more about their transit needs. This includes nearly 70 pop-up events across the transit system and on the street; two dozen workshops; and over 20 open houses hosted at local schools, libraries, parks, Open Streets, and community centers. Many of these events included multilingual support while others offered accommodations upon advanced request. The team also collaborated extensively with the MTA's Mobile Sales vans to reach riders who have a difficult time reaching the subway, need individual assistance, or may not travel at peak times. The feedback from these events was invaluable in understanding the transportation needs of Queens bus riders, particularly in equity areas.


Following the release of this report, the MTA will also publish an equity analysis of the Proposed Final Plan Addendum detailing the distribution of benefits and burdens under this plan per the MTA's internal metrics identified above. In advance of the MTA Board vote, the MTA will conduct a full Title VI Service Change Analysis of the redesigned bus network to ensure compliance with federal law.

Who we talked to and how we responded



Throughout the winter and spring of 2024, the project team spoke at Community Board meetings, hosted open houses, held a public hearing, and met riders at hubs across the system to discuss the changes presented in the Proposed Final Plan. The map on the following page shows outreach locations, including both in-person and virtual events.







The MTA promoted the Proposed Final Plan throughout the bus and subway system with advertisements onboard buses and in Queens subway stations. The project team worked to distribute thousands of pamphlets at dozens of key locations across the bus system at peak times. Pop-up events were advertised at 42 high-ridership bus stops across the borough and on the project webpage in multiple languages. Open houses were advertised through elected officials' offices, posters and digital advertisements on buses, and the project webpage. Promotional materials included translations into Spanish, Mandarin, Bengali, and Korean, and many outreach events included language support.

On July 24, 2024, the MTA hosted a public hearing to gather final comments from riders about the changes outlined in the Proposed Final Plan. The public hearing is part of a standard procedure for major service changes. To advertise for the hearing, the MTA conducted a community involvement and public information effort to encourage rider comment. Paid advertisements were published in the Daily News, El Diario, Amsterdam News, Korea Daily NY, Haiti Liberte, Queens Courier, Queens Chronicle, Queens Gazette, Queens Times Ledger, Russkaya Reklama, Weekly Bangalee, and the World Journal. The combined distribution of these publications is nearly 500,000 copies, exclusive of the additional reach of the nine publications that offer free online e-editions.

The hearing was also advertised across the MTA's public information channels using multiple press releases, multilingual digital screens in the subway system and on buses, and multilingual posters on buses. Notice of the hearing was posted on the MTA website in English, Bengali, Simplified Chinese, Haitian Creole, Korean, Russian, and Spanish. <u>Check out the full recording of the public hearing online</u>. All written and oral testimony from the hearing will be submitted to the MTA Board with the Staff Summary package.

Results

These outreach efforts reaped significant results for the project team. By the close of the public comment period on July 26, 2024, MTA feedback channels had received over 3,000 comments. The team used these comments to inform the changes detailed in the Addendum. To learn about the major comment themes by route and how the team worked to address them, check out the table in Appendix A.





Some key changes made in the Addendum in response to public feedback include

Revised service in South Ozone Park

Restored the **Q10** local branch as the **Q10 Rush**, providing faster service to community-preferred rail connections at Liberty Av, Jamaica Av, and Kew Gardens

Q10 Limited branch renamed Q80 Limited with new 24/7 service

Q9 and Q37 returned to existing southern terminals

Extended and revised service in the Rockaways

Added limited number of extended Q22 trips to Bayswater

Q52 SBS extended further east in Edgemere

Q113 Jamaica-Far Rockaway limited-stop service restored

Revised routings in Roosevelt Island, Astoria, and Long Island City

Q102 restored with improved routing to Queens Plaza

Q100 restored with revised stops along 20 Av

Updated routings in Bayside and College Point


Restored and extended **Q31** service along Bell Blvd **Q20** now connects College Point to Flushing via 20 Av (existing **Q20**A routing) **Q76** now serves the length of 14 Av

New connections for Northeast Queens educational institutions

Restored Q30 Rush weekend and overnight service between Little Neck and Jamaica

New **Q74 Limited** connects Queens College and Queensborough Community College to Forest Hills via Horace Harding Expwy and Jewel Av

Q75 Rush now connects Queensborough Community College to Jamaica



Results continued

The MTA has a mandate of fiscal responsibility. Each change to the bus network has been extensively considered from a bus fleet and budgetary perspective, requiring challenging decisions. Therefore, the MTA cannot implement some popular proposals with this project due to resource constraints. However, the MTA will continue to investigate the following proposals for possible future implementation, noting service alternatives:

Q44 SBS extension to Fordham Plaza

New Draft Plan proposal withdrawn

This trip is possible with a transfer to the **Bx9** at E 180 St/Boston Rd

Q51 extension to Gateway Center

Service between Queens and Gateway Center will continue to be provided by the Q8

Changes to the **Q8** in Brooklyn will be explored as part of the Brooklyn Bus Network Redesign

Q52 SBS extension to Far Rockaway

Edgemere extension to Beach 50 St to be implemented with OMNY-only stop

This trip is possible with a transfer to the Q22 or the A train

Q78 Bell-Springfield Blvds

New Draft Plan proposal withdrawn

Sections of Bell and Springfield Blvds will be served by the Q13, Q31, Q27, and Q77

Q103 extension through the Queens-Midtown Tunnel

Community request

This trip is possible with a transfer to the 7 train



NYC DOT Queens Bus Priority Corridors

The New York City Department of Transportation NYC DOT is working to improving transit service across Queens with bus priority treatments. Since the Proposed Final Plan, NYC DOT began outreach for Hillside Av and Grand Av/Grand St Bus Service Improvements and provided an update on Woodhaven Boulevard capital projects to project area community boards. Be on the lookout for opportunities to comment in your community and check out NYC DOT's Better Buses webpage for more information at <u>nyc.gov/BRT</u>.

The Addendum Network

Local network

The Proposed Final Plan Addendum includes the four route types detailed in the Proposed Final Plan: Local, Rush, Limited, and Select Bus Service (**SBS**). <u>To learn more, please check out the the Proposed Final Plan</u>. Queens Bus Network Redesign is now proposing a total of 94 local bus routes. High-resolution versions of the system maps are available on the <u>project webpage</u>.

The Addendum adds four more new routes to the network:

Q74 Limited connecting Queens College and Queensborough Community College to Forest Hills

Q80 Limited providing more frequent service along the path of the existing Q10 Limited

Q89 Rush providing service along the path of the existing Q85 Green Acres branch

Q90 Limited connecting Flushing to LaGuardia Airport via Willets Point

Some existing routes are restored:

Q100 Limited from Rikers Island to Long Island City with revised stops on 20 Av

Q113 Limited from Jamaica to Far Rockaway with revised stops along Guy R Brewer Blvd

The plan also withdraws some proposals, including the Q62 and Q105, due to public feedback

The MTA will continue to work on the proposed Q68 in the Brooklyn Bus Network Redesign

Addendum Network continued

Express network

There are minimal changes to the express bus network published in the Proposed Final Plan. The Addendum restores **QM12/QM42** service along Metropolitan Av and **QM68** service along Francis Lewis Blvd due to public feedback. The **QM11** Queens-bound routing was revised in response to operational challenges and public feedback.

For more details on Addendum changes to the bus network, check out the individual route profiles in the following section. To learn how the planning team incorporated public feedback by route, see Appendix A..

Changes outside Queens

The only bus routing and stop changes in Brooklyn being implemented with this project are the **Q7** and **Q112** in East New York and along Flatbush Av on the **Q35**. All other changes to bus stops and routings on "**Q**" routes in Brooklyn will not be implemented with Queens Redesign. Changes to the "**Q**" routes in Brooklyn and "**B**" routes in Queens (except for the **B57** and **B62**) will be explored further in the Brooklyn Bus Network Redesign.

Manhattan changes to "Q" and "QM" routes will be implemented with Queens Redesign.

There are no changes to bus routings or stops in the Bronx.

Nassau County changes "Q" and "QM" routes will be implemented with Queens Redesign.



Brooklyn:

B24: No changes at this time

- B32: No changes at this time
- **B57**: Stop changes in Queens
- B62: Realignment and extension in Queens, frequency increase
- Q7: Routing and stop changes in Queens and Brooklyn
- **Q8**: Stop changes in Queens
- Q24: Routing and stop changes in Queens
- Q35: Routing and stop changes in Queens; stop changes in Brooklyn
- Q54: Stop changes in Queens
- Q56: Stop changes in Queens
- Q59: Stop changes in Queens
- Q112: Routing and stop changes in Queens and Brooklyn

Manhattan:

M60 SBS: No changes

- Q32: Stop changes in Manhattan; routing and stop changes in Queens
- Q60: Routing and stop changes in Queens
- Q101: Routing and stop changes in Queens and Manhattan
- Q102: Routing and stop changes in Queens and Manhattan (Roosevelt Island)
- All changes to "QM" express routes are being implemented in both Queens and Manhattan

Bronx:

Q44 SBS: No changesQ50: Stop changes in QueensQ100: Routing and stop changes in Queens


The Addendum network continued

Nassau County:

- Q5: Routing and stop changes in Queens and Nassau
- Q36: Routing and stop changes in Queens; stop changes in Nassau
- Q46: Routing and stop changes in Queens
- Q85: Routing and stop changes in Queens and Nassau
- Q87: Routing and stop changes in Queens and Nassau
- Q89: Routing and stop changes in Queens and Nassau
- Q110: Routing and stop changes in Queens and Nassau
- Q111: Routing and stop changes in Queens
- Q113: Routing and stop changes in Queens
- Q114: Routing and stop changes in Queens; stop changes in Nassau
- QM6: Stop changes in Queens
- QM36: Stop changes in Queens

QM64: Routing and stop changes in Manhattan, Queens, and Nassau





Next steps

Town Hall

The project team will hold a Virtual Town Hall in 2025 to answer rider questions about the Proposed Final Plan Addendum. Check the project webpage for information about question submission and video streaming.

Equity Analysis

The MTA will publish an equity analysis of the Proposed Final Plan Addendum detailing the distribution of benefits and burdens under this plan per the MTA's internal metrics.

Title VI Service Change Analysis

Following the release of the Proposed Final Plan Addendum, the MTA will conduct a Title VI Service Change Analysis to ensure compliance with federal law.

MTA Board Vote

The Queens Bus Network Redesign Team will present these proposals to the MTA Board for approval. The Board-approved package constitutes the Final Plan for Implementation.



Implementation

The MTA will implement the Queens Bus Network Redesign in phases, split across two regular seasonal schedule changes. Details on the routes included in each phase will be made available in the coming months on the <u>project webpage</u>.

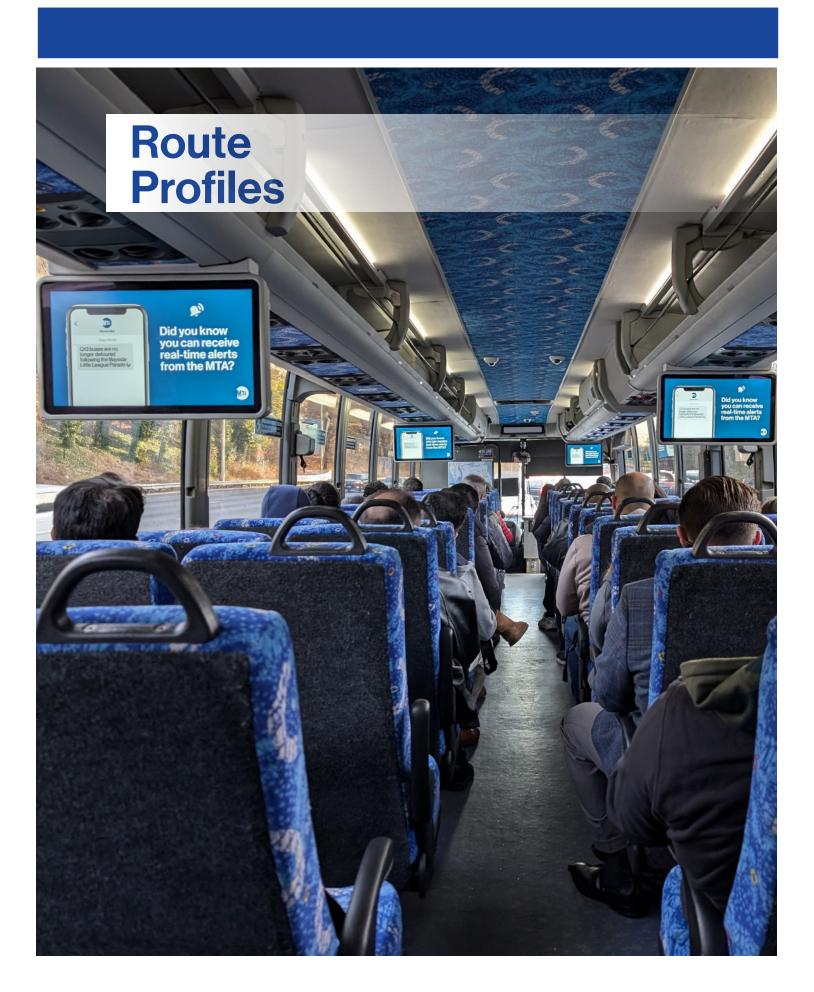
Before implementation, the MTA will conduct a broad outreach campaign to educate riders about the changes to the bus system. The campaign will involve many of the same methods previously used to raise awareness of this plan, including pop-up events in addition to multilingual digital and print advertisements across the system. Alongside each phase of implementation, the MTA will have Customer Ambassadors at key bus stops across Queens to connect with and inform riders of the changes.

Interborough Network and Brooklyn Bus Network Redesign

Bus stops and routings in Brooklyn will not change with the Queens Bus Network Redesign, except for the **Q7/Q112** in East New York and minor stop changes on the **Q35**. Some interborough routes will experience schedule changes in this project. Refer to specific route profiles for details on service frequencies and spans.

Most changes to bus stops and routings for "**Q**" routes in Brooklyn and "**B**" routes in Queens will be discussed in the Brooklyn Bus Network Redesign. Check the <u>project webpage</u> for the latest information.







Q1

Hillside Avenue

Service between Bellerose and Jamaica

PROPOSED ROUTE SUMMARY

The Q1 will be extended west along Hillside Av, providing all-day frequent service between Jamaica and Bellerose. The existing Springfield Blvd branch will be eliminated and replaced with the Q36.

What's changed since the Proposed Final Plan?

 (\mathbf{D})

Some Q1 trips will only run between Hillside Av/Springfield Blvd and Jamaica

EXISTING ROUTES

Q1

PROPOSED CONNECTIONS

Q2, Q3, Q6, Q8, Q9, Q17, Q20, Q24, Q25, Q27, Q30, Q31, Q36, Q40, Q41, Q43, Q44-SBS, Q54, Q56, Q60, Q65, Q75, Q76, Q77, Q82, Q83, Q88, Q110, Q111, Q112, Q113, Q114, Q115

AVERAGE STOP SPACING

Existing: 757 ft

Proposed: 1,453 ft

PROPOSED FREQUENCIES* AND HOURS OF OPERATION

	Service Span	Overnight	Early Morning	AM Peak	Midday	PM Peak	Evening	Late Evening
WEEKDAY		12 am - 4 am	4 am - 6 am	6 am - 9 am	9 am - 3 pm	3 pm - 7 pm	7 pm - 9 pm	9 pm - 12 am
Existing	24 hours	48	24	9	15	10	11	18
Proposed	24 hours	40	15	8	10	8	10	16
SATURDAY								
Existing	24 hours	48	30	15	15	15	17	20
Proposed	24 hours	40	30	14	11	11	12	18
SUNDAY						-	-	-
Existing	24 hours	48	40	20	20	18	20	23
Proposed	24 hours	40	24	16	15	15	15	23

*Frequencies indicate how often the bus arrives on average in the peak direction in minutes.

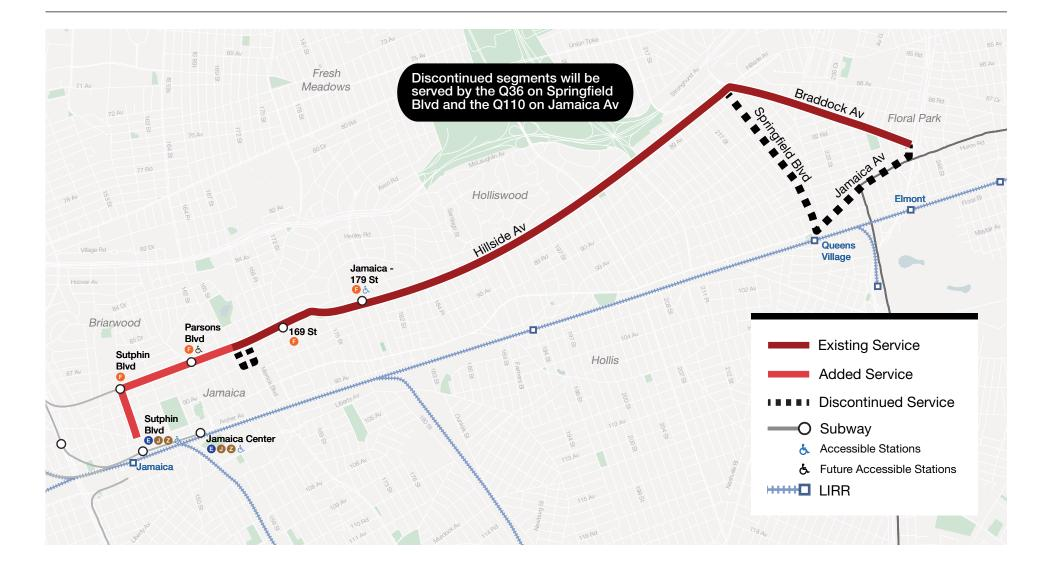
no change added service reduced service

Existing and proposed Q1 frequencies reflect service levels on only the Hillside Av segment of the route.

Queens Bus Network Redesign

LIMITED

O1 Hillside Avenue Service between Bellerose and Jamaica



Q1 Hillside Avenue

EASTBOUND to Bellerose

On	Street/At Street	Proposal Note	Connections
1	Sutphin Blvd/Jamaica Av	Added at existing bus stop	E 0 2 , Q6, Q8, Q9, Q20, Q24, Q30, Q31, Q40, Q41, Q44- SBS, Q54, Q56, Q60, Q75
2	Sutphin Blvd/Hillside Av	Added at existing bus stop	[],Q40,Q44-SBS
3	Hillside Av/Parsons Blvd	Added at existing bus stop	(3 , Q24, Q25, Q43, Q65, Q83, Q110, Q112
4	Hillside Av/163 St	Added at existing bus stop	Q65, QM68
5	Hillside Av/168 Pl	Кеер	() , Q2, Q3, Q30, Q31, Q43, Q75, Q76, Q77, QM68
6	Hillside Av/171 St	Кеер	Q2, Q30, Q31, Q36, Q43, Q75, Q77, Q82, QM68
	Hillside Av/175 St	Removed to improve speed & reliability	
7	Hillside Av/179 St	Added at existing bus stop	(2), Q3, Q17, Q36, Q43, Q76, Q77, Q82, QM68
	Hillside Av/180 St	Removed to improve speed & reliability	
	Hillside Av/182 Pl	Removed to improve speed & reliability	
8	Hillside Av/184 St	Кеер	Q2, Q3, Q76, QM68
	Hillside Av/187 Pl	Removed to improve speed & reliability	
9	Hillside Av/189 St	Кеер	Q2, Q3, Q17, Q76, Q77, Q82, QM68
	Hillside Av/191 St	Removed to improve speed & reliability	
10	Hillside Av/193 St	Кеер	Q76
	Hillside Av/195 Pl	Removed to improve speed & reliability	
11	Hillside Av/199 St	Кеер	Q76, QM68
	Hillside Av/202 St	Removed to improve speed & reliability	
12	Hillside Av/205 St	Кеер	Q43, Q76, Q77, Q82, QM68
	Hillside Av/207 St	Removed to improve speed & reliability	
	Hillside Av/210 St	Removed to improve speed & reliability	
13	Hillside Av/212 St	Кеер	
	Hillside Av/214 St	Removed to improve speed & reliability	
14	Hillside Av/215 Pl	Кеер	
	Hillside Av/218 St	Removed to improve speed & reliability	
15	Hillside Av/Springfield Blvd	Кеер	Q27,Q88
	Springfield Blvd/89 Av	Removed due to new routing	
	Springfield Blvd/90 Av	Removed due to new routing	
	Springfield Blvd/91Av	Removed due to new routing	
	Springfield Blvd/92 Av	Removed due to new routing	
	Springfield Blvd/93 Av	Removed due to new routing	
	Springfield Blvd/94 Av	Removed due to new routing	

EASTBOUND to Bellerose

On	Street/At Street	Proposal Note	Connections		
	Springfield Blvd/94 Dr	Removed due to new routing			
	Springfield Blvd/Jamaica Av	Removed due to new routing			
	Amboy Ln/Springfield Blvd	Removed due to new routing			
16	Braddock Av/89 Av	Кеер	Q27, Q36, Q43, Q88, QM68		
	Braddock Av/221 Pl	Removed to improve speed & reliability			
	Braddock Av/90 Av	Removed to improve speed & reliability			
17	Braddock Av/Winchester Blvd	Кеер			
	Braddock Av/222 St	Removed to improve speed & reliability			
18	Braddock Av/224 St	Кеер			
	Braddock Av/92 Av	Removed to improve speed & reliability			
	Braddock Av/92 Rd	Removed to improve speed & reliability			
19	Braddock Av/240 St	Кеер			
	Braddock Av/242 St	Removed to improve speed & reliability			
20	Braddock Av/Cross Island Pkwy	Кеер	Q36, Q110		

WESTBOUND to Jamaica

1	Braddock Av/Cross Island Pkwy	Кеер	Q36,Q110
	Braddock Av/242 St	Removed to improve speed & reliability	
2	Braddock Av/240 St	Кеер	
	Braddock Av/238 St	Removed to improve speed & reliability	
3	Braddock Axv/Lyman St	Кеер	
	Braddock Av/Ransom St	Removed to improve speed & reliability	
4	Braddock Av/Winchester Blvd	Кеер	
	Braddock Av/Billings St	Removed to improve speed & reliability	
5	Braddock Av/221 Pl	Кеер	Q43
	Amboy Ln/Springfield Blvd	Removed due to new routing	
	Springfield Blvd/Jamaica Av	Removed due to new routing	
	Springfield Blvd/94 Dr	Removed due to new routing	
	Springfield Blvd/94 Av	Removed due to new routing	
	Springfield Blvd/93 Av	Removed due to new routing	
	Springfield Blvd/92 Av	Removed due to new routing	
	Springfield Blvd/91Av	Removed due to new routing	
	Springfield Blvd/90 Av	Removed due to new routing	
	Springfield Blvd/89 Av	Removed due to new routing	
6	Hillside Av/Springfield Blvd	Кеер	Q27,Q88
	Hillside Av/218 St	Removed to improve speed & reliability	
7	Hillside Av/215 Pl	Кеер	
	Hillside Av/214 St	Removed to improve speed & reliability	
8	Hillside Av/212 St	Кеер	Q82,QM68
	Hillside Av/211 St	Removed to improve speed & reliability	
	Hillside Av/209 St	Removed to improve speed & reliability	

Queens Bus Network Redesign

WESTBOUND to Jamaica

On	Street/At Street	Proposal Note	Connections		
9	Hillside Av/Francis Lewis Blvd	Кеер	Q43, Q76, QM68		
	Hillside Av/202 St	Removed to improve speed & reliability			
10	Hillside Av/198 St	Кеер			
11	Hillside Av/193 St	Кеер			
	Hillside Av/191 St	Removed to improve speed & reliability			
12	Hillside Av/188 St	Кеер	Q2, Q3, Q17, QM68		
	Hillside Av/187 St	Removed to improve speed & reliability			
13	Hilldside Av/Chelsea St	New stop location	Q77,Q82		
	Hillside Av/Dalny Rd	Removed to improve speed & reliability			
	Hillside Av/Avon St	Removed to improve speed & reliability			
14	Hillside Av/179 Pl	Кеер	P. Q17, Q36, Q43, Q76, Q77, Q82, QM68		
	Hillside Av/Edgerton Blvd	Removed to improve speed & reliability			
15	Hillside Av/172 St	Кеер			
16	Hillside Av/169 St	Кеер	P. Q2, Q3, Q36, Q76, Q77, Q82		
	165 St/165 St Terminal	Removed due to new routing			
17	Hillside Av/164 St	Added at existing bus stop	Q65, QM68		
18	Hillside Av/Parsons Blvd	Added at existing bus stop	Q24, Q25, Q65, Q83, Q110, Q111, Q112, Q113, Q114, Q115		
19	Sutphin Blvd/Hillside Av	Added at existing bus stop	€,Q40,Q44-SBS		
20	Sutphin Blvd/Jamaica Av	Added at existing bus stop	 Q2, Q6, Q8, Q9, Q20, Q24, Q30, Q31, Q41, Q44-SBS, Q54, Q56, Q60, Q75 		



Q2

Hollis Avenue

Service between Belmont Park and Jamaica

PROPOSED ROUTE SUMMARY

The Q2 will maintain its existing routing between Belmont Park and Jamaica. The route will have limited-stop Rush service along 188 St, 187 Pl, and Hillside Av. The Q3 will provide local service along 187 Pl and 188 St. The Q1, Q3, and Q76 will provide local service on Hillside Av.

What's changed since the Proposed Final Plan?

Minor stop balancing

EXISTING ROUTES

Q2

PROPOSED CONNECTIONS

6

LIRR

Q1, Q3, Q6, Q8, Q9, Q17, Q27, Q30, Q31, Q36, Q41, Q43, Q54, Q56, Q75, Q76, Q77, Q82, Q110

AVERAGE STOP SPACING

Existing:709 ft

Proposed: 899 ft

PROPOSED FREQUENCIES* AND HOURS OF OPERATION

	Service Span	Overnight	Early Morning	AM Peak	Midday	PM Peak	Evening	Late Evening
WEEKDAY		12 am - 4 am	4 am - 6 am	6 am - 9 am	9 am - 3 pm	3 pm - 7 pm	7 pm - 9 pm	9 pm - 12 am
Existing	24 hours	40	17	7	13	8	11	15
Proposed	24 hours	40	17	7	12	9	11	15
SATURDAY								
Existing	24 hours	40	30	18	13	12	13	15
Proposed	24 hours	40	30	18	13	12	13	15
SUNDAY								
Existing	24 hours	40	30	30	18	15	17	26
Proposed	24 hours	40	30	30	18	15	17	26

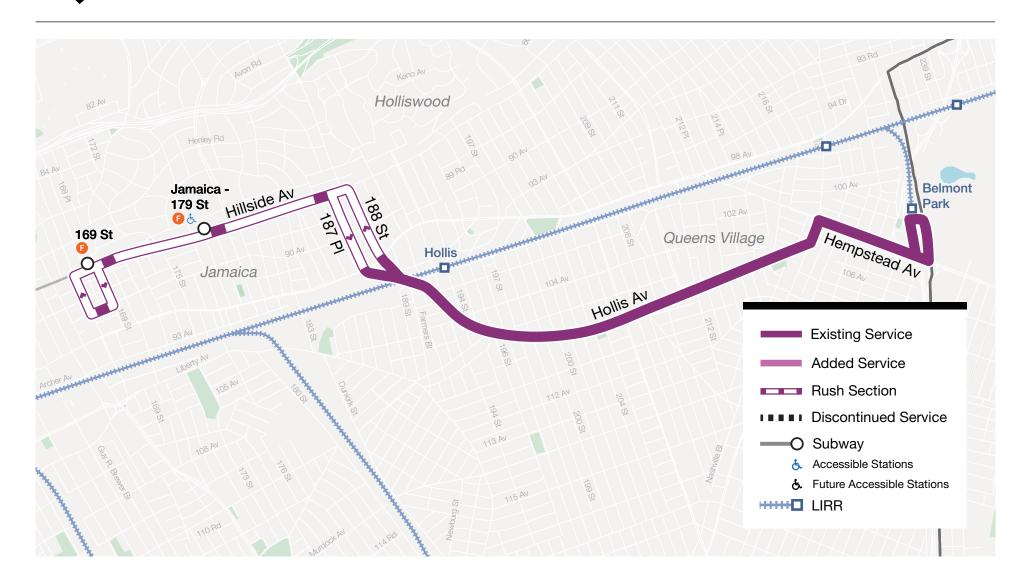
*Frequencies indicate how often the bus arrives on average in the peak direction in minutes.

no change added service reduced service



Hollis Avenue Q2

Service between Belmont Park and Jamaica



Q2 Hollis Avenue

EASTBOUND to Belmont Park

On	Street/At Street	Proposal Note	Connections
	165 St/Terminal	Removed due to new routing	
1	168 St/Terminal N	Newstoplocation	Q6, Q8, Q9, Q17, Q30, Q31, Q41, Q75, Q110
	165 St/Hillside Av	Removed to provide nonstop "Rush" service	
2	Hillside Av/169 St	Кеер	[5], Q1, Q17, Q30, Q31, Q36, Q43, Q75, Q76, Q77, Q82
	Hillside Av/171St	Removed to provide nonstop "Rush" service	
	Hillside Av/175 St	Removed to provide nonstop "Rush" service	
3	Hillside Av/179 St	Кеер	(3 , Q3, Q17, Q36, Q43, Q76, Q77, Q82, QM68
	Hillside Av/182 Pl	Removed to provide nonstop "Rush" service	
	Hillside Av/184 St	Removed to provide nonstop "Rush" service	
4	Hillside Av/187 St	Кеер	Q1, Q17, Q36, Q43, Q77, Q82
	187 PI/90 Av	Removed to provide nonstop "Rush" service	
5	187 Pl/Jamaica Av	Кеер	Q110
	Hollis Av/190 St	Removed to improve speed & reliability	
6	Hollis Av/191 St	Кеер	LIRR,Q3
	Hollis Av/102 Av	Removed to improve speed & reliability	
7	Hollis Av/104 Av	Кеер	
8	Hollis Av/109 Av	Кеер	
9	Hollis Av/198 St	Кеер	
10	Hollis Av/201St	Кеер	
11	Hollis Av/204 St	Кеер	Q77
12	Hollis Av/Francis Lewis Blvd	Кеер	Q77
	Hollis Av/208 St	Removed to improve speed & reliability	
13	Hollis Av/209 Pl	Кеер	
14	Hollis Av/212 St	Кеер	
	Hollis Av/214 St	Removed to improve speed & reliability	
15	Hollis Av/216 St	Кеер	
16	Hollis Av/217 Pl	Кеер	
17	Springfield Blvd/104 Av	Кеер	Q27,Q82
	Hempstead Av/Springfield Blvd	Removed to improve speed & reliability	
	Hempstead Av/220 St	Removed to improve speed & reliability	
18	Hempstead Av/221St	Newstoplocation	

EASTBOUND to Belmont Park

On	Street/At Street	Proposal Note	Connections
	Hempstead Av/223 St	Removed to improve speed & reliability	
19	Hempstead Av/225 St	Кеер	
20	Belmont Park Racetrack/UBS Arena	Кеер	

WESTBOUND to Jamaica

1	Belmont Park Racetrack/UBS Arena	Кеер	Q2
2	Hempstead Av/225 St	Кеер	
	Hempstead Av/224 St	Removed to improve speed & reliability	
3	Hempstead Av/221St	Кеер	Q27
4	Springfield Blvd/Hempstead Av	Кеер	Q82
	Springfield Blvd/Hollis Av	Removed to improve speed & reliability	
5	Hollis Av/217 Ln	Keep	Q27
	Hollis Av/217 St	Removed to improve speed & reliability	
6	Hollis Av/215 St	Keep	
7	Hollis Av/212 Pl	Keep	
8	Hollis Av/211 St	Keep	
9	Hollis Av/207 St	Keep	Q77
10	Hollis Av/Francis Lewis Blvd	Кеер	Q77
11	Hollis Av/205 St	Кеер	Q77
	Hollis Av/203 St	Removed to improve speed & reliability	
12	Hollis Av/201St	Кеер	
	Hollis Av/199 St	Removed to improve speed & reliability	
13	Hollis Av/197 St	Кеер	
14	Hollis Av/195 St	Кеер	
15	Hollis Av/104 Av	Keep	
	Hollis Av/100 Av	Removed to improve speed & reliability	
16	Hollis Av/99 Av	Keep	LIRR,Q3
	Woodhull Av/190 St	Removed to improve speed & reliability	
17	Woodhull Av/Jamaica Av	Кеер	Q110
	188 St/90 Av	Removed to provide nonstop "Rush" service	
	188 St/89 Av	Removed to provide nonstop "Rush" service	
	Hillside Av/187 St	Removed to provide nonstop "Rush" service	
18	Hillside Av/Chelsea St	New stop location	Q77,Q82
	Hillside Av/Dalny Rd	Removed to provide nonstop "Rush" service	
	Hillside Av/Avon St	Removed to provide nonstop "Rush" service	
19	Hillside Av/179 Pl	Кеер	(5 , Q17, Q36, Q43, Q76, Q77, Q82, QM68

WESTBOUND to Jamaica

On	Street/At Street	Proposal Note	Connections
	Hillside Av/Edgerton Blvd	Removed to provide nonstop "Rush" service	
	Hillside Av/172 St	Removed to provide nonstop "Rush" service	
	Hillside Av/168 Pl	Removed to provide nonstop "Rush" service	
	165 St/Terminal	Removed due to new routing	
20	169 St/Hillside Av	Added at existing bus stop	[], Q1, Q17, Q30, Q31, Q43, Q75
21	169 St/Terminal N	Newstoplocation	Q6, Q8, Q9, Q17, Q30, Q31, Q41, Q54, Q56, Q75, Q110





Farmers Boulevard

Service between Jamaica and JFK Airport

PROPOSED ROUTE SUMMARY

The Q3 will maintain its existing routing between Jamaica and JFK Airport.

What's changed since the Proposed Final Plan?

- Stop changes at JFK Airport to account for Port Authority redevelopment project; minor stop balancing
 - Routing at JFK Airport subject to change with Port Authority redevelopment project

EXISTING ROUTES

Q3

PROPOSED CONNECTIONS

Ð

LIRR

AirTrain JFK

B15, Q1, Q2, Q4, Q5, Q6, Q7, Q8, Q9, Q10, Q17, Q30, Q31, Q36, Q41, Q43, Q51, Q54, Q56, Q75, Q76, Q77, Q80, Q82, Q83, Q84, Q85, Q86, Q87, Q89, Q110, Q111, Q113, Q114, Q115

AVERAGE STOP SPACING

Existing:739ft

Proposed: 1,119 ft

PROPOSED FREQUENCIES* AND HOURS OF OPERATION

	Service Span	Overnight	Early Morning	AM Peak	Midday	PM Peak	Evening	Late Evening
WEEKDAY		12 am - 4 am	4 am - 6 am	6 am - 9 am	9 am - 3 pm	3 pm - 7 pm	7 pm - 9 pm	9 pm - 12 am
Existing	24 hours	27	13	9	12	9	13	18
Proposed	24 hours	22	12	8	9	9	10	16
SATURDAY								
Existing	24 hours	24	17	15	13	15	15	18
Proposed	24 hours	22	15	14	13	14	13	15
SUNDAY								-
Existing	24 hours	24	15	18	15	18	17	18
Proposed	24 hours	24	13	15	14	14	15	14

*Frequencies indicate how often the bus arrives on average in the peak direction in minutes.

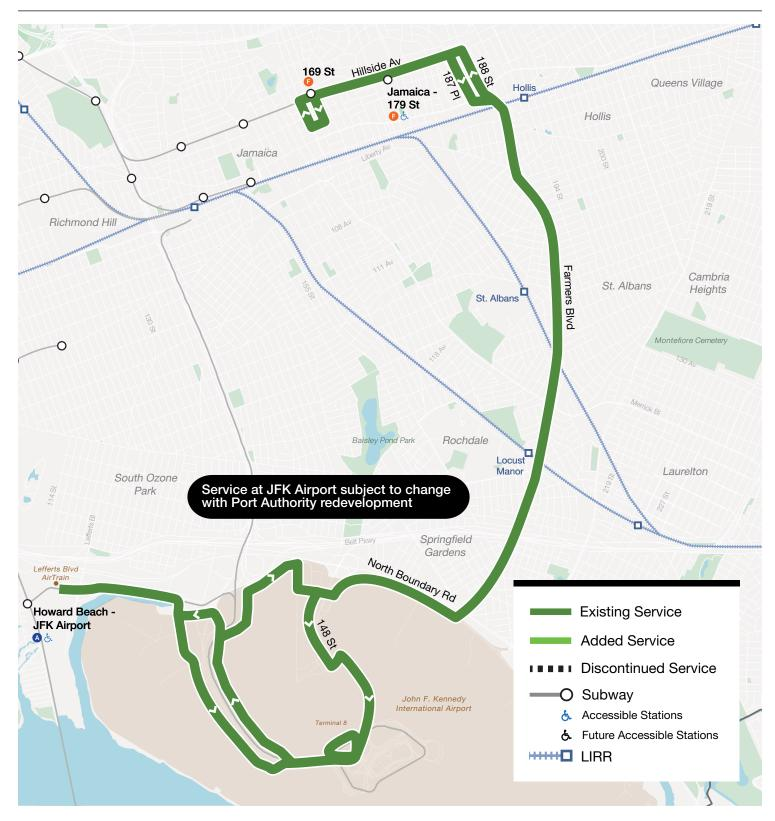
no change added service reduced service

LOCAL

Q3

Farmers Boulevard

Service between Jamaica and JFK Airport



Q3 Farmers Boulevard

NORTHBOUND to Jamaica

On	Street/At Street	Proposal Note	Connections
1	Lefferts Blvd/AirTrain Station	Кеер	AirTrain JFK, B15, Q10, Q80
2	130 Pl/Bergen Rd	Кеер	Q10
3	130 PI/West Hangar Rd	Кеер	
4	130 PI/East Hangar Rd	Кеер	
5	Van Wyck Expwy/Building 14	Кеер	
6	Van Wyck Expwy/Building 23	Кеер	
7	Van Wyck Expwy/Building 90	Кеер	
8	150 Av/148 St	Кеер	Q7
9	North Boundary Rd/150 Av	Кеер	
10	North Boundary Rd/Federal Express	Кеер	
11	North Boundry Rd/North Hangar Rd	Кеер	
12	Farmers Blvd/Rockaway Blvd	Кеер	Q6
13	Farmers Blvd/147 Av	Кеер	
	Farmers Blvd/176 St	Removed to improve speed & reliability	
14	Farmers Blvd/145 Dr	Кеер	Q111, Q113, Q114
	Farmers Blvd/145 Rd	Removed to improve speed & reliability	
15	Farmers Blvd/144 Av	Кеер	
	Farmers Blvd/142 Av	Removed to improve speed & reliability	
16	Farmers Blvd/140 Av	Кеер	Q85, Q89
	Farmers Blvd/182 St	Removed to improve speed & reliability	
17	Farmers Blvd/Westgate St	Кеер	LIRR, Q85, Q89, QM21
18	Farmers Blvd/134 Av	Кеер	QM65
	Farmers Blvd/Bennett Ct	Removed to improve speed & reliability	
19	Farmers Blvd/Merrick Blvd	Кеер	Q5, Q86, Q87, QM63, QM65
20	Farmers Blvd/122 Av	Кеер	
	Farmers Blvd/121 Av	Removed to improve speed & reliability	
21	Farmers Blvd/120 Av	Кеер	Q84
22	Farmers Blvd/119 Av	Кеер	
	Farmers Blvd/118 Av	Removed to improve speed & reliability	
23	Farmers Blvd/Linden Blvd	Кеер	Q4,Q51
	Farmers Blvd/116 Av	Removed to improve speed & reliability	
24	Farmers Blvd/115 Rd	Кеер	
	Farmers Blvd/114 Dr	Removed to improve speed & reliability	
25	Farmers Blvd/113 Rd	Кеер	
	Farmers Blvd/112 Av	Removed to improve speed & reliability	
26	Farmers Blvd/111 Av	Кеер	QM64
27	Farmers Blvd/109 Rd	Кеер	Q83, QM64
28	Farmers Blvd/105 Av	Кеер	Q83,QM64

NORTHBOUND to Jamaica

On Street/At Street		Proposal Note	Connections
	Farmers Blvd/103 Av	Removed to improve speed & reliability	
29	Farmers Blvd/Hollis Av	Кеер	LIRR, Q2
	Woodhull Av/190 St	Removed to improve speed & reliability	
30	Woodhull Av/Jamaica Av	Кеер	Q110
31	188 St/90 Av	Кеер	
	188 St/89 Av	Removed to improve speed & reliability	
	Hillside Av/187 St	Removed to improve speed & reliability	
32	Hillside Av/Chelsea St	New stop location	Q77,Q82
	Hillside Av/Dalny Rd	Removed to improve speed & reliability	
33	Hillside Av/Avon St	Кеер	Q36, Q43, Q82, QM68
34	Hillside Av/179 Pl	Кеер	P, Q17, Q36, Q43, Q76, Q77, Q82, QM68
35	Hillside Av/Edgerton Blvd	Кеер	(], Q1, Q2, Q17, Q43, Q77
36	Hillside Av/172 St	Кеер	
37	169 St/Hillside Av	Added at existing bus stop	[], Q1, Q17, Q30, Q31, Q43, Q75
38	169 St/Terminal N	New stop location	Q6, Q8, Q9, Q17, Q30, Q31, Q41, Q54, Q56, Q75, Q110
	Hillside Av/168 Pl	Removed due to new routing	
	165 St/165 St Terminal	Removed due to new routing	

SOUTHBOUND to JFK Airport

1	168 St/Terminal N	New stop location	Q6, Q8, Q9, Q17, Q30, Q31, Q41, Q75, Q110
	165 St/Terminal	Removed due to new routing	
	165 St/Hillside Av	Removed due to new routing	
2	Hillside Av/169 St	Кеер	[], Q1, Q17, Q30, Q31, Q36, Q43, Q75, Q76, Q77, Q82
3	Hillside Av/171 St	Кеер	Q2, Q30, Q31, Q36, Q43, Q75, Q77, Q82, QM68
4	Hillside Av/175 St	Кеер	Q17, Q77
5	Hillside Av/179 St	Кеер	6, Q1, Q2, Q17, Q36, Q43, Q77, Q82, QM68
6	Hillside Av/182 Pl	Кеер	Q1, Q17, Q36, Q82
	Hillside Av/184 St	Removed to improve speed & reliability	
7	Hillside Av/187 St	Added at existing bus stop	Q1, Q17, Q36, Q43, Q77, Q82
	Hillside Av/187 Pl	Removed to improve speed & reliability	
8	187 PI/90 Av	Кеер	
9	187 PI/Jamaica Av	Кеер	Q110
10	Hollis Av/190 St	Кеер	LIRR, Q2, Q110
	Farmers Blvd/Henderson Av	Removed to improve speed & reliability	
11	Farmers Blvd/104 Av	Кеер	

SOUTHBOUND to JFK Airport

On	Street/At Street	Proposal Note	Connections
	Farmers Blvd/Ludlum Av	Removed to improve speed & reliability	
12	Farmers Blvd/Liberty Av	Кеер	Q83, QM64
13	Farmers Blvd/Jordan Av	Кеер	QM64
	Farmers Blvd/Keeseville Av	Removed to improve speed & reliability	
14	Farmers Blvd/113 Av	Кеер	
	Farmers Blvd/114 Rd	Removed to improve speed & reliability	
15	Farmers Blvd/Quencer Rd	Кеер	
	Farmers Blvd/Turin Dr	Removed to improve speed & reliability	
16	Farmers Blvd/Linden Blvd	Кеер	Q4, Q51, QM64
17	Farmers Blvd/118 Rd	Кеер	
18	Farmers Blvd/120 Av	Кеер	Q84
	Farmers Blvd/121 Av	Removed to improve speed & reliability	
19	Farmers Blvd/Nellis St	Кеер	
	Farmers Blvd/Mars Pl	Removed to improve speed & reliability	
	Farmers Blvd/Merrick Blvd	Removed to improve speed & reliability	
20	Farmers Blvd/131 Av	Кеер	Q5, Q86, Q87, QM63
	Farmers Blvd/132 Av	Removed to improve speed & reliability	
21	Farmers Blvd/133 Rd	Кеер	LIRR, QM65
22	Farmers Blvd/Westgate St	Кеер	LIRR, Q85, Q89, QM21
	Farmers Blvd/138 Av	Removed to improve speed & reliability	
23	Farmers Blvd/140 Av	Кеер	Q85,Q89
	Farmers Blvd/142 Av	Removed to improve speed & reliability	
24	Farmers Blvd/143 Rd	Кеер	
	Farmers Blvd/144 Rd	Removed to improve speed & reliability	
	Farmers Blvd/145 Rd	Removed to improve speed & reliability	
25	Farmers Blvd/177 Pl	Кеер	Q111, Q113, Q114, Q115
	Farmers Blvd/177 St	Removed to improve speed & reliability	
26	Farmers Blvd/175 St	Кеер	
27	Farmers Blvd/Rockaway Blvd	Кеер	Q6
28	North Bounadry Rd/Farmers Blvd	Кеер	Q6,Q77
29	North Boundary Rd/North Hangar Rd	Кеер	
30	North Boundary Rd/Federal Express	Кеер	
31	North Boundary Rd/150 Av	Кеер	
32	148 St/150 Av	Кеер	
33	148 St/Center Cargo Rd	Кеер	
34	148 St/South Cargo Rd	Кеер	
35	JFK Airport/Terminal 8	Кеер	AirTrainJFK
36	Van Wyck Expwy/Building 23	Кеер	
37	Van Wyck Expwy/Building 21	Кеер	
38	Van Wyck Expwy/Building 120	Кеер	

SOUTHBOUND to JFK Airport

On Street/At Street		Proposal Note	Connections
39	Van Wyck Expwy/Cargo Service Rd	Кеер	
40	130 Pl/Bergen Rd	Кеер	
41	Lefferts Blvd/AirTrain Station	Кеер	AirTrain JFK, B15, Q10, Q80

RUSH

Q4

Cambria Heights – Jamaica

PROPOSED ROUTE SUMMARY

The Q4 will maintain its existing routing between Cambria Heights and Jamaica. The route will have limited-stop Rush service along Merrick Blvd, where the Q5 will serve local stops.

What's changed since the Proposed Final Plan?



Minor stop changes in response to public feedback

Reverted to existing routing approaching Jamaica

EXISTING ROUTES

Q4

PROPOSED CONNECTIONS

LIRR

Q3, Q5, Q6, Q8, Q9, Q17, Q20, Q24, Q25, Q27, Q30, Q31, Q41, Q42, Q44-SBS, Q51, Q54, Q56, Q65, Q75, Q77, Q83, Q84, Q85, Q86, Q87, Q89, Q110, Q111, Q112, Q113, Q114, Q115

AVERAGE STOP SPACING

Existing: 743 ft

Proposed: 970 ft

PROPOSED FREQUENCIES* AND HOURS OF OPERATION

	Service Span	Overnight	Early Morning	AM Peak	Midday	PM Peak	Evening	Late Evening
WEEKDAY		12 am - 4 am	4 am - 6 am	6 am - 9 am	9 am - 3 pm	3 pm - 7 pm	7 pm - 9 pm	9 pm - 12 am
F uisting	04 h a una	24	40	4	0	F	<u>^</u>	
Existing	24 hours	24	10	4	9	5	6	11
Proposed	24 hours	22	10	5	10	6	7	15
SATURDAY								
Existing	24 hours	24	24	14	12	11	13	16
Proposed	24 hours	27	24	15	12	12	15	20
SUNDAY								
Existing	24 hours	22	20	18	14	13	15	16
Proposed	24 hours	30	24	18	14	15	15	20

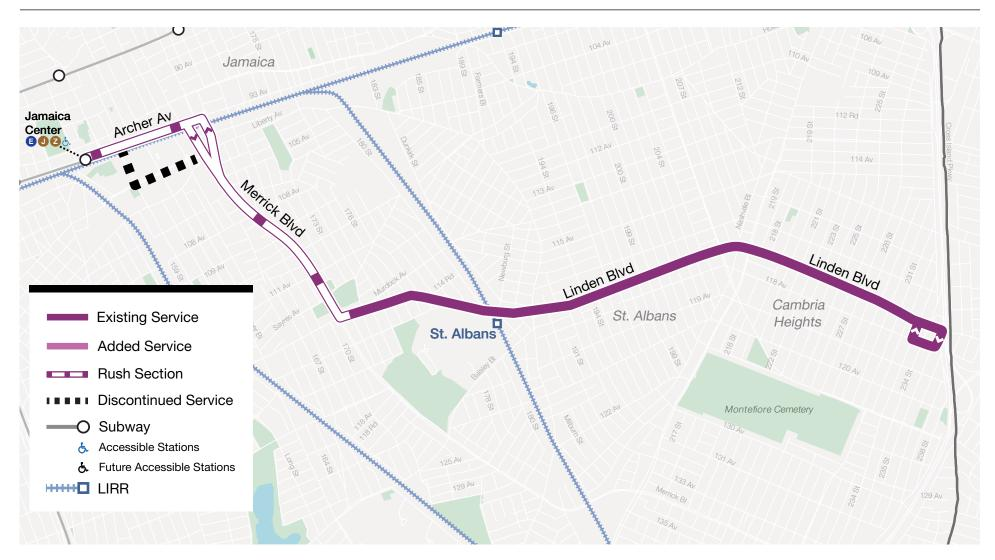
*Frequencies indicate how often the bus arrives on average in the peak direction in minutes.

no change added service reduced service



Q4

Cambria Heights – Jamaica



Q4 Cambria Heights – Jamaica

EASTBOUND to Cambria Heights

On	Street/At Street	Proposal Note	Connections
1	Jamaica Center/Bay C	Center/BayC Keep	
2	Archer Av/165 St	Кеер	Q5, Q6, Q8, Q20, Q30, Q31, Q41, Q42, Q44-SBS, Q54, Q56, Q75, Q83, Q110
	Merrick Blvd/Liberty Av	Removed due to new routing	
	Merrick Blvd/104 Av	Removed to provide nonstop "Rush" service	
	Merrick Blvd/107 Av	Removed to provide nonstop "Rush" service	
	Merrick Blvd/108 Av	Removed to provide nonstop "Rush" service	
3	Merrick Blvd/169 Pl	Кеер	
	Merrick Blvd/109 Av	Removed to provide nonstop "Rush" service	
	Merrick Blvd/110 Av	Removed to provide nonstop "Rush" service	
4	Merrick Blvd/111 Av	Кеер	
5	Linden Blvd/172 St	Кеер	Q5, Q84, Q85, Q86, Q87, Q89, QM63
	Linden Blvd/174 St	Removed to improve speed & reliability	
6	Linden Blvd/175 Pl	Кеер	
	Linden Blvd/177 St	Removed to improve speed & reliability	
	Linden Blvd/178 St	Removed to improve speed & reliability	
7	Linden Blvd/179 St	Кеер	
8	Linden Blvd/Newburg St	Кеер	LIRR
	Linden Blvd/Everitt Pl	Removed to improve speed & reliability	
9	Linden Blvd/Farmers Blvd	Кеер	Q3
	Linden Blvd/190 St	Removed to improve speed & reliability	
10	Linden Blvd/192St	Кеер	
	Linden Blvd/195 St	Removed to improve speed & reliability	
11	Linden Blvd/197 St	Кеер	
	Linden Blvd/199 St	Removed to improve speed & reliability	
12	Linden Blvd/201St	Кеер	
	Linden Blvd/202 St	Removed to improve speed & reliability	
13	Linden Blvd/204 St	Кеер	Q51, Q77, QM64
14	Linden Blvd/Francis Lewis Blvd	Кеер	Q27,Q77

EASTBOUND to Cambria Heights

On Street/At Street		Proposal Note	Connections
15	Linden Blvd/Springfield Blvd	Кеер	Q27, Q51, QM64
16	Linden Blvd/219St	Кеер	QM64
17	Linden Blvd/222St	Кеер	
18	Linden Blvd/225 St	Кеер	QM64
19	Linden Blvd/228 St	Кеер	
20	Linden Blvd/230 St	Кеер	QM64
	Linden Blvd/232 St	Removed to improve speed & reliability	
21	Linden Blvd/235 St	Кеер	

WESTBOUND to Jamaica

1	235 St/Linden Blvd	Кеер	QM64
2	Linden Blvd/231St	Кеер	QM64
3	Linden Blvd/228 St	Кеер	
4	Linden Blvd/225 St	Кеер	QM64
5	Linden Blvd/222 St	Кеер	
6	Linden Blvd/219 St	Кеер	Q27
7	Linden Blvd/217 St	Кеер	Q27, Q51, QM64
	Linden Blvd/Nashville Blvd	Removed to improve speed & reliability	
8	Linden Blvd/Francis Lewis Blvd	Кеер	Q77
9	Linden Blvd/204 St	Кеер	Q51,QM64
10	Linden Blvd/201St	Кеер	
	Linden Blvd/199 St	Removed to improve speed & reliability	
11	Linden Blvd/197 St	Кеер	
	Linden Blvd/195 St	Removed to improve speed & reliability	
12	Linden Blvd/193 St	Кеер	
	Linden Blvd/191 St	Removed to improve speed & reliability	
13	Linden Blvd/Farmers Blvd	Кеер	Q3, QM64
14	Linden Blvd/Newburg St	Кеер	LIRR
15	Linden Blvd/179 St	Кеер	
	Linden Blvd/178 St	Removed to improve speed & reliability	
16	Linden Blvd/176 St	Кеер	
	Linden Blvd/Murdock Av	Removed to improve speed & reliability	
17	Linden Blvd/172 St	Кеер	Q5, Q84, Q85, Q86, Q87, Q89, QM63
18	Merrick Blvd/111 Av	Кеер	
	Merrick Blvd/110 Av	Removed to provide nonstop "Rush" service	
	Merrick Blvd/109 Av	Removed to provide nonstop "Rush" service	
19	Merrick Blvd/108 Av	Кеер	

WESTBOUND to Jamaica

On	Street/At Street	Proposal Note	Connections
	Merrick Blvd/107 Av	Removed to provide nonstop "Rush" service	
	Merrick Blvd/105 Av	Removed to provide nonstop "Rush" service	
	Merrick Blvd/Liberty Av	Removed to provide nonstop "Rush" service	
	168 St/Douglas Av	Removed to provide nonstop "Rush" service	
	Liberty Av/Merrick Blvd	Removed due to new routing	
20	Archer Av/165 St	Added at existing bus stop	Q6, Q8, Q17, Q20, Q30, Q31, Q41, Q42, Q44-SBS, Q54, Q56, Q75, Q83, Q110, Q112, Q115
21	Archer Av/Parsons Blvd	Кеер	 Q. Q6, Q8, Q9, Q20, Q24, Q30, Q31, Q41, Q42, Q44- SBS, Q75, Q83, Q84, Q85, Q89, Q110, Q111, Q112, Q113, Q114, Q115





Merrick Boulevard

Service between Jamaica and Laurelton

PROPOSED ROUTE SUMMARY

The Q5 will provide all-day frequent service along Merrick Blvd between Jamaica and Laurelton. The route will no longer serve Green Acres Mall or Rosedale on weekdays. Weekday service to Green Acres Mall will be provided by the new Q87 and service to Rosedale will be provided by the new Q86. On weekends, the Q5 will follow existing service patterns, terminating at Green Acres Mall during the day and in Rosedale overnight.

What's changed since the Proposed Final Plan?

- ę
- Minor stop changes in response to public feedback
- Weekend service patterns adjusted to meet travel needs

EXISTING ROUTES

Q5

PROPOSED CONNECTIONS

LIRR

Q3, Q4, Q6, Q8, Q9, Q17, Q20, Q24, Q25, Q30, Q31, Q41, Q42, Q44-SBS, Q51, Q54, Q56, Q65, Q75, Q77, Q83, Q84, Q85, Q86, Q87, Q89, Q110, Q111, Q112, Q113, Q114, Q115

AVERAGE STOP SPACING

Existing: 817 ft

Proposed: 1,153 ft

	Service Span	Overnight	Early Morning	AM Peak	Midday	PM Peak	Evening	Late Evening
WEEKDAY		12 am - 4 am	4 am - 6 am	6 am - 9 am	9 am - 3 pm	3 pm - 7 pm	7 pm - 9 pm	9 pm - 12 am
Existing	24 hours	30	10	7	14	8	7	11
Proposed	24 hours	48	13	6	10	6	9	16
SATURDAY						-		
Existing	24 hours	24	30	13	10	8	10	13
Proposed	24 hours	27	24	12	8	8	11	15
SUNDAY						-	-	
Existing	24 hours	30	30	18	14	10	12	14
Proposed	24 hours	27	30	14	10	9	13	18

PROPOSED FREQUENCIES* AND HOURS OF OPERATION

*Frequencies indicate how often the bus arrives on average in the peak direction in minutes.

no change added service reduced service

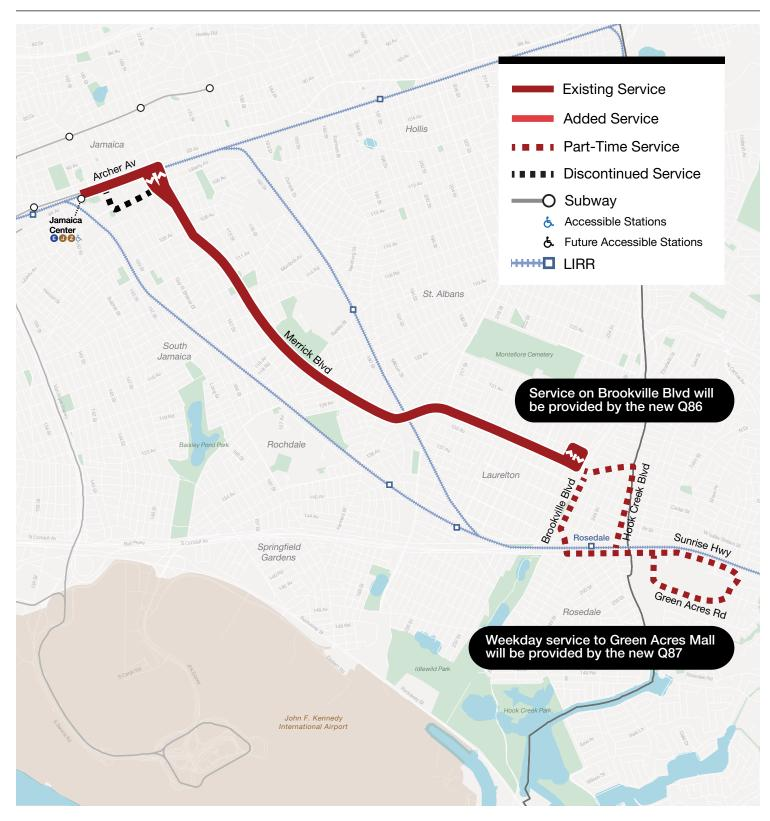
Existing Q5 weekday frequencies reflect Q5 trips terminating in Laurelton and Rosedale. Existing Q5 weekend frequencies reflect Q5 trips terminating in Rosedale and at Green Acres Mall.

LIMITED

Q5

Merrick Boulevard

Service between Jamaica and Laurelton



Q5 Merrick Boulevard

EASTBOUND to Laurelton

On	Street/At Street	Proposal Note	Connections
1	Jamaica Center/Bay A	Кеер	 Q4, Q4, Q6, Q8, Q9, Q20, Q24, Q25, Q30, Q31, Q42, Q44-SBS, Q65, Q75, Q83, Q84, Q85, Q89, Q111, Q112, Q113, Q114, Q115
2	Archer Av/Merrick Blvd	Кеер	Q4, Q6, Q8, Q20, Q30, Q31, Q41, Q42, Q44-SBS, Q54, Q56, Q75, Q83, Q84, Q85, Q86, Q87, Q89, Q110
3	Merrick Blvd/104 Av	Кеер	Q42, Q83, QM64
4	Merrick Blvd/107 Av	Кеер	Q4, Q84, Q85, Q86, Q87, Q89
	Merrick Blvd/108 Av	Removed to improve speed & reliability	
5	Merrick Blvd/169 Pl	Кеер	
	Merrick Blvd/109 Av	Removed to improve speed & reliability	
6	Merrick Blvd/109 Rd	New stop location	
	Merrick Blvd/110 Av	Removed to improve speed & reliability	
7	Merrick Blvd/111 Av	Кеер	
8	Merrick Blvd/Linden Blvd	Кеер	Q4,Q51
	Merrick Blvd/115 Av	Removed to improve speed & reliability	
9	Merrick Blvd/116 Av	Кеер	Q84, Q85, Q86, Q87, Q89
	Merrick Blvd/Foch Blvd	Removed to improve speed & reliability	
10	Merrick Blvd/119 Av	Кеер	Q84, Q85, Q86, Q87, Q89
11	Merrick Blvd/Baisley Blvd	Кеер	Q84
	Merrick Blvd/125 Av	Removed to improve speed & reliability	
12	Merrick Blvd/127 Av	Кеер	
13	Merrick Blvd/130 Rd	Кеер	Q3, QM65
	Merrick Blvd/Belknap St	Removed to improve speed & reliability	
14	Merrick Blvd/Montauk St	Кеер	Q77
	Merrick Blvd/Pineville Ln	Removed to improve speed & reliability	
15	Merrick Blvd/Springfield Blvd	Кеер	Q77
16	Merrick Blvd/218 St	Кеер	Q77, QM63, QM65
	Merrick Blvd/220 St	Removed to improve speed & reliability	
17	Merrick Blvd/221St	New stop location	QM63, QM65
	Merrick Blvd/222 St	Removed to improve speed & reliability	
18	Merrick Blvd/224 St	Кеер	
	Merrick Blvd/226 St	Removed to improve speed & reliability	
19	Merrick Blvd/228 St	Кеер	
	Merrick Blvd/230 St	Removed to improve speed & reliability	
	Merrick Blvd/231St	Removed to improve speed & reliability	

EASTBOUND to Laurelton

On	Street/At Street	Proposal Note	Connections
	Merrick Blvd/233 St	Stop only served on the weekend	
20	233 St/Merrick Blvd	Newstoplocation	Q86, Q87, QM63, QM65
21	Laurelton Pkwy/Merrick Blvd	Newstoplocation	Q86, Q87, QM63, QM65
	Merrick Blvd/Laurelton Pkwy	Removed due to new routing	
	Merrick Blvd/241St	Removed due to new routing	
	Merrick Blvd/243 St	Stop only served on the weekend	
	Merrick Blvd/Hook Creek Blvd	Stop only served on the weekend	
	Hook Creek Blvd/133 Dr	Stop only served on the weekend	QM63
	Hook Creek Blvd/135 Av	Removed due to new routing	
	Hook Creek Blvd/136 Av	Stop only served on the weekend	
	S Conduit Av/Hook Creek Blvd	Stop only served on the weekend	QM63
	Sunrise Hwy/Hook Creek Blvd	Removed due to new routing	
	Sunrise Hwy/Sunrise Cinemas	Removed due to new routing	
	Sunrise Hwy/Caldor	Removed due to new routing	
	Sunrise Hwy/South Terrace Pl	Removed due to new routing	
	Green Acres Rd/Sidney Pl	Stop only served on the weekend	
	Green Acres Rd/Mayfield Ln	Stop only served on the weekend	
	Green Acres Rd/Green Acres Mall	Stop only served on the weekend	
	Francis Lewis Blvd/Sunrise Hwy	Removed due to new routing	
	Sunrise Hwy/Francis Lewis Blvd	Removed due to new routing	

WESTBOUND to Jamaica

	West Circle Dr/Parking Structure	Stop only served on the weekend	
	Green Acres Rd/Sunrise Hwy	Stop only served on the weekend	
	Hook Creek Blvd/N Conduit Av	Stop only served on the weekend	Q89
	Francis Lewis Blvd/Sunrise Hwy	Stop only served on the weekend	LIRR, Q85, Q89
	Francis Lewis Blvd/Brookville Blvd	Stop only served on the weekend	LIRR, Q85, Q89
	Brookville Blvd/137 Av	Stop only served on the weekend	
	Brookville Blvd/136 Av	Removed to improve speed & reliability	
	Brookville Blvd/135 Av	Stop only served on the weekend	
	Brookville Blvd/Merrick Blvd	Removed due to new routing	
	Hook Creek Blvd/136 Av	Removed due to new routing	
	Hook Creek Blvd/134 Rd	Removed due to new routing	
	Merrick Blvd/Hook Creek Blvd	Removed due to new routing	
	Merrick Blvd/242 St	Removed due to new routing	
	Merrick Blvd/Laurelton Pkwy	Removed due to new routing	
1	Laurelton Pkwy/Merrick Blvd	New stop location	Q86, Q87, QM63, QM65
2	Merrick Blvd/233 St	Кеер	
3	Merrick Blvd/231St	Кеер	QM63, QM65
	Merrick Blvd/230 St	Removed to improve speed & reliability	
4	Merrick Blvd/228 St	Кеер	

WESTBOUND to Jamaica

On	Street/At Street	Proposal Note	Connections
	Merrick Blvd/226 St	Removed to improve speed & reliability	
5	Merrick Blvd/224 St	Кеер	
	Merrick Blvd/222 St	Removed to improve speed & reliability	
6	Merrick Blvd/220 St	Кеер	
	Merrick Blvd/218 St	Removed to improve speed & reliability	
7	Merrick Blvd/Springfield Blvd	Кеер	Q77, QM63, QM65
	Merrick Blvd/Ridgedale Av	Removed to improve speed & reliability	
	Merrick Blvd/Pineville Ln	Removed to improve speed & reliability	
8	Merrick Blvd/Montauk St	Кеер	
	Merrick Blvd/Belknap St	Removed to improve speed & reliability	
9	Merrick Blvd/Farmers Blvd	Кеер	Q3, QM65
10	Merrick Blvd/Selover Rd	Кеер	
	Merrick Blvd/Ursina Rd	Removed to improve speed & reliability	
11	Merrick Blvd/Baisley Blvd	Кеер	
12	Merrick Blvd/Victoria Rd	Кеер	Q84, Q85, Q86, Q87, Q89
13	Merrick Blvd/Foch Blvd	Кеер	
14	Merrick Blvd/116 Av	Кеер	Q84, Q85, Q86, Q87, Q89
	Merrick Blvd/115 Av	Removed to improve speed & reliability	
15	Merrick Blvd/Linden Blvd	Кеер	Q4, Q51, QM63
16	Merrick Blvd/111 Av	Кеер	
	Merrick Blvd/110 Av	Removed to improve speed & reliability	
17	Merrick Blvd/109 Av	Кеер	Q4, Q84, Q85, Q86, Q87, Q89
18	Merrick Blvd/108 Av	Кеер	
19	Merrick Blvd/107 Av	Кеер	Q4, Q84, Q85, Q86, Q87, Q89
	Merrick Blvd/105 Av	Removed to improve speed & reliability	
20	Merrick Blvd/Liberty Av	Кеер	Q42, Q83, QM64
	Liberty Av/Merrick Blvd	Removed to improve speed & reliability	
	168 St/Douglas Av	Removed to improve speed & reliability	
21	Archer Av/165 St	Кеер	Q6, Q8, Q17, Q20, Q30, Q31, Q41, Q42, Q44-SBS, Q54, Q56, Q75, Q83, Q110, Q112, Q115
22	Archer Av/Parsons Blvd	Кеер	 Q2, Q6, Q8, Q9, Q20, Q24, Q30, Q31, Q41, Q42, Q44- SBS, Q75, Q83, Q84, Q85, Q89, Q110, Q111, Q112, Q113, Q114, Q115





Sutphin Boulevard

Service between Jamaica and JFK Cargo Area

PROPOSED ROUTE SUMMARY

The Q6 will maintain its existing routing between Jamaica and JFK Cargo Area D. All trips will run the full route, improving service for riders south of Sutphin Blvd.

What's changed since the Proposed Final Plan?



Restored existing frequencies

EXISTING ROUTES

Q6

PROPOSED CONNECTIONS

LIRR

AirTrain JFK

Q1, Q2, Q3, Q4, Q5, Q7, Q8, Q9, Q17, Q20, Q24, Q25, Q30, Q31, Q36, Q40, Q41, Q42, Q43, Q44-SBS, Q51, Q54, Q56, Q60, Q65, Q75, Q76, Q77, Q82, Q83, Q84, Q85, Q86, Q87, Q89, Q110, Q111, Q112, Q113, Q114, Q115

AVERAGE STOP SPACING

Existing: 852 ft

Proposed: 1,314 ft

PROPOSED FREQUENCIES* AND HOURS OF OPERATION

	Service Span	Overnight	Early Morning	AM Peak	Midday	PM Peak	Evening	Late Evening
WEEKDAY		12 am - 4 am	4 am - 6 am	6 am - 9 am	9 am - 3 pm	3 pm - 7 pm	7 pm - 9 pm	9 pm - 12 am
Existing	24 hours	30	15	3	7	3	5	12
Proposed	24 hours	30	15	3	7	3	5	13
SATURDAY								
Existing	24 hours	30	30	11	9	9	9	18
Proposed	24 hours	30	30	11	9	9	10	18
SUNDAY						-		
Existing	24 hours	30	30	14	12	10	12	20
Proposed	24 hours	30	30	14	12	10	13	18

*Frequencies indicate how often the bus arrives on average in the peak direction in minutes.

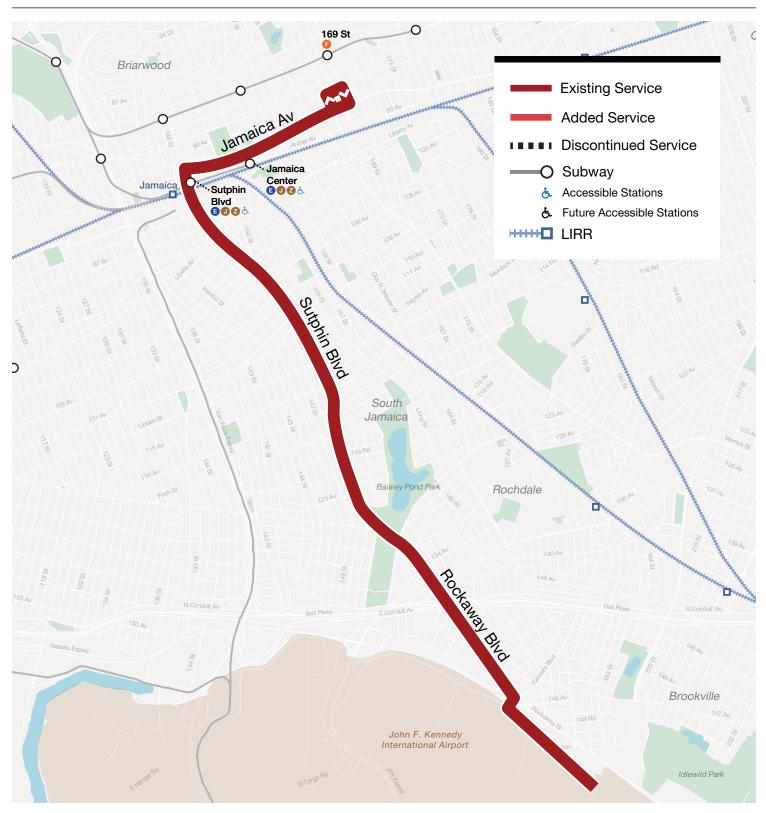
no change added service reduced service

LIMITED

Q6

Sutphin Boulevard

Service between Jamaica and JFK Cargo Area



Q6 Sutphin Boulevard

NORTHBOUND to Jamaica

On	Street/At Street	Proposal Note	Connections
1	Eastern Rd/USPS JFK Airport	Кеер	
	North Boundary Rd/Building 250	Removed due to new routing	
2	North Boundary Rd/Old Rockaway Blvd	Кеер	
3	Rockaway Blvd/147 Av	Кеер	Q3,Q77
	Rockaway Blvd/145 Rd	Removed due to new routing	
4	Rockaway Blvd/144 Rd	Кеер	
	Rockaway Blvd/144 Av	Removed due to new routing	
5	Rockaway Blvd/North Conduit Av	Кеер	
	Rockaway Blvd/137 Av	Removed due to new routing	
6	Rockaway Blvd/134 Av	Кеер	
7	Rockaway Blvd/Baisley Blvd	Кеер	
8	Sutphin Blvd/Rockaway Blvd	Кеер	Q7
9	Sutphin Blvd/123 Av	Кеер	
	Sutphin Blvd/120 Av	Removed to improve speed & reliability	
	Sutphin Blvd/119 Av	Removed to improve speed & reliability	
10	Sutphin Blvd/Foch Blvd	Кеер	
11	Sutphin Blvd/116 Av	Кеер	
	Sutphin Blvd/115 Rd	Removed to improve speed & reliability	
12	Sutphin Blvd/Linden Blvd	Кеер	Q51, QM21, QM63, QM65
	Sutphin Blvd/112 Av	Removed to improve speed & reliability	
13	Sutphin Blvd/111 Av	Кеер	
14	Sutphin Blvd/109 Av	Кеер	
	Sutphin Blvd/Yates Rd	Removed to improve speed & reliability	
15	Sutphin Blvd/Tuskegee Airmen Way	Кеер	Q40, Q112
16	Sutphin Blvd/Liberty Av	Кеер	Q8, Q9, Q112
17	Sutphin Blvd/95 Av	Кеер	AirTrain JFK, Q9, Q24, Q25, Q65
18	Sutphin Blvd/Archer Av	Кеер	 Q, LIRR, Air Train JFK, Q1, Q8, Q9, Q20, Q24, Q25, Q30, Q31, Q40, Q41, Q43, Q44-SBS, Q54, Q56, Q65, Q75
	Jamaica Av/148 St	Removed to improve speed & reliability	
19	Jamaica Av/153 St	Кеер	 Q30, Q31, Q4, Q5, Q20, Q24, Q30, Q31, Q41, Q42, Q44-SBS, Q56, Q75, Q83, Q84, Q85, Q86, Q87, Q89, Q111, Q112, Q113, Q114, Q115

NORTHBOUND to Jamaica

On	Street/At Street	Proposal Note	Connections
20	Jamaica Av/162 St	Кеер	Q20, Q30, Q31, Q41, Q42, Q54, Q56, Q75, Q110, Q112, Q113, Q114, Q115
21	Jamaica Av/165 St	Кеер	Q4, Q5, Q9, Q17, Q20, Q30, Q31, Q42, Q44-SBS, Q54, Q56, Q75, Q83, Q84, Q85, Q86, Q87, Q89, Q110
	168 St/Jamaica Av	Removed to improve speed & reliability	
	165 St Term/MTA Bus Stand	Removed to improve speed & reliability	
22	168 St/Terminal S	New stop location	Q2, Q3, Q17, Q30, Q31, Q36, Q75, Q76, Q77, Q82, Q110

SOUTHBOUND to JFK Cargo Area

1	169 St/Terminal S	New stop location	Q2, Q3, Q17, Q30, Q31, Q36, Q54, Q56, Q75, Q76, Q77, Q82, Q110
	165 St Terminal/Q6 Stand	Removed to improve speed & reliability	
2	Jamaica Av/164 St	Кеер	Q4, Q5, Q9, Q17, Q20, Q30, Q31, Q42, Q54, Q56, Q75, Q83, Q84, Q85, Q86, Q87, Q89, Q110
	Jamaica Av/162 St	Removed to improve speed & reliability	
3	Jamaica Av/160 St	Кеер	 Q, Q4, Q5, Q8, Q9, Q20, Q25, Q30, Q31, Q41, Q42, Q54, Q56, Q75, Q85, Q86, Q87, Q89, Q110, Q111, Q112, Q113, Q114, Q115
4	Jamaica Av/150 St	Кеер	Q20, Q24, Q25, Q31, Q41, Q42, Q44-SBS, Q56, Q65, Q83, Q84, Q112, Q115
5	Sutphin Blvd/91 Av	Кеер	E 0 2 , LIRR, Air Train JFK, Q1, Q8, Q9, Q20, Q24, Q25, Q30, Q31, Q40, Q41, Q43, Q44- SBS, Q54, Q56, Q60, Q65, Q75
6	Sutphin Blvd/97 Av	Кеер	Q24, Q25, Q40, Q65, Q112
7	Sutphin Blvd/Liberty Av	Кеер	Q8, Q9, Q112
8	Sutphin Blvd/Tuskegee Airmen Way	Кеер	Q112
	Sutphin Blvd/Lakewood Av	Removed to improve speed & reliability	
9	Sutphin Blvd/Arlington Terr	Keep	Q60
	Sutphin Blvd/Ferndale Av	Removed to improve speed & reliability	
10	Sutphin Blvd/110 Av	Кеер	
	Sutphin Blvd/111 Av	Removed to improve speed & reliability	
	Sutphin Blvd/112 Av	Removed to improve speed & reliability	
11	Sutphin Blvd/Linden Blvd	Кеер	Q51, QM21, QM63, QM65
	Sutphin Blvd/115 Av	Removed to improve speed & reliability	

SOUTHBOUND to JFK Cargo Area

On	Street/At Street	Proposal Note	Connections
12	Sutphin Blvd/116 Av	Кеер	
13	Sutphin Blvd/Foch Blvd	Кеер	
	Sutphin Blvd/119 Av	Removed to improve speed & reliability	
	Sutphin Blvd/120 Av	Removed to improve speed & reliability	
14	Sutphin Blvd/123 Av	Кеер	
15	Rockaway Blvd/150 St	Кеер	Q7
16	Rockaway Blvd/Baisley Blvd	Кеер	Q7
17	Rockaway Blvd/134 Av	Кеер	
	Rockaway Blvd/136 Av	Removed due to new routing	
18	Rockaway Blvd/North Conduit Av	Кеер	
	Rockaway Blvd/158 St	Removed due to new routing	
19	Rockaway Blvd/144 Terr	Кеер	
	Rockaway Blvd/145 Rd	Removed due to new routing	
20	Rockaway Blvd/Nassau Expwy	Кеер	Q3,Q77
	North Boundary Rd/Farmers Blvd	Removed due to new routing	
21	North Boundary Rd/Old Rockaway Blvd	Кеер	
	North Boundary Rd/Building 250	Removed due to new routing	
22	Eastern Rd/USPS JFK Airport	Кеер	

LOCAL

Q7

Rockaway Boulevard

Service between JFK Travel Plaza and Cypress Hills

PROPOSED ROUTE SUMMARY

The Q7 will be rerouted on its western end to provide new service along Rockaway Blvd between Liberty and Jamaica Avs. Existing Q7 service to East New York along Sutter and Pitkin Avs will be discontinued and replaced by the Q112. On its eastern end, the route will be shortened to the JFK Travel Plaza due to low ridership. Service to JFK Cargo Area C will be provided by Port Authority shuttles and the Q3.

What's changed since the Proposed Final Plan?

- Minor stop changes in response to public feedback
 - Reversed direction of western turnaround due to Port Authority redevelopment
 - Restored existing frequencies

EXISTING ROUTES

Q7

PROPOSED CONNECTIONS

Q3, Q6, Q8, Q9, Q10, Q11, Q24, Q37, Q40, Q41, Q51, Q52-SBS, Q53-SBS, Q56, Q80, Q112

AVERAGE STOP SPACING

Existing:775ft

Proposed: 1,098 ft

PROPOSED FREQUENCIES* AND HOURS OF OPERATION

	Service Span	Overnight	Early Morning	AM Peak	Midday	PM Peak	Evening	Late Evening
WEEKDAY		12 am - 4 am	4 am - 6 am	6 am - 9 am	9 am - 3 pm	3 pm - 7 pm	7 pm - 9 pm	9 pm - 12 am
Existing	4:10 AM - 1:05 AM	-	30	7	13	10	20	26
Proposed	24 hours	30	30	7	12	10	20	26
SATURDAY								
Existing	4:20 AM - 1:05 AM	-	40	20	20	20	20	26
Proposed	24 hours	30	24	20	20	20	20	26
SUNDAY								
Existing	4:20 AM - 1:05 AM	-	40	30	26	20	30	30
Proposed	24 hours	30	30	26	20	20	20	30

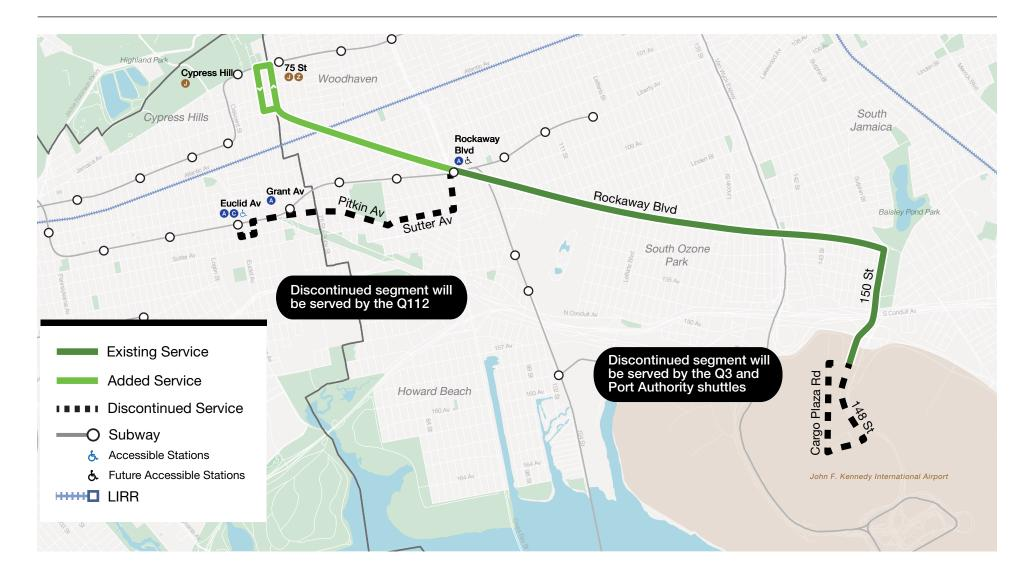
*Frequencies indicate how often the bus arrives on average in the peak direction in minutes.

no change added service reduced service



Rockaway Boulevard

Service between JFK Travel Plaza and Cypress Hills



07

Q7 Rockaway Boulevard

EASTBOUND to JFK Travel Plaza

On	Street/At Street	Proposal Note	Connections
1	Jamaica Av/Eldert Ln	Added at existing bus stop	00
2	Grant Av/Etna St	Newstoplocation	
3	Rockaway Blvd/75 St	Newstoplocation	Q24
4	Rockaway Blvd/Atlantic Av	Newstoplocation	Q24
5	Rockaway Blvd/84 St	New stop location	Q8
6	Rockaway Blvd/101 Av	New stop location	Q8
7	Rockaway Blvd/102 Rd	New stop location	Q8
8	Rockaway Blvd/94 St	New stop location	(A), Q11, Q41, Q52-SBS, Q53- SBS, Q112, QM15
	Pitkin Av/Euclid Av	Removed due to new routing	
	Pitkin Av/Autumn Av	Removed due to new routing	
	Pitkin Av/Eldert Ln	Removed due to new routing	
	Pitkin Av/Drew St	Removed due to new routing	
	Pitkin Av/78St	Removed due to new routing	
	Pitkin Av/79St	Removed due to new routing	
	Pitkin Av/81St	Removed due to new routing	
	Pitkin Av/83 St	Removed due to new routing	
	Sutter Av/85 St	Removed due to new routing	
	Sutter Av/87 St	Removed due to new routing	
	Sutter Av/89 St	Removed due to new routing	
	Sutter Av/91St	Removed due to new routing	
	Sutter Av/Cross Bay Blvd	Removed due to new routing	
	Cross Bay Blvd/108 Av	Removed due to new routing	
	Liberty Av/95 St	Removed due to new routing	
9	Rockaway Blvd/97 St	Кеер	(A), Q11, Q41, Q51, Q52-SBS, Q53-SBS, Q112, QM15
	Rockaway Blvd/98 St	Removed to improve speed & reliability	
10	Rockaway Blvd/101St	Кеер	(A),Q112
	Rockaway Blvd/103 St	Removed to improve speed & reliability	
11	Rockaway Blvd/Centreville St	Кеер	Q41
	Rockaway Blvd/107 St	Removed to improve speed & reliability	
12	Rockaway Blvd/109 St	Кеер	Q37
	Rockaway Blvd/111St	Removed to improve speed & reliability	
13	Rockaway Blvd/113 St	Кеер	
	Rockaway Blvd/114 Pl	Removed to improve speed & reliability	
14	Rockaway Blvd/115 St	New stop location	
	Rockaway Blvd/116 St	Removed to improve speed & reliability	
15	Rockaway Blvd/Lefferts Blvd	Кеер	Q10, Q80, QM18

EASTBOUND to JFK Travel Plaza

On	Street/At Street	Proposal Note	Connections
16	Rockaway Blvd/121St	Кеер	Q37
	Rockaway Blvd/122 Pl	Removed to improve speed & reliability	
17	Rockaway Blvd/124 St	Кеер	
	Rockaway Blvd/126 St	Removed to improve speed & reliability	
18	Rockaway Blvd/128 St	Кеер	Q9
	Rockaway Blvd/131St	Removed to improve speed & reliability	
19	Rockaway Blvd/133 St	Кеер	Q9
	Rockaway Blvd/135 St	Removed to improve speed & reliability	
20	Rockaway Blvd/Van Wyck Expwy	Кеер	
	Rockaway Blvd/140 St	Removed to improve speed & reliability	
21	Rockaway Blvd/142 St	Кеер	Q40
22	Rockaway Blvd/143 St	Кеер	Q40
23	Rockaway Blvd/145 St	Кеер	Q40
24	Rockaway Blvd/147 St	Кеер	Q6
25	Rockaway Blvd/150 St	Кеер	Q6
	150 St/Sutter Av	Removed to improve speed & reliability	
26	150 St/130 Av	Кеер	
	150 St/133 Av	Removed to improve speed & reliability	
	148 St/147 Av	Removed due to new routing	
	148 St/150 Av	Removed due to new routing	
	148 St/Central Cargo Rd	Removed due to new routing	
	148 St/South Cargo Rd	Removed due to new routing	
	South Cargo Rd/Cargo Plaza	Removed due to new routing	
27	148 St/147 Av	Кеер	Q3
28	147 St/147 Av	New stop location	Q3

WESTBOUND to Cypress Hills

	South Cargo Rd/Cargo Plaza	Removed due to new routing	
	Cargo Plaza/North Service Ct	Removed due to new routing	
	Cargo Plaza/Building 86	Removed due to new routing	
	Cargo Plaza/150 Av	Removed due to new routing	
	150 Av/147 St	Removed due to new routing	
1	147 Av/147 St	New stop location	
	150 St/133 Av	Removed to improve speed & reliability	
2	150 St/130 Av	Кеер	
3	Rockaway Blvd/Sutphin Blvd	Кеер	Q6
4	Rockaway Blvd/147 St	Кеер	
5	Rockaway Blvd/145 St	Кеер	Q40
6	Rockaway Blvd/143 St	Кеер	
7	Rockaway Blvd/142 St	Кеер	Q40
	Rockaway Blvd/140 St	Removed to improve speed & reliability	
8	Rockaway Blvd/Van Wyck Expwy	New stop location	

Queens Bus Network Redesign

WESTBOUND to Cypress Hills

On	Street/At Street	Proposal Note	Connections		
	Rockaway Blvd/135 St	Removed to improve speed & reliability			
9	Rockaway Blvd/133 St	Кеер	Q9		
	Rockaway Blvd/Lincoln St	Removed to improve speed & reliability			
10	Rockaway Blvd/128 St	Кеер	Q9		
	Rockaway Blvd/Foch Blvd	Removed to improve speed & reliability			
11	Rockaway Blvd/125 St	New stop location			
12	Rockaway Blvd/122 St	Кеер			
13	Rockaway Blvd/Lefferts Blvd	Кеер	Q10, Q37, Q80, QM18		
	Rockaway Blvd/118 St	Removed to improve speed & reliability			
14	Rockaway Blvd/116 St	Кеер			
15	Rockaway Blvd/111 St	Кеер			
16	Rockaway Blvd/109 St	Кеер	Q37		
17	Rockaway Blvd/109 Av	Кеер	Q41		
18	Rockaway Blvd/102 St	Кеер	(A),Q112		
19	Rockaway Blvd/Liberty Av	Кеер	(A), Q11, Q52-SBS, Q53-SBS, Q112, QM15		
20	Rockaway Blvd/94 St	Newstoplocation	(A), Q11, Q41, Q52-SBS, Q53- SBS, Q112, QM15		
21	Rockaway Blvd/90 St	New stop location	Q8		
22	Rockaway Blvd/87 St	New stop location	Q8		
23	Rockaway Blvd/95 Av	New stop location	Q24		
24	Rockaway Blvd/79 St	New stop location	Q24		
25	Rockaway Blvd/75St	New stop location			
26	Eldert Ln/88 Rd	New stop location			
27	Jamaica Av/Eldert Ln	Added at existing bus stop	J Z , Q56		
	Cross Bay Blvd/Liberty Av	Removed due to new routing			
	Sutter Av/93 St	Removed due to new routing			
	Sutter Av/91St	Removed due to new routing			
	Sutter Av/88St	Removed due to new routing			
	Sutter Av/85St	Removed due to new routing			
	Pitkin Av/84 St	Removed due to new routing			
	Pitkin Av/81St	Removed due to new routing			
	Pitkin Av/79 St	Removed due to new routing			
	Pitkin Av/76 St	Removed due to new routing			
	Pitkin Av/Forbell St	Removed due to new routing			
	Pitkin Av/Grant Av	Removed due to new routing			
	Pitkin Av/Autumn Av	Removed due to new routing			
	Pitkin Av/Euclid Av	Removed due to new routing			



Q8

101st Avenue

Service between Jamaica and Gateway Center

PROPOSED ROUTE SUMMARY

The Q8 will maintain its existing routing between Jamaica and Gateway Center.

What's changed since the Proposed Final Plan?



М

Minor stop changes in response to public feedback

Changes to the Q8 in Brooklyn will be part of the Brooklyn Bus Network Redesign

EXISTING ROUTES

Q8

PROPOSED CONNECTIONS

LIRR

AirTrain JFK

B13, B14, B15, B20, B83, B84, Q1, Q2, Q3, Q4, Q5, Q6, Q7, Q9, Q10, Q11, Q17, Q20, Q24, Q25, Q30, Q31, Q36, Q37, Q40, Q41, Q42, Q43, Q44-SBS, Q52-SBS, Q53-SBS, Q54, Q56, Q60, Q65, Q75, Q76, Q77, Q80, Q82, Q83, Q84, Q85, Q86, Q87, Q89, Q110, Q111, Q112, Q113, Q114, Q115

AVERAGE STOP SPACING

Existing: 920 ft

Proposed: 1,266 ft

PROPOSED FREQUENCIES* AND HOURS OF OPERATION

	Overnight	Early Morning	AM Peak	Midday	PM Peak	Evening	Late Evening
	12 am - 4 am	4 am - 6 am	6 am - 9 am	9 am - 3 pm	3 pm - 7 pm	7 pm - 9 pm	9 pm - 12 am
4:30 AM - 12:25 AM	-	17	6	11	7	11	23
4:30 AM - 12:25 AM	-	17	6	7	7	10	23
					-		
5:15 AM - 12:25 AM	-	30	15	12	11	12	26
5:15 AM - 12:25 AM	-	30	14	12	11	12	26
5:25 AM - 12:25 AM	-	30	26	16	15	17	26
5:25 AM - 12:25 AM	-	30	26	16	15	17	26
	4:30 AM - 12:25 AM 5:15 AM - 12:25 AM 5:15 AM - 12:25 AM 5:25 AM - 12:25 AM	4:30 AM - 12:25 AM - 4:30 AM - 12:25 AM - 5:15 AM - 12:25 AM - 5:15 AM - 12:25 AM - 5:25 AM - 12:25 AM -	4:30 AM - 12:25 AM - 17 4:30 AM - 12:25 AM - 17 5:15 AM - 12:25 AM - 30 5:15 AM - 12:25 AM - 30 5:25 AM - 12:25 AM - 30	4:30 AM - 12:25 AM - 17 6 4:30 AM - 12:25 AM - 17 6 5:15 AM - 12:25 AM - 30 15 5:15 AM - 12:25 AM - 30 14 5:25 AM - 12:25 AM - 30 26	4:30 AM - 12:25 AM - 17 6 11 4:30 AM - 12:25 AM - 17 6 7 5:15 AM - 12:25 AM - 30 15 12 5:15 AM - 12:25 AM - 30 14 12 5:25 AM - 12:25 AM - 30 26 16	4:30 AM - 12:25 AM - 17 6 11 7 4:30 AM - 12:25 AM - 17 6 7 7 5:15 AM - 12:25 AM - 30 15 12 11 5:15 AM - 12:25 AM - 30 14 12 11 5:15 AM - 12:25 AM - 30 26 16 15	4:30 AM - 12:25 AM - 17 6 11 7 11 4:30 AM - 12:25 AM - 17 6 7 7 10 5:15 AM - 12:25 AM - 30 15 12 11 12 5:15 AM - 12:25 AM - 30 14 12 11 12 5:15 AM - 12:25 AM - 30 26 16 15 17

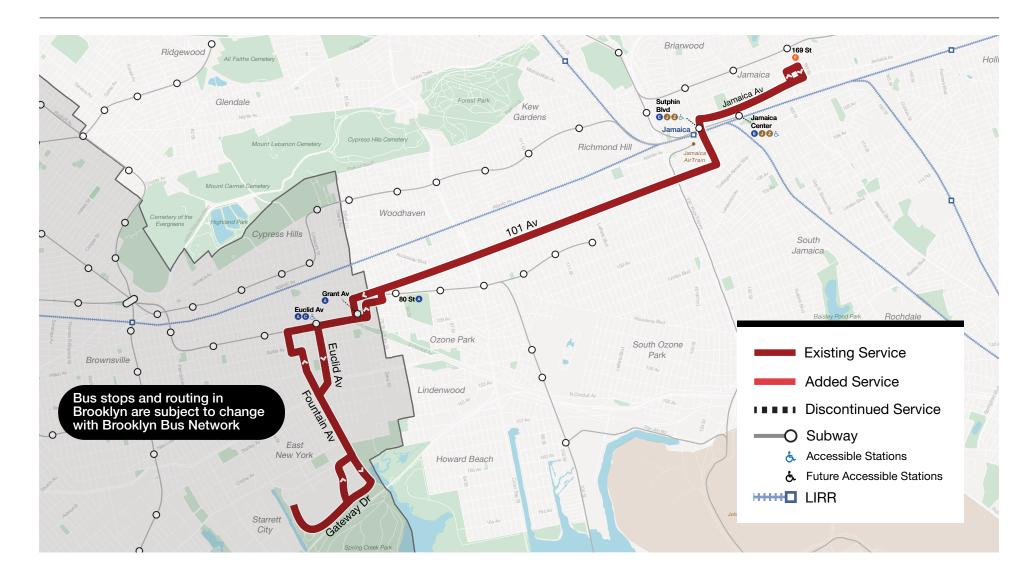
*Frequencies indicate how often the bus arrives on average in the peak direction in minutes.

no change added service reduced service

LIMITED

08 101st Avenue Service between Jamai

Service between Jamaica and Gateway Center



Q8 101st Avenue

EASTBOUND to Jamaica

On	Street/At Street	Proposal Note	Connections	
1	Gateway Center Terminal/Gateway Dr	Кеер	B13, B83	
2	Erskine St/Gateway Pl	Кеер	B13, B83, B84	
3	Vandalia Av/Erskine St	Кеер		
4	Fountain Av/Flatlands Av	Кеер	B84	
5	Fountain Av/Wortman Av	Кеер	B13	
6	Fountain Av/Linden Blvd	Кеер	B13,B20	
7	Fountain Av/Blake Av	Кеер	B14,B15	
8	Logan St/Sutter Av	Кеер	B14	
9	Pitkin Av/Logan St	Кеер		
10	Pitkin Av/Euclid Av	Кеер	(A) (C), B13, Q112	
11	Pitkin Av/Autumn Av	Кеер	B13	
12	Pitkin Av/Eldert Ln	Кеер		
13	Liberty Av/Drew St	Кеер		
	Liberty Av/75 St	Removed to improve speed & reliability		
	101 Av/77 St	Removed to improve speed & reliability		
14	101 Av/80 St	Кеер		
15	101 Av/84 St	Кеер	Q7	
16	101 Av/88 St	Кеер	Q7	
	101 Av/90 St	Removed to improve speed & reliability		
17	101 Av/92 St	Кеер	Q7, Q11, Q52-SBS, Q53-SBS, QM15	
	101Av/94St	Removed to improve speed & reliability		
18	101 Av/Woodhaven Blvd	Кеер	Q11, Q52-SBS, Q53-SBS, QM15	
	101 Av/97 St	Removed to improve speed & reliability		
19	101 Av/100 St	Кеер		
20	101 Av/104 St	Кеер		
	101 Av/106 St	Removed to improve speed & reliability		
21	101 Av/108 St	Кеер	Q37	
22	101 Av/111 St	Кеер	Q37	
	101 Av/113 St	Removed to improve speed & reliability		
23	101 Av/114 St	New stop location		
24	101 Av/Lefferts Blvd	Кеер	Q10, Q80, QM18	
	101 Av/121 St	Removed to improve speed & reliability		
25	101 Av/124 St	Кеер		
	101 Av/127 St	Removed to improve speed & reliability		
26	101 Av/131 St	Кеер		
	101 Av/133 St	Removed to improve speed & reliability		

EASTBOUND to Jamaica

On	Street/At Street	Proposal Note	Connections
27	101 Av/Van Wyck Expwy	Кеер	
	101 Av/Remington St	Removed to improve speed & reliability	
28	101 Av/Brisbin St	Кеер	Q112
	101 Av/Liverpool St	Removed to improve speed & reliability	
29	Sutphin Blvd/Liberty Av	Keep	Q6, Q40, Q41, Q60, Q112
30	Sutphin Blvd/95 Av	Кеер	AirTrain JFK, Q9, Q24, Q25, Q65"
31	Sutphin Blvd/Archer Av	Кеер	 J. LIRR, Air Train JFK, Q1, Q6, Q20, Q24, Q25, Q30, Q31, Q43, Q44-SBS, Q54, Q56, Q60, Q65, Q75
	Jamaica Av/148 St	Removed to improve speed & reliability	
32	Jamaica Av/153 St	Кеер	 Q, Q4, Q5, Q20, Q24, Q30, Q31, Q41, Q42, Q44-SBS, Q56, Q75, Q83, Q84, Q85, Q86, Q87, Q89, Q111, Q112, Q113, Q114, Q115
33	Jamaica Av/162 St	Кеер	Q20, Q30, Q31, Q41, Q42, Q54, Q56, Q75, Q110, Q112, Q113, Q114, Q115
34	Jamaica Av/165 St	Кеер	Q4, Q5, Q9, Q17, Q20, Q30, Q31, Q42, Q44-SBS, Q54, Q56, Q75, Q83, Q84, Q85, Q86, Q87, Q89, Q110
	168 St/Jamaica Av	Removed to improve speed & reliability	
	165 St Terminal/MTA Bus Stand	Removed due to new routing	
35	168 St/Terminal S	Newstoplocation	Q2, Q3, Q17, Q30, Q31, Q36, Q75, Q76, Q77, Q82, Q110

WESTBOUND to Gateway Center

	165 St Terminal/Q8 Stand	Removed due to new routing	
1	169 St/Terminal S	Newstoplocation	Q2, Q3, Q17, Q30, Q31, Q36, Q54, Q56, Q75, Q76, Q77, Q82, Q110
2	Jamaica Av/164 St	Кеер	Q4, Q5, Q9, Q17, Q20, Q30, Q31, Q42, Q54, Q56, Q75, Q83, Q84, Q85, Q86, Q87, Q89, Q110
	Jamaica Av/162 St	Removed to improve speed & reliability	
3	Jamaica Av/160 St	Кеер	 Q, Q4, Q5, Q6, Q9, Q20, Q25, Q30, Q31, Q42, Q54, Q56, Q65, Q75, Q85, Q86, Q87, Q89, Q110, Q111, Q112, Q113, Q114, Q115

WESTBOUND to Gateway Center

On	Street/At Street	Proposal Note	Connections
4	Jamaica Av/150 St	Кеер	Q20, Q24, Q25, Q31, Q41, Q42, Q44-SBS, Q56, Q65, Q83, Q84, Q112, Q115
5	Sutphin Blvd/Archer Av	Кеер	 J. Z., LIRR, Air Train JFK, Q1, Q6, Q9, Q20, Q24, Q25, Q30, Q31, Q40, Q43, Q44-SBS, Q54, Q56, Q60, Q65, Q75
6	Sutphin Blvd/97 Av	Кеер	Q24, Q25, Q40, Q65, Q112
	146 St/101 Av	Removed to improve speed & reliability	
7	101 Av/Liverpool St	Кеер	Q9,Q112
	101 Av/Cresskill Pl	Removed to improve speed & reliability	
8	101 Av/Van Wyck Expwy	Кеер	
	101 Av/133 St	Removed to improve speed & reliability	
9	101 Av/131 St	Кеер	
	101 Av/127 St	Removed to improve speed & reliability	
10	101 Av/124 St	Кеер	
	101 Av/121 St	Removed to improve speed & reliability	
11	101 Av/Lefferts Blvd	Кеер	Q10, Q80, QM18
12	101 Av/115 St	Кеер	
	101 Av/113 St	Removed to improve speed & reliability	
13	101 Av/111 St	Кеер	Q37
14	101 Av/109 St	Кеер	Q37
	101 Av/107 St	Removed to improve speed & reliability	
15	101 Av/105 St	Кеер	
16	101 Av/100 St	Кеер	
	101 Av/97 St	Removed to improve speed & reliability	
17	101 Av/Woodhaven Blvd	Кеер	Q11, Q52-SBS, Q53-SBS, QM15
	101 Av/94 St	Removed to improve speed & reliability	
18	101 Av/92 St	Кеер	Q7
	101 Av/90 St	Removed to improve speed & reliability	
19	101 Av/88 St	Кеер	Q7
20	101 Av/84 St	Кеер	Q7
21	101 Av/80 St	Кеер	
	101 Av/77 St	Removed to improve speed & reliability	
	101 Av/75 St	Removed to improve speed & reliability	
22	Liberty Av/Forbell St	Кеер	
23	Grant Av/Liberty Av	Кеер	۵
24	Grant Av/Pitkin Av	Кеер	(A),Q112
25	Pitkin Av/Autumn Av	Кеер	B13
26	Pitkin Av/Euclid Av	Кеер	(A) (C), B13

WESTBOUND to Gateway Center

On	Street/At Street	Proposal Note	Connections
27	Euclid Av/Sutter Av	Кеер	B14
28	Euclid Av/Blake Av	Кеер	B14
29	Euclid Av/Linden Blvd	Кеер	B15, B20
30	Fountain Av/Linden Blvd	Кеер	B15, B20
31	Fountain Av/Wortman Av	Кеер	B13
32	Fountain Av/Flatlands Av	Кеер	
33	Fountain Av/Brooklyn Developmental Center	Кеер	
34	Seaview Av/Erskine St	Кеер	B13, B83, B84
35	Gateway Center Terminal/Gateway Dr	Кеер	B13, B83

RUSH

Q9

Jamaica – South Ozone Park

PROPOSED ROUTE SUMMARY

The Q9 will maintain its existing routing between Jamaica and South Ozone Park. The route will have limited-stop Rush service along Liberty Av and Sutphin Blvd. The Q112 will provide local service on Liberty Av and the Q41 and Q60 will provide local service on Sutphin Blvd.

What's changed since the Proposed Final Plan?

Restored existing routing in response to public feedback

EXISTING ROUTES

Q9

PROPOSED CONNECTIONS

LIRR

AirTrain JFK

Q1, Q2, Q3, Q4, Q5, Q6, Q7, Q8, Q10, Q17, Q20, Q24, Q25, Q30, Q31, Q36, Q40, Q41, Q42, Q43, Q44-SBS, Q51, Q54, Q56, Q60, Q65, Q75, Q76, Q77, Q82, Q83, Q84, Q85, Q86, Q87, Q89, Q110, Q111, Q112, Q113, Q114, Q115

AVERAGE STOP SPACING

Existing: 819 ft

Proposed: 1177 ft

PROPOSED FREQUENCIES* AND HOURS OF OPERATION

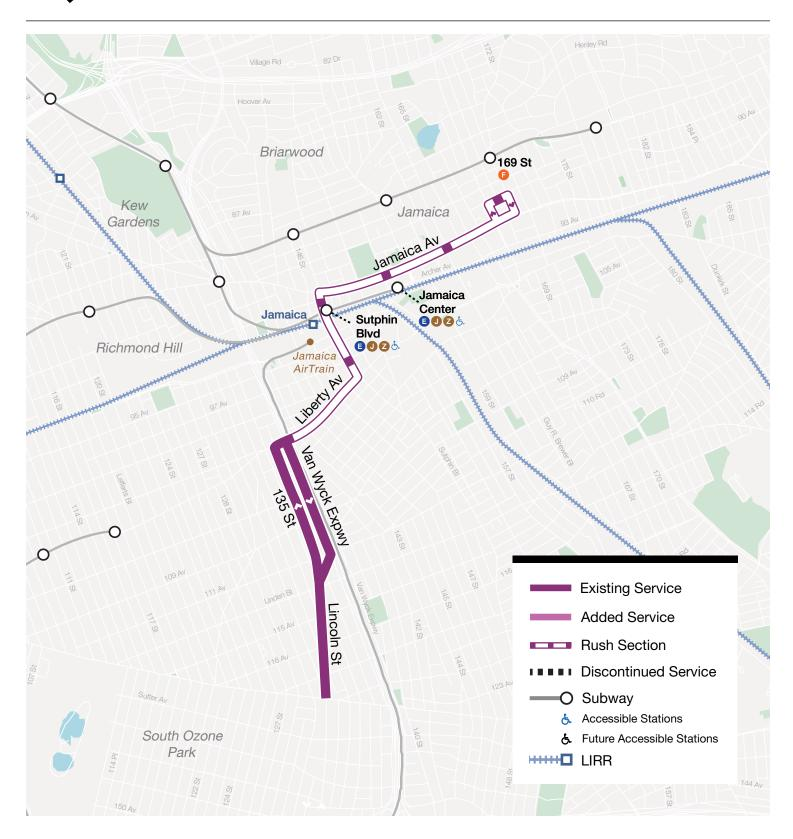
	Service Span	Overnight	Early Morning	AM Peak	Midday	PM Peak	Evening	Late Evening
WEEKDAY		12 am - 4 am	4 am - 6 am	6 am - 9 am	9 am - 3 pm	3 pm - 7 pm	7 pm - 9 pm	9 pm - 12 am
Existing	5:00 AM - 12:50 AM	-	12	7	14	9	11	26
Proposed	5:00 AM - 12:55 AM	-	12	7	14	9	11	26
SATURDAY								
Existing	5:00 AM - 1:10 AM	-	30	20	17	15	20	30
Proposed	4:55 AM - 1:10 AM	-	30	20	17	15	20	30
SUNDAY							-	
Existing	5:00 AM - 12:55 AM	-	30	30	21	20	24	30
Proposed	5:00 AM - 12:55 AM	-	30	30	21	20	24	30

*Frequencies indicate how often the bus arrives on average in the peak direction in minutes.

no change added service reduced service

RUSH

Q9 Jamaica – South Ozone Park



Q9 Jamaica – South Ozone Park

NORTHBOUND to Jamaica

On	Street/At Street	Proposal Note	Connections
1	Lincoln St/Rockaway Blvd	Кеер	Q7,Q10
	Lincoln St/Foch Blvd	Removed to improve speed & reliability	
2	Lincoln St/116 Av	Кеер	
3	Lincoln St/115 Av	Кеер	Q51
4	Lincoln St/Linden Blvd	Кеер	Q51
	135 St/111 Av	Removed to improve speed & reliability	
5	135 St/109 Av	Кеер	Q41
	135 St/107 Av	Removed to improve speed & reliability	
	135 St/105 Av	Removed to improve speed & reliability	
6	Liberty Av/Van Wyck Expwy	Кеер	QM64
	Liberty Av/Remington St	Removed to provide nonstop "Rush" service	
	Liberty Av/Inwood St	Removed to provide nonstop "Rush" service	
	Liberty Av/Liverpool St	Removed to provide nonstop "Rush" service	
7	Sutphin Blvd/Liberty Av	Кеер	Q6, Q40, Q41, Q60, Q112
	Sutphin Blvd/95 Av	Removed to provide nonstop "Rush" service	
8	Sutphin Blvd/Archer Av	Кеер	 D 2, LIRR, AirTrain JFK, Q1, Q6, Q20, Q24, Q25, Q30, Q31, Q43, Q44-SBS, Q54, Q56, Q60, Q65, Q75
	Jamaica Av/148 St	Removed to provide nonstop "Rush" service	
9	Jamaica Av/153 St	Кеер	 Q30, Q31, Q4, Q5, Q20, Q24, Q30, Q31, Q41, Q42, Q44-SBS, Q56, Q75, Q83, Q84, Q85, Q86, Q87, Q89, Q111, Q112, Q113, Q114, Q115
10	Jamaica Av/162 St	Кеер	Q20, Q30, Q31, Q41, Q42, Q54, Q56, Q75, Q110, Q112, Q113, Q114, Q115
	Jamaica Av/165 St	Removed to provide nonstop "Rush" service	
	168 St/Jamaica Av	Removed to provide nonstop "Rush" service	
	165 St Terminal/MTA Bus Stand	Removed due to new routing	
11	168 St/Terminal S	Newstoplocation	Q2, Q3, Q17, Q30, Q31, Q36, Q75, Q76, Q77, Q82, Q110

SOUTHBOUND to South Ozone Park

On	Street/At Street	Proposal Note	Connections
	165 St Terminal/Q9 Stand	Removed due to new routing	
1	169 St/Terminal S	Newstoplocation	Q2, Q3, Q17, Q30, Q31, Q36, Q54, Q56, Q75, Q76, Q77, Q82, Q110
	Jamaica Av/164 St	Removed to provide nonstop "Rush" service	
2	Jamaica Av/162 St	Кеер	Q6, Q8, Q20, Q30, Q31, Q41, Q42, Q54, Q56, Q75, Q110, Q112, Q113, Q114, Q115
	Jamaica Av/160 St	Removed to provide nonstop "Rush" service	
3	Jamaica Av/150 St	Кеер	Q20, Q24, Q25, Q31, Q41, Q42, Q44-SBS, Q56, Q65, Q83, Q84, Q112, Q115
4	Sutphin Blvd/Jamaica Av	Кеер	 Q2, LIRR, Q1, Q6, Q8, Q20, Q24, Q30, Q31, Q40, Q41, Q43, Q44-SBS, Q54, Q56, Q60, Q75
5	Sutphin Blvd/97 Av	Кеер	Q24, Q25, Q40, Q65, Q112
	Liberty Av/101 Av	Removed to provide nonstop "Rush" service	
	Liberty Av/Allendale St	Removed to provide nonstop "Rush" service	
	Liberty Av/Remington St	Removed to provide nonstop "Rush" service	
6	Van Wyck Expwy/Liberty Av	Кеер	Q112, QM64
	Van Wyck Expwy/105 Av	Removed to improve speed & reliability	
	Van Wyck Expwy/107 Av	Removed to improve speed & reliability	
7	Van Wyck Expwy/109 Av	Кеер	Q41
	Van Wyck Expwy/111 Av	Removed to improve speed & reliability	
8	Lincoln St/Linden Blvd	Кеер	Q51
9	Lincoln St/115 Av	Кеер	Q51
10	Lincoln St/116 Av	Кеер	
	Lincoln St/Foch Blvd	Removed to improve speed & reliability	
11	Lincoln St/Rockaway Blvd	Keep	Q7, Q10

RUSH

Q10 Kew Gardens – JFK Airport

PROPOSED ROUTE SUMMARY

The Q10 will maintain its existing local branch routing between Kew Gardens and JFK Airport. The route will have limited-stop Rush service along Lefferts Blvd. The new Q80 will replace the Q10 limited branch and provide local service along Lefferts Blvd.

What's changed since the Proposed Final Plan?



Restored existing local branch routing as a Rush route in response to public feedback

EXISTING ROUTES

Q10

PROPOSED CONNECTIONS

LIRR

AirTrain JFK

B15, Q3, Q7, Q8, Q9, Q24, Q37, Q41, Q45, Q46, Q48, Q51, Q54, Q55, Q56, Q60, Q112

AVERAGE STOP SPACING

Existing: 931 ft

Proposed: 1,005 ft

PROPOSED FREQUENCIES* AND HOURS OF OPERATION

	Service Span	Overnight	Early Morning	AM Peak	Midday	PM Peak	Evening	Late Evening
WEEKDAY		12 am - 4 am	4 am - 6 am	6 am - 9 am	9 am - 3 pm	3 pm - 7 pm	7 pm - 9 pm	9 pm - 12 am
				_		_	_	
Existing	24 hours	18	12	5	12	6	7	12
Proposed	24 hours	30	17	8	10	9	10	26
SATURDAY								
Existing	24 hours	20	15	13	11	11	12	16
Proposed	24 hours	30	20	13	10	10	11	26
SUNDAY								
Existing	24 hours	20	17	15	12	11	15	16
Proposed	24 hours	30	20	16	10	10	13	26

*Frequencies indicate how often the bus arrives on average in the peak direction in minutes.

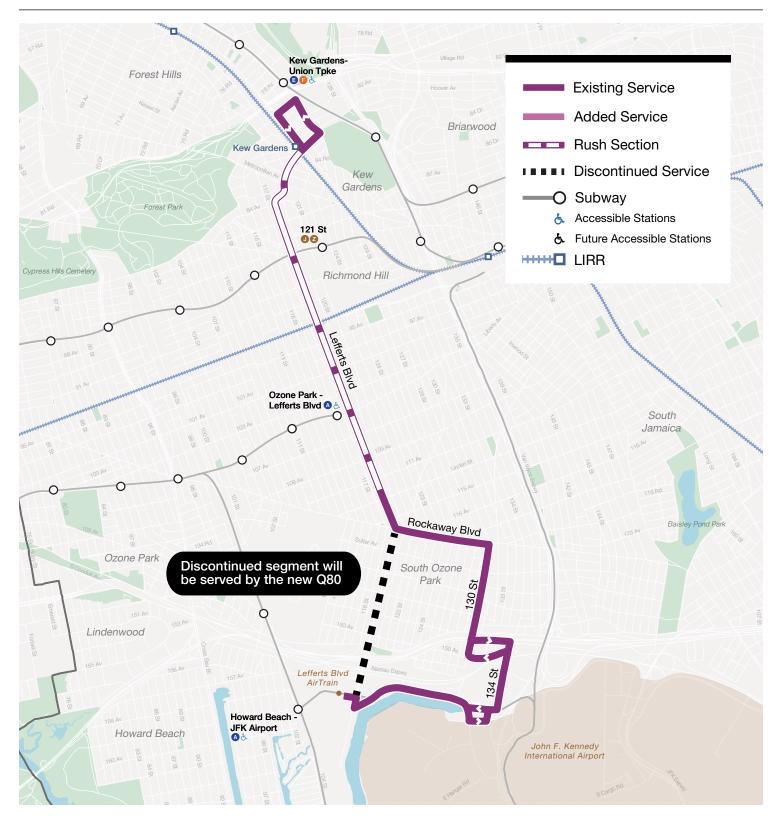
no change added service reduced service

Existing Q10 frequencies reflect service levels on the Q10 Local branch that travels to/from JFK Airport via Rockaway Blvd and 130 St.

Queens Bus Network Redesign

RUSH

Q10 Kew Gardens – JFK Airport



Q10 Kew Gardens – JFK Airport

NORTHBOUND to Kew Gardens

On	Street/At Street	Proposal Note	Connections
1	Lefferts Blvd/Air Train Station	Кеер	AirTrain JFK, B15, Q3
2	134 St/155 Av	Кеер	
3	134 St/150 Av	Кеер	
4	150 Av/149 Av	Кеер	
5	130 St/150 Av	Кеер	
6	130 St/135 Av	Кеер	Q37
7	130 St/133 Av	Кеер	Q37, QM18
8	130 St/Sutter Av	Кеер	
9	Rockaway Blvd/128 St	Кеер	Q9
10	Rockaway Blvd/125 St	Newstoplocation	
	Rockaway Blvd/Foch Blvd	Removed to improve speed & reliability	
11	Rockaway Blvd/122 St	Кеер	
	Lefferts Blvd/150 Av	Removed due to new routing	
	Lefferts Blvd/135 Av	Removed due to new routing	
12	Lefferts Blvd/Rockaway Blvd	Кеер	Q7,Q37
13	Lefferts Blvd/Linden Blvd	Кеер	Q51
	Lefferts Blvd/111 Av	Removed to provide nonstop "Rush" service	
14	Lefferts Blvd/109 Av	Кеер	Q41
	Lefferts Blvd/107 Av	Removed to provide nonstop "Rush" service	
15	Lefferts Blvd/Liberty Av	Кеер	(A),Q112
	Lefferts Blvd/103 Av	Removed to provide nonstop "Rush" service	
16	Lefferts Blvd/101 Av	Кеер	Q8
	Lefferts Blvd/95 Av	Removed to provide nonstop "Rush" service	
17	Lefferts Blvd/94 Av	Кеер	Q24
	Lefferts Blvd/91 Av	Removed to provide nonstop "Rush" service	
	Lefferts Blvd/89 Av	Removed to provide nonstop "Rush" service	
18	Lefferts Blvd/Jamaica Av	Кеер	J Z , Q55, Q56
	Lefferts Blvd/Hillside Av	Removed to provide nonstop "Rush" service	
	Lefferts Blvd/85 Av	Removed to provide nonstop "Rush" service	
	Lefferts Blvd/84 Av	Removed to provide nonstop "Rush" service	
19	Lefferts Blvd/Metropolitan Av	Кеер	Q54

NORTHBOUND to Kew Gardens

On	Street/At Street	Proposal Note	Connections
	Lefferts Blvd/Cuthbert Rd	Removed to provide nonstop "Rush" service	
20	Lefferts Blvd/Austin St	Кеер	LIRR
	Kew Gardens Rd/82 Rd	Removed to provide nonstop "Rush" service	
	Kew Gardens Rd/82 Av	Removed to provide nonstop "Rush" service	
21	Kew Gardens Rd/80 Rd	Кеер	 B, Q37, Q45, Q46, Q48, Q60, QM18, QM63, QM64, QM65, QM68

SOUTHBOUND to JFK Airport

1	Kew Gardens Rd/80 Rd	Кеер	(E) (D), Q37, Q45, Q46, Q48, Q60, QM18, QM63, QM64, QM65, QM68
	80 Rd/Austin St	Removed to provide nonstop "Rush" service	
	Austin St/82 Av	Removed to provide nonstop "Rush" service	
2	Austin St/Mowbray Dr	Кеер	LIRR, QM18
	Lefferts Blvd/Austin St	Removed due to new routing	
	Lefferts Blvd/83 Av	Removed to provide nonstop "Rush" service	
3	Lefferts Blvd/Metropolitan Av	Кеер	Q54
	Lefferts Blvd/84 Av	Removed to provide nonstop "Rush" service	
	Lefferts Blvd/85 Av	Removed to provide nonstop "Rush" service	
	Lefferts Blvd/Hillside Av	Removed to provide nonstop "Rush" service	
4	Lefferts Blvd/Jamaica Av	Кеер	Q55, Q56
	Lefferts Blvd/89 Av	Removed to provide nonstop "Rush" service	
	Lefferts Blvd/91 Av	Removed to provide nonstop "Rush" service	
5	Lefferts Blvd/Atlantic Av	Кеер	Q24
	Lefferts Blvd/95 Av	Removed to provide nonstop "Rush" service	
6	Lefferts Blvd/101 Av	Кеер	Q8
	Lefferts Blvd/103 Av	Removed to provide nonstop "Rush" service	
7	Lefferts Blvd/Liberty Av	Кеер	(A),Q112
	Lefferts Blvd/107 Av	Removed to provide nonstop "Rush" service	

SOUTHBOUND to JFK Airport

On	Street/At Street	Proposal Note	Connections
8	Lefferts Blvd/109 Av	Кеер	Q41
	Lefferts Blvd/111 Av	Removed to provide nonstop "Rush" service	
9	Lefferts Blvd/Linden Blvd	Кеер	Q51, QM18
10	Lefferts Blvd/115 Av	Кеер	Q7,Q37
	Lefferts Blvd/135 Av	Removed due to new routing	
	Lefferts Blvd/150 Av	Removed due to new routing	
11	Rockaway Blvd/121 St	Кеер	Q37
	Rockaway Blvd/122 Pl	Removed to improve speed & reliability	
12	Rockaway Blvd/124 St	Кеер	
	Rockaway Blvd/126 St	Removed to improve speed & reliability	
13	Rockaway Blvd/128 St	Кеер	Q9
14	130 St/Sutter Av	Кеер	
15	130 St/133 Av	Кеер	Q37, QM18
16	130 St/135 Av	Кеер	Q37
17	South Conduit Av/130 St	Кеер	Q37, QM18
18	134 St/149 Av	Кеер	
	150 Av/149 Av	Removed due to new routing	
19	134 St/150 Av	Кеер	
20	134 St/155 Av	Кеер	
21	130 Pl/Bergen Rd	Кеер	
22	Lefferts Blvd/AirTrain Station	Кеер	AirTrain JFK, B15, Q3

LOCAL

Woodhaven Boulevard Woodhaven Boulevard Service between Elmhurst and Howard Beach

PROPOSED ROUTE SUMMARY

The Q11 will be combined with the Q21 to provide more frequent service to Lindenwood, Old Howard Beach, and Hamilton Beach. Service will be split between three main variants:

- Daytime trips between Queens Center Mall and Pitkin Av
- Daytime and overnight trips between Queens Center Mall and 157 Av via Lindenwood
- Daytime trips between Queens Center Mall and Old Howard Beach via Hamilton Beach in both directions

Existing Q11 service between 157 Av and Pitkin Av will be discontinued. Riders can instead use the A train, the Q52/Q53 SBS, or the new Q11.

PROPOSED FREQUENCIES* AND HOURS OF OPERATION

What's changed since the Proposed Final Plan?

Stop changes in response to public feedback

EXISTING ROUTES

Q11.Q21

PROPOSED CONNECTIONS

AirTrain JFK

Q7, Q8, Q14, Q23, Q24, Q29, Q38, Q41, Q51, Q52-SBS, Q53-SBS, Q54, Q55, Q56, Q59, Q60, Q88, Q98, Q112

AVERAGE STOP SPACING

Existing: 975 ft

Proposed: 1,267 ft

Service Span Overnight AM Peak Midday PM Peak Evening **Early Morning** Late Evening 12 am - 4 am 4 am - 6 am 6 am - 9 am 9 am - 3 pm 3 pm - 7 pm 7 pm - 9 pm 9 pm - 12 am **WEEKDAY** 24 hours 14 Existing 48 20 9 10 17 26 7 24 hours 30 17 8 10 10 20 Proposed **SATURDAY** Existing 24 hours 48 30 30 30 30 30 36 16 15 Proposed 24 hours 30 24 15 15 23 **SUNDAY** Existing 24 hours 48 30 30 30 30 30 36 15 15 23 24 hours 27 30 15 15 Proposed

*Frequencies indicate how often the bus arrives on average in the peak direction in minutes.

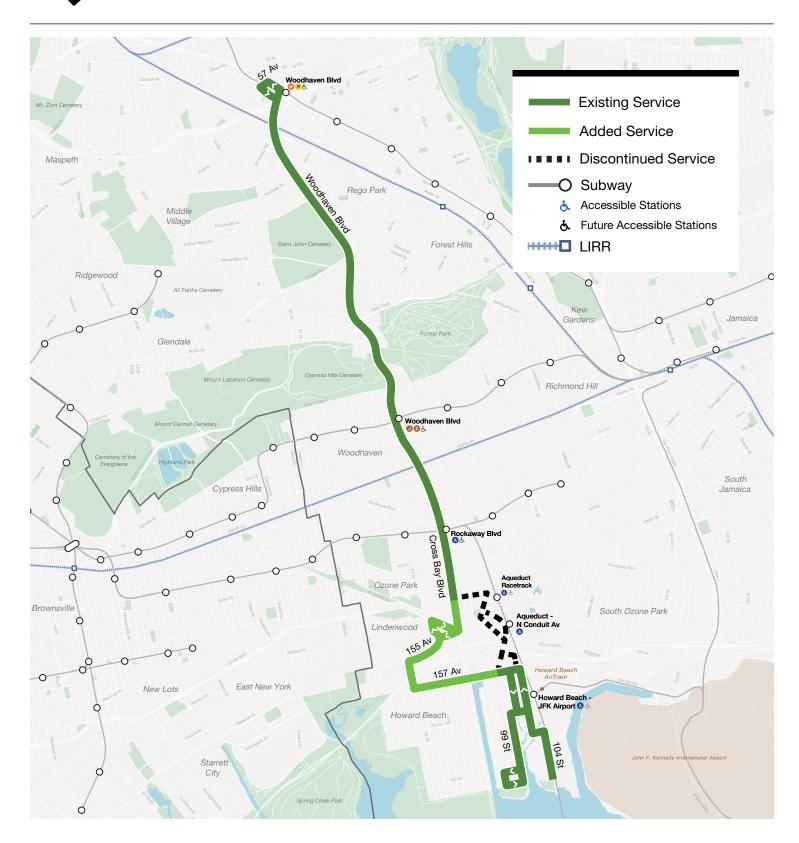
no change added service reduced service

Existing and proposed Q11 frequencies reflect service levels on Woodhaven/Cross Bay Blvds from Queens Center Mall to Pitkin Av.

Queens Bus Network Redesign

LOCAL

Q11 Woodhaven Boulevard Service between Elmhurst and Howard Beach



Q11 Woodhaven Boulevard

NORTHBOUND to Elmhurst

On	Street/At Street	Proposal Note	Connections
1	165 Av/96 St	Кеер	
	165 Av/98 St	Removed to improve speed & reliability	
2	99 St/164 Av	Кеер	
	99 St/163 Av	Removed to improve speed & reliability	
3	99 St/162 Av	Кеер	
	99 St/161 Av	Removed to improve speed & reliability	
4	99 St/160 Av	Кеер	
5	102 St/Broadway	Кеер	
6	104 St/1 St	Кеер	
7	104 St/Rau Ct	Кеер	
8	104 St/164 Av	Кеер	
9	104 St/164 Dr	Кеер	
	104 St/165 Av	Removed to improve speed & reliability	
	104 St/165 Av	Removed to improve speed & reliability	
	104 St/Davenport Ct	Removed to improve speed & reliability	
	104 St/1 St	Removed to improve speed & reliability	
10	102St/Broadway	Кеер	
	102 St/160 Av	Removed to improve speed & reliability	
11	102 St/159 Rd	Кеер	A, AirTrain JFK
	102 St/159 Av	Removed to improve speed & reliability	
12	102 St/158 Av	Кеер	QM15
	156 Av/99 St	Removed due to new routing	
	Cohancy St/155 Av	Removed due to new routing	
	Albert Rd/99 Pl	Removed due to new routing	
	Albert Rd/Centreville St	Removed due to new routing	
	Centreville St/Eckford Av	Removed due to new routing	
	Centreville St/Pitkin Av	Removed due to new routing	
	Pitkin Av/96 St	Removed due to new routing	
13	157 Av/Cohancy St	Added at existing bus stop	
14	157 Av/Cross Bay Blvd	Added at existing bus stop	Q52-SBS, Q53-SBS
15	157 Av/89 St	Added at existing bus stop	
16	157 Av/84 St	Added at existing bus stop	
17	84 St/155 Av	Added at existing bus stop	
18	155 Av/89 St	Added at existing bus stop	
19	89 St/151 Av	Added at existing bus stop	
20	Cross Bay Blvd/149 Av	Added at existing bus stop	B15, Q52-SBS, Q53-SBS
21	Cross Bay Blvd/Pitkin Av	Кеер	Q52-SBS, Q53-SBS
	Cross Bay Blvd/Linden Blvd	Removed to improve speed and reliability	/

NORTHBOUND to Elmhurst

On	Street/At Street	Proposal Note	Connections
22	Cross Bay Blvd/Sutter Av	Кеер	Q112
23	Cross Bay Blvd/Rockaway Blvd	Кеер	(A), Q7, Q41, Q51, Q52-SBS, Q53-SBS, Q112
24	Woodhaven Blvd/101 Av	Кеер	Q8, Q52-SBS, Q53-SBS
	Woodhaven Blvd/97 Av	Removed to improve speed & reliability	
25	Woodhaven Blvd/Atlantic Av	Кеер	Q24, Q52-SBS, Q53-SBS
	Woodhaven Blvd/91 Av	Removed to improve speed & reliability	
26	Woodhaven Blvd/89 Av	Кеер	Q52-SBS, Q53-SBS
27	Woodhaven Blvd/Jamaica Av	Кеер	1 2 , Q52-SBS, Q53-SBS, Q56
28	Woodhaven Blvd/85 Rd	Кеер	Q52-SBS, Q53-SBS
29	Woodhaven Blvd/Forest Park Dr	Кеер	Q52-SBS, Q53-SBS, Q55
30	Woodhaven Blvd/Myrtle Av	Added at existing bus stop	Q52-SBS, Q53-SBS, Q55, QM15
31	Woodhaven Blvd/81 Rd	Кеер	
32	Woodhaven Blvd/Metropolitan Av	Кеер	Q23, Q52-SBS, Q53-SBS, Q54, QM12, QM42
33	Woodhaven Blvd/68 Rd	Кеер	
34	Woodhaven Blvd/66 Rd	Кеер	
35	Woodhaven Blvd/65 Av	Кеер	
36	Woodhaven Blvd/63 Dr	Кеер	Q38, Q52-SBS, Q53-SBS
37	Woodhaven Blvd/62 Rd	Кеер	Q29, QM15
38	Woodhaven Blvd/Alderton St	Кеер	Q14, Q29, QM24, QM25, QM34
39	Woodhaven Blvd/Wetherole St	Кеер	QM10, QM11, QM12, QM40, QM42
40	Queens Blvd/59 Av	Кеер	 R, Q14, Q52-SBS, Q53- SBS, Q59, Q60, Q88, Q98, QM10, QM11, QM12, QM40, QM42, QM63
41	Hoffman Dr/Woodhaven Blvd	Кеер	 R, Q14, Q29, Q52-SBS, Q53-SBS, Q59, Q60, Q88, Q98, QM10, QM11, QM12, QM40, QM42, QM63

SOUTHBOUND to Howard Beach

1	Hoffman Dr/Woodhaven Blvd	Кеер	 R, Q14, Q29, Q52-SBS, Q53-SBS, Q59, Q60, Q88, Q98, QM10, QM11, QM12, QM40, QM42, QM63
2	Woodhaven Blvd/61Rd	Кеер	Q14, QM24, QM25, QM34
3	Woodhaven Blvd/62 Rd	Кеер	
4	Woodhaven Blvd/Penelope Av	Кеер	Q38, Q52-SBS, Q53-SBS
5	Woodhaven Blvd/Furmanville Av	Кеер	

SOUTHBOUND to Howard Beach

On	Street/At Street	Proposal Note	Connections		
6	Woodhaven Blvd/66 Av	Кеер			
7	Woodhaven Blvd/Yellowstone Blvd	Кеер	Q52-SBS, Q53-SBS		
8	Woodhaven Blvd/Metropolitan Av	Кеер	Q23, Q52-SBS, Q53-SBS, Q54, QM12, QM42		
9	Woodhaven Blvd/81Av	Кеер	Q55		
10	Woodhaven Blvd/Myrtle Av	Кеер	Q52-SBS, Q53-SBS, Q55, QM15		
11	Woodhaven Blvd/Forest Park Dr	Кеер	Q52-SBS, Q53-SBS, Q55		
12	Woodhaven Blvd/85 Rd	Кеер	Q52-SBS, Q53-SBS		
13	Woodhaven Blvd/Jamaica Av	Кеер	1 2 , Q52-SBS, Q53-SBS, Q56		
14	Woodhaven Blvd/89 Av	Кеер	Q52-SBS, Q53-SBS		
	Woodhaven Blvd/91Av	Removed to improve speed & reliability			
15	Woodhaven Blvd/Atlantic Av	Кеер	Q24, Q52-SBS, Q53-SBS		
	Woodhaven Blvd/97 St	Removed to improve speed & reliability			
16	Woodhaven Blvd/101 Av	Кеер	Q8, Q52-SBS, Q53-SBS		
17	Cross Bay Blvd/Liberty Av	Кеер	(A), Q7, Q41, Q51, Q52-SBS, Q53-SBS, Q112		
18	Cross Bay Blvd/Sutter Av	Кеер	Q112		
	Cross Bay Blvd/Doxsey Pl	Removed to improve speed & reliability			
	Pitkin Av/Cross Bay Blvd	Removed due to new routing			
	Pitkin Av/96 St	Removed due to new routing			
	Centreville St/149 Av	Removed due to new routing			
	Eckford Av/Raleigh St	Removed due to new routing			
	Cohancy St/99 Pl	Removed due to new routing			
	Cohancy St/N Conduit Av	Removed due to new routing			
	155 Av/99 St	Removed due to new routing			
19	Cross Bay Blvd/Pitkin Av	Added at existing bus stop	Q52-SBS, Q53-SBS		
20	Cross Bay Blvd/149 Av	Added at existing bus stop	B15, Q52-SBS, Q53-SBS		
21	155 Av/89 St	Added at existing bus stop			
22	84 St/155 Av	Added at existing bus stop			
23	84 St/157 Av	Added at existing bus stop			
24	157 Av/89 St	Added at existing bus stop			
25	157 Av/Cross Bay Blvd	Added at existing bus stop	Q52-SBS, Q53-SBS		
26	157 Av/99 St	Added at existing bus stop			
	101 St/157 Av	Removed to improve speed & reliability			
	101 St/158 Av	Removed to improve speed & reliability			
27	101 St/159 Av	Кеер	A, AirTrain JFK		
28	101 St/160 Av	Кеер			
29	102 St/Broadway	Кеер			
30	104 St/1 St	Кеер			

SOUTHBOUND to Howard Beach

On	Street/At Street	Proposal Note	Connections
31	104 St/Rau Ct	Кеер	
32	104 St/164 Av	Кеер	
33	104 St/164 Dr	Кеер	
	104 St/165 Av	Removed to improve speed & reliability	
	104 St/165 Av	Removed to improve speed & reliability	
	104 St/Davenport Ct	Removed to improve speed & reliability	
	104 St/1 St	Removed to improve speed & reliability	
34	102 St/Broadway	Кеер	
35	99 St/160 Av	Кеер	
	99 St/161 Av	Removed to improve speed & reliability	
36	99 St/162 Av	Кеер	
	99 St/163 Av	Removed to improve speed & reliability	
37	99 St/164 Av	Кеер	
	164 Av/97 St	Removed to improve speed & reliability	
	96 St/164 Av	Removed to improve speed & reliability	
38	165 Av/96 St	Кеер	

LIMITED

Q12 Northern Boulevard East Service between Little Neck and Flushing

PROPOSED ROUTE SUMMARY

The Q12 will be rerouted on its western end to provide all-day frequent service along Northern Blvd between Little Neck and Flushing. Existing Q12 service on Sanford Av will be discontinued and replaced by the Q13 and Q65.

What's changed since the Proposed Final Plan?



Minor stop changes in response to public feedback

EXISTING ROUTES

Q12, Q13

PROPOSED CONNECTIONS

7

LIRR

Q13, Q15, Q16, Q17, Q19, Q20, Q25, Q26, Q27, Q28, Q31, Q36, Q44-SBS, Q50, Q61, Q63, Q65, Q66, Q76, Q90

AVERAGE STOP SPACING

Existing: 884 ft

Proposed: 1,372 ft

PROPOSED FREQUENCIES* AND HOURS OF OPERATION

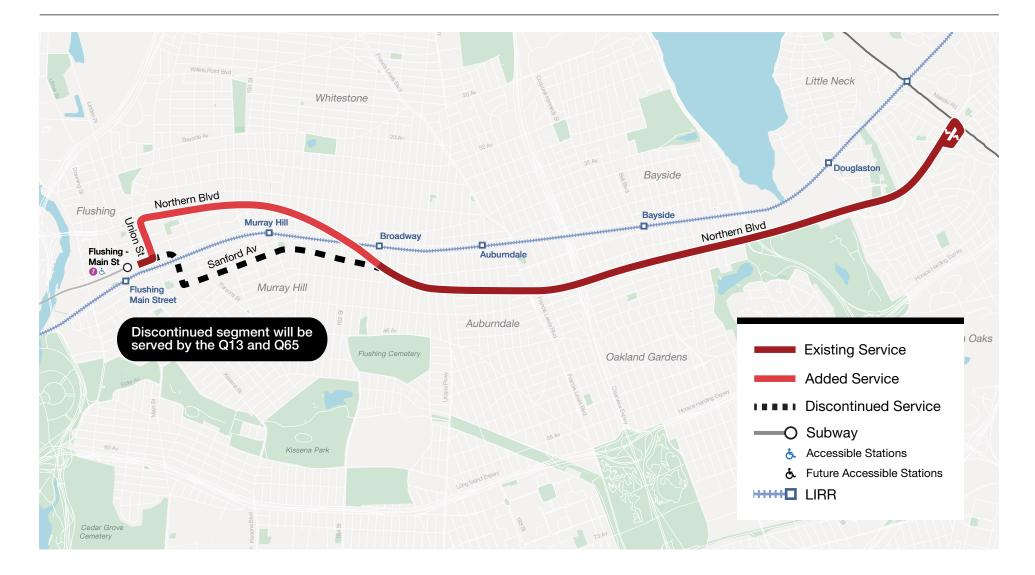
	Service Span	Overnight	Early Morning	AM Peak	Midday	PM Peak	Evening	Late Evening
WEEKDAY		12 am - 4 am	4 am - 6 am	6 am - 9 am	9 am - 3 pm	3 pm - 7 pm	7 pm - 9 pm	9 pm - 12 am
Existing	24 hours	34	15	8	10	9	8	10
Proposed	24 hours	34	15	8	10	9	8	11
SATURDAY								
Existing	24 hours	40	30	11	10	10	10	12
Proposed	24 hours	40	30	11	10	10	10	14
SUNDAY								
Existing	24 hours	48	40	15	10	10	10	14
Proposed	24 hours	48	40	15	10	10	10	15
		10					10	10

*Frequencies indicate how often the bus arrives on average in the peak direction in minutes.

no change added service reduced service

LIMITED

Q12 Northern Boulevard East Service between Little Neck and Flushing



Q12 Northern Boulevard East

EASTBOUND to Little Neck

On	Street/At Street	Proposal Note	Connections
1	Roosevelt Av/Main St	Added at existing bus stop	 Q13, Q15, Q16, Q17, Q19, Q20, Q25, Q26, Q27, Q28, Q44-SBS, Q50, Q61, Q63, Q65, Q66, Q90
	Roosevelt Av/Union St	Removed to improve speed & reliability	
	Roosevelt Av/Bowne St	Removed due to new routing	
	Bowne St/41 Av	Removed due to new routing	
	Sanford Av/Bowne St	Removed due to new routing	
	Sanford Av/Parsons Blvd	Removed due to new routing	
	Sanford Av/147 St	Removed due to new routing	
	Sanford Av/149 St	Removed due to new routing	
	Sanford Av/Murray St	Removed due to new routing	
	Sanford Av/156 St	Removed due to new routing	
	Sanford Av/158 St	Removed due to new routing	
	Sanford Av/160 St	Removed due to new routing	
	Sanford Av/162 St	Removed due to new routing	
	Sanford Av/165 St	Removed due to new routing	
2	Union St/Northern Blvd	Added at existing bus stop	Q16, Q20, Q44-SBS
	Northern Blvd/Bowne St	Removed to improve speed & reliability	
3	Northern Blvd/Parsons Blvd	Added at existing bus stop	
4	Northern Blvd/147 St	Added at existing bus stop	
	Northern Blvd/149 St	Removed to improve speed & reliability	
5	Northern Blvd/150 St	Added at existing bus stop	Q15
	Northern Blvd/Murray St	Removed to improve speed & reliability	
6	Northern Blvd/154 St	Added at existing bus stop	
	Northern Blvd/Roosevelt Av	Removed to improve speed & reliability	
	Northern Blvd/157 St	Removed to improve speed & reliability	
7	Northern Blvd/159 St	Added at existing bus stop	
8	Northern Blvd/163 St	Added at existing bus stop	LIRR, Q13, Q28, Q65
	Northern Blvd/166 St	Removed to improve speed & reliability	
9	Northern Blvd/168 St	Кеер	
	Northern Blvd/171St	Removed to improve speed & reliability	
	Northern Blvd/Auburndale Ln	Removed to improve speed & reliability	
10	Northern Blvd/Utopia Pkwy	Кеер	
	Northern Blvd/192 St	Removed to improve speed & reliability	
11	Northern Blvd/194 St	Кеер	
	Northern Blvd/196 St	Removed to improve speed & reliability	
12	Northern Blvd/Francis Lewis Blvd	Keep	Q76

EASTBOUND to Little Neck

On	Street/At Street	Proposal Note	Connections
	Northern Blvd/202 St	Removed to improve speed & reliability	
13	Northern Blvd/204 St	Кеер	
	Northern Blvd/Clearview Expwy	Removed to improve speed & reliability	
14	Northern Blvd/Corporal Kennedy St	Кеер	
	Northern Blvd/211St	Removed to improve speed & reliability	
15	Northern Blvd/Bell Blvd	Кеер	Q13,Q31
	Northern Blvd/215 St	Removed to improve speed & reliability	
16	Northern Blvd/217 St	Кеер	
	Northern Blvd/Springfield Blvd	Removed to improve speed & reliability	
	Northern Blvd/220 Pl	Removed to improve speed & reliability	
17	Northern Blvd/223 St	Кеер	
18	Northern Blvd/Alley Pond Environmental Center	Кеер	
19	Northern Blvd/232 St	Кеер	
	Northern Blvd/Alameda Av	Removed to improve speed & reliability	
20	Northern Blvd/243 St	Кеер	
21	Northern Blvd/Marathon Pkwy	Кеер	
22	Northern Blvd/Browvale Ln	Кеер	Q36
23	Pembroke Av/Glenwood St	Кеер	Q36

WESTBOUND to Flushing

1	Northern Blvd/Westmoreland St	Кеер	Q36
2	Northern Blvd/Little Neck Pkwy	Кеер	Q36
3	Northern Blvd/Marathon Pkwy	Кеер	
	Northern Blvd/244 St	Removed to improve speed & reliability	
4	Northern Blvd/Douglaston Pkwy	Кеер	
5	Northern Blvd/232 St	Кеер	
6	Northern Blvd/227 St	Кеер	
7	Northern Blvd/223 St	Кеер	
	Northern Blvd/221St	Removed to improve speed & reliability	
8	Northern Blvd/219 St	Кеер	
	Northern Blvd/217 St	Removed to improve speed & reliability	
	Northern Blvd/215 Pl	Removed to improve speed & reliability	
9	Northern Blvd/Bell Blvd	Keep	Q13,Q31
10	Northern Blvd/Corporal Kennedy St	Keep	
	Northern Blvd/Clearview Expwy	Removed to improve speed & reliability	
11	Northern Blvd/204 St	Keep	
	Northern Blvd/202 St	Removed to improve speed & reliability	
12	Northern Blvd/Francis Lewis Blvd	Кеер	Q76
	Northern Blvd/196 St	Removed to improve speed & reliability	
13	Northern Blvd/194 St	Keep	

WESTBOUND to Flushing

On	Street/At Street	Proposal Note	Connections
	Northern Blvd/192 St	Removed to improve speed & reliability	
14	Northern Blvd/189 St	Кеер	
	Northern Blvd/171St	Removed to improve speed & reliability	
15	Northern Blvd/169 St	Кеер	
	Northern Blvd/165 St	Removed to improve speed & reliability	
16	Northern Blvd/Station Rd	Added at existing bus stop	LIRR, Q13, Q28, Q65
17	Northern Blvd/159 St	Removed to improve speed & reliability	
18	Northern Blvd/154 St	Added at existing bus stop	
	Northern Blvd/Murray St	Removed to improve speed & reliability	
19	Northern Blvd/150 St	Added at existing bus stop	Q15
	Northern Blvd/149St	Removed to improve speed & reliability	
20	Northern Blvd/147 St	New stop location	
21	Northern Blvd/Parsons Blvd	Кеер	
	Northern Blvd/Bowne St	Removed to improve speed & reliability	
22	Union St/Northern Blvd	Added at existing bus stop	Q20,Q44-SBS
	Sanford Av/165 St	Removed due to new routing	
	Sanford Av/162 St	Removed due to new routing	
	Sanford Av/160 St	Removed due to new routing	
	Sanford Av/158 St	Removed due to new routing	
	Sanford Av/156 St	Removed due to new routing	
	Sanford Av/Murray St	Removed due to new routing	
	Sanford Av/149 St	Removed due to new routing	
	Sanford Av/147 St	Removed due to new routing	
	Sanford Av/Parsons Bl	Removed due to new routing	
	Bowne St/Sanford Av Removed due to new routing		
	Roosevelt Av/Bowne St Removed due to new routing		
23	Roosevelt Av/Union St	Кеер	 Q13, Q15, Q16, Q17, Q25, Q26, Q27, Q28, Q50, Q61, Q65, Q90

Q13 Bell Boulevard Service between Fort Totten and Flushing

PROPOSED ROUTE SUMMARY

The Q13 will be rerouted from Northern Blvd to Sanford Av approaching Flushing. The Q12 and Q28 will provide service on the discontinued segment of Northern Blvd. The Q13 will have limited-stop Rush service along Northern Blvd and Sanford Av. The Q12 will provide local service on Northern Blvd and the Q65 will provide local service on Sanford Av.

What's changed since the Proposed Final Plan?

Minor stop changes in response to public feedback

EXISTING ROUTES

Q12,Q13

PROPOSED CONNECTIONS

0

LIRR

Q12, Q15, Q16, Q17, Q20, Q25, Q26, Q27, Q28, Q31, Q44-SBS, Q50, Q61, Q65, Q76, Q90

AVERAGE STOP SPACING

Existing: 688 ft

Proposed: 1,149 ft

PROPOSED FREQUENCIES* AND HOURS OF OPERATION

	Service Span	Overnight	Early Morning	AM Peak	Midday	PM Peak	Evening	Late Evening
WEEKDAY		12 am - 4 am	4 am - 6 am	6 am - 9 am	9 am - 3 pm	3 pm - 7 pm	7 pm - 9 pm	9 pm - 12 am
Existing	4:40 AM - 2:35 AM	-	17	7	12	10	12	20
Proposed	4:40 AM - 2:35 AM	-	17	7	12	10	12	20
SATURDAY								
Existing	5:10 AM - 2:35 AM	-	30	13	12	12	15	20
Proposed	5:10 AM - 2:35 AM	-	30	13	12	12	15	20
SUNDAY								
Existing	5:10 AM - 2:30 AM	-	30	20	14	18	20	20
Proposed	5:10 AM - 2:35 AM	-	30	20	14	18	20	20

*Frequencies indicate how often the bus arrives on average in the peak direction in minutes.

no change added service reduced service

RUSH

Q13 Bell Boulevard Service between Fort Totten and Flushing



Q13 Bell Boulevard

EASTBOUND to Fort Totten

On	Street/At Street	Proposal Note	Connections
	39 Av/Union St	Removed due to new routing	
	Union St/Northern Blvd	Removed due to new routing	
	Northern Blvd/Bowne St	Removed due to new routing	
	Northern Blvd/Parsons Blvd	Removed due to new routing	
	Northern Blvd/147 St	Removed due to new routing	
	Northern Blvd/149 St	Removed due to new routing	
	Northern Blvd/150 St	Removed due to new routing	
	Northern Blvd/Murray St	Removed due to new routing	
	Northern Blvd/154 St	Removed due to new routing	
	Northern Blvd/Roosevelt Av	Removed due to new routing	
	Northern Blvd/157 St	Removed due to new routing	
	Northern Blvd/159 St	Removed due to new routing	
	Northern Blvd/163 St	Removed due to new routing	
	Northern Blvd/166 St	Removed to provide nonstop "Rush" service	
	Northern Blvd/168 St	Removed to provide nonstop "Rush" service	
	Northern Blvd/171St	Removed to provide nonstop "Rush" service	
1	Roosevelt Av/Union St	Added at existing bus stop	Q12, Q16, Q28, Q61
2	Sanford Av/Bowne St	Added at existing bus stop	Q15
3	Sanford Av/Murray St	Added at existing bus stop	Q15
4	Sanford Av/162 St	Added at existing bus stop	LIRR, Q12, Q65
5	Northern Blvd/Utopia Pkwy	Кеер	
	Northern Blvd/192 St	Removed to provide nonstop "Rush" service	
	Northern Blvd/194 St	Removed to provide nonstop "Rush" service	
	Northern Blvd/196 St	Removed to provide nonstop "Rush" service	
6	Northern Blvd/Francis Lewis Blvd	Кеер	Q76
	Northern Blvd/202St	Removed to provide nonstop "Rush" service	
7	Northern Blvd/204 St	Кеер	
	Northern Blvd/Clearview Expwy	Removed to improve speed & reliability	
8	Northern Blvd/Corporal Kennedy St	Кеер	
	Northern Blvd/211St	Removed to provide nonstop "Rush" service	
9	Bell Blvd/Northern Blvd	Кеер	Q12

EASTBOUND to Fort Totten

On	Street/At Street	Proposal Note	Connections
10	Bell Blvd/42 Av	Кеер	LIRR
	Bell Blvd/40 Av	Removed to improve speed and reliability	
11	Bell Blvd/38 Av	Кеер	
	Bell Blvd/36 Av	Removed to improve speed & reliability	
12	Bell Blvd/35 Av	Кеер	
13	Bell Blvd/33 Rd	Кеер	
	Bell Blvd/33 Av	Removed to improve speed & reliability	
14	Bell Blvd/32 Av	Кеер	
	Bell Blvd/29 Av	Removed to improve speed & reliability	
15	Bell Blvd/28 Av	Кеер	
16	Bell Blvd/24 Av	Кеер	Q28
17	Bell Blvd/23 Av	Кеер	Q28, Q31, QM2, QM32
	Bell Blvd/18 Av	Removed to improve speed & reliability	
18	Bell Blvd/16 Av	Кеер	QM2,QM32
	Bell Blvd/14 Av	Removed to improve speed & reliability	
19	Bell Blvd/212St	Кеер	Q16, QM2, QM32
20	Totten Av/Cross Island Pkwy	Кеер	

WESTBOUND to Flushing

1	Totten Av/Cross Island Pkwy	Кеер	
2	Bell Blvd/212St	Кеер	Q16
	Bell Blvd/14 Av	Removed to improve speed & reliability	
3	Bell Blvd/16 Av	Кеер	
	Bell Blvd/18 Av	Removed to improve speed & reliability	
4	Bell Blvd/23 Av	Кеер	Q28, Q31, QM2, QM32
5	Bell Blvd/24 Av	Кеер	Q28
6	Bell Blvd/28 Av	Кеер	
	Bell Blvd/29 Av	Removed to improve speed & reliability	
7	Bell Blvd/32 Av	Кеер	
8	Bell Blvd/33 Av	Кеер	
	Bell Blvd/33 Rd	Removed to improve speed & reliability	
9	Bell Blvd/35 Av	Кеер	
	Bell Blvd/38 Av	Removed to improve speed & reliability	
10	Bell Blvd/39 Av	Keep	LIRR
11	Bell Blvd/41 Av	Keep	LIRR
	Bell Blvd/43 Av	Removed to improve speed & reliability	
12	Bell Blvd/Northern Blvd	Кеер	Q12
	Northern Blvd/212 St	Removed to provide nonstop "Rush" service	
13	Northern Blvd/Corporal Kennedy St	Кеер	
	Northern Blvd/Clearview Expwy	Removed to improve speed & reliability	

WESTBOUND to Flushing

On	Street/At Street	Proposal Note	Connections
14	Northern Blvd/204 St	Кеер	
	Northern Blvd/202 St	Removed to provide nonstop "Rush" service	
15	Northern Blvd/Francis Lewis Blvd	Кеер	Q76
	Northern Blvd/196 St	Removed to provide nonstop "Rush" service	
	Northern Blvd/194 St	Removed to provide nonstop "Rush" service	
	Northern Blvd/192 St	Removed to provide nonstop "Rush" service	
16	Northern Blvd/189 St	Кеер	
	Northern Blvd/171St	Removed to provide nonstop "Rush" service	
	Northern Blvd/169 St	Removed to provide nonstop "Rush" service	
	Northern Blvd/167 St	Removed to provide nonstop "Rush" service	
	Northern Blvd/165 St	Removed to provide nonstop "Rush" service	
	Northern Blvd/Station Rd	Removed due to new routing	
	Northern Blvd/161St	Removed due to new routing	
	Northern Blvd/159 St	Removed due to new routing	
	Northern Blvd/157 St	Removed due to new routing	
	Northern Blvd/154 St	Removed due to new routing	
	Northern Blvd/Murray St	Removed due to new routing	
	Northern Blvd/150 St	Removed due to new routing	
	Northern Blvd/149 St	Removed due to new routing	
	Northern Blvd/146 St	Removed due to new routing	
	Northern Blvd/Parsons Blvd	Removed due to new routing	
	Northern Blvd/Bowne St	Removed due to new routing	
	Union St/Northern Blvd	Removed due to new routing	
17	Sanford Av/162 St	Added at existing bus stop	Q12
18	Sanford Av/Murray St	Added at existing bus stop	
19	Sanford Av/Parsons Blvd	Added at existing bus stop	Q15, Q26, Q27, Q65
20	Roosevelt Av/Union St	Added at existing bus stop	 Q12, Q16, Q17, Q20, Q25, Q26, Q27, Q28, Q44-SBS, Q50, Q61, Q65, Q90

LOCAL

Q14 East Elmhurst – Ridgewood

PROPOSED ROUTE SUMMARY

The new Q14 will combine the Astoria Blvd-Roosevelt Av segment of the existing Q23 with the northern half of the existing Q38 to improve north-south connections between East Elmhurst and Ridgewood.

What's changed since the Proposed Final Plan?



Minor stop balancing

Southern terminal extended to Forest Av (1) train in response to public feedback and northern terminal shortened to Astoria Blvd (Q23 extended along 108 St and Ditmars Blvd)

EXISTING ROUTES

Q23, Q38

PROPOSED CONNECTIONS

7 M R

B13, B20, Q11, Q19, Q29, Q38, Q39, Q47, Q49, Q52-SBS, Q53-SBS, Q54, Q58, Q59, Q60, Q63, Q66, Q67, Q72, Q88, Q98

AVERAGE STOP SPACING

Existing: N/A

Proposed: 1,179 ft

PROPOSED FREQUENCIES* AND HOURS OF OPERATION

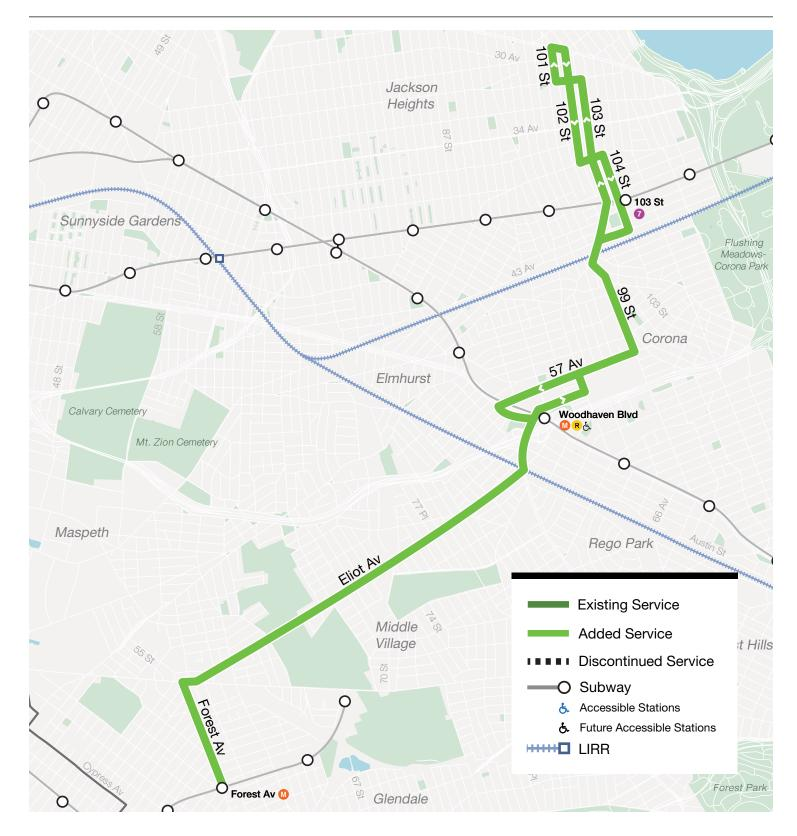
	Service Span	Overnight	Early Morning	AM Peak	Midday	PM Peak	Evening	Late Evening
WEEKDAY		12 am - 4 am	4 am - 6 am	6 am - 9 am	9 am - 3 pm	3 pm - 7 pm	7 pm - 9 pm	9 pm - 12 am
Existing	-	-	-	-	-	-	-	
Proposed	4:00 AM - 1:20 AM	-	17	11	14	9	12	18
SATURDAY								
Existing	-	-	-	-	-	-	-	-
Proposed	4:00 AM - 1:20 AM	-	30	18	15	15	15	20
SUNDAY								
Existing	-	-	-	-	-	-	-	-
Proposed	4:00 AM - 1:20 AM	-	30	16	15	15	17	26

*Frequencies indicate how often the bus arrives on average in the peak direction in minutes.

no change added service reduced service

LOCAL

Q14 East Elmhurst – Ridgewood



Q14 East Elmhurst – Ridgewood

NORTHBOUND to East Elmhurst

On	Street/At Street	Proposal Note	Connections
1	Fairview Av/Forest Av	Added at existing bus stop	MB13, B20, Q39, Q58, Q98
2	Forest Av/Gates Av	Added at existing bus stop	B13
3	Forest Av/Bleecker St	Added at existing bus stop	Q54
4	Metropolitan Av/Forest Av	Added at existing bus stop	
5	Eliot Av/Fresh Pond Rd	Added at existing bus stop	Q39, Q58
6	Eliot Av/64 St	Added at existing bus stop	
7	Eliot Av/67 St	Added at existing bus stop	Q67, QM24, QM25, QM34
8	Eliot Av/69 St	Added at existing bus stop	Q67
9	Eliot Av/74 St	Added at existing bus stop	
10	Eliot Av/77 Pl	Added at existing bus stop	
11	Eliot Av/80 St	Added at existing bus stop	Q47
12	Eliot Av/83 Pl	Added at existing bus stop	
13	Eliot Av/85 St	Added at existing bus stop	Q11, Q29, QM15
14	Woodhaven Blvd/Wetherole St	Added at existing bus stop	QM10, QM11, QM12, QM40, QM42
15	59 Av/92 St	Added at existing bus stop	 R Q11, Q29, Q52-SBS, Q53-SBS, Q59, Q60, Q88, Q98, QM10, QM12, QM40, QM42, QM63
16	59 Av/94 St	Added at existing bus stop	Q59, Q72, Q88, QM10, QM11, QM40
17	57 Av/Junction Blvd	Added at existing bus stop	Q72, Q88, QM10, QM11, QM40
18	57 Av/98 St	New stop location	QM10, QM11, QM40
19	99 St/Lewis Av	Added at existing bus stop	QM10, QM11, QM40
20	99 St/Christie Av	New stop location	
21	Corona Av/99 St	New stop location	Q58
22	National St/43 Av	New stop location	Q58
23	103 St/Roosevelt Av	Added at existing bus stop	7
24	103 St/37 Av	Added at existing bus stop	
25	103 St/34 Av	Newstoplocation	
26	103 St/Northern Blvd	Added at existing bus stop	Q63,Q66
27	32 Av/103 St	Added at existing bus stop	Q49, Q63, Q66
28	101St/31Av	New stop location	Q19, Q49

SOUTHBOUND to Ridgewood

1	31Av/102St	Added at existing bus stop	Q19
2	102 St/Northern Blvd	Added at existing bus stop	Q63, Q66
3	102 St/35 Av	Added at existing bus stop	
4	37 Av/104 St	Added at existing bus stop	

SOUTHBOUND to Ridgewood

On	Street/At Street	Proposal Note	Connections
5	104 St/Roosevelt Av	Added at existing bus stop	0
6	43 Av/102 St	Added at existing bus stop	
7	Corona Av/98 Pl	New stop location	Q58
8	99 St/Christie Av	Added at existing bus stop	
9	99 St/55 Av	Added at existing bus stop	QM10, QM11, QM40
10	57 Av/98 St	Added at existing bus stop	
11	57 Av/Junction Blvd	Added at existing bus stop	Q72
12	57 Av/92 St	Added at existing bus stop	Q11, Q52-SBS, Q53-SBS, Q59, Q60, Q88, Q98, QM10, QM11, QM40
13	Hoffman Dr/Woodhaven Blvd	Added at existing bus stop	 R Q11, Q29, Q52-SBS, Q53- SBS, Q59, Q60, Q88, Q98, QM10, QM11, QM12, QM40, QM42, QM63
14	Eliot Av/85St	Added at existing bus stop	Q11, Q29, QM15
15	Eliot Av/83 Pl	Added at existing bus stop	
16	Eliot Av/80 St	Added at existing bus stop	Q47
17	Eliot Av/77 St	Added at existing bus stop	
18	Eliot Av/74 St	Added at existing bus stop	
19	Eliot Av/69 St	Added at existing bus stop	Q67
20	Eliot Av/67 St	Added at existing bus stop	
21	Eliot Av/Mt Olivet Cres	Added at existing bus stop	Q39, Q58, QM24, QM25, QM34
22	Eliot Av/Fresh Pond Rd	New stop location	Q38, Q39, Q54, Q58, Q67, QM24, QM25, QM34
23	Forest Av/Harman St	Added at existing bus stop	Q54
24	Forest Av/Bleecker St	Added at existing bus stop	
25	Forest Av/Gates Av	Added at existing bus stop	B13
26	Putnam Av/Forest Av	Added at existing bus stop	MB13, Q39, Q58, Q98

LOCAL

Q15 150th Street Service between Beechhurst and Flushing

PROPOSED ROUTE SUMMARY

The Q15 will still serve 150 St between Beechhurst and Flushing via the existing Q15A routing. The route will be streamlined in Whitestone to reduce turns. Existing Q15 service on 154 St will be discontinued and replaced with the new Q61.

What's changed since the Proposed Final Plan?



Minor stop balancing

Restored service to Beechhurst via 10 Av and Powells Cove Blvd in response to public feedback and operational challenges

EXISTING ROUTES

Q15, Q15A

PROPOSED CONNECTIONS

7

LIRR

Q12, Q13, Q16, Q17, Q20, Q25, Q26, Q27, Q28, Q44-SBS, Q50, Q61, Q65, Q76, Q90

AVERAGE STOP SPACING

Existing: 683 ft

Proposed: 1,061 ft

PROPOSED FREQUENCIES* AND HOURS OF OPERATION

Service Sp		Overnight	Early Morning	AM Peak	Midday	PM Peak	Evening	Late Evening
	WEEKDAY	12 am - 4 am	4 am - 6 am	6 am - 9 am	9 am - 3 pm	3 pm - 7 pm	7 pm - 9 pm	9 pm - 12 am
5:05 AM - 12:55	Existing	-	15	7	14	9	9	14
5:10 AM - 12:55	Proposed	-	12	9	15	10	12	20
	SATURDAY							
5:00 AM - 12:55	Existing	-	20	16	19	16	15	16
5:00 AM - 12:55	Proposed	-	40	20	20	20	20	18
	SUNDAY					-	-	
5:00 AM - 1:15	Existing	-	20	26	26	20	17	20
5:00 AM - 1:15	Proposed	-	40	23	24	20	20	20
5:00 AM - 1:15	Proposed	-	40	23	24	20	20	

 $\ensuremath{^*\text{Frequencies}}$ indicate how often the bus arrives on average in the peak direction in minutes.

no change added service reduced service

Existing Q15 frequencies reflect combined Q15 and Q15A service levels on 150 St.

LOCAL

Q15 150th Street Service between Beechhurst and Flushing



Queens Bus Network Redesign

Proposed Final Plan Addendum

Q15 150th Street

NORTHBOUND to Beechhurst

On	Street/At Street	Proposal Note	Connections
	Roosevelt Av/Main St	Removed to improve speed & reliability	
1	Roosevelt Av/Union St	Added at existing bus stop	Q12, Q16, Q28, Q61
2	Roosevelt Av/Bowne St	Кеер	Q13, Q28
3	41 Av/Parsons Blvd	Кеер	Q13
4	41 Av/147 St	Кеер	Q65
	41 Av/149 St	Removed to improve speed and reliability	
5	41 Av/149 Pl	New stop location	LIRR, Q13, Q65
	150 St/Roosevelt Av	Removed to improve speed & reliability	
6	150 St/Northern Blvd	Кеер	Q12,Q28
7	150 St/34 Av	Кеер	
	150 St/33 Av	Removed to improve speed & reliability	
8	150 St/Bayside Av	Кеер	Q16
	150 St/29 Av	Removed to improve speed & reliability	
9	150 St/27 Av	Кеер	
	150 St/25 Dr	Removed to improve speed & reliability	
10	150 St/24 Rd	Кеер	Q61, QM20
	150 St/23 Av	Removed to improve speed and reliability	
11	150 St/21 Av	Кеер	
	150 St/20 Av	Removed to improve speed & reliability	
12	150 St/18 Av	Кеер	
	150 St/17 Av	Removed to improve speed & reliability	
13	150 St/15 Dr	Кеер	Q76
	Cross Island Pkwy/150 St	Removed due to new routing	
	Cross Island Pkwy/Clintonville St	Removed due to new routing	
	Cross Island Pkwy/154 St	Removed due to new routing	
	Cross Island Pkwy/154 St	Removed due to new routing	
	154 St/14 Av	Removed due to new routing	
	154 St/12 Rd	Removed due to new routing	
	154 St/11 Av	Removed due to new routing	
14	150 St/Cross Island Pkwy N	Added at existing bus stop	Q76
	150 St/14 Av	Removed to improve speed & reliability	
15	150 St/12 Av	Added at existing bus stop	
	150 St/10 Av	Removed to improve speed & reliability	
	150 St/8 Av	Removed due to new routing	
	7 Av/150 St	Removed to improve speed & reliability	
	Clintonville St/7 Av	Removed due to new routing	
	Clintonville St/10 Av	Removed due to new routing	
16	10 Av/Clintonville St	New stop location	

NORTHBOUND to Beechhurst

On	Street/At Street	Proposal Note	Connections	
17	10 Av/152 St	Кеер		
18	154 St/9 Av	Кеер		
19	Powells Cove Blvd/158 St	Кеер		
	Powells Cove Blvd/160 St	Removed to improve speed & reliability		
20	162 St/Powells Cove Blvd	Кеер	Q61, QM2, QM32	
21	166 St/Powells Cove Blvd	Кеер	QM2, QM32	

SOUTHBOUND to Flushing

1	166 St/Powells Cove Blvd	Кеер	
2	Powells Cove Blvd/162 St	Кеер	Q61
	Powells Cove Blvd/160 St	Removed to improve speed & reliability	
3	Powells Cove Blvd/159 St	Кеер	
4	154 St/Powells Cove Blvd	Кеер	
5	10 Av/152 St	Кеер	Q61
6	10 Av/Clintonville St	New stop location	
7	150 St/11 Av	Кеер	
8	150 St/14 Av	Кеер	Q76
	154 St/11 Av	Removed due to new routing	
	154 St/12 Rd	Removed due to new routing	
	154 St/14 Av	Removed due to new routing	
	154 St/Cross Island Pkwy	Removed due to new routing	
	Cross Island Pkwy/Clintonville St	Removed due to new routing	
	Cross Island Pkwy/150 Pl	Removed due to new routing	
9	150 St/Cross Island Pkwy S	Кеер	Q76
	150 St/16 Rd	Removed to improve speed & reliability	
10	150 St/17 Rd	Кеер	
	150 St/19 Av	Removed to improve speed & reliability	
11	150 St/20 Rd	Кеер	
	150 St/22 Av	Removed to improve speed & reliability	
12	150 St/24 Av	Кеер	Q61,QM20
	150 St/25 Av	Removed to improve speed & reliability	
13	150 St/27 Av	Кеер	Q16
14	150 St/Bayside Av	Кеер	Q16
	150 St/33 Av	Removed to improve speed & reliability	
15	150 St/34 Av	Кеер	Q12,Q28
	150 St/35 Av	Removed to improve speed & reliability	
16	150 St/38 Av	Кеер	Q12, Q28
	150 St/Roosevelt Av	Removed to improve speed & reliability	
17	41 Av/150 St	Кеер	LIRR, Q13, Q65
	41 Av/149 St	Removed to improve speed & reliability	

SOUTHBOUND to Flushing

On	Street/At Street	Proposal Note	Connections	
18	41 Av/147 St	Кеер	Q65	
19	41 Av/Parsons Blvd	Кеер	Q13, Q26, Q27, Q65	
20	Roosevelt Av/Bowne St	Кеер	Q13, Q16, Q28	
21	Roosevelt Av/Union St	Кеер	 Q12, Q16, Q17, Q20, Q25, Q26, Q27, Q28, Q44-SBS, Q50, Q61, Q65, Q90 	
	Roosevelt Av/Main St	Removed to improve speed & reliability		



Q16 Fort Totten – Flushing

PROPOSED ROUTE SUMMARY

The Q16 will still connect Fort Totten to Flushing via its existing Utopia Pkwy routing. Q16 service on Francis Lewis Blvd will be discontinued. Alternative service will be provided by the Q61 and Q76.

What's changed since the Proposed Final Plan?

Minor stop balancing

EXISTING ROUTES

Q16

PROPOSED CONNECTIONS

0

Q12, Q13, Q15, Q17, Q20, Q25, Q26, Q27, Q28, Q44-SBS, Q50, Q61, Q65, Q76, Q90

AVERAGE STOP SPACING

Existing: 728 ft

Proposed: 1,128 ft

PROPOSED FREQUENCIES* AND HOURS OF OPERATION

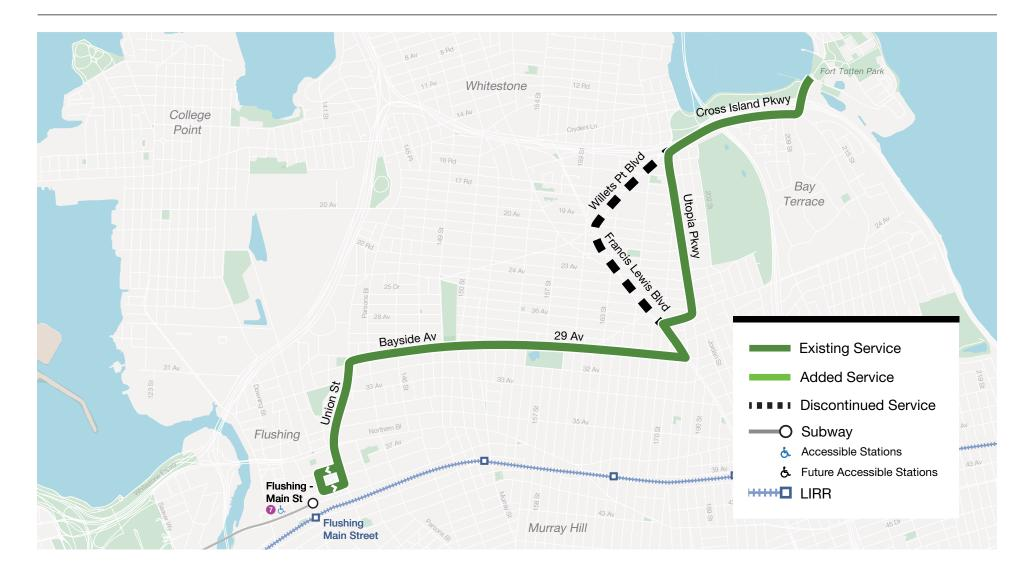
Service Span	Overnight	Early Morning	AM Peak	Midday	PM Peak	Evening	Late Evening
	12 am - 4 am	4 am - 6 am	6 am - 9 am	9 am - 3 pm	3 pm - 7 pm	7 pm - 9 pm	9 pm - 12 am
4:45 AM - 12:40 AM	-	20	8	18	10	15	26
4:40 AM - 1:10 AM	-	24	9	18	11	15	26
4:45 AM - 12:40 AM	-	40	23	20	20	20	30
4:45 AM - 1:10 AM	-	40	23	20	20	20	30
4:45 AM - 12:35 AM	-	40	30	20	20	30	30
4:45 AM - 1:10 AM	-	40	30	20	20	30	30
	4:45 AM - 12:40 AM 4:40 AM - 1:10 AM 4:45 AM - 12:40 AM 4:45 AM - 1:10 AM	12 am - 4 am 4:45 AM - 12:40 AM 4:40 AM - 1:10 AM 4:45 AM - 12:40 AM 4:45 AM - 12:40 AM 4:45 AM - 12:35 AM	12 am - 4 am 4 am - 6 am 4:45 AM - 12:40 AM - 20 4:40 AM - 1:10 AM - 24 4:45 AM - 12:40 AM - 40 4:45 AM - 12:40 AM - 40 4:45 AM - 12:35 AM - 40	12 am - 4 am 4 am - 6 am 6 am - 9 am 4:45 AM - 12:40 AM - 20 8 4:40 AM - 1:10 AM - 24 9 4:45 AM - 12:40 AM - 40 23 4:45 AM - 12:40 AM - 40 23 4:45 AM - 12:35 AM - 40 30	12 am - 4 am 4 am - 6 am 6 am - 9 am 9 am - 3 pm 4:45 AM - 12:40 AM - 20 8 18 4:40 AM - 110 AM - 24 9 18 4:45 AM - 12:40 AM - 40 23 20 4:45 AM - 12:40 AM - 40 23 20 4:45 AM - 12:40 AM - 40 23 20 4:45 AM - 12:35 AM - 40 30 20	12 am - 4 am 4 am - 6 am 6 am - 9 am 9 am - 3 pm 3 pm - 7 pm 4:45 AM - 12:40 AM - 20 8 18 10 4:40 AM - 110 AM - 24 9 18 11 4:45 AM - 12:40 AM - 40 23 20 20 4:45 AM - 12:40 AM - 40 23 20 20 4:45 AM - 12:35 AM - 40 30 20 20	12 am - 4 am 4 am - 6 am 6 am - 9 am 9 am - 3 pm 3 pm - 7 pm 7 pm - 9 pm 4:45 AM - 12:40 AM - 20 8 18 10 15 4:40 AM - 1:10 AM - 24 9 18 11 15 4:45 AM - 12:40 AM - 40 23 20 20 20 4:45 AM - 12:40 AM - 40 23 20 20 20 4:45 AM - 12:40 AM - 40 23 20 20 20 4:45 AM - 12:35 AM - 40 30 20 20 30

*Frequencies indicate how often the bus arrives on average in the peak direction in minutes.

no change added service reduced service

LOCAL

Q16 Fort Totten – Flushing



Q16 Fort Totten – Flushing

EASTBOUND to Fort Totten

On	Street/At Street	Proposal Note	Connections
1	39 Av/Union St	Кеер	Q12, Q13, Q15, Q17, Q28, Q61
2	Union St/35 Av	Кеер	Q12, Q28, Q44-SBS
3	Union St/33 Av	Кеер	
4	Union St/Bayside Av	Кеер	Q44-SBS
	Bayside Av/Parsons Blvd	Removed to improve speed & reliability	
5	Bayside Av/146 St	Кеер	
6	Bayside Av/148 St	Кеер	Q15
7	Bayside Av/150 St	Кеер	Q15
	Bayside Av/Murray Ln	Removed to improve speed & reliability	
8	Bayside Av/152 St	Кеер	
	Bayside Av/154 St	Removed to improve speed & reliability	
	29 Av/156 St	Removed to improve speed & reliability	
9	29 Av/158 St	Кеер	
	29 Av/160 St	Removed to improve speed & reliability	
10	29 Av/162 St	Кеер	
	29 Av/164 St	Removed to improve speed & reliability	
11	29 Av/166 St	Кеер	
	29 Av/170 St	Removed to improve speed & reliability	
12	29 Av/171 St	Кеер	Q76
	Francis Lewis Blvd/28 Av	Removed to improve speed & reliability	
13	Francis Lewis Blvd/27 Av	Added at existing bus stop	Q76
	Francis Lewis Blvd/169 St	Removed due to new routing	
	Francis Lewis Blvd/25 Av	Removed due to new routing	
	Francis Lewis Blvd/24 Av	Removed due to new routing	
	Francis Lewis Blvd/163 St	Removed due to new routing	
	Francis Lewis Blvd/Willets Pt Blvd	Removed due to new routing	
	Willets Pt Blvd/19 Av	Removed due to new routing	
	Willets Pt Blvd/17 Av	Removed due to new routing	
	Willets Pt Blvd/169 St	Removed due to new routing	
	Willets Pt Blvd/15 Dr	Removed due to new routing	
14	Utopia Pkwy/26 Av	Кеер	
	Utopia Pkwy/24 Av	Removed to improve speed & reliability	
15	Utopia Pkwy/22 Av	Кеер	
	Utopia Pkwy/21Av	Removed to improve speed & reliability	
16	Utopia Pkwy/19 Av	Кеер	
	Utopia Pkwy/17 Av	Removed to improve speed & reliability	
17	Utopia Pkwy/16 Av	Кеер	
18	Utopia Pkwy/Cross Island Pkwy	Кеер	QM2, QM20, QM32

EASTBOUND to Fort Totten

On Street/At Street		Proposal Note	Connections
19	Cross Island Pkwy/Golf Course	Кеер	QM2, QM32
20	Cross Island Pkwy/Estates Ln	Кеер	
	Cross Island Pkwy/208 Pl	Removed to improve speed & reliability	
21	Cross Island Pkwy/209 St	Кеер	Q13, QM2, QM32
22	Totten Av/Cross Island Pkwy	Кеер	

WESTBOUND to Flushing

1	Totten Av/Cross Island Pkwy	Кеер	
2	Cross Island Pkwy/212 St	Кеер	Q13
	Cross Island Pkwy/208 Pl	Removed to improve speed & reliability	
3	Cross Island Pkwy/Estates Ln	Кеер	
4	Cross Island Pkwy/Clearview Expwy	Кеер	QM2, QM32
	Willets Pt BI/16 Av	Removed due to new routing	
	Willets Pt BI/17 Av	Removed due to new routing	
	Willets Pt Bl/160-57 Willets Pt Blvd	Removed due to new routing	
	Francis Lewis Blvd/Willets Pt Blvd	Removed due to new routing	
	Francis Lewis Blvd/21 Av	Removed due to new routing	
	Francis Lewis Blvd/163 St	Removed due to new routing	
	Francis Lewis Blvd/24 Av	Removed due to new routing	
	Francis Lewis Blvd/25 Av	Removed due to new routing	
	Francis Lewis Blvd/168 St	Removed due to new routing	
5	Utopia Pkwy/Willets Point Blvd	Кеер	QM2, QM20, QM32
6	Utopia Pkwy/16 Av	Кеер	
	Utopia Pkwy/169 St	Removed to improve speed & reliability	
7	Utopia Pkwy/19 Av	Кеер	
8	Utopia Pkwy/21 Rd	Кеер	
	Utopia Pkwy/24 Av	Removed to improve speed & reliability	
9	Utopia Pkwy/25 Av	Кеер	
10	Francis Lewis Blvd/169 St	Кеер	
	Francis Lewis Blvd/170 St	Removed to improve speed & reliability	
11	29 Av/171 St	Кеер	Q76
	29 Av/169 St	Removed to improve speed & reliability	
12	29 Av/167 St	Кеер	
	29 Av/165 St	Removed to improve speed & reliability	
13	29 Av/163 St	Кеер	
	29 Av/161 St	Removed to improve speed & reliability	
14	29 Av/159 St	Кеер	
	29 Av/157 St	Removed to improve speed & reliability	
15	Bayside Av/154 St	Кеер	
	Bayside Av/Murray St	Removed to improve speed & reliability	
16	Bayside Av/150 St	Кеер	Q15

WESTBOUND to Flushing

On	Street/At Street	Proposal Note	Connections
	Bayside Av/149 St	Removed to improve speed & reliability	
17	Bayside Av/148 St	Кеер	
18	Bayside Av/146 St	Кеер	
	Bayside Av/Parsons Blvd	Removed to improve speed & reliability	
19	Bayside Av/Union St	Кеер	Q20, Q44-SBS
20	Union St/33 Av	Кеер	
21	Union St/35 Av	Кеер	Q12, Q28, Q44-SBS
22	Union St/Northern Blvd	Кеер	Q20,Q44-SBS
23	39 Av/Lippman Plaza	Кеер	 Q12, Q13, Q15, Q17, Q20, Q25, Q26, Q27, Q44-SBS, Q50, Q65, Q90



Q17 Flushing – Jamaica

PROPOSED ROUTE SUMMARY

The Q17 will maintain its existing routing between Flushing and Jamaica.

What's changed since the Proposed Final Plan?

Minor stop changes in response to public feedback

EXISTING ROUTES

Q17

PROPOSED CONNECTIONS

76

Q1, Q2, Q3, Q4, Q5, Q6, Q8, Q9, Q12, Q13, Q15, Q16, Q19, Q20, Q25, Q26, Q27, Q28, Q30, Q31, Q36, Q41, Q43, Q44-SBS, Q45, Q46, Q48, Q50, Q54, Q56, Q58, Q61, Q63, Q65, Q66, Q74, Q75, Q76, Q77, Q82, Q84, Q85, Q86, Q87, Q88, Q89, Q90, Q98, Q110

AVERAGE STOP SPACING

Existing: 753 ft

Proposed: 1,217 ft

PROPOSED FREQUENCIES* AND HOURS OF OPERATION

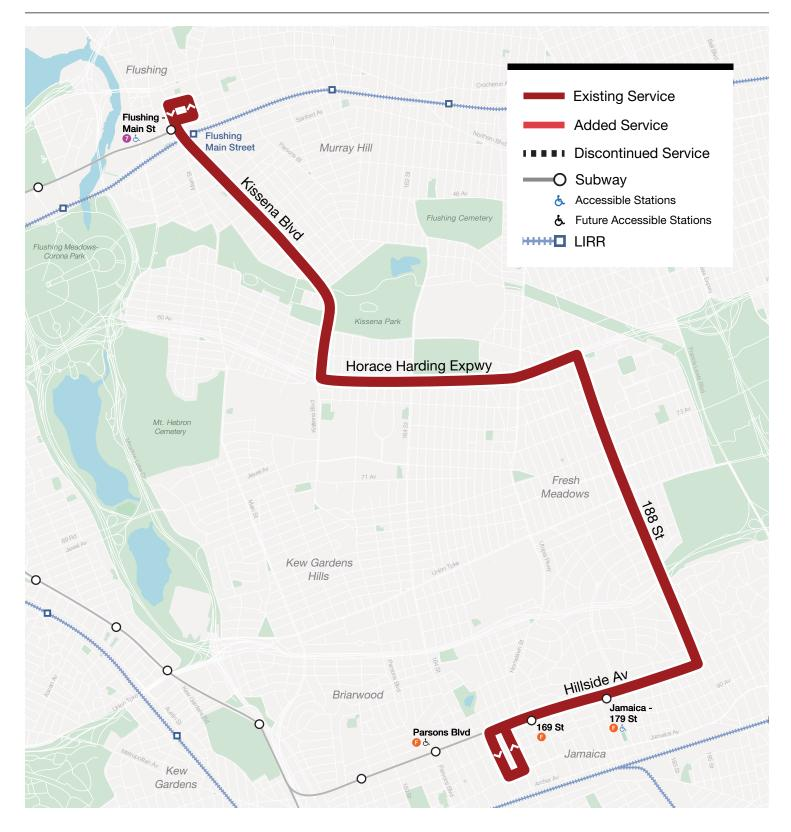
	Service Span	Overnight	Early Morning	AM Peak	Midday	PM Peak	Evening	Late Evening
WEEKDAY		12 am - 4 am	4 am - 6 am	6 am - 9 am	9 am - 3 pm	3 pm - 7 pm	7 pm - 9 pm	9 pm - 12 am
Existing	24 hours	30	10	5	6	4	4	8
Proposed	24 hours	30	10	5	6	4	4	8
SATURDAY								
Existing	24 hours	34	30	6	6	6	7	12
Proposed	24 hours	34	30	6	6	6	7	12
SUNDAY								
Existing	24 hours	34	24	9	7	7	7	11
Proposed	24 hours	34	24	9	7	7	7	11

*Frequencies indicate how often the bus arrives on average in the peak direction in minutes.

no change added service reduced service

LIMITED

Q17 Flushing – Jamaica



Q17 Flushing – Jamaica

NORTHBOUND to Flushing

On	Street/At Street	Proposal Note	Connections
1	168 St/Jamaica Av	Кеер	Q2, Q3, Q6, Q8, Q9, Q36, Q41, Q54, Q56, Q76, Q77, Q82, Q110
	168 St/89 Av	Removed to improve speed & reliability	
	168 St/Hillside Av	Removed to improve speed & reliability	
2	Hillside Av/168 Pl	Added at existing bus stop	Q2, Q3, Q30, Q31, Q43, Q75, Q76, Q77, QM68
	Hillside Av/169 St	Removed to improve speed & reliability	
3	Hillside Av/171St	Кеер	Q2, Q30, Q31, Q36, Q43, Q75, Q77, Q82, QM68
	Hillside Av/175 St	Removed to improve speed & reliability	
4	Hillside Av/178 St	Кеер	[], Q1, Q2, Q3, Q36, Q43, Q76, Q82, QM68
	Hillside Av/182 Pl	Removed to improve speed & reliability	
5	Hillside Av/184 St	Кеер	Q2, Q3, Q76, QM68
	Hillside Av/187 St	Removed to improve speed & reliability	
6	188 St/87 Dr	Кеер	Q1, Q2, Q3, Q36, Q43, Q76, Q77, Q82, QM68
7	188 St/Henley Rd	Кеер	
	188 St/Soho Dr	Removed to improve speed & reliability	
8	188 St/Mclaughlin Av	Кеер	
9	188 St/Avon Rd	Кеер	
10	188 St/Aberdeen Rd	Кеер	
	188 St/81 Av	Removed to improve speed & reliability	
11	188 St/Union Tpke	Кеер	Q45, Q46, Q48, QM1, QM5, QM6, QM7, QM8, QM31, QM35, QM36
	188 St/75 Av	Removed to improve speed & reliability	
12	188 St/73 Av	Кеер	Q88
13	188 St/69 Av	Кеер	
14	188 St/64 Av	Кеер	
15	188 St/Horace Harding Expwy	Кеер	Q30, Q45, Q74, Q75, QM1, QM5, QM7, QM31
16	Horace Harding Expwy/188 St	Кеер	QM1, QM31
	Horace Harding Expwy/185 St	Removed to improve speed & reliability	
	Horace Harding Expwy/183 St	Removed to improve speed & reliability	
17	Horace Harding Expwy/175 Pl	Кеер	Q30, Q31, Q75
18	Horace Harding Expwy/Fresh Meadow Ln	Кеер	
	Horace Harding Expwy/170 St	Removed to improve speed & reliability	
19	Horace Harding Expwy/168 St	Кеер	

NORTHBOUND to Flushing

On	Street/At Street	Proposal Note	Connections
20	Horace Harding Expwy/164 St	Кеер	Q65, Q74, QM4, QM44
	Horace Harding Expwy/162 St	Removed to improve speed & reliability	
21	Horace Harding Expwy/160 St	Кеер	
	Horace Harding Expwy/Parsons Blvd	Removed to improve speed & reliability	
22	Horace Harding Expwy/156 St	Кеер	Q25
23	Kissena Blvd/Horace Harding Expwy	Кеер	Q88
24	Kissena Blvd/58 Av	Кеер	
25	Kissena Blvd/Rose Av	Кеер	
	Kissena Blvd/Poplar Av	Removed to improve speed & reliability	
26	Kissena Blvd/Negundo Av	Кеер	
27	Kissena Blvd/Holly Av	Кеер	
28	Kissena Blvd/45 Av	Кеер	
	Kissena Blvd/Cherry Av	Removed to improve speed and reliability	
	Kissena Blvd/Ash Av	Removed to improve speed & reliability	
	Kissena Blvd/Maple Av	Removed to improve speed & reliability	
30	Kissena Blvd/Sanford Av	Кеер	Q20, Q44-SBS, Q58, Q98
31	39 Av/Main St	Кеер	 Q12, Q13, Q15, Q16, Q19, Q20, Q25, Q26, Q27, Q28, Q44-SBS, Q50, Q61, Q63, Q65, Q66, Q90

1	Main St/38 Av	Кеер	Q2, Q3, Q4, Q5, Q6, Q8, Q9, Q20, Q30, Q31, Q36, Q41, Q54, Q56, Q75, Q76, Q77, Q82, Q84, Q85, Q86, Q87, Q89, Q110
2	Kissena Blvd/Main St	Кеер	Q12, Q20, Q25, Q26, Q44-SBS, Q58, Q65, Q98
	Kissena Blvd/Sanford Av	Кеер	Q17, Q26, Q27, Q58, Q65, Q98
3	Kissena Blvd/Franklin Av	Кеер	
	Kissena Blvd/Beech Av	Removed to improve speed & reliability	
4	Kissena Blvd/Elder Av	Кеер	
	Kissena Blvd/45 Av	Removed to improve speed & reliability	
5	Kissena Blvd/Holly Av	Кеер	
6	Kissena Blvd/Mulberry Av	Кеер	
	Kissena Blvd/Oak Av	Removed to improve speed & reliability	
7	Kissena Blvd/Rose Av	Кеер	
8	Kissena Blvd/Booth Memorial Av	Кеер	
9	Kissena Blvd/60 Av	Кеер	Q88
10	Horace Harding Expwy/Kissena Blvd	Кеер	Q25
	Horace Harding Expwy/156 St	Removed to improve speed & reliability	
11	Horace Harding Expwy/Parsons Blvd	Кеер	

On	Street/At Street	Proposal Note	Connections
	Horace Harding Expwy/160 St	Removed to improve speed & reliability	
	Horace Harding Expwy/162 St	Removed to improve speed & reliability	
12	Horace Harding Expwy/164 St	Кеер	Q65, Q74, QM4, QM44
	Horace Harding Expwy/166 St	Removed to improve speed & reliability	
13	Horace Harding Expwy/168 St	Кеер	
	Horace Harding Expwy/170 St	Removed to improve speed & reliability	
14	Horace Harding Expwy/172 St	Кеер	
	Horace Harding Expwy/64 Av	Removed to improve speed & reliability	
15	Horace Harding Expwy/Utopia Pkwy	Кеер	Q30, Q31, Q75
	Horace Harding Expwy/183 St	Removed to improve speed & reliability	
	Horace Harding Expwy/186 St	Removed to improve speed & reliability	
16	188 St/Horace Harding Expwy	Кеер	Q30, Q45, Q74, Q75, QM1, QM5, QM7, QM31
17	188 St/64 Av	Кеер	Q30, Q74, Q75, QM1, QM31
18	188 St/186 Ln	Кеер	
	188 St/186 Ln #2	Removed to improve speed & reliability	
19	188 St/73 Av	Кеер	Q88
	188 St/75 Av	Removed to improve speed & reliability	
20	188 St/Union Tpke	Кеер	Q45, Q46, Q48, QM1, QM5, QM6, QM7, QM8, QM31, QM35, QM36
	188 St/80 Rd	Removed to improve speed & reliability	
21	188St/PerthRd	Кеер	
	188 St/Midland Pkwy	Removed to improve speed & reliability	
22	188 St/Avon Rd	Кеер	
23	188 St/Grand Central Pkwy	Кеер	
24	188St/HenleyRd	Кеер	
25	188 St/Wexford Terr	Кеер	Q1, Q2, Q3, Q36, Q43, Q76, Q77, Q82, QM68
	Hillside Av/187 St	Removed to improve speed & reliability	
26	Hillside Av/Chelsea St	New stop location	Q77,Q82
	Hillside Av/Avon St	Removed to improve speed & reliability	
27	Hillside Av/179 St	Кеер	(3 , Q1, Q2, Q3, Q36, Q43, Q76, Q77, Q82, QM68
	Hillside Av/Edgerton Blvd	Removed to improve speed & reliability	
28	Hillside Av/172 St	Кеер	
29	Hillside Av/169 St	Кеер	(5), Q2, Q3, Q36, Q76, Q77, Q82
30	Merrick Blvd/Jamaica Av	Кеер	Q2, Q3, Q4, Q5, Q6, Q8, Q9, Q20, Q30, Q31, Q36, Q41, Q54, Q56, Q75, Q76, Q77, Q82, Q84, Q85, Q86, Q87, Q89, Q110



Q18 Maspeth – Astoria

PROPOSED ROUTE SUMMARY

The Q18 will mostly maintain its existing routing between Maspeth and Astoria. The southern turnaround will be reconfigured to improve operations.

What's changed since the Proposed Final Plan?



Minor stop changes in response to public feedback

Restored existing routing along 69 St.



M

Changes related to the B57 will be explored further in the Brooklyn Bus Network Redesign

EXISTING ROUTES

Q18

PROPOSED CONNECTIONS

LIRR

B62, Q19, Q32, Q47, Q53-SBS, Q58, Q59, Q60, Q63, Q66, Q67, Q69, Q70-SBS, Q98, Q100, Q101, Q103

AVERAGE STOP SPACING

Existing: 673 ft

Proposed: 1,089 ft

PROPOSED FREQUENCIES* AND HOURS OF OPERATION

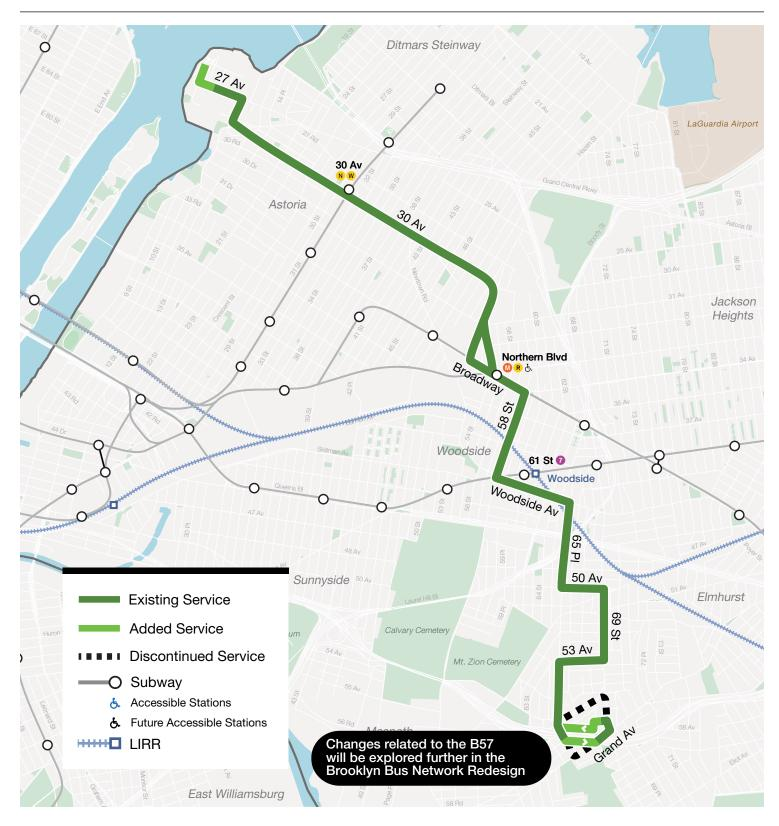
	Service Span	Overnight	Early Morning	AM Peak	Midday	PM Peak	Evening	Late Evening
WEEKDAY		12 am - 4 am	4 am - 6 am	6 am - 9 am	9 am - 3 pm	3 pm - 7 pm	7 pm - 9 pm	9 pm - 12 am
				_				
Existing	4:00 AM - 2:00 AM	-	24	9	16	10	24	30
Proposed	4:00 AM - 1:40 AM	-	20	9	16	10	17	30
SATURDAY								
Existing	4:00 AM - 2:00 AM	-	40	26	20	20	20	30
Proposed	4:00 AM - 1:40 AM	-	40	26	20	20	20	26
SUNDAY								
Existing	4:00 AM - 2:00 AM	-	40	23	20	20	20	30
Proposed	4:00 AM - 1:40 AM	-	40	26	20	20	20	30

*Frequencies indicate how often the bus arrives on average in the peak direction in minutes.

no change added service reduced service

LOCAL

Q18 Maspeth – Astoria



Q18 Maspeth – Astoria

EASTBOUND to Maspeth

On	Street/At Street	Proposal Note	Connections
1	27 Av/2 St	Кеер	
2	27 Av/4 St	Кеер	B62
	8St/27Av	Removed to improve speed & reliability	
3	8 St/Astoria Blvd	Кеер	
4	30 Av/14 St	Кеер	B62, Q19, Q69, Q100
5	30 Av/21St	Кеер	B62, Q69, Q100
6	30 Av/27 St	Кеер	
	30 Av/29 St	Removed to improve speed & reliability	
7	30 Av/31 St	Кеер	NW
	30 Av/33 St	Removed to improve speed & reliability	
8	30 Av/35 St	Кеер	
	30 Av/37 St	Removed to improve speed & reliability	
9	30 Av/Steinway St	Кеер	Q101
10	30 Av/43 St	Кеер	
	30 Av/45 St	Removed to improve speed & reliability	
11	30 Av/47 St	Кеер	
	30 Av/49 St	Removed to improve speed & reliability	
12	Hobart St/30 Av	Кеер	
	51St/31Av	Removed to improve speed & reliability	
13	51St/32Av	Кеер	
14	Broadway/Northern Blvd	Кеер	🚺 R , Q63, Q66
	Broadway/56St	Removed to improve speed & reliability	
15	Broadway/57St	Кеер	
	58 St/37 Av	Removed to improve speed & reliability	
16	58 St/39 Av	Кеер	
17	58 St/Woodside Av	Кеер	Q32
18	Woodside Av/60 St	Кеер	70, LIRR, Q32, Q53-SBS, Q70- SBS
	Woodside Av/63 St	Removed to improve speed & reliability	
19	Woodside Av/65 Pl	Кеер	
20	65 Pl/Queens Blvd	Кеер	Q60
	65 PI/Laurel Hill Blvd	Removed to improve speed & reliability	
21	65 PI/48 Av	Кеер	
	50 Av/65 Pl	Removed due to new routing	
22	50 Av/67 St	Кеер	Q47
	69 St/50 Av	Removed to improve speed & reliability	
23	69 St/Maurice Av	Кеер	Q47
	69 St/52 Av	Removed due to new routing	

EASTBOUND to Maspeth

On	Street/At Street	Proposal Note	Connections
24	69 St/53 Av	Кеер	
	53 Av/68 St	Removed due to new routing	
25	65 PI/53 Av	Кеер	
26	65 Pl/53 Dr	Кеер	
	Hamilton Pl/Jay Av	Removed to improve speed & reliability	
	Hamilton PI/Grand Av	Removed due to new routing	
27	Queens Midtown Expwy/Hamilton Pl	Added at existing bus stop	Q58, Q59, Q98
28	69 St/Grand Av	Кеер	Q58, Q59, Q67, Q98

WESTBOUND to Astoria

1	69 St/Grand Av	Кеер	Q58, Q59, Q67, Q98
2	Borden Av/Hull Av	Added at existing bus stop	Q58, Q59, Q98
	69 St/55 Av	Removed due to new routing	
	Jay Av/68 St	Removed due to new routing	
	Jay Av/66 St	Removed due to new routing	
	Jay Av/65 Pl	Removed due to new routing	
3	65 PI/Claran Ct	Кеер	
4	65 PI/53 Av	Кеер	
	53 Av/68 St	Removed due to new routing	
5	69 St/52 Dr	Кеер	
	69 St/52 Av	Removed due to new routing	
6	69 St/Calamus Av	Кеер	Q47
	69 St/Garfield Av	Removed due to new routing	
7	50 Av/67 St	Кеер	Q47
8	65 PI/48 Av	Кеер	
	65 PI/Laurel Hill Blvd	Removed to improve speed & reliability	
9	65 PI/Queens Blvd	Кеер	Q60
10	Woodside Av/65 Pl	Кеер	
	Woodside Av/64 St	Removed to improve speed & reliability	
11	Woodside Av/61St	Кеер	7, LIRR, Q32, Q53-SBS, Q70- SBS
12	58 St/Woodside Av	Кеер	Q32
13	58 St/38 Av	Кеер	
	58 St/37 Av	Removed to improve speed & reliability	
14	58St/Broadway	Кеер	
	Broadway/56St	Removed to improve speed & reliability	
15	54 St/Northern Blvd	Кеер	M R, Q63, Q66
	54 St/32 Av	Removed to improve speed & reliability	
16	54 St/31 Av	Кеер	
17	Hobart St/30 Av	Кеер	
	30 Av/49 St	Removed to improve speed & reliability	

WESTBOUND to Astoria

On	Street/At Street	Proposal Note	Connections
18	30 Av/48 St	New stop location	
	30 Av/46 St	Removed to improve speed & reliability	
19	30 Av/44 St	Кеер	
	30 Av/42 St	Removed to improve speed & reliability	
20	30 Av/Steinway St	Кеер	Q101
21	30 Av/36 St	Кеер	
	30 Av/34 St	Removed to improve speed & reliability	
22	30 Av/31St	Кеер	N W
	30 Av/29 St	Removed to improve speed & reliability	
23	30 Av/Crescent St	Кеер	
24	30 Av/21St	Кеер	Q19, Q69, Q100
	30 Av/14 St	Removed to improve speed and reliability	
25	30 Av/12 St	Кеер	B62, Q19, Q103
26	8 St/Astoria Blvd	Кеер	Q19
	8 St/27 Av	Removed to improve speed & reliability	
	27 Av/4 St	Removed to improve speed & reliability	
27	27 Av/3 St	New stop location	
	27 Av/2 St	Removed to improve speed & reliability	
28	1St/26 Av	Newstoplocation	



Q19 Astoria Boulevard Service between Flushing and Astoria

PROPOSED ROUTE SUMMARY

The Q19 will maintain its existing routing between Flushing and Astoria.

What's changed since the Proposed Final Plan?

Minor stop balancing

EXISTING ROUTES

Q19

PROPOSED CONNECTIONS

7 N W

LIRR

B62, M60-SBS, Q12, Q14, Q17, Q18, Q20, Q23, Q25, Q26, Q27, Q33, Q44-SBS, Q47, Q49, Q50, Q61, Q65, Q69, Q72, Q90, Q100, Q101, Q103

AVERAGE STOP SPACING

Existing: 856 ft

Proposed: 1,194 ft

PROPOSED FREQUENCIES* AND HOURS OF OPERATION

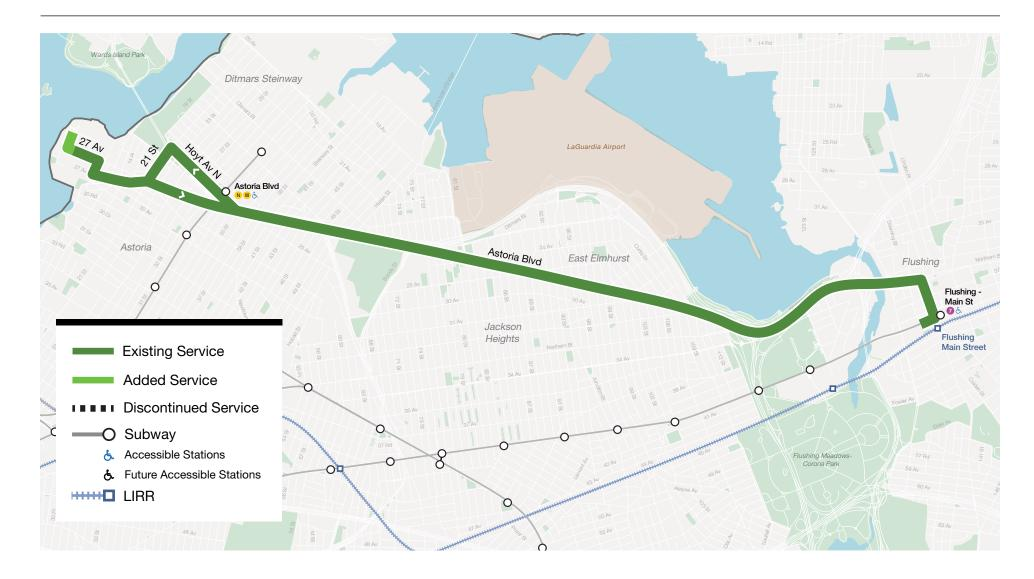
	Service Span	Overnight	Early Morning	AM Peak	Midday	PM Peak	Evening	Late Evening
WEEKDAY		12 am - 4 am	4 am - 6 am	6 am - 9 am	9 am - 3 pm	3 pm - 7 pm	7 pm - 9 pm	9 pm - 12 am
Existing	5:50 AM - 9:00 PM	-	60	16	20	20	24	60
Proposed	5:45 AM - 9:00 PM	-	60	16	20	20	24	60
SATURDAY								
Existing	5:45 AM - 9:00 PM	-	60	30	30	30	30	60
Proposed	5:45 AM - 9:00 PM	-	60	30	30	30	30	60
SUNDAY							-	-
Existing	7:45 AM - 9:00 PM	-	-	40	30	30	30	60
Proposed	7:45 AM - 9:00 PM	-	-	40	30	30	30	60

*Frequencies indicate how often the bus arrives on average in the peak direction in minutes.

no change added service reduced service



Q19 Astoria Boulevard Service between Flushing and Astoria



Q19 Astoria Boulevard

EASTBOUND to Flushing

On	Street/At Street	Proposal Note	Connections
1	27 Av/2 St	Кеер	
2	27 Av/4 St	Кеер	B62
	8St/27Av	Removed to improve speed & reliability	
3	8 St/Astoria Blvd	Кеер	
4	Astoria Blvd/14 St	Кеер	B62, Q18, Q69, Q100
5	Astoria Blvd/21St	Кеер	Q69,Q100
6	Astoria Blvd/Crescent St	Кеер	
	Astoria Blvd/28 St	Removed to improve speed & reliability	
7	Astoria Blvd/31St	Кеер	NW
8	Astoria Blvd S/37 St	Кеер	M60-SBS, Q101
9	Astoria Blvd S/Steinway St	Кеер	Q101
	Astoria Blvd S/42 St	Removed to improve speed & reliability	
10	Astoria Blvd S/44 St	Кеер	
11	Astoria Blvd S/49 St	Кеер	Q69
12	Astoria Blvd S/73 St	Кеер	
13	Astoria Blvd S/77 St	Кеер	Q69
	Astoria Blvd/80 St	Removed to improve speed & reliability	
14	Astoria Blvd/82 St (southwest corner)	New stop location	M60-SBS, Q33, Q47, Q69
	Astoria Blvd/82 St (southeast corner)	Removed to improve speed & reliability	
15	Astoria Blvd/84 St	Кеер	Q33
	Astoria Blvd/86 St	Removed to improve speed & reliability	
16	Astoria Blvd/88 St	Кеер	Q49
	Astoria Blvd/90 St	Removed to improve speed & reliability	
17	Astoria Blvd/92 St	Кеер	Q72
18	Astoria Blvd/94 St	Кеер	Q72
	Astoria Blvd/96 St	Removed to improve speed & reliability	
19	Astoria Blvd/98 St	Кеер	
	Astoria Blvd/100 St	Removed to improve speed & reliability	
20	Astoria Blvd/102 St	Кеер	Q14
21	Astoria Blvd/108 St	Кеер	Q23, Q90
22	Northern Blvd/126 Pl	Кеер	Q90
	Northern Blvd/127 Pl	Removed to improve speed & reliability	
23	Northern Blvd/Main St	Кеер	Q20, Q25, Q26, Q50, Q61
24	39 Av/Main St	Кеер	7, Q12, Q17, Q20, Q25, Q26, Q27, Q44-SBS, Q61, Q65, Q90

WESTBOUND to Astoria

On	Street/At Street	Proposal Note	Connections
1	Roosevelt Av/Main St	Кеер	 LIRR, Q12, Q17, Q20, Q25, Q26, Q27, Q44-SBS, Q50, Q61, Q65, Q90
2	Main St/Northern Blvd	Кеер	Q17, Q20, Q25, Q44-SBS, Q50, Q61
3	Astoria Blvd/31Dr	Кеер	Q23,Q90
4	Astoria Blvd/Humphreys St	Кеер	Q14, Q49
	Astoria Blvd/100 St	Removed to improve speed & reliability	
5	Astoria Blvd/98 St	Кеер	
	Astoria Blvd/96 St	Removed to improve speed & reliability	
6	Astoria Blvd/94 St	Кеер	Q72
7	Astoria Blvd/92 St	Кеер	Q49,Q72
8	Astoria Blvd/89 St	Кеер	Q49
	Astoria Blvd/87 St	Removed to improve speed & reliability	
9	Astoria Blvd/85 St	Кеер	Q33
	Astoria Blvd/82 St (northeast corner)	Removed to improve speed & reliability	
10	Astoria Blvd/82 St (northwest corner)	Added at existing bus stop	M60-SBS, Q33, Q47
	Astoria Blvd/80 St	Removed to improve speed & reliability	
11	Astoria Blvd N/77 St	Кеер	Q47,Q69
	Astoria Blvd N/74 St	Removed to improve speed & reliability	
12	Astoria Blvd N/72 St	Кеер	Q69
	Astoria Blvd N/70 St	Removed to improve speed & reliability	
13	Astoria Blvd N/49 St	Кеер	Q69
	Astoria Blvd N/47 St	Removed to improve speed & reliability	
14	Astoria Blvd N/Sound St	Кеер	Q101
15	Astoria Blvd N/Steinway St	Кеер	Q101
	Astoria Blvd N/37 St	Removed to improve speed & reliability	
16	Astoria Blvd N/35 St	Кеер	
	Astoria Blvd N/33 St	Removed to improve speed & reliability	
17	Hoyt Av/31St	Кеер	N, W, M60-SBS
	Hoyt Av/27 St	Removed to improve speed & reliability	
18	Hoyt Av/Crescent St	Кеер	
	Hoyt Av/23 St	Removed to improve speed & reliability	
19	21St/AstoriaParkS	Added at existing bus stop	
20	Astoria Blvd/27 Av	Кеер	Q69, Q100
	Astoria Blvd/14 St (northeast corner)	Removed to improve speed & reliability	
21	Astoria Blvd/14 St (northwest corner)	New stop location	Q18
	Astoria Blvd/12 St	Removed to improve speed & reliability	
22	Astoria Blvd/8 St	Кеер	B62, Q18, Q103
	27 Av/4 St	Removed to improve speed and reliability	
23	27 Av/3 St	Кеер	

WESTBOUND to Astoria

On	Street/At Street	Proposal Note	Connections
	27 Av/2 St	Removed to improve speed and reliability	
24	1Av/26Av	Newstoplocation	

LOCAL

Q20 Main Street Service between College Point and Jamaica

PROPOSED ROUTE SUMMARY

The Q20 will connect College Point and Jamaica using the existing Q20A routing along 20 Av and Main St. Existing Q20B service on 14 Av will be discontinued and replaced by the Q76. To the south, the Q20 will approach Downtown Jamaica via Jamaica Av instead of Sutphin Blvd.

What's changed since the Proposed Final Plan?



Minor stop changes in response to public feedback

Switched from Q20B to Q20A routing in College Point in response to public feedback; restored routing on Union St

EXISTING ROUTES

Q20A

PROPOSED CONNECTIONS

78702

LIRR

AirTrain JFK

Q1, Q4, Q5, Q6, Q8, Q9, Q12, Q13, Q15, Q16, Q17, Q19, Q24, Q25, Q26, Q27, Q28, Q30, Q31, Q40, Q41, Q42, Q43, Q44-SBS, Q45, Q46, Q48, Q50, Q54, Q56, Q58, Q60, Q61, Q63, Q64, Q65, Q66, Q74, Q75, Q76, Q83, Q84, Q85, Q86, Q87, Q88, Q89, Q90, Q98, Q110, Q112, Q113, Q114, Q115

AVERAGE STOP SPACING

Existing:791ft

Proposed: 1,158 ft

Service Span Overnight AM Peak Midday **PM Peak** Evening **Early Morning** Late Evening 12 am - 4 am 4 am - 6 am 6 am - 9 am 9 am - 3 pm 3 pm - 7 pm 7 pm - 9 pm 9 pm - 12 am **WEEKDAY** 24 hours Existing 40 15 8 10 6 10 13 40 17 8 8 13 20 Proposed 24 hours 9 **SATURDAY** Existing 24 hours 48 30 13 11 11 15 18 Proposed 24 hours 48 30 13 10 10 15 23 **SUNDAY** Existing 24 hours 30 48 18 11 13 17 20 13 24 hours 48 30 18 11 17 20 Proposed

PROPOSED FREQUENCIES* AND HOURS OF OPERATION

*Frequencies indicate how often the bus arrives on average in the peak direction in minutes.

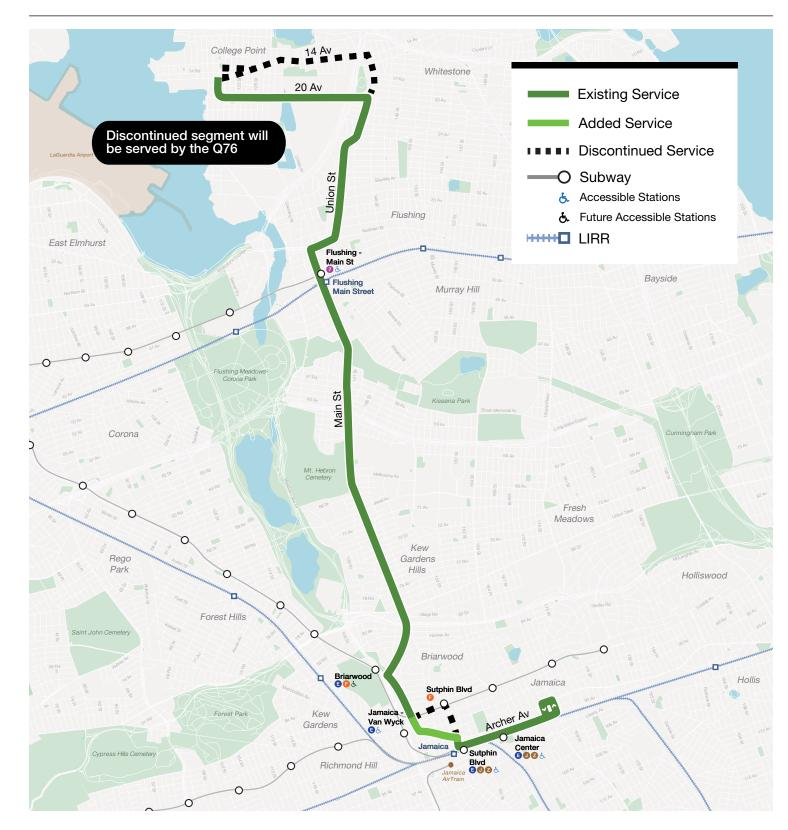
no change added service reduced service

Existing Q20 frequencies reflect combined Q20A and Q20B service levels on Main St.

Queens Bus Network Redesign

LOCAL

Q20Main Street Service between College Point and Jamaica



Q20 Main Street

NORTHBOUND to College Point

On	Street/At Street	Proposal Note	Connections
1	Merrick Blvd/Archer Av	Кеер	Q4, Q5, Q6, Q8, Q17, Q30, Q31, Q41, Q42, Q44-SBS, Q54, Q56, Q75, Q83, Q84, Q85, Q86, Q87, Q89, Q110
2	Archer Av/165 St	Кеер	Q4, Q5, Q6, Q8, Q9, Q30, Q31, Q41, Q42, Q44-SBS, Q54, Q56, Q75, Q83, Q84, Q85, Q86, Q87, Q89, Q110, Q112, Q115
3	Archer Av/160 St	Added at existing bus stop	 Q2, Q4, Q5, Q6, Q8, Q9, Q24, Q30, Q31, Q41, Q42, Q56, Q75, Q83, Q84, Q86, Q87, Q110
4	Archer Av/153 St	Кеер	 Q2, Q4, Q6, Q8, Q9, Q24, Q25, Q30, Q31, Q41, Q42, Q44- SBS, Q56, Q65, Q75, Q83, Q84, Q85, Q89, Q112, Q115
	Archer Av/150 St	Removed to improve speed & reliability	
5	Archer Av/Sutphin Blvd	Кеер	 Q, LIRR, Air Train JFK, Q1, Q6, Q8, Q9, Q24, Q25, Q30, Q31, Q40, Q41, Q43, Q44-SBS, Q54, Q56, Q60, Q65, Q75
	Sutphin Blvd/Jamaica Av	Removed due to new routing	
	Sutphin Blvd/89 Av	Removed due to new routing	
	Sutphin Blvd/Hillside Av	Removed due to new routing	
	Hillside Av/144 St	Removed due to new routing	
	Hillside Av/139 St	Removed due to new routing	
6	Jamaica Av/144 St	Added at existing bus stop	Q54
7	Queens Blvd/Jamaica Av	Added at existing bus stop	() , Q54, Q56
8	Queens Blvd/87 Av	Кеер	
	Queens Blvd/86 Av	Removed to improve speed & reliability	
9	Main St/Manton St	Кеер	■ □, Q44-SBS, Q60, QM21, QM65, QM68
10	Main St/84 Rd	Кеер	
11	Main St/Coolidge Av	Кеер	
12	Main St/Union Tpke	Кеер	Q44-SBS, Q45, Q46, Q48, QM1, QM5, QM7, QM8, QM31, QM35
	Main St/78 Rd	Removed to improve speed & reliability	
13	Main St/77 Rd	Кеер	
14	Main St/76 Av	Кеер	Q44-SBS
15	Main St/73 Av	Кеер	Q44-SBS
16	Main St/72 Av	Кеер	

NORTHBOUND to College Point

On	Street/At Street	Proposal Note	Connections
	Main St/71 Av	Removed to improve speed & reliability	
17	Main St/Jewel Av	Кеер	Q44-SBS, Q64, Q74, QM4, QM44
	Main St/68 Dr	Removed to improve speed & reliability	
18	Main St/Melbourne Av	Кеер	Q44-SBS
19	Main St/Queens College	Кеер	
20	Main St/146 St	Кеер	Q44-SBS,Q88
	Main St/61Rd	Removed to improve speed & reliability	
21	Main St/60 Av	Кеер	Q44-SBS, Q88
22	Main St/58 Rd	Кеер	Q44-SBS
23	Main St/Booth Memorial Av	Кеер	Q44-SBS
24	Main St/Elder Av	Кеер	Q44-SBS
	Main St/Cherry Av	Removed to improve speed & reliability	
25	Main St/Franklin Av	Кеер	
	Main St/Maple Av	Removed to improve speed & reliability	
	Main St/Sanford Av	Removed to improve speed & reliability	
26	Main St/Kissena Blvd	Кеер	 LIRR, Q12, Q17, Q19, Q25, Q26, Q27, Q44-SBS, Q50, Q58, Q61, Q63, Q65, Q66, Q90, Q98
27	Main St/38 Av	Кеер	 Q12, Q13, Q15, Q16, Q17, Q19, Q25, Q26, Q27, Q28, Q44- SBS, Q50, Q61, Q63, Q65, Q66, Q90
28	Main St/Northern Blvd	Кеер	Q17, Q19, Q26, Q63, Q66
29	Union St/35 Av	Кеер	Q12, Q28, Q44-SBS
30	Union St/33 Av	Кеер	
31	Union St/Bayside Av	Keep	Q44-SBS
	Union St/28 Av	Removed to improve speed & reliability	
32	Union St/26 Av	Кеер	Q44-SBS, Q61, QM2, QM20, QM32
33	Union St/Parsons Blvd	Кеер	Q44-SBS
34	Parsons Blvd/23 Av	Кеер	Q61, QM20
	Parsons Blvd/21Av	Removed to improve speed & reliability	
35	20 Av/Whitestone Expwy	Кеер	Q50, QM2, QM32
	20 Av/Petracca Pl	Removed due to new routing	
36	20 Av/College Pt Center	Кеер	
37	20 Av/132 St	Keep	
	20 Av/131 St	Removed due to new routing	
38	20 Av/127 St	Keep	Q25
	20 Av/124 St	Removed due to new routing	
39	College Pt Blvd/20 Av	Keep	

NORTHBOUND to College Point

On	Street/At Street	Proposal Note	Connections	
	College Pt Blvd/18 Av	Removed to improve speed & reliability		
	Parsons Blvd/20 Av	Removed due to new routing		
	Parsons Blvd/17 Av	Removed due to new routing		
	Parsons Blvd/14 Av	Removed due to new routing		
	14 Av/143 Pl	Removed due to new routing		
	14 Av/142 St	Removed due to new routing		
	14 Av/139 St	Removed due to new routing		
	14 Av/136 St	Removed due to new routing		
	14 Av/132 St	Removed due to new routing		
	14 Av/130 St	Removed due to new routing		
	14 Av/128 St	Removed due to new routing		
	14 Av/124 St	Removed due to new routing		
	14 Av/123 St	Removed due to new routing		
40	15 Av/College Pt Blvd	Кеер	Q26	

	15 Av/124 St	Removed due to new routing	
1	College Point Blvd/15 Av	Кеер	Q76
	15 Av/127 St	Removed due to new routing	
	14 Av/130 St	Removed due to new routing	
	14 Av/132 St	Removed due to new routing	
	14 Av/135 St	Removed due to new routing	
	14 Av/137 St	Removed due to new routing	
	14 Av/141 St	Removed due to new routing	
	14 Av/143 St	Removed due to new routing	
	Parsons BI/14 Av	Removed due to new routing	
	Parsons BI/17 Rd	Removed due to new routing	
	Parsons BI/20 Av	Removed to improve speed & reliability	
2	20 Av/College Pt Blvd	Кеер	Q26
	20 Av/124 St	Removed to improve speed & reliability	
3	20 Av/128 St	Кеер	Q25
4	20 Av/131 St	Кеер	
	20 Av/132 St	Removed to improve speed & reliability	
5	20 Av/College Pt Center	Кеер	
6	20 Av/Postal Facility	Кеер	Q50, QM2, QM32
7	Parsons Blvd/22 Av	Кеер	
8	Parsons Blvd/Willets Pt Blvd	Кеер	Q61,QM20
	Union St/25 Rd	Removed to improve speed & reliability	
9	Union St/26 Av	Кеер	Q44-SBS, QM2, QM32
	Union St/28 Av	Removed to improve speed & reliability	
10	Union St/31Rd	Кеер	Q16,Q44-SBS

On	Street/At Street	Proposal Note	Connections
11	Union St/33 Av	Кеер	
12	Union St/35 Av	Кеер	Q12, Q28, Q44-SBS
	Union St/Northern Blvd	Removed to improve speed & reliability	
13	Main St/Northern Blvd	Кеер	Q17, Q19, Q44-SBS, Q63, Q66
14	Main St/39 Av	Кеер	7, Q12, Q13, Q15, Q16, Q17, Q19, Q25, Q26, Q27, Q28, Q44- SBS, Q50, Q61, Q63, Q65, Q66, Q90
15	Main St/41Av	Кеер	 LIRR, Q17, Q19, Q25, Q26, Q27, Q44-SBS, Q58, Q63, Q65, Q66, Q90, Q98
	Main St/Sanford Av	Removed to improve speed & reliability	
16	Main St/Maple Av	Keep	Q58, Q98
	Main St/Blossom Av	Removed to improve speed & reliability	
17	Main St/Elder Av	Keep	Q44-SBS
18	Main St/56 Av	Кеер	Q44-SBS
19	Main St/Booth Memorial Av	Keep	Q44-SBS
	Main St/58 Av	Removed to improve speed & reliability	
20	Main St/Horace Harding Expwy	Кеер	Q44-SBS, Q88
	Main St/62 Av	Removed to improve speed & reliability	
21	Main St/63 Av	Кеер	Q44-SBS
22	Main St/Queens College	Кеер	
	Main St/Gravett Rd	Removed to improve speed & reliability	
23	Main St/Melbourne Av	Keep	Q44-SBS
	Main St/68 Av	Removed to improve speed & reliability	
	Main St/68 Dr	Removed to improve speed & reliability	
24	Main St/Jewel Av	Кеер	Q44-SBS, Q64, Q74, QM4, QM44
	Main St/70 Rd	Removed to improve speed & reliability	
25	Main St/72 Av	Кеер	Q44-SBS
26	Main St/75 Av	Кеер	Q44-SBS
27	Main St/76 Av	Кеер	Q44-SBS
28	Main St/77 Rd	Кеер	
	Main St/78 Rd	Removed to improve speed & reliability	
29	Main St/Union Tpke	Кеер	Q44-SBS, Q45, Q46, Q48, QM1, QM5, QM7, QM8, QM31, QM35
30	Main St/Grand Central Pkwy	Кеер	
31	Main St/82 Dr	Кеер	
32	Main St/139 St	Кеер	Q44-SBS, Q60, QM21, QM65, QM68
33	Queens Blvd/84 Dr	Кеер	E, C, Q44-SBS, QM21, QM65

On	Street/At Street	Proposal Note	Connections
	Queens Blvd/86 Av	Removed to improve speed & reliability	
34	Queens Blvd/87 Av	Кеер	
35	Queens Blvd/Jamaica Av	Added at existing bus stop	B ,Q54,Q56
36	Jamaica Av/144 Pl	Added at existing bus stop	
	Hillside Av/139 St	Removed due to new routing	
	Hillside Av/144 St	Removed due to new routing	
	Sutphin Blvd/Hillside Av	Removed due to new routing	
	Sutphin Blvd/Jamaica Av	Removed due to new routing	
37	Archer Av/Sutphin Blvd	Кеер	 , 0, 2, LIRR, AirTrain JFK, Q1, Q6, Q8, Q9, Q25, Q30, Q31, Q40, Q41, Q43, Q44-SBS, Q54, Q56, Q60, Q65, Q75, Q44
	Archer Av/149St	Removed to improve speed & reliability	
38	Archer Av/158 St	Кеер	 Q2, Q4, Q5, Q6, Q8, Q9, Q24, Q25, Q41, Q42, Q44-SBS, Q54, Q56, Q65, Q83, Q84, Q85, Q86, Q87, Q110, Q112, Q115
39	Archer Av/Parsons Blvd	Added at existing bus stop	 Q2, Q4, Q5, Q6, Q8, Q9, Q24, Q30, Q31, Q41, Q42, Q56, Q75, Q83, Q84, Q85, Q86, Q87, Q89, Q110, Q112, Q113, Q114
40	Archer Av/Guy R Brewer Blvd	Кеер	Q4, Q5, Q6, Q8, Q9, Q41, Q42, Q56, Q83, Q84, Q85, Q86, Q87, Q89, Q110, Q112, Q115
41	Archer Av/Merrick Blvd	Кеер	Q4, Q5, Q30, Q31, Q42, Q44- SBS, Q54, Q56, Q75, Q83, Q84, Q85, Q86, Q87, Q89, Q110

LOCAL

Q22 Rockaways Service between Far Rockaway and Rockaway Park

PROPOSED ROUTE SUMMARY

The Q22 will connect Far Rockaway and Rockaway Park via Beach Channel Dr and Rockaway Beach Blvd, with all trips terminating at Beach 116 St. Service west of Beach 116 St will be discontinued and replaced by the Q35. To the east, the Q22 will be extended to the Far Rockaway LIRR station. Two extended trips per day will serve Bayswater.

What's changed since the Proposed Final Plan?



Minor stop changes in response to public feedback

Added limited number of extended trips to Bayswater in response to public feedback

EXISTING ROUTES

Q22

PROPOSED CONNECTIONS

AS

LIRR

Q35, Q52-SBS, Q53-SBS, Q113, Q114

AVERAGE STOP SPACING

Existing: 1,031 ft

Proposed: 1,070 ft

PROPOSED FREQUENCIES* AND HOURS OF OPERATION

	Service Span	Overnight	Early Morning	AM Peak	Midday	PM Peak	Evening	Late Evening
WEEKDAY		12 am - 4 am	4 am - 6 am	6 am - 9 am	9 am - 3 pm	3 pm - 7 pm	7 pm - 9 pm	9 pm - 12 am
Existing	4:55 AM - 1:15 AM	-	24	6	6	9	15	18
Proposed	4:45 AM - 1:05 AM	-	24	7	7	9	12	18
SATURDAY	SATURDAY							
Existing	4:55 AM - 1:15 AM	-	40	20	8	8	17	20
Proposed	4:55 AM - 1:10 AM	-	40	18	8	9	17	20
SUNDAY								
Existing	4:55 AM - 1:15 AM	-	40	20	8	8	17	20
Proposed	4:55 AM - 1:10 AM	-	30	16	8	8	17	20

*Frequencies indicate how often the bus arrives on average in the peak direction in minutes.

no change added service reduced service

LOCAL

Q22 Rockaways Service between Far Rockaway and Rockaway Park



Q22 Rockaways

EASTBOUND to Far Rockaway

On	Street/At Street	Proposal Note	Connections
	Beach 169 St/Rockaway Point Blvd	Removed due to new routing	
	Rockaway Beach Blvd/Beach 149 St	Removed due to new routing	
	Rockaway Beach Blvd/B147 St	Removed due to new routing	
	Rockaway Beach Blvd/B141St	Removed due to new routing	
	Rockaway Beach Blvd/Beach 137 St	Removed due to new routing	
	Rockaway Beach Blvd/Beach 133 St	Removed due to new routing	
	Rockaway Beach Blvd/Beach 129 St	Removed due to new routing	
	Rockaway Beach Blvd/Beach 123 St	Removed due to new routing	
	Rockaway Beach Blvd/Beach 119 St	Removed due to new routing	
1	Beach 116 St/Newport Av	Added at existing bus stop	A S, Q35, Q53-SBS, QM16
2	Rockaway Beach Blvd/Beach 115 St	Кеер	(A) (S), Q53-SBS
3	Rockaway Beach Blvd/Beach 112 St	Кеер	
4	Rockaway Beach Blvd/Beach 108 St	Кеер	A S, Q35, Q53-SBS, QM16
5	Rockaway Beach Blvd/Beach 105 St	Кеер	(A) (S), Q53-SBS
6	Rockaway Beach Blvd/Beach 102 St	Кеер	Q53-SBS, QM16
7	Rockaway Beach Blvd/Beach 100 St	Кеер	(A) (S), Q53-SBS
8	Rockaway Beach Blvd/Beach 95 St	Кеер	Q53-SBS, QM17
	Rockaway Beach Blvd/Beach 92 St	Removed to improve speed & reliability	
9	Rockaway Beach Blvd/Beach 88 St	Кеер	(A) (S), Q52-SBS, QM17
10	Rockaway Beach Blvd/Beach 84 St	Кеер	Q52-SBS
11	Rockaway Beach Blvd/Beach 81 St	Кеер	Q52-SBS, QM17
	Rockaway Beach Blvd/Beach 79 St	Removed to improve speed & reliability	
12	Rockaway Beach Blvd/Beach 75 St	Кеер	Q52-SBS, QM17
13	Beach 73 St/Rockaway Beach Blvd	Кеер	Q52-SBS
14	Beach Channel Dr/Beach 71 St	Кеер	
15	Beach Channel Dr/Beach 69 St	Кеер	(A),QM17
16	Beach Channel Dr/Beach 67 St	Кеер	
17	Beach Channel Dr/Beach 63 St	Кеер	
18	Beach Channel Dr/Beach 59 St	Кеер	(A), Q52-SBS
19	Beach Channel Dr/Beach 54 St	Кеер	Q52-SBS, QM17
20	Beach Channel Dr/Beach 50 St	Кеер	Q52-SBS
	Beach Channel Dr/Beach 49 St	Removed to improve speed & reliability	
21	Beach Channel Dr/Beach 44 St	Кеер	
22	Beach Channel Dr/Beach 41 St	Кеер	
	Beach Channel Dr/Beach 38 St	Removed to improve speed & reliability	
23	Beach Channel Dr/Beach 35 St	Кеер	۵
24	Seagirt Blvd/Beach 29 St	Кеер	
	Seagirt Blvd/Camp Rd	Removed to improve speed & reliability	

EASTBOUND to Far Rockaway

On	Street/At Street	Proposal Note	Connections
25	Seagirt Blvd/Crest Rd	Кеер	
26	Beach 19 St/Seagirt Blvd	Кеер	Q113,Q114
27	Beach 19 St/Plainview Av	Кеер	QM17
28	Beach 19 St/Gateway Blvd	Кеер	
	Beach 19 St/Cornaga Av	Removed to improve speed & reliability	
29	Cornaga Av/Beach 19 St	Кеер	Q113, Q114
	Beach 21 St Terminal/Beach 21 St	Removed to improve speed & reliability	
30	Beach 21 St/Mott Av	Added at existing bus stop	A, Q113, Q114
31	Bay 28 St/Westbourne Av	New stop location, only served by the Bayswater twice daily routing	
32	Mott Av/Beach 22 St	Only served by the Bayswater twice daily routing	(A), Q113, QM17
33	Nameoke St/Redfern Av	New stop location	LIRR,Q114

WESTBOUND to Rockaway Park

1	Nameoke St/Redfern Av	New stop location	LIRR, Q114
2	Beach Channel Dr/Nameoke St	Added at existing bus stop	
3	Bay 28 St/Westbourne Av	New stop location, only served by the Bayswater twice daily routing	
4	Mott Av/Beach 22 St	Added at existing bus stop	(A), Q113, QM17
5	Beach 20 St/Cornaga Av	Кеер	Q113, Q114
	Beach 20 St/New Haven Av	Removed to improve speed & reliability	
6	Beach 20 St/Brookhaven Av	Кеер	
7	Beach 20 St/Plainview Av	Кеер	Q113, Q114, QM17
7	Beach 20 St/Seagirt Blvd	Кеер	Q113, Q114
8	Seagirt Blvd/Crest Rd	Кеер	Q113,Q114
	Seagirt Blvd/Fernside Pl	Removed to improve speed & reliability	
9	Seagirt Blvd/Beach 29 St	Кеер	
10	Beach Channel Dr/Beach 36 St	Кеер	
	Beach Channel Dr/Beach 38 St	Removed to improve speed & reliability	
11	Beach Channel Dr/Beach 40 St	Кеер	QM17
12	Beach Channel Dr/Beach 44 St	Кеер	
	Beach Channel Dr/Beach 47 St	Removed to improve speed & reliability	
13	Beach Channel Dr/Beach 51 St	Кеер	Q52-SBS
14	Beach Channel Dr/Beach 54 St	Кеер	Q52-SBS
15	Beach Channel Dr/Beach 59 St	Кеер	(A), Q52-SBS
16	Beach Channel Dr/Beach 63 St	Кеер	
17	Beach Channel Dr/Beach 67 St	Кеер	
18	Beach Channel Dr/Beach 69 St	Кеер	QM17
19	Beach Channel Dr/Beach 72 St	Кеер	
20	Rockaway Beach Blvd/Beach 73 St	Кеер	Q52-SBS

WESTBOUND to Rockaway Park

On	Street/At Street	Proposal Note	Connections	
	Rockaway Beach Blvd/Beach 75 St	Removed to improve speed & reliability		
21	Rockaway Beach Blvd/Beach 77 St	Кеер	Q52-SBS	
22	Rockaway Beach Blvd/Beach 81 St	Кеер	Q52-SBS, QM17	
23	Rockaway Beach Blvd/Beach 84 St	Кеер	Q52-SBS	
24	Rockaway Beach Blvd/Beach 88 St	Кеер	\land 🔄, Q52-SBS, QM17	
25	Rockaway Beach Blvd/Beach 92 St	Кеер	\land 🔄, Q52-SBS, QM16	
26	Rockaway Beach Blvd/Beach 95 St	Кеер	Q53-SBS, QM17	
27	Rockaway Beach Blvd/Beach 99 St	Кеер	▲ ⑤, Q53-SBS	
28	Rockaway Beach Blvd/Beach 102 St	Кеер	Q53-SBS, QM16	
29	Rockaway Beach Blvd/Beach 105 St	Кеер	\land 🔄, Q53-SBS	
30	Rockaway Beach Blvd/Beach 108 St	Кеер	(A) (S), Q35, Q53-SBS	
31	Beach Channel Dr/Rockaway Ferry	Кеер		
32	Beach 116 St/Newport Av	Кеер	A S, Q35, Q53-SBS, QM16	
	Rockaway Beach Blvd/Beach 110 St	Removed due to new routing		
	Rockaway Beach Blvd/Beach 116 St	Removed due to new routing		
	Rockaway Beach Blvd/Beach 118 St	Removed due to new routing		
	Rockaway Beach Blvd/Beach 124 St	Removed due to new routing		
	Rockaway Beach Blvd/Beach 129 St	Removed due to new routing		
	Rockaway Beach Blvd/Beach 133 St	Removed due to new routing		
	Rockaway Beach Blvd/Beach 137 St	Removed due to new routing		
	Rockaway Beach Blvd/B141St	Removed due to new routing		
	Rockaway Beach Blvd/Beach 145 St	Removed due to new routing		
	Rockaway Beach Blvd/Beach 149 St	Removed due to new routing		
	Beach 169 St/Rockaway Point Blvd	Removed due to new routing		

LOCAL

Q23 108th Street Service between East Elmhurst and Forest Hills

PROPOSED ROUTE SUMMARY

The Q23 will be rerouted to 108 St and Ditmars Blvd north of 43 Av and to Yellowstone Blvd in Forest Hills to avoid congestion near Corona Plaza and on Austin St. Service on the existing Astoria Blvd-Roosevelt Av segment on 102/103 Sts will be provided by the new Q14. Service on 29 Av will be discontinued, but with both the Q14 and the Q23, riders in East Elmhurst and Corona will see more frequent bus service overall.

What's changed since the Proposed Final Plan?

Minor stop balancing

Service to East Elmhurst restored via existing Q48 routing on 108 St and Ditmars Blvd and rerouted from Austin St to Yellowstone Blvd in Forest Hills due to congestion and community requests

PROPOSED FREQUENCIES* AND HOURS OF OPERATION

EXISTING ROUTES

Q23,Q48

PROPOSED CONNECTIONS

7 🕒 🗗 🕅 R

Q11, Q19, Q38, Q52-SBS, Q53-SBS, Q54, Q58, Q60, Q63, Q64, Q66, Q74, Q88, Q90, Q98

AVERAGE STOP SPACING

Existing: 698 ft

Proposed: 1,186 ft

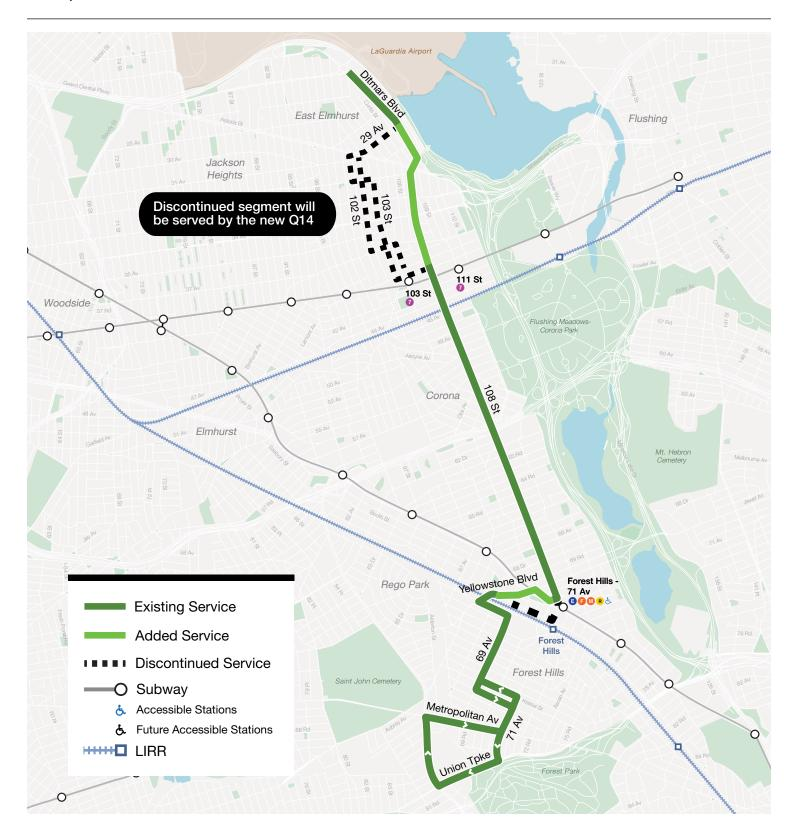
Service Span Overnight AM Peak Midday **PM Peak** Evening **Early Morning** Late Evening 12 am - 4 am 4 am - 6 am 6 am - 9 am 9 am - 3 pm 3 pm - 7 pm 7 pm - 9 pm 9 pm - 12 am **WEEKDAY** 4:15 AM - 1:20 AM Existing 20 8 10 6 9 18 -24 hours 48 24 8 10 6 9 15 Proposed **SATURDAY** Existing 4:15 AM - 1:20 AM 40 13 10 10 11 18 Proposed 24 hours 48 30 13 10 10 11 16 **SUNDAY** Existing 4:15 AM - 1:20 AM 40 12 -20 12 15 23 12 12 24 hours 48 60 18 15 23 Proposed

*Frequencies indicate how often the bus arrives on average in the peak direction in minutes.

no change added service reduced service

LOCAL

Q23 108th Street Service between East Elmhurst and Forest Hills



Q23 108th Street

NORTHBOUND to East Elmhurst

On	Street/At Street	Proposal Note	Connections	
1	Union Tpke/Crescent Apartments	Кеер		
2	Metropolitan Av/Woodhaven Blvd	Кеер	Q11, Q52-SBS, Q53-SBS, QM15	
3	Metropolitan Av/Selfridge St	Кеер	QM12, QM42	
	Metropolitan Av/69 Rd	Removed to improve speed & reliability		
4	Metropolitan Av/70 Av	New stop location	QM12, QM42	
	Metropolitan Av/70 Rd	Removed to improve speed & reliability		
5	71 Av/Metropolitan Av	Кеер	Q54, QM12, QM42	
	71 Av/Manse St	Removed to improve speed & reliability		
6	Kessel St/71Av	Кеер		
	Kessel St/70 Av	Removed to improve speed & reliability		
7	69 Av/Juno St	Кеер		
8	69 Av/Groton St	Кеер		
9	69 Av/Dartmouth St	Кеер		
	Burns St/68 Av	Removed to improve speed & reliability		
10	Burns St/Yellowstone Blvd	Кеер	QM12, QM42	
11	Yellowstone Blvd/Gerard Pl	Added at existing bus stop	Q60, QM4, QM11, QM18, QM44	
12	108St/71Av	Newstoplocation	E D M , Q60, Q64, Q74, QM4, QM11, QM18, QM44	
	Austin St/69 Rd	Removed due to new routing		
	Austin St/70 Rd	Removed due to new routing		
	71 Av/Queens Blvd	Removed due to new routing		
	108St/70Rd	Removed due to new routing		
	108 St/Jewel Av	Removed to improve speed & reliability		
13	108 St/69 Av	Кеер	Q64, Q74, QM4, QM12, QM42, QM44	
	108 St/68 Av	Removed to improve speed & reliability		
14	108 St/67 Av	Кеер	QM12, QM42	
	108 St/66 Av	Removed to improve speed & reliability		
15	108 St/65 Av	Кеер	QM12, QM42	
16	108 St/63 Dr	Кеер	Q38, QM10, QM11, QM12, QM40, QM42	
	108 St/63 Rd	Removed to improve speed & reliability		
17	108 St/62 Dr	Кеер	Q38, Q88, Q98, QM12, QM42	
18	108 St/Horace Harding Expwy N	Кеер	Q88, Q98, QM10, QM11, QM40	
	108 St/Waldron St	Removed to improve speed & reliability		
19	108 St/Van Cleef St	Кеер		
	108 St/Martense Av	Removed to improve speed and reliability		
20	108 St/51 Av	Keep	Q58	

NORTHBOUND to East Elmhurst

On	Street/At Street	Proposal Note	Connections
	108 St/49 Av	Removed to improve speed & reliability	
21	108 St/48 Av	Newstoplocation	
	108 St/47 Av	Removed to improve speed & reliability	
22	108 St/44 Av	Кеер	
23	108 St/Roosevelt Av	New stop location	0
24	108 St/37 Av	Added at existing bus stop	
25	108 St/Northern Blvd	Added at existing bus stop	Q19, Q63, Q66
26	31 Dr/Astoria Blvd	New stop location	Q19, Q90
27	Ditmars Blvd/29 Av	Added at existing bus stop	Q90
	43 Av/102 St	Removed due to new routing	
	103 St/Roosevelt Av	Removed due to new routing	
	103 St/37 Av	Removed due to new routing	
	103 St/35 Av	Removed due to new routing	
	103 St/Northern Blvd	Removed due to new routing	
	32 Av/103 St	Removed due to new routing	
	32 Av/101 St	Removed due to new routing	
	101 St/31 Av	Removed due to new routing	
	29 Av/Humphreys St	Removed due to new routing	
	29 Av/Ericsson St	Removed due to new routing	
	29 Av/Butler St	Removed due to new routing	
28	Ditmars Blvd/27 Av	Кеер	
	Ditmars Blvd/24 Rd	Removed to improve speed & reliability	

SOUTHBOUND to Forest Hills

29	Ditmars Blvd/102 St	Кеер	
1	Ditmars Blvd/102 St	Кеер	
	Ditmars Blvd/25 Av	Removed to improve speed & reliability	
2	Ditmars Blvd/27 Av	Кеер	
3	Ditmars Blvd/29 Av	Кеер	Q90
	29 Av/Butler St	Removed due to new routing	
	29 Av/Ericsson St	Removed due to new routing	
	29 Av/Humphreys St	Removed due to new routing	
	102 St/Astoria Blvd	Removed due to new routing	
	102 St/32 Av	Removed due to new routing	
	102 St/Northern Blvd	Removed due to new routing	
	102 St/34 Av	Removed due to new routing	
	102 St/35 Av	Removed due to new routing	
	102 St/37 Av	Removed due to new routing	
	37 Av/104 St	Removed due to new routing	
	104 St/Roosevelt Av	Removed due to new routing	

SOUTHBOUND to Forest Hills

On	Street/At Street	Proposal Note	Connections
	43 Av/104 St	Removed due to new routing	
	43 Av/108 St	Removed due to new routing	
4	31Dr/Astoria Blvd	Added at existing bus stop	Q19,Q90
5	108 St/Northern Blvd	Added at existing bus stop	Q63,Q66
6	108 St/37 Av	Added at existing bus stop	
7	108 St/Roosevelt Av	New stop location	0
8	108 St/43 Av	New stop location	
	108 St/45 Av	Removed to improve speed & reliability	
9	108 St/47 Av	Кеер	
	108 St/49 Av	Removed to improve speed & reliability	
10	108 St/Corona Av	Кеер	Q58
	108 St/Martense Av	Removed to improve speed & reliability	
11	108 St/Otis Av	New stop location	
	108 St/Waldron St	Removed to improve speed & reliability	
12	108 St/Horace Harding Expwy N	Кеер	Q88, Q98, QM10, QM11, QM40
13	108 St/Horace Harding Expwy S	Кеер	Q38, Q58, Q88, Q98, QM10, QM11, QM12, QM40, QM42
	108 St/62 Dr	Removed to improve speed & reliability	
14	108 St/63 Rd	Кеер	Q38, QM10, QM11, QM12, QM40, QM42
15	108 St/65 Av	Кеер	QM12,QM42
	108 St/66 Rd	Removed to improve speed & reliability	
16	108 St/67 Rd	Кеер	QM12,QM42
	108 St/68 Rd	Removed to improve speed & reliability	
17	108 St/69 Av	Newstoplocation	Q64, Q74, QM4, QM12, QM42, QM44
	108 St/69 Rd	Removed to improve speed & reliability	
18	70 Rd/Queens Blvd	Newstoplocation	E D M R , Q60, Q64, QM4, QM11, QM18, QM44
	108 St/Queens Blvd	Removed due to new routing	
	71 Av/Queens Blvd	Removed due to new routing	
	Austin St/70 Rd	Removed due to new routing	
	Austin St/69 Rd	Removed due to new routing	
19	Yellowstone Blvd/Queens Blvd	Added at existing bus stop	Q60, QM4, QM11, QM18, QM44
20	Burns St/Yellowstone Blvd	Кеер	QM12, QM42
	Burns St/68 Av	Removed to improve speed & reliability	
21	69 Av/Clyde St	Keep	
	69 Av/Exeter St	Removed to improve speed & reliability	
22	69 Av/Groton St	Keep	
	69 Av/Ingram St	Removed to improve speed & reliability	
23	69 Av/Loubet St	Кеер	

SOUTHBOUND to Forest Hills

On	Street/At Street	Proposal Note	Connections
	Loubet St/70 Av	Removed to improve speed & reliability	
24	71Av/LoubetSt	Кеер	
25	71 Av/Metropolitan Av	Кеер	Q54, QM12, QM42
26	Union Tpke/Crescent Apartments	Кеер	



Q24 Atlantic Avenue Service between Jamaica and Bushwick

PROPOSED ROUTE SUMMARY

The Q24 will continue to serve Atlantic Av and Broadway between Jamaica and Bushwick. The turnaround will be revised in Jamaica to use Archer Av in both directions, terminating at 88 Av/Parsons Blvd.

What's changed since the Proposed Final Plan?



Minor stop changes in response to public feedback

Revised turnaround in Jamaica to improve and simplify operations



Changes to the Q24 in Brooklyn will be part of the Brooklyn Bus Network Redesign

EXISTING ROUTES

Q24

PROPOSED CONNECTIONS

LIRR

AirTrain JFK

B7, B12, B13, B20, B25, B26, B38, B47, B52, B60, B83, Q1, Q4, Q5, Q6, Q7, Q8, Q9, Q10, Q11, Q20, Q25, Q30, Q31, Q37, Q40, Q41, Q42, Q43, Q44-SBS, Q52-SBS, Q53-SBS, Q54, Q56, Q60, Q65, Q75, Q80, Q83, Q84, Q85, Q86, Q87, Q89, Q110, Q111, Q112, Q113, Q114, Q115

AVERAGE STOP SPACING

Existing: 707 ft

Proposed: 884 ft

PROPOSED FREQUENCIES* AND HOURS OF OPERATION	

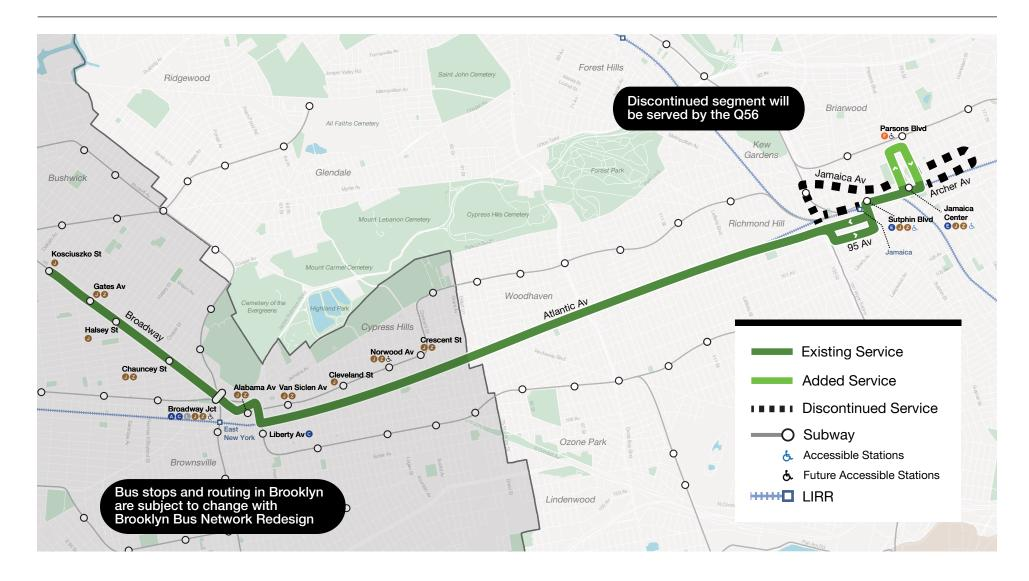
	Service Span	Overnight	Early Morning	AM Peak	Midday	PM Peak	Evening	Late Evening
WEEKDAY		12 am - 4 am	4 am - 6 am	6 am - 9 am	9 am - 3 pm	3 pm - 7 pm	7 pm - 9 pm	9 pm - 12 am
Existing	24 hours	48	11	7	12	11	17	26
-				-				
Proposed	24 hours	34	10	7	12	11	17	26
SATURDAY								
Existing	24 hours	48	20	12	15	14	17	20
Proposed	24 hours	48	20	12	15	14	17	20
SUNDAY								
Existing	24 hours	48	24	23	17	15	17	20
Proposed	24 hours	48	24	23	17	15	17	20

*Frequencies indicate how often the bus arrives on average in the peak direction in minutes.

no change added service reduced service



Q24 Atlantic Avenue Service between Jamaica and Bushwick



Q24 Atlantic Avenue

EASTBOUND to Jamaica

On	Street/At Street	Proposal Note	Connections
1	Patchen Av/Lafayette Av	Кеер	1 ,B38,B47
2	Broadway/Lafayette Av	Кеер	0 ,B38
3	Broadway/Greene Av	Кеер	B52
4	Broadway/QuincySt	Кеер	12 , B47, B52
5	Broadway/MadisonSt	Кеер	
6	Broadway/Jefferson Av	Кеер	1 , B7, B26
7	Broadway/HalseySt	Кеер	1 , B7, B26
8	Broadway/MacDonoughSt	Кеер	B7, B20, B60
9	Broadway/RockawayAv	Кеер	1 , 2 , B60
10	Broadway/ChaunceySt	Кеер	1 , 2 , B60
11	Broadway/GraniteSt	Кеер	00
12	Broadway/HullSt	Кеер	
13	Van Sinderen Av/Fulton St	Кеер	A C O Z D, B25
14	Jamaica Av/Georgia Av	Кеер	1 2 , B12, B20, B25
15	Atlantic Av/New Jersey Av	Кеер	G , B20, B83
16	Atlantic Av/Vermont St	Кеер	G , B20, B83
17	Atlantic Av/Bradford St	Кеер	00
18	Atlantic Av/Van Siclen Av	Кеер	00
19	Atlantic Av/Schenck Av	Кеер	
20	Atlantic Av/Warwick St	Кеер	
21	Atlantic Av/Elton St	Кеер	
22	Atlantic Av/Essex St	Кеер	
23	Atlantic Av/Berriman St	Кеер	
24	Atlantic Av/Milford St	Кеер	
25	Atlantic Av/Euclid Av	Кеер	B13
26	Atlantic Av/Crescent St	Кеер	B13
27	Atlantic Av/Autumn Av	Кеер	B13
28	Atlantic Av/Sheridan Av	Keep	
29	Atlantic Av/Eldert Ln	Кеер	
	Atlantic Av/75 St	Removed to improve speed & reliability	
30	Atlantic Av/76 St	New stop location	Q7
	Atlantic Av/77 St	Removed to improve speed & reliability	
	Atlantic Av/80 St	Removed to improve speed & reliability	
31	Atlantic Av/81St	New stop location	Q7
	Atlantic Av/82 Pl	Removed to improve speed & reliability	
32	Atlantic Av/84 St	Кеер	Q7
	Atlantic Av/86 St	Removed to improve speed & reliability	
33	Atlantic Av/88 St	Кеер	

EASTBOUND to Jamaica

On	Street/At Street	Proposal Note	Connections
	Atlantic Av/90 St	Removed to improve speed & reliability	
34	Atlantic Av/92 St	Кеер	Q11, QM15
35	Atlantic Av/Woodhaven Blvd	Кеер	Q11, QM15
	Atlantic Av/96 St	Removed to improve speed & reliability	
36	Atlantic Av/100 St	Кеер	
	Atlantic Av/102 St	Removed to improve speed & reliability	
37	Atlantic Av/104 St	Кеер	
	Atlantic Av/106 St	Removed to improve speed & reliability	
38	Atlantic Av/108 St	Кеер	Q37
39	Atlantic Av/111 St	Кеер	Q37
40	Atlantic Av/114 St	Кеер	
	Atlantic Av/117 St	Removed to improve speed & reliability	
41	Atlantic Av/Lefferts Blvd	Кеер	Q10, Q80, QM18
	Atlantic Av/121 St	Removed to improve speed & reliability	
42	Atlantic Av/124 St	Keep	
	Atlantic Av/127 St	Removed to improve speed & reliability	
43	Atlantic Av/130 St	Keep	
	Atlantic Av/132 St	Removed to improve speed & reliability	
44	Atlantic Av/134 St	Keep	
	Archer Av/Van Wyck Expwy Service Rd E	Removed due to new routing	
	Archer Av/143 St	Removed due to new routing	
	Archer Av/Sutphin Blvd	Removed due to new routing	
45	95 Av/Cresskill Pl	Added at existing bus stop	
46	95 Av/Liverpool St	Added at existing bus stop	LIRR, AirTrain JFK, Q6, Q8, Q9, Q25, Q41, Q60, Q65
47	Archer Av/Sutphin Blvd	Added at existing bus stop	 Q, LIRR, Air Train JFK, Q1, Q6, Q8, Q9, Q25, Q30, Q31, Q40, Q41, Q43, Q44-SBS, Q54, Q56, Q60, Q65, Q75
48	153 St/Jamaica Av	Added at existing bus stop	 Q, Q5, Q6, Q8, Q9, Q20, Q25, Q30, Q31, Q41, Q42, Q44- SBS, Q54, Q56, Q65, Q75, Q83, Q84, Q85, Q86, Q87, Q89, Q110
49	88 Av/Parsons Blvd	Added at existing bus stop	[], Q1, Q25, Q43, Q65, Q83, Q111, Q113, Q114, Q115
	Archer Av/149St	Removed due to new routing	
	Archer Av/158 St	Removed due to new routing	
	Archer Av/160 St	Removed due to new routing	
	Archer Av/Guy R Brewer Blvd	Removed due to new routing	
	Archer Av/Merrick Blvd	Removed due to new routing	

WESTBOUND to Bushwick

On	Street/At Street	Proposal Note	Connections
	Archer Av/Merrick Blvd	Removed due to new routing	
	Jamaica Av/165 St	Removed due to new routing	
	Jamaica Av/162 St	Removed due to new routing	
1	88 Av/Parsons Blvd	Added at existing bus stop	P. Q1, Q25, Q43, Q65, Q83, Q111, Q112, Q113, Q114, Q115
2	Archer Av/153 St	Added at existing bus stop	 Q2, Q4, Q5, Q6, Q8, Q9, Q20, Q30, Q31, Q41, Q44-SBS, Q56, Q75, Q85, Q86, Q87, Q89, Q111, Q112, Q113, Q114, Q115
	Jamaica Av/Sutphin Blvd	Removed due to new routing	
	Jamaica Av/144 St	Removed due to new routing	
	Jamaica Av/Queens Blvd	Removed due to new routing	
	Van Wyck Expwy Service Rd W/ Jamaica Av	Removed due to new routing	
	Van Wyck Expwy Service Rd W/89 Av	Removed due to new routing	
	Van Wyck Expwy Service Rd W/91 Av	Removed due to new routing	
3	Sutphin Blvd/94 Av	Added at existing bus stop	 Q, LIRR, Air Train JFK, Q6, Q8, Q9, Q20, Q30, Q31, Q40, Q41, Q43, Q44-SBS, Q60, Q75
4	94 Av/143 St	Added at existing bus stop	LIRR, AirTrain JFK
5	Atlantic Av/Van Wyck Expwy	Кеер	
6	Atlantic Av/130 St	Кеер	
	Atlantic Av/127 St	Removed to improve speed & reliability	
7	Atlantic Av/124 St	Кеер	
	Atlantic Av/121 St	Removed to improve speed & reliability	
8	Atlantic Av/Lefferts Blvd	Кеер	Q10, Q80, QM18
	Atlantic Av/117 St	Removed to improve speed & reliability	
9	Atlantic Av/114 St	Кеер	Q37
10	Atlantic Av/111St	Кеер	Q37
11	Atlantic Av/108 St	Кеер	
12	Atlantic Av/104 St	Кеер	
	Atlantic Av/102 St	Removed to improve speed & reliability	
13	Atlantic Av/100 St	Кеер	
14	Atlantic Av/96 St	Кеер	Q11, QM15
15	Atlantic Av/Woodhaven Blvd	Кеер	Q11, Q52-SBS, Q53-SBS, QM15
	Atlantic Av/92 St	Removed to improve speed & reliability	
16	Atlantic Av/90 St	Кеер	
	Atlantic Av/88 St	Removed to improve speed & reliability	
17	Atlantic Av/85 St	Кеер	Q7
	Atlantic Av/82 St	Removed to improve speed & reliability	

WESTBOUND to Bushwick

On	Street/At Street	Proposal Note	Connections
18	Atlantic Av/80 St	Кеер	Q7
	Atlantic Av/78 St	Removed to improve speed & reliability	
19	Atlantic Av/76 St	Кеер	Q7
	Atlantic Av/74 Pl	Removed to improve speed & reliability	
20	Atlantic Av/Grant Av	Кеер	
21	Atlantic Av/Crescent St	Кеер	J Z ,B13
22	Atlantic Av/Chestnut St	Кеер	
23	Atlantic Av/Logan St	Кеер	
24	Atlantic Av/Hale Av	Кеер	00
25	Atlantic Av/Shepherd Av	Кеер	
26	Atlantic Av/Linwood St	Кеер	0
27	Atlantic Av/Cleveland St	Кеер	0
28	Atlantic Av/Warwick St	Кеер	
29	Atlantic Av/Barbey St	Кеер	
30	Atlantic Av/Hendrix St	Кеер	00
31	Atlantic Av/Miller Av	Кеер	00
32	Atlantic Av/Wyona St	Кеер	
33	Atlantic Av/Pennsylvania Av	Кеер	© (1) (2 , B20, B83
34	Jamaica Av/Fanchon Pl	Кеер	J Z , B12, B25
35	Jamaica Av/Broadway	Кеер	1 2 , B12, B25, B83, Q56
36	Fulton St/Van Sinderen Av	Кеер	A C O Z D, B83, Q56
37	Broadway/Eastern Pkwy	Кеер	A C J Z , B20
38	Broadway/AberdeenSt	Кеер	
39	Broadway/GraniteSt	Кеер	1 2 , B60
40	Broadway/ChaunceySt	Кеер	1 2 , B60
41	Broadway/Cooper St	Кеер	1 2 , B60
42	Broadway/Schaeffer St	Кеер	B7, B20, B26, B60
43	Broadway/EldertSt	Кеер	1 , B7, B20, B26
44	Broadway/HalseySt	Кеер	1 , B26
45	Broadway/Jefferson Av	Кеер	1 , B7, B26
46	Broadway/MadisonSt	Кеер	0 2 , B52
47	Broadway/Gates Av	Кеер	0 2 , B47, B52
48	Broadway/GroveSt	Кеер	0 2 , B47, B52
49	Broadway/Greene Av	Кеер	B38
50	Van Buren St/Broadway	Кеер	1 , B38, B47
51	Patchen Av/Lafayette Av	Кеер	J , B38, B47

LIMITED

Q25 Kissena / Parsons Boulevards Service between College Point and Jamaica

PROPOSED ROUTE SUMMARY

The Q25 will maintain its existing routing between College Point and Jamaica. The route will absorb existing Q34 trips to provide all-day frequent service along Kissena and Parsons Blvds. College Point riders will see increased service.

What's changed since the Proposed Final Plan?

Minor stop changes in response to public feedback

EXISTING ROUTES

Q25,Q34

PROPOSED CONNECTIONS

7800

LIRR

AirTrain JFK

Q1, Q4, Q5, Q6, Q8, Q9, Q12, Q13, Q15, Q16, Q17, Q19, Q20, Q24, Q26, Q27, Q28, Q30, Q31, Q40, Q41, Q42, Q43, Q44-SBS, Q45, Q46, Q48, Q50, Q54, Q56, Q58, Q60, Q61, Q63, Q64, Q65, Q66, Q74, Q75, Q76, Q83, Q84, Q85, Q86, Q87, Q88, Q89, Q90, Q98, Q110, Q111, Q112, Q113, Q114, Q115

AVERAGE STOP SPACING

Existing: 808 ft

Proposed: 1,234 ft

PROPOSED FREQUENCIES* AND HOURS OF OPERATION

	Service Span	Overnight	Early Morning	AM Peak	Midday	PM Peak	Evening	Late Evening
WEEKDAY		12 am - 4 am	4 am - 6 am	6 am - 9 am	9 am - 3 pm	3 pm - 7 pm	7 pm - 9 pm	9 pm - 12 am
Existing	24 hours	34	12	4	8	5	13	18
Proposed	24 hours	40	9	4	6	4	10	16
SATURDAY								
Existing	24 hours	40	20	13	10	11	13	18
Proposed	24 hours	40	20	13	10	11	13	18
SUNDAY								
Existing	24 hours	34	40	20	12	14	17	30
Proposed	24 hours	34	40	20	12	14	17	30

*Frequencies indicate how often the bus arrives on average in the peak direction in minutes.

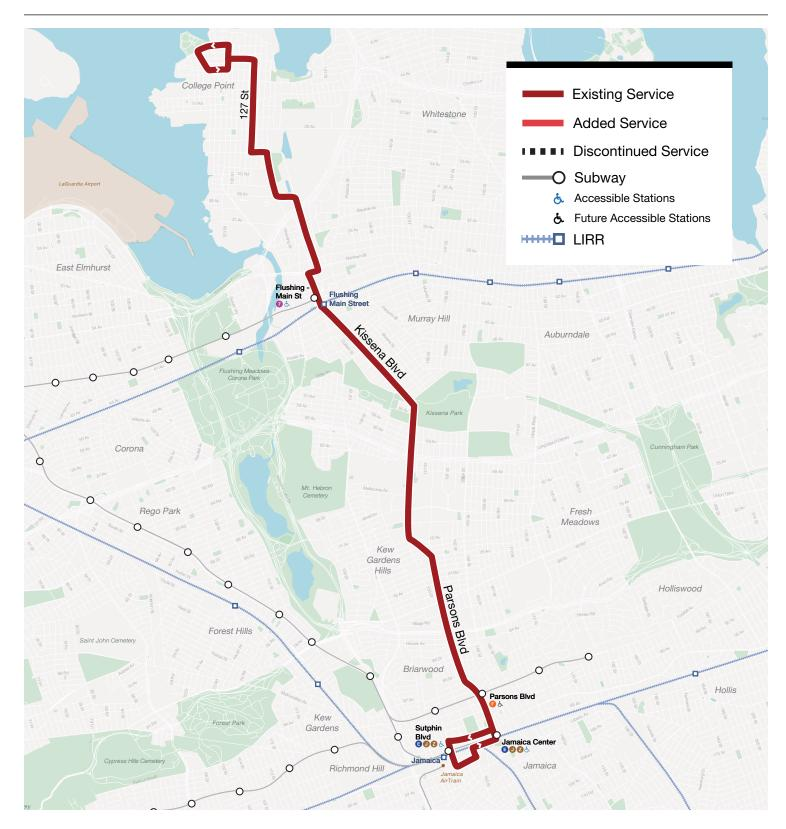
no change added service reduced service

LIMITED

Q25 Kis Servio

Kissena / Parsons Boulevards

Service between College Point and Jamaica



Q25 Kissena / Parsons Boulevards

NORTHBOUND to College Point

On	Street/At Street	Proposal Note	Connections
1	Sutphin Blvd/94 Av	Кеер	 Q, LIRR, AirTrain JFK, Q6, Q8, Q9, Q20, Q30, Q31, Q40, Q41, Q43, Q44-SBS, Q60, Q75
2	Archer Av/153 St	Кеер	 Q2, Q4, Q5, Q6, Q8, Q9, Q20, Q24, Q30, Q31, Q42, Q44-SBS, Q75, Q84, Q85, Q86, Q87, Q89, Q111, Q112, Q113, Q114, Q115
3	Parsons Blvd/Jamaica Av	Кеер	 Q. Q4, Q5, Q6, Q8, Q9, Q20, Q24, Q30, Q31, Q41, Q42, Q56, Q75, Q83, Q84, Q85, Q86, Q87, Q89, Q110, Q111, Q112, Q113, Q114, Q115, Q25, Q65
	Parsons Blvd/89 Av	Removed to improve speed & reliability	
4	Parsons Blvd/88 Av	Кеер	[], Q1, Q24, Q43, Q83, Q110, Q111, Q112, Q113, Q114, Q115
5	Parsons Blvd/87 Av	Кеер	[], Q1, Q43, Q65, Q83, Q111, Q113, Q114, Q115
6	Parsons Blvd/159 St	Кеер	
	Parsons Blvd/85 Av	Removed to improve speed & reliability	
7	Parsons Blvd/84 Rd	Кеер	
	Parsons Blvd/Grand Central Pkwy	Removed to improve speed & reliability	
8	Parsons Blvd/82 Dr	Кеер	
	Parsons Blvd/Goethals Av	Removed to improve speed & reliability	
9	Parsons Blvd/Union Tpke	Кеер	Q45, Q46, Q48, QM1, QM5, QM7, QM8, QM31, QM35
	Parsons Blvd/78 Av	Removed to improve speed & reliability	
10	Parsons Blvd/77 Av	Кеер	
	Parsons Blvd/76 Av	Removed to improve speed & reliability	
11	Kissena Blvd/75 Av	Кеер	
12	Kissena Blvd/Aguilar Av	Кеер	
	Kissena Blvd/71 Av	Removed to improve speed & reliability	
13	Kissena Blvd/Jewel Av	Кеер	Q64, Q74, QM4, QM44
14	Kissena Blvd/Melbourne Av	Кеер	
15	Kissena Blvd/Queens College	Кеер	
	Kissena Blvd/64 Av	Removed to improve speed & reliability	
16	Kissena Blvd/Horace Harding Expwy	Кеер	Q88
17	Kissena Blvd/58 Av	Кеер	
18	Kissena Blvd/Rose Av	Кеер	

NORTHBOUND to College Point

On	Street/At Street	Proposal Note	Connections
	Kissena Blvd/Poplar Av	Removed to improve speed & reliability	
19	Kissena Blvd/Negundo Av	Кеер	
20	Kissena Blvd/Holly Av	Кеер	
21	Kissena Blvd/45 Av	Кеер	
	Kissena Blvd/Cherry Av	Removed to improve speed & reliability	
22	Kissena Blvd/Ash Av	Кеер	
	Kissena Blvd/Maple Av	Removed to improve speed & reliability	
23	Kissena Blvd/Sanford Av	Кеер	Q20, Q44-SBS, Q58, Q98
24	Main St/Roosevelt Av	Кеер	 LIRR, Q12, Q13, Q15, Q16, Q17, Q19, Q20, Q28, Q44-SBS, Q50, Q61, Q63, Q66, Q90
25	Main St/Northern Blvd	Кеер	Q17, Q19, Q26, Q63, Q66
26	Linden PI/35 Av	Кеер	
	Linden PI/32 Av	Removed to improve speed & reliability	
27	Linden PI/31 Rd	Кеер	Q61, QM2, QM20, QM32
28	Linden PI/Whitestone Expwy	Кеер	QM2, QM20, QM32
29	28 Av/Ulmer St	Кеер	
	Ulmer St/26 Av	Removed to improve speed & reliability	
30	Ulmer St/25 Av	Кеер	
	23 Av/129 St	Removed to improve speed & reliability	
31	127 St/23 Av	Кеер	
	127 St/22 Av	Removed to improve speed & reliability	
32	127 St/20 Av	Кеер	Q20
33	127 St/14 Av	Кеер	Q76
34	127 St/11 Av	Кеер	
	127 St/9 Av	Removed to improve speed & reliability	
35	7 Av/127 St	Кеер	
	7 Av/125 St	Removed to improve speed & reliability	
36	College Pt Blvd/7 Av	Кеер	
	College Pt Blvd/Lax Av	Removed to improve speed & reliability	
37	Poppenhusen Av/119 St	Кеер	

SOUTHBOUND to Jamaica

1	Poppenhusen Av/119 St	Кеер
	119 St/9 Av	Removed to improve speed & reliability
2	9 Av/College Pl	Кеер
	College Pt BI/9 Av	Removed to improve speed & reliability
3	7 Av/College Pt Blvd	Кеер
	7 Av/125 St	Removed to improve speed & reliability
4	127 St/7 Av	Кеер
	127 St/9 Av	Removed to improve speed & reliability
5	127 St/11 Av	Кеер

Queens Bus Network Redesign

SOUTHBOUND to Jamaica

On	Street/At Street	Proposal Note	Connections
6	127 St/15 Av	Кеер	Q76
7	127 St/20 Av	Кеер	Q20
	127 St/22 Av	Removed to improve speed & reliability	
8	23 Av/127 St	Кеер	
	23 Av/129 St	Removed to improve speed & reliability	
9	Ulmer St/25 Av	Кеер	
	Ulmer St/26 Av	Removed to improve speed & reliability	
10	28 Av/Ulmer St	Кеер	
11	Linden PI/Whitestone Expwy	Кеер	QM2, QM20, QM32
12	Linden PI/31 Rd	Кеер	QM20
	Linden PI/32 Av	Removed to improve speed & reliability	
13	Linden PI/35 Av	Кеер	
14	Main St/Northern Blvd	Кеер	Q17, Q19, Q44-SBS, Q63, Q66
15	Main St/40 Rd	Кеер	 LIRR, Q12, Q13, Q15, Q17, Q19, Q20, Q26, Q27, Q44-SBS, Q50, Q58, Q61, Q63, Q65, Q66, Q90, Q98
	Kissena Blvd/Main St	Removed to improve speed & reliability	
16	Kissena Blvd/Sanford Av	Кеер	Q17, Q26, Q27, Q58, Q65, Q98
17	Kissena Blvd/Franklin Av	Кеер	
	Kissena Blvd/Beech Av	Removed to improve speed & reliability	
18	Kissena Blvd/Elder Av	Кеер	
	Kissena Blvd/45 Av	Removed to improve speed & reliability	
19	Kissena Blvd/Holly Av	Кеер	
20	Kissena Blvd/Mulberry Av	Кеер	
	Kissena Blvd/Oak Av	Removed to improve speed & reliability	
21	Kissena Blvd/Rose Av	Кеер	
22	Kissena Blvd/Booth Memorial Av	Кеер	
23	Kissena Blvd/60 Av	Кеер	Q88
	Kissena Blvd/64 Av	Removed to improve speed & reliability	
24	Kissena Blvd/Queens College	Кеер	
25	Kissena Blvd/Melbourne Av	Кеер	Q64, Q74, QM4, QM44
26	Kissena Blvd/Jewel Av	Кеер	Q64, Q74, QM4, QM44
	Kissena Blvd/70 Rd	Removed to improve speed & reliability	
27	Kissena Blvd/71 Av	New stop location	
	Kissena Blvd/72 Rd	Removed to improve speed & reliability	
28	Kissena Blvd/73 Av	Кеер	
	Parsons Blvd/75 Rd	Removed to improve speed & reliability	
29	Parsons Blvd/76 Rd	Кеер	
	Parsons Blvd/77 Rd	Removed to improve speed & reliability	
	Parsons Blvd/78 Rd	Removed to improve speed & reliability	

SOUTHBOUND to Jamaica

On	Street/At Street	Proposal Note	Connections
30	Parsons Blvd/Union Tpke	Кеер	Q45, Q46, Q48, QM1, QM5, QM7, QM8, QM31, QM35
31	Parsons Blvd/Village Rd	Кеер	
	Parsons Blvd/Grand Central Pkwy	Removed to improve speed & reliability	
32	Parsons Blvd/Hoover Av	Кеер	
	Parsons Blvd/84 Dr	Removed to improve speed & reliability	
33	Parsons Blvd/85 Dr	Кеер	
34	Parsons Blvd/Hillside Av	Кеер	[], Q1, Q24, Q43, Q65, Q83, Q110, Q111, Q112, Q113, Q114, Q115
	Parsons Blvd/89 Av	Removed to improve speed & reliability	
35	Parsons Blvd/Jamaica Av	Кеер	 Q2, Q4, Q5, Q6, Q8, Q9, Q20, Q24, Q30, Q31, Q42, Q44-SBS, Q75, Q83, Q84, Q85, Q86, Q87, Q89, Q111, Q112, Q113, Q114, Q115
36	Jamaica Av/153 St	Кеер	 Q2, Q5, Q6, Q8, Q9, Q20, Q24, Q30, Q31, Q41, Q42, Q44-SBS, Q54, Q56, Q75, Q83, Q84, Q85, Q86, Q87, Q89, Q110, Q112, Q115
37	Sutphin Blvd/94 Av	Кеер	 LIRR, Air Train JFK, Q6, Q8, Q9, Q20, Q24, Q30, Q31, Q40, Q41, Q43, Q44-SBS, Q60, Q75

LOCAL

Q26 College Point – Fresh Meadows

PROPOSED ROUTE SUMMARY

The Q26 will be extended north to College Point, replacing Q65 service along College Point Blvd. In Flushing, the Q26 will be rerouted along Sanford Av and Main St. The route will expand to 24/7 service with increased frequencies. Overnight, the Q26 will only operate between College Point and Flushing.

What's changed since the Proposed Final Plan?

Minor stop balancing

EXISTING ROUTES

Q26, Q27, Q65

PROPOSED CONNECTIONS

7

LIRR

Q12, Q13, Q15, Q16, Q17, Q19, Q20, Q25, Q27, Q28, Q30, Q31, Q44-SBS, Q50, Q58, Q61, Q63, Q65, Q66, Q74, Q75, Q76, Q90, Q98

AVERAGE STOP SPACING

Existing: 674 ft

Proposed: 1,156 ft

PROPOSED FREQUENCIES* AND HOURS OF OPERATION

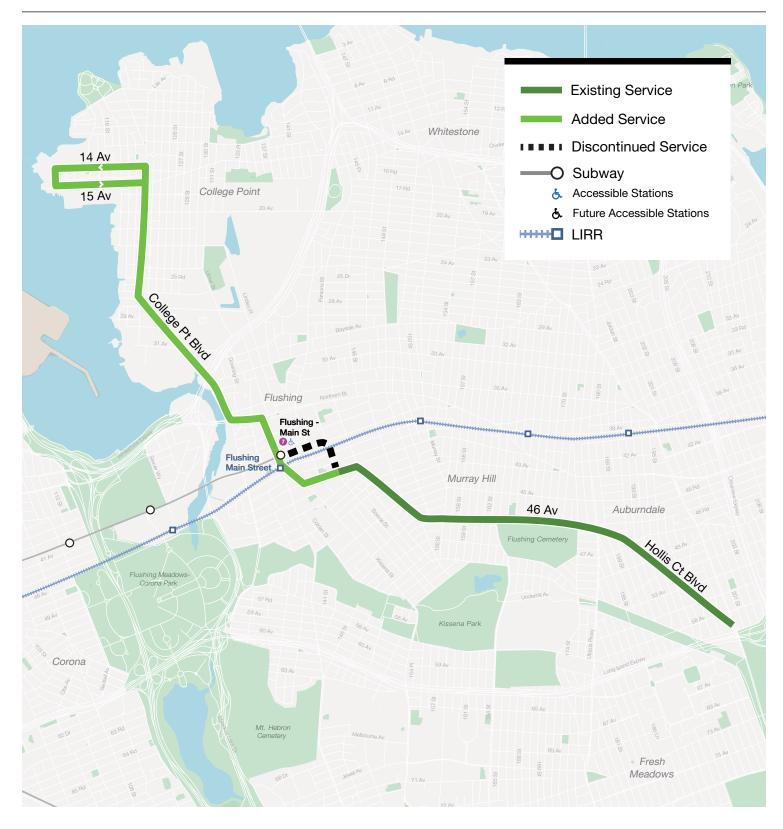
	Service Span	Overnight	Early Morning	AM Peak	Midday	PM Peak	Evening	Late Evening
WEEKDAY		12 am - 4 am	4 am - 6 am	6 am - 9 am	9 am - 3 pm	3 pm - 7 pm	7 pm - 9 pm	9 pm - 12 am
Existing	Peak hours only	-	20	11	-	14	17	-
Proposed	24 hours	30	12	6	10	6	10	16
SATURDAY								
Existing	-	-	-	-	-	-	-	-
Proposed	24 hours	30	24	13	12	12	13	23
SUNDAY								
Existing	-	-	-	-	-	-	-	-
Proposed	24 hours	30	24	15	11	10	12	23

*Frequencies indicate how often the bus arrives on average in the peak direction in minutes.

no change added service reduced service

LOCAL

Q26 College Point – Fresh Meadows



Q26 College Point – Fresh Meadows

NORTHBOUND to College Point

On	Street/At Street	Proposal Note	Connections
1	Hollis Ct Blvd/Francis Lewis Blvd	Кеер	Q30, Q74, Q75, Q76
2	Hollis Ct Blvd/56 Av	Кеер	
	Hollis Ct Blvd/Weeks Ln	Removed to improve speed & reliability	
3	Hollis Ct Blvd/50 Av	Кеер	
	Hollis Ct Blvd/194 St	Removed to improve speed & reliability	
4	Hollis Ct Blvd/47 Av	Кеер	Q27,Q31
	Hollis Ct Blvd/190 St	Removed to improve speed & reliability	
5	46 Av/Utopia Pkwy	Кеер	Q31
	46 Av/Auburndale Ln	Removed to improve speed & reliability	
6	46 Av/171St	Кеер	
	46 Av/169 St	Removed to improve speed & reliability	
7	46 Av/167 St	Кеер	
	46 Av/164 St	Removed to improve speed & reliability	
8	46 Av/163 St	Кеер	Q65
	46 Av/160 St	Removed to improve speed & reliability	
9	46 Av/158 St	Кеер	
	46 Av/156 St	Removed to improve speed & reliability	
	46 Av/149 St	Removed to improve speed & reliability	
10	46 Av/Parsons Blvd	Кеер	
	Parsons Blvd/45 Av	Removed to improve speed & reliability	
11	Parsons Blvd/Elm Av	New stop location	
	Parsons Blvd/Cherry Av	Removed to improve speed & reliability	
12	Parsons Blvd/Beech Av	Кеер	
	Sanford Av/Parsons Blvd	Removed to improve speed & reliability	
13	Sanford Av/Bowne St	Added at existing bus stop	Q13
14	Kissena Blvd/Sanford Av	Added at existing bus stop	Q20, Q44-SBS, Q58, Q98
	Bowne St/Sanford Av	Removed due to new routing	
	Roosevelt Av/Bowne St	Removed due to new routing	
	Roosevelt Av/Union St	Removed due to new routing	
15	Main St/Roosevelt Av	Added at existing bus stop	 LIRR, Q12, Q13, Q15, Q16, Q17, Q19, Q20, Q28, Q44-SBS, Q50, Q61, Q63, Q66, Q90
16	Main St/Northern Blvd	Added at existing bus stop	Q17, Q20, Q25, Q44-SBS, Q50, Q61
17	Northern Blvd/College Pt Blvd	Added at existing bus stop	
18	College Pt Blvd/Whitestone Expwy	Added at existing bus stop	
19	College Pt Blvd/31 Av	Added at existing bus stop	
20	College Pt Blvd/30 Av	Added at existing bus stop	

NORTHBOUND to College Point

On	Street/At Street	Proposal Note	Connections
21	College Pt Blvd/123 St	Added at existing bus stop	
	College Pt Blvd/26 Av	Removed to improve speed & reliability	
22	College Pt Blvd/25 Rd	Added at existing bus stop	
23	College Pt Blvd/23 Av	Added at existing bus stop	
24	College Pt Blvd/20 Av	Added at existing bus stop	
25	College Pt Blvd/18 Av	Added at existing bus stop	Q20, Q76
26	14 Av/College Pt Blvd	Added at existing bus stop	Q20, Q76
27	14 Av/119 St	Added at existing bus stop	
28	14 Av/115 St	Added at existing bus stop	
29	14 Av/110 St	Added at existing bus stop	

SOUTHBOUND to Fresh Meadows

1	110 St/14 Av	Added at existing bus stop	
	110 St/15 Av	Removed to improve speed & reliability	
2	15 Av/112 St	Added at existing bus stop	
	15 Av/114 St	Removed to improve speed & reliability	
3	15 Av/117 St	Added at existing bus stop	
	15 Av/119 St	Removed to improve speed & reliability	
4	College Pt Blvd/15 Av	Added at existing bus stop	Q76
5	College Pt Blvd/20 Av	Added at existing bus stop	Q20
6	College Pt Blvd/23 Av	Added at existing bus stop	
7	College Pt Blvd/25 Rd	Added at existing bus stop	
	College Pt Blvd/26 Av	Removed to improve speed & reliability	
8	College Pt Blvd/123 St	Added at existing bus stop	
9	College Pt Blvd/30 Av	Added at existing bus stop	
10	College Pt Blvd/31Av	Added at existing bus stop	
11	College Pt Blvd/Whitestone Expwy	Added at existing bus stop	
	College Pt Blvd/32 Av	Removed to improve speed & reliability	
12	Northern Blvd/College Pt Blvd	Added at existing bus stop	
13	Main St/Northern Blvd	Added at existing bus stop	Q17, Q19, Q44-SBS, Q63, Q66
14	Main St/Roosevelt Av	Added at existing bus stop	 LIRR, Q12, Q13, Q15, Q17, Q19, Q20, Q25, Q27, Q44-SBS, Q50, Q58, Q61, Q63, Q66, Q90, Q98
15	Sanford Av/Kissena Blvd	Added at existing bus stop	Q17, Q25
	Roosevelt Av/Main St	Removed due to new routing	
	Roosevelt Av/Bowne St	Removed due to new routing	
	BowneSt/41Av	Removed due to new routing	
16	Sanford Av/Bowne St	Кеер	Q15
	Sanford Av/Parsons Blvd	Removed to improve speed & reliability	
17	Parsons Blvd/Ash Av	Кеер	

SOUTHBOUND to Fresh Meadows

On Street/At Street		Proposal Note	Connections
	Parsons Blvd/Cherry Av	Removed to improve speed & reliability	
18	Parsons Blvd/Elm Av	Кеер	
	Parsons Blvd/Hawthorne Av	Removed to improve speed & reliability	
19	46 Av/Parsons Blvd	Кеер	
	46 Av/156 St	Removed to improve speed & reliability	
20	46 Av/158 St	Кеер	
	46 Av/160 St	Removed to improve speed & reliability	
21	46 Av/162 St	Кеер	Q65
	46 Av/164 St	Removed to improve speed & reliability	
22	46 Av/166 St	Кеер	
	46 Av/168 St	Removed to improve speed & reliability	
23	46 Av/170 St	Кеер	
	46 Av/Auburndale Ln	Removed to improve speed & reliability	
24	Hollis Ct Blvd/Utopia Pkwy	Кеер	Q31
	Hollis Ct Blvd/190 St	Removed to improve speed & reliability	
25	Hollis Ct Blvd/47 Av	Кеер	Q27,Q31
	Hollis Ct Blvd/48 Av	Removed to improve speed & reliability	
26	Hollis Ct Blvd/195 St	Кеер	
	Hollis Ct Blvd/53 Av	Removed to improve speed & reliability	
27	Hollis Ct Blvd/56 Av	Кеер	
	Hollis Ct Blvd/199 St	Removed to improve speed & reliability	
28	Francis Lewis Blvd/58 Av	Кеер	Q30, Q74, Q75, Q76

RUSH

Q27 Flushing – Cambria Heights

PROPOSED ROUTE SUMMARY

The Q27 will continue to connect Flushing to Cambria Heights but will be rerouted from Holly Av and Kissena Blvd to Parsons Blvd and Sanford Av to improve operations. The Q17 and Q25 will provide service along Kissena Blvd instead. The Q27 will have limited-stop Rush service from Utopia Pkwy to Flushing, where the Q26 will serve local stops. The Q27 will make local stops overnight along 46 Av and Parsons Blvd.

What's changed since the Proposed Final Plan?



Minor stop changes in response to public feedback

PROPOSED FREQUENCIES* AND HOURS OF OPERATION

Restored existing southern turnaround

EXISTING ROUTES

Q27

PROPOSED CONNECTIONS



LIRR

Q1, Q2, Q4, Q12, Q13, Q15, Q16, Q17, Q19, Q20, Q25, Q26, Q28, Q30, Q31, Q36, Q43, Q44-SBS, Q46, Q48, Q50, Q51, Q58, Q61, Q63, Q65, Q66, Q74, Q75, Q76, Q77, Q82, Q83, Q84, Q88, Q90, Q98, Q110

AVERAGE STOP SPACING

Existing: 673 ft

Proposed: 1,185 ft

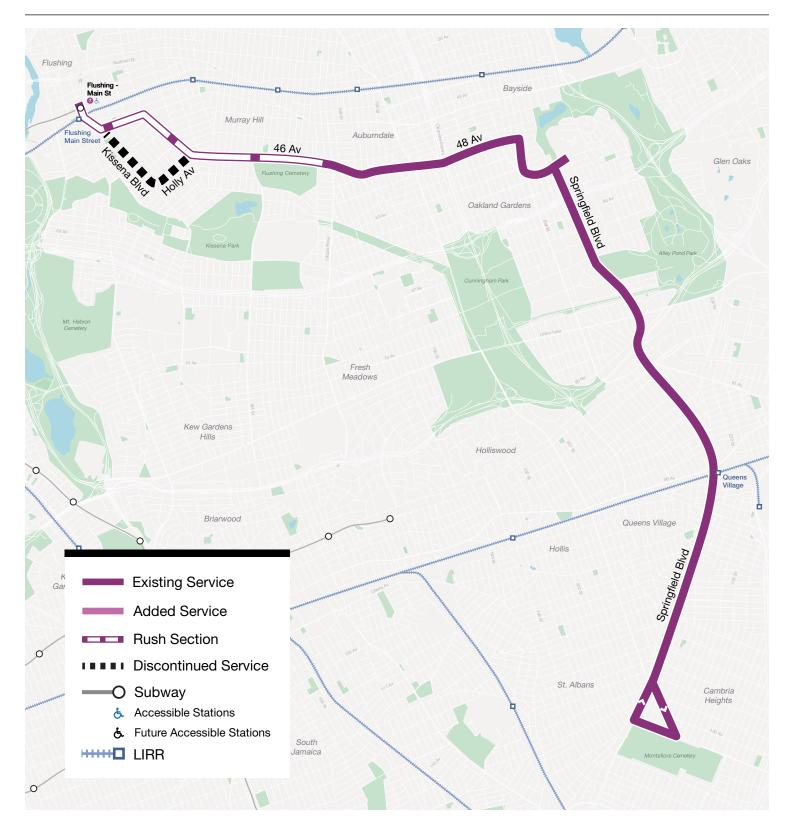
	Service Span	Overnight	Early Morning	AM Peak	Midday	PM Peak	Evening	Late Evening
WEEKDAY		12 am - 4 am	4 am - 6 am	6 am - 9 am	9 am - 3 pm	3 pm - 7 pm	7 pm - 9 pm	9 pm - 12 am
Existing	24 hours	24	8	3	5	4	4	8
Proposed	24 hours	30	9	5	4	5	7	11
SATURDAY								
Existing	24 hours	27	13	5	5	6	6	9
Proposed	24 hours	34	13	7	9	8	9	12
SUNDAY								
Existing	24 hours	30	20	7	6	8	8	13
Proposed	24 hours	34	20	9	10	10	11	15

*Frequencies indicate how often the bus arrives on average in the peak direction in minutes.

no change added service reduced service

RUSH

Q27 Flushing – Cambria Heights



Q27 Flushing – Cambria Heights

NORTHBOUND to Flushing

On	Street/At Street	Proposal Note	Connections
	Springfield Blvd/121 Av	Removed to improve speed & reliability	
1	Springfield Blvd/120 Av	Added at existing bus stop	Q77,Q84
	Springfield Blvd/119 Av	Removed to improve speed & reliability	
	Springfield Blvd/118 Av	Removed to improve speed & reliability	
2	Springfield Blvd/Linden Blvd	Кеер	Q4, Q51, QM64
	Springfield Blvd/116 Av	Removed to improve speed & reliability	
3	Springfield Blvd/115 Rd	Кеер	Q83
4	Springfield Blvd/114 Av	Кеер	Q83
	Springfield Blvd/Murdock Av	Removed to improve speed & reliability	
5	Springfield Blvd/112 Rd	Кеер	Q83
	Springfield Blvd/111 Rd	Removed to improve speed & reliability	
6	Springfield Blvd/109 Av	Кеер	
7	Springfield Blvd/107 Av	Кеер	Q2
	Springfield Blvd/104 Av	Removed to improve speed & reliability	
8	Springfield Blvd/Hempstead Av	Кеер	Q2,Q82
	Springfield Blvd/100 Av	Removed to improve speed & reliability	
9	Springfield Blvd/98 Av	Кеер	LIRR, Q88, Q110
10	Springfield Blvd/Jamaica Av	Кеер	LIRR, Q36, Q88, Q110
	Springfield Blvd/94 Dr	Removed to improve speed & reliability	
	Springfield Blvd/94 Av	Removed to improve speed & reliability	
11	Springfield Blvd/93 Av	Кеер	
12	Springfield Blvd/92 Av	Кеер	
	Springfield Blvd/91 Av	Removed to improve speed & reliability	
13	Springfield Blvd/90 Av	Кеер	
14	Springfield Blvd/89 Av	Кеер	Q1, Q36, Q43, QM68
15	Springfield Blvd/Hillside Av	Кеер	Q1, Q36, Q43, QM68
	Springfield Blvd/Sawyer Av	Removed to improve speed & reliability	
	Springfield Blvd/223 St	Removed to improve speed & reliability	
16	Springfield Blvd/Union Tpke	Кеер	Q46, Q48, QM6, QM36
	Springfield Blvd/Kingsbury Av	Removed to improve speed & reliability	
17	Springfield Blvd/76 Av	Кеер	
18	Springfield Blvd/73 Av	Кеер	Q88, QM5, QM8, QM35
	Springfield Blvd/69 Av	Removed to improve speed & reliability	
19	Springfield Blvd/67 Av	Кеер	
	Springfield Blvd/64 Av	Removed to improve speed & reliability	
20	Springfield Blvd/Horace Harding Expwy S	Кеер	Q30,Q74,Q75

NORTHBOUND to Flushing

On	Street/At Street	Proposal Note	Connections
21	Springfield Blvd/Horace Harding Expwy N	Кеер	Q30, QM5, QM8, QM35
	Springfield Blvd/58 Av	Removed to improve speed & reliability	
22	Springfield Blvd/56 Av	Кеер	Q74
23	56 Av/QCC	Кеер	Q74,Q75
24	Luke PI/217 St	Кеер	
	216 St/51 Av	Removed to improve speed & reliability	
	216 St/49 Av	Removed to improve speed & reliability	
25	48 Av/216 St	Кеер	
	48 Av/215 St	Removed to improve speed & reliability	
26	48 Av/Bell Blvd	Кеер	
	48 Av/212 St	Removed to improve speed & reliability	
27	48 Av/Oceania St	Кеер	
	48 Av/207 St	Removed to improve speed & reliability	
28	Rocky Hill Rd/Clearview Expwy	Кеер	
	Rocky Hill Rd/202 St	Removed to improve speed & reliability	
29	47 Av/Francis Lewis Blvd	Кеер	Q76
	47 Av/197 St	Removed to improve speed & reliability	
30	47 Av/196 St	Кеер	
	47 Av/193 St	Removed to improve speed & reliability	
31	Hollis Ct Blvd/190 St	Кеер	Q26
32	46 Av/Utopia Pkwy	Кеер	Q31
	46 Av/Auburndale Ln	Removed to provide nonstop "Rush" service	
	46 Av/171 St	Stop only served overnight	
	46 Av/169 St	Removed to provide nonstop "Rush" service	
	46 Av/167 St	Stop only served overnight	
	46 Av/164 St	Removed to provide nonstop "Rush" service	
33	46 Av/163 St	Кеер	Q65
	46 Av/160 St	Removed to provide nonstop "Rush" service	
	46 Av/158 St	Stop only served overnight	
	46 Av/156 St	Removed to provide nonstop "Rush" service	
	46 Av/149 St	Removed to provide nonstop "Rush" service	
	46 Av/Parsons Blvd	Stop only served overnight	
	Holly Av/Burling St	Removed due to new routing	
	Holly Av/Bowne St	Removed due to new routing	
	Kissena Blvd/Holly Av	Removed due to new routing	

NORTHBOUND to Flushing

On	Street/At Street	Proposal Note	Connections
	Kissena Blvd/45 Av	Removed due to new routing	
	Kissena Blvd/Cherry Av	Removed due to new routing	
	Kissena Blvd/Ash Av	Removed due to new routing	
	Kissena Blvd/Maple Av	Removed due to new routing	
34	Parsons Blvd/Elm Av	Newstoplocation	
	Parsons Blvd/Beech Av	Stop only served overnight	
	Sanford Av/Bowne St	Stop only served overnight	Q13
35	Kissena Blvd/Sanford Av	Кеер	Q20, Q44-SBS, Q58, Q98
36	Main St/Roosevelt Av	Кеер	7, LIRR, Q12, Q13, Q15, Q16, Q17, Q19, Q20, Q28, Q44-SBS, Q50, Q61, Q63, Q66, Q90
	39 Av/Main St	Removed due to new routing	
	38 Av/Main St	Removed to improve speed & reliability	

SOUTHBOUND to Cambria Heights

1	Main St/39 Av	Кеер	 Q12, Q13, Q15, Q16, Q17, Q19, Q20, Q25, Q26, Q28, Q44-SBS, Q50, Q61, Q63, Q65, Q66, Q90
2	Kissena Blvd/Main St	Кеер	Q12, Q20, Q25, Q26, Q44-SBS, Q58, Q65, Q98
	Sanford Av/Kissena Blvd	Stop only served overnight	Q17, Q25
	Sanford Av/Bowne St	Stop only served overnight	Q15
	Parsons Blvd/Ash Av	Stop only served overnight	
	Kissena Blvd/Sanford Av	Removed due to new routing	
	Kissena Blvd/Franklin Av	Removed due to new routing	
	Kissena Blvd/Beech Av	Removed due to new routing	
	Kissena Blvd/Elder Av	Removed due to new routing	
	Kissena Blvd/45 Av	Removed due to new routing	
	Holly Av/Kissena Blvd	Removed due to new routing	
	Holly Av/Robinson St	Removed due to new routing	
	Holly Av/Smart St	Removed due to new routing	
	Holly Av/Parsons Blvd	Removed due to new routing	
3	Parsons Blvd/Elm Av	Added at existing bus stop	
	46 Av/Parsons Blvd	Stop only served overnight	
	46 Av/156 St	Removed to provide nonstop "Rush" service	
	46 Av/158 St	Stop only served overnight	
	46 Av/160 St	Removed to provide nonstop "Rush" service	
4	46 Av/162 St	Кеер	Q65

SOUTHBOUND to Cambria Heights

On	Street/At Street	Proposal Note	Connections
	46 Av/164 St	Removed to provide nonstop "Rush" service	
	46 Av/166 St	Stop only served overnight	
	46 Av/168 St	Removed to provide nonstop "Rush" service	
	46 Av/170 St	Stop only served overnight	
	46 Av/Auburndale Ln	Removed to provide nonstop "Rush" service	
5	Hollis Ct Blvd/Utopia Pkwy	Кеер	Q31
	Hollis Ct Blvd/190 St	Removed to provide nonstop "Rush" service	
6	47 Av/193 St	Кеер	Q26
	47 Av/195 St	Removed to improve speed & reliability	
7	47 Av/197 St	Кеер	Q76
3	47 Av/Francis Lewis Blvd	Кеер	Q76
	Rocky Hill Rd/202 St	Removed to improve speed & reliability	
Э	Rocky Hill Rd/203 St	Кеер	
	48 Av/206 St	Removed to improve speed & reliability	
0	48 Av/208 St	Кеер	
	48 Av/211 St	Removed to improve speed & reliability	
1	48 Av/Bell Blvd	Кеер	
	48 Av/215 St	Removed to improve speed & reliability	
2	216 St/50 Av	Кеер	
13	216 St/Luke Pl	Кеер	
	Luke PI/218 St	Removed to improve speed & reliability	
4	56 Av/220 St	Кеер	Q75
15	56 Av/QCC	Кеер	Q74,Q75
16	Springfield Blvd/58 Av	Кеер	Q30, Q74, Q75, QM5, QM8, QM35
	Springfield Blvd/Horace Harding Expwy N	Removed to improve speed & reliability	
17	Springfield Blvd/Horace Harding Expwy S	Кеер	Q30, Q74, Q75
	Springfield Blvd/64 Av	Removed to improve speed & reliability	
8	Springfield Blvd/67 Av	Кеер	
9	Springfield Blvd/73 Av	Кеер	Q88
20	Springfield Blvd/75 Av	Кеер	
	Springfield Blvd/76 Av	Removed to improve speed & reliability	
21	Springfield Blvd/77 Av	Кеер	
	Springfield Blvd/Kingsbury Av	Removed to improve speed & reliability	
22	Springfield Blvd/Union Tpke	Кеер	Q46, Q48, QM6, QM36
	Springfield Blvd/223 St	Removed to improve speed & reliability	

SOUTHBOUND to Cambria Heights

On	Street/At Street	Proposal Note	Connections
	Springfield Blvd/Sawyer Av	Removed to improve speed & reliability	
23	Springfield Blvd/Hillside Av	Кеер	Q1, Q36, Q43, QM68
24	Springfield Blvd/89 Av	Кеер	Q1, Q36, Q43, QM68
25	Springfield Blvd/90 Av	Кеер	
	Springfield Blvd/91 Av	Removed to improve speed & reliability	
26	Springfield Blvd/92 Av	Кеер	
27	Springfield Blvd/93 Av	Кеер	
	Springfield Blvd/94 Av	Removed to improve speed & reliability	
	Springfield Blvd/94 Dr	Removed to improve speed & reliability	
28	Springfield Blvd/Jamaica Av	Кеер	LIRR, Q36, Q110
	Springfield Blvd/Amboy Ln	Removed to improve speed & reliability	
29	Springfield Blvd/99 Av	Кеер	Q82
30	Springfield Blvd/Hempstead Av	Кеер	Q82
	Springfield Blvd/Hollis Av	Removed to improve speed & reliability	
31	Springfield Blvd/107 Av	Кеер	Q2
32	Springfield Blvd/109 Av	Кеер	
33	Springfield Blvd/111 Rd	Кеер	
	Springfield Blvd/112 Rd	Removed to improve speed & reliability	
34	Springfield Blvd/Murdock Av	Кеер	Q83
35	Springfield Blvd/115 Av	Кеер	Q83
36	Springfield Blvd/116 Rd	Кеер	Q4, Q51, QM64
37	Francis Lewis Blvd/Springfield Blvd	Кеер	Q77,Q84
38	Francis Lewis Blvd/120 Av	Кеер	Q84

RUSH

Q28 Bay Terrace – Flushing

PROPOSED ROUTE SUMMARY

The Q28 will maintain its existing routing between Bay Terrace and Flushing. The route will have limited-stop Rush service along Northern Blvd, where the Q12 will serve local stops.

What's changed since the Proposed Final Plan?

Minor stop balancing

EXISTING ROUTES

Q28

PROPOSED CONNECTIONS

7

LIRR

Q12, Q13, Q15, Q16, Q17, Q20, Q25, Q26, Q27, Q31, Q44-SBS, Q50, Q61, Q65, Q76, Q90

AVERAGE STOP SPACING

Existing: 719 ft

Proposed: 1079 ft

PROPOSED FREQUENCIES* AND HOURS OF OPERATION

Service Span	Overnight	Early Morning	AM Peak	Midday	PM Peak	Evening	Late Evening
	12 am - 4 am	4 am - 6 am	6 am - 9 am	9 am - 3 pm	3 pm - 7 pm	7 pm - 9 pm	9 pm - 12 am
24 hours	40	17	5	8	6	8	14
24 hours	34	17	5	8	6	8	14
24 hours	40	30	11	11	12	13	16
24 hours	48	24	11	11	12	13	15
24 hours	48	30	13	12	12	15	23
24 hours	60	30	13	12	12	15	20
	24 hours 24 hours 24 hours 24 hours 24 hours 24 hours	12 am - 4 am 24 hours 40 24 hours 34 24 hours 40 24 hours 48 24 hours 48	12 am - 4 am 4 am - 6 am 24 hours 40 17 24 hours 34 17 24 hours 40 30 24 hours 40 30 24 hours 40 30 24 hours 48 24 24 hours 48 30	12 am - 4 am 4 am - 6 am 6 am - 9 am 24 hours 40 17 5 24 hours 34 17 5 24 hours 40 30 11 24 hours 48 24 11 24 hours 48 30 13	12 am - 4 am 4 am - 6 am 6 am - 9 am 9 am - 3 pm 24 hours 40 17 5 8 24 hours 34 17 5 8 24 hours 40 30 11 11 24 hours 48 24 11 11 24 hours 48 30 13 12	12 am - 4 am 4 am - 6 am 6 am - 9 am 9 am - 3 pm 3 pm - 7 pm 24 hours 40 17 5 8 6 24 hours 34 17 5 8 6 24 hours 34 17 5 8 6 24 hours 40 30 11 11 12 24 hours 40 30 11 11 12 24 hours 48 24 11 11 12 24 hours 48 30 13 12 12	12 am - 4 am 4 am - 6 am 6 am - 9 am 9 am - 3 pm 3 pm - 7 pm 7 pm - 9 pm 24 hours 40 17 5 8 6 8 24 hours 34 17 5 8 6 8 24 hours 34 17 5 8 6 8 24 hours 40 30 11 11 12 13 24 hours 40 30 11 11 12 13 24 hours 48 24 11 11 12 13 24 hours 48 30 13 12 12 15

*Frequencies indicate how often the bus arrives on average in the peak direction in minutes.

no change added service reduced service

RUSH

Q28 Bay Terrace – Flushing



Q28 Bay Terrace – Flushing

EASTBOUND to Bay Terrace

On	Street/At Street	Proposal Note	Connections
1	39 Av/Union St	Кеер	Q12, Q13, Q15, Q16, Q61
2	Union St/Northern Blvd	Кеер	Q16, Q20, Q44-SBS
	Northern Blvd/Bowne St	Removed to provide nonstop "Rush" service	
	Northern Blvd/Parsons Blvd	Removed to provide nonstop "Rush" service	
	Northern Blvd/147 St	Removed to provide nonstop "Rush" service	
	Northern Blvd/149 St	Removed to provide nonstop "Rush" service	
3	Northern Blvd/150 St	Кеер	Q15
	Northern Blvd/Murray St	Removed to provide nonstop "Rush" service	
	Northern Blvd/154 St	Removed to provide nonstop "Rush" service	
	Northern Blvd/Roosevelt Av	Removed to provide nonstop "Rush" service	
	Northern Blvd/157 St	Removed to provide nonstop "Rush" service	
4	Northern Blvd/159 St	Кеер	
5	Crocheron Av/164 St	Кеер	LIRR, Q12
	Crocheron Av/166 St	Removed to improve speed & reliability	
6	Crocheron Av/168 St	Кеер	
	Crocheron Av/171St	Removed to improve speed & reliability	
7	Crocheron Av/Utopia Pkwy	Кеер	
8	Crocheron Av/192 St	Кеер	Q76
9	Francis Lewis Blvd/35 Av	Кеер	
10	Francis Lewis Blvd/34 Av	Кеер	
	Francis Lewis Blvd/33 Av	Removed to improve speed & reliability	
11	Francis Lewis Blvd/32 Rd	Кеер	
12	32 Av/200 St	Кеер	Q76
	32 Av/202 St	Removed to improve speed & reliability	
13	32 Av/205 St	Кеер	
	32 Av/208 St	Removed to improve speed & reliability	
14	32 Av/Corporal Kennedy St	Кеер	
15	Corporal Kennedy St/28 Rd	Кеер	
16	Corporal Kennedy St/26 Av	Кеер	
17	Corporal Kennedy St/23 Av	Кеер	QM2, QM32
18	18 Av/Corporal Kennedy St	Кеер	QM2, QM20, QM32

EASTBOUND to Bay Terrace

On	Street/At Street	Proposal Note	Connections
	211 St/18 Av	Removed to improve speed & reliability	
19	211St/23Av	Кеер	QM2, QM20, QM32
	23 Av/212 St	Removed to improve speed & reliability	
20	213 Pl/Bay Terrace Shopping Center	Кеер	Q13, QM2, QM32
	23 Av/Bell Blvd	Removed to improve speed & reliability	

WESTBOUND to Flushing

1	23 Av/Bell Blvd	Кеер	Q13, Q31, QM2, QM32
2	211St/23Av	Кеер	QM20
	211St/18Av	Removed to improve speed & reliability	
3	18 Av/Corporal Kennedy St	Кеер	QM2, QM20, QM32
4	Corporal Kennedy St/23 Av	Кеер	QM20
5	Corporal Kennedy St/26 Av	Кеер	
6	Corporal Kennedy St/28 Av	Кеер	
7	Corporal Kennedy St/32 Av	Кеер	
	32 Av/Clearview Expwy Sr E	Removed to improve speed & reliability	
8	32 Av/Clearview Expwy Sr W	Кеер	
	32 Av/204 St	Removed to improve speed & reliability	
9	32 Av/201St	Кеер	
	32 Av/Jordan St	Removed to improve speed & reliability	
10	Francis Lewis Blvd/32 Av	Кеер	Q76
11	Francis Lewis Blvd/33 Av	Кеер	
	Francis Lewis Blvd/192 St	Removed to improve speed & reliability	
12	Francis Lewis Blvd/35 Av	Кеер	
13	Crocheron Av/192 St	Кеер	Q76
14	Crocheron Av/Utopia Pkwy	Кеер	
	Crocheron Av/171St	Removed to improve speed & reliability	
	Crocheron Av/169 St	Removed to improve speed & reliability	
15	Crocheron Av/168 St	Кеер	
	Crocheron Av/166 St	Removed to improve speed & reliability	
16	Crocheron Av/163 St	Кеер	LIRR, Q12
	Northern Blvd/161 St	Removed to improve speed & reliability	
17	Northern Blvd/159 St	Кеер	
	Northern Blvd/157 St	Removed to provide nonstop "Rush" service	
	Northern Blvd/154 St	Removed to provide nonstop "Rush" service	
	Northern Blvd/Murray St	Removed to provide nonstop "Rush" service	
18	Northern Blvd/150 St	Кеер	Q15
	Northern Blvd/149 St	Removed to provide nonstop "Rush" service	

WESTBOUND to Flushing

On	Street/At Street	Proposal Note	Connections
	Northern Blvd/146 St	Removed to provide nonstop "Rush" service	
	Northern Blvd/Parsons Blvd	Removed to provide nonstop "Rush" service	
	Northern Blvd/Bowne St	Removed to provide nonstop "Rush" service	
19	Union St/Northern Blvd	Кеер	Q20, Q44-SBS
20	39 Av/Lipmann Plaza	Кеер	7, Q12, Q13, Q15, Q17, Q20, Q25, Q26, Q27, Q44-SBS, Q50, Q65, Q90

LOCAL

Q29 Jackson Heights – Glendale

PROPOSED ROUTE SUMMARY

The Q29 will maintain its existing routing between Jackson Heights and Glendale.

What's changed since the Proposed Final Plan?

Minor stop balancing

EXISTING ROUTES

Q29

PROPOSED CONNECTIONS

7 🛯 R

Q11, Q14, Q32, Q33, Q38, Q47, Q52-SBS, Q53-SBS, Q54, Q55, Q58, Q59, Q60, Q88, Q98

AVERAGE STOP SPACING

Existing: 791 ft

Proposed: 1,098 ft

PROPOSED FREQUENCIES* AND HOURS OF OPERATION

	Service Span	Overnight	Early Morning	AM Peak	Midday	PM Peak	Evening	Late Evening
WEEKDAY		12 am - 4 am	4 am - 6 am	6 am - 9 am	9 am - 3 pm	3 pm - 7 pm	7 pm - 9 pm	9 pm - 12 am
Existing	4:30 AM - 1:30 AM	-	24	9	16	10	20	30
Proposed	4:30 AM - 1:35 AM	-	24	9	16	10	20	30
SATURDAY	SATURDAY							
Existing	4:30 AM - 1:30 AM	-	60	26	14	12	15	26
Proposed	4:30 AM - 1:35 AM	-	60	26	14	11	15	30
SUNDAY							-	
Existing	4:30 AM - 1:30 AM	-	60	30	20	20	20	36
Proposed	4:30 AM - 1:35 AM	-	60	30	20	20	20	36

*Frequencies indicate how often the bus arrives on average in the peak direction in minutes.

no change added service reduced service

LOCAL

Q29 Jackson Heights – Glendale



Queens Bus Network Redesign

Proposed Final Plan Addendum

Q29 Jackson Heights – Glendale

NORTHBOUND to Jackson Heights

On	Street/At Street	Proposal Note	Connections
1	81St/Myrtle Av	Кеер	Q55
2	78 Av/81St	Кеер	
3	80 St/Cooper Av	Кеер	
4	80 St/68 Av	Кеер	Q54
5	80 St/Metropolitan Av	Кеер	Q54
6	80 St/Juniper Valley Rd	Кеер	
7	Dry Harbor Rd/64 Rd	Кеер	Q38,Q47
8	Dry Harbor Rd/Penelope Av	Кеер	Q38,Q47
9	Dry Harbor Rd/63 Av	Кеер	Q47
	Dry Harbor Rd/83 St	Removed to improve speed & reliability	
10	Dry Harbor Rd/84 St	Кеер	
11	Dry Harbor Rd/Woodhaven Blvd	Кеер	Q11, Q14, QM15, QM24, QM25, QM34
12	Woodhaven Blvd/Wetherole St	Кеер	QM10, QM11, QM12, QM40, QM42
13	Queens Blvd/59 Av	Кеер	 R, Q14, Q52-SBS, Q53- SBS, Q59, Q60, Q88, Q98, QM10, QM11, QM12, QM40, QM42, QM63
	90 St/57 Av	Removed to improve speed & reliability	
14	90 St/56 Av	New stop location	Q11, Q14, Q52-SBS, Q53-SBS, Q59, Q60, Q98, QM10, QM11, QM40
	90 St/55 Av	Removed to improve speed & reliability	
15	90 St/53 Av	Кеер	
	90 St/51 Av	Removed to improve speed & reliability	
16	90 St/48 Av	Кеер	Q58
	Hampton St/Lamont Av	Removed to improve speed & reliability	
17	Hampton St/Whitney Av	Кеер	
	Hampton St/Elmhurst Av	Removed to improve speed & reliability	
18	Hampton St/Britton Av	Кеер	
19	83 St/Roosevelt Av	Кеер	7 ,Q32,Q33
	82 St/Roosevelt Av	Removed to improve speed & reliability	

SOUTHBOUND to Glendale

1	82 St/Roosevelt Av	Кеер	7 , Q32, Q33
2	Hampton St/Baxter Av	Кеер	7 , Q32, Q33
3	Hampton St/Britton Av	Кеер	
	Hampton St/Elmhurst Av	Removed to improve speed & reliability	

SOUTHBOUND to Glendale

On	Street/At Street	Proposal Note	Connections
4	Hampton St/Whitney Av	Кеер	
	Hampton St/43 Av	Removed to improve speed & reliability	
5	Corona Av/91 Pl	Кеер	
	92 St/48 Av	Removed to improve speed & reliability	
	92 St/51 Av	Removed to improve speed & reliability	
6	92 St/53 Av	Кеер	
	92 St/56 Av	Removed to improve speed & reliability	
7	57 Av/92 St	Кеер	Q11, Q52-SBS, Q53-SBS, Q59, Q60, Q88, Q98, QM10, QM11, QM40
8	Hoffman Dr/58 Av	Кеер	 R, Q11, Q14, Q52-SBS, Q53-SBS, Q59, Q60, Q98, QM10, QM11, QM12, QM40, QM42, QM63
9	Woodhaven Blvd/61Rd	Кеер	Q14, QM24, QM25, QM34
	Dry Harbor Rd/85 St	Removed to improve speed & reliability	
10	Dry Harbor Rd/Caldwell Av	Кеер	
11	Dry Harbor Rd/63 Av	Кеер	Q47
	Dry Harbor Rd/Juniper Blvd	Removed to improve speed & reliability	
12	Dry Harbor Rd/Penelope Av	Кеер	Q38,Q47
13	Dry Harbor Rd/Furmanville Av	Кеер	Q47
14	80 St/Juniper Valley Rd	Кеер	
15	80 St/Metropolitan Av	Кеер	
16	80 St/68 Rd	Кеер	Q54
17	80 St/Cooper Av	Кеер	Q47,Q54
18	80 St/77 Rd	Кеер	
	80 St/78 Rd	Removed to improve speed & reliability	
19	80 St/Myrtle Av	Кеер	Q55
	81St/MyrtleAv	Removed to improve speed & reliability	

RUSH

Q30 Little Neck – Jamaica

PROPOSED ROUTE SUMMARY

The Q30 will mostly maintain its existing Little Neck routing except for a minor change near Jamaica. The route will have limited-stop Rush service from Utopia Pkwy/Horace Harding Expwy to Jamaica, where the Q31 will serve local stops.

What's changed since the Proposed Final Plan?

Minor stop balancing

Restored existing routing to Little Neck

Restored existing frequencies and service spans of Little Neck branch

EXISTING ROUTES

Q30

PROPOSED CONNECTIONS

900

LIRR

AirTrain JFK

Q1, Q2, Q3, Q4, Q5, Q6, Q8, Q9, Q17, Q20, Q24, Q25, Q26, Q27, Q31, Q36, Q40, Q41, Q42, Q43, Q44-SBS, Q45, Q46, Q48, Q54, Q56, Q60, Q65, Q74, Q76, Q77, Q82, Q83, Q84, Q85, Q86, Q87, Q88, Q89, Q110, Q111, Q112, Q113, Q114, Q115

AVERAGE STOP SPACING

Existing: 835 ft

Proposed: 1,394 ft

PROPOSED FREQUENCIES* AND HOURS OF OPERATION

	12 am - 4 am					Evening	Late Evening
		4 am - 6 am	6 am - 9 am	9 am - 3 pm	3 pm - 7 pm	7 pm - 9 pm	9 pm - 12 am
:55 AM - 12:30 AM	-	30	11	13	14	17	20
:55 AM - 12:30 AM	-	24	10	13	16	17	23
:55 AM - 12:30 AM	-	60	18	15	16	20	26
:55 AM - 12:30 AM	-	40	16	15	16	20	30
:55 AM - 12:30 AM	-	60	23	20	20	17	26
:55 AM - 12:30 AM	-	40	23	20	20	20	30
	55 AM - 12:30 AM 55 AM - 12:30 AM 55 AM - 12:30 AM	:55 AM - 12:30 AM - :55 AM - 12:30 AM - :55 AM - 12:30 AM - :55 AM - 12:30 AM -	:55 AM - 12:30 AM - 24 :55 AM - 12:30 AM - 60 :55 AM - 12:30 AM - 40	100 100 155 AM - 12:30 AM - 155 AM - 12:30 AM -	100 100 100 155 AM - 12:30 AM - 24 10 13 155 AM - 12:30 AM - 60 18 15 155 AM - 12:30 AM - 40 16 15 155 AM - 12:30 AM - 60 23 20	100 1	12:30 AM - 24 10 13 16 17 1:55 AM - 12:30 AM - 60 18 15 16 20 1:55 AM - 12:30 AM - 40 16 15 16 20 1:55 AM - 12:30 AM - 60 23 20 20 17

 $\ensuremath{^*\text{Frequencies}}$ indicate how often the bus arrives on average in the peak direction in minutes.

no change i added service reduced service

Existing Q30 frequencies reflect service levels of the existing Q30 Little Neck branch.

RUSH

Q30 Little Neck – Jamaica



Q30 Little Neck – Jamaica

EASTBOUND to Little Neck

On	Street/At Street	Proposal Note	Connections
1	Archer Av/Sutphin Blvd	Кеер	 J. 2, LIRR, AirTrain JFK, Q1, Q6, Q8, Q9, Q20, Q24, Q25, Q40, Q41, Q44-SBS, Q54, Q56, Q60, Q65
	Archer Av/149 St	Removed to provide nonstop "Rush" service	
2	Archer Av/158 St	Кеер	 Q. Q4, Q5, Q6, Q8, Q9, Q24, Q25, Q41, Q42, Q44-SBS, Q54, Q56, Q65, Q83, Q84, Q85, Q86, Q87, Q110, Q112, Q115
3	Archer Av/Guy R Brewer Blvd	Кеер	Q4, Q5, Q6, Q8, Q9, Q41, Q42, Q56, Q83, Q84, Q85, Q86, Q87, Q89, Q110, Q112, Q115
4	Archer Av/168 St	Кеер	Q4, Q5, Q20, Q42, Q44-SBS, Q83, Q84, Q85, Q86, Q87, Q89, Q110
	Jamaica Av/168 St	Removed due to new routing	
	170 St/Jamaica Av	Removed due to new routing	
	Hillside Av/Homelawn St	Removed due to new routing	
5	168 St/Jamaica Av	Added at existing bus stop	Q2, Q3, Q6, Q8, Q9, Q36, Q41, Q54, Q56, Q76, Q77, Q82, Q110
6	168 St/Hillside Av	Added at existing bus stop	[], Q1, Q2, Q3, Q17, Q36, Q43, Q76, Q77, Q82, QM68
	Homelawn St/Highland Av	Кеер	
	Homelawn St/Gothic Dr	Removed to provide nonstop "Rush" service	
	Homelawn St/Aspen Pl	Removed to provide nonstop "Rush" service	
	Homelawn St/Croydon Rd	Removed to provide nonstop "Rush" service	
	Homelawn St/Charlecote Ridge	Removed to provide nonstop "Rush" service	
7	Utopia Pkwy/Kildare Rd	Кеер	
	Utopia Pkwy/80 Dr	Removed to provide nonstop "Rush" service	
8	Utopia Pkwy/Union Tpke	Кеер	Q45, Q46, Q48, QM1, QM5, QM7, QM8, QM31, QM35
	Utopia Pkwy/76 Av	Removed to provide nonstop "Rush" service	
	Utopia Pkwy/75 Av	Removed to provide nonstop "Rush" service	

EASTBOUND to Little Neck

On	Street/At Street	Proposal Note	Connections
9	Utopia Pkwy/73 Av	Кеер	
	Utopia Pkwy/Jewel Av	Removed to provide nonstop "Rush" service	
	Utopia Pkwy/69 Av	Removed to provide nonstop "Rush" service	
	Utopia Pkwy/67 Av	Removed to provide nonstop "Rush" service	
	Utopia Pkwy/65 Av	Removed to provide nonstop "Rush" service	
10	Utopia Pkwy/Horace Harding Expwy	Кеер	Q17, Q74, Q88
11	Horace Harding Expwy/183 St	Кеер	Q17, Q31, Q74, Q88
	Horace Harding Expwy/186 St	Removed to improve speed & reliability	
12	Horace Harding Expwy/188 St	Кеер	Q17, Q45, Q88, QM1, QM5, QM7, QM31
	Horace Harding Expwy/190 St	Removed to improve speed & reliability	
13	Horace Harding Expwy/194 St	Кеер	
	Horace Harding Expwy/Peck Av	Removed to improve speed & reliability	
14	Horace Harding Expwy/Francis Lewis Blvd	Кеер	Q76
15	Horace Harding Expwy/Oceania St	Кеер	
	Horace Harding Expwy/211St	Removed to improve speed & reliability	
16	Horace Harding Expwy/214 St	Кеер	
	Horace Harding Expwy/Bell Blvd	Removed to improve speed & reliability	
17	Horace Harding Expwy/218 St	Кеер	Q74
	Springfield Blvd/Horace Harding Expwy N	Removed due to new routing	
	Springfield Blvd/58 Av	Removed due to new routing	
	Springfield Blvd/56 Av	Removed due to new routing	
	56 Av/223 St	Removed due to new routing	
18	Horace Harding Expwy/Springfield Blvd	Кеер	Q27, QM5, QM8, QM35
	Horace Harding Expwy/224 St	Removed to improve speed & reliability	
19	Horace Harding Expwy/Cloverdale Blvd	Кеер	
	Horace Harding Expwy/231St	Removed to improve speed & reliability	
20	Horace Harding Expwy/231St	Кеер	
21	Douglaston Pkwy/65 Av	Кеер	
22	Douglaston Pkwy/Douglaston Plaza	Кеер	
	Horace Harding Expwy/Douglaston Pkwy	Removed due to new routing	
23	Horace Harding Expwy/244 St	Кеер	
	Horace Harding Expwy/246 Cres	Removed to improve speed & reliability	

EASTBOUND to Little Neck

On Street/At Street		Proposal Note	Connections
	Horace Harding Expwy/246 Pl	Removed to improve speed & reliability	
24	Horace Harding Expwy/Marathon Pkwy	Кеер	
	Horace Harding Expwy/251 St	Removed to improve speed & reliability	
25	Horace Harding Expwy/254 St	Кеер	QM5, QM8, QM35
26	Nassau Blvd/Little Neck Pkwy	Кеер	Q36, QM5, QM8, QM35

1	Nassau Blvd/Little Neck Pkwy	Кеер	Q36, QM5, QM8, QM35
	Horace Harding Expwy/254 St	Removed to improve speed & reliability	
2	Horace Harding Expwy/252 St	Кеер	
	Horace Harding Expwy/251 Pl	Removed to improve speed & reliability	
3	Horace Harding Expwy/Marathon Pkwy	Кеер	
	Horace Harding Expwy/248 St	Removed to improve speed & reliability	
4	Douglaston Pkwy/61Av	Кеер	
5	Douglaston Pkwy/65 Av	Кеер	
	W Alley Rd/233 St	Removed to improve speed & reliability	
6	Horace Harding Expwy/E Hampton Blvd	Кеер	QM5, QM8, QM35
	Horace Harding Expwy/229 St	Removed to improve speed & reliability	
7	Horace Harding Expwy/Cloverdale Blvd	Кеер	
8	Horace Harding Expwy/Springfield Blvd	Кеер	Q27, QM5, QM8, QM35
9	Horace Harding Expwy/218 St	Кеер	
	Horace Harding Expwy/Bell Blvd	Removed to improve speed & reliability	
10	Horace Harding Expwy/213 St	Кеер	
	Horace Harding Expwy/211St	Removed to improve speed & reliability	
11	Horace Harding Expwy/Oceania St	Кеер	
	Horace Harding Expwy/207 St	Removed to improve speed & reliability	
	Horace Harding Expwy/202 St	Removed to improve speed & reliability	
12	Horace Harding Expwy/Francis Lewis Blvd	Кеер	Q26, Q76
	Horace Harding Expwy/197 St	Removed to improve speed & reliability	
13	Horace Harding Expwy/Peck Av	Кеер	
	Horace Harding Expwy/190 St	Removed to improve speed & reliability	
14	Horace Harding Expwy/188 St	Кеер	QM1, QM31
	Horace Harding Expwy/185 St	Removed to improve speed & reliability	
15	Horace Harding Expwy/183 St	Кеер	Q17, Q31, Q74, Q88
16	Utopia Pkwy/Horace Harding Expwy	Кеер	Q17, Q74, Q88

On	Street/At Street	Proposal Note	Connections
	Utopia Pkwy/65 Av	Removed to provide nonstop "Rush" service	
	Utopia Pkwy/67 Av	Removed to provide nonstop "Rush" service	
	Utopia Pkwy/69 Av	Removed to provide nonstop "Rush" service	
17	Utopia Pkwy/Jewel Av	Кеер	
	Utopia Pkwy/73 Av	Removed to provide nonstop "Rush" service	
	Utopia Pkwy/75 Av	Removed to provide nonstop "Rush" service	
	Utopia Pkwy/76 Av	Removed to provide nonstop "Rush" service	
18	Utopia Pkwy/Union Tpke	Кеер	Q45, Q46, Q48, QM1, QM5, QM7, QM8, QM31, QM35
	Utopia Pkwy/80 Rd	Removed to provide nonstop "Rush" service	
	Utopia Pkwy/Stadium Rd	Removed to provide nonstop "Rush" service	
19	Utopia Pkwy/St Johns University	Кеер	
	Utopia Pkwy/Grand Central Pkwy N	Removed to provide nonstop "Rush" service	
	Homelawn St/173 St	Removed to provide nonstop "Rush" service	
	Homelawn St/84 Rd	Removed to provide nonstop "Rush" service	
	Homelawn St/Gothic Dr	Removed to provide nonstop "Rush" service	
	Homelawn St/Highland Av	Removed to provide nonstop "Rush" service	
20	Hillside Av/169 St	Added at existing bus stop	(3 , Q2, Q3, Q36, Q76, Q77, Q82
21	Merrick Blvd/90 Av	Added at existing bus stop	Q2, Q3, Q6, Q8, Q9, Q17, Q36, Q41, Q54, Q56, Q76, Q77, Q82, Q110
	169 St/Hillside Av	Removed due to new routing	
	169 St/89 Av	Removed due to new routing	
	169 St/Jamaica Av	Removed due to new routing	
	Jamaica Av/Merrick Blvd	Removed due to new routing	
22	Jamaica Av/162 St	Кеер	Q4, Q5, Q6, Q8, Q9, Q20, Q25, Q41, Q42, Q54, Q56, Q65, Q85, Q86, Q87, Q89, Q110, Q111, Q112, Q113, Q114, Q115
	Jamaica Av/Parsons Blvd	Removed to provide nonstop "Rush" service	

On	Street/At Street	Proposal Note	Connections
23	Jamaica Av/150 St	Кеер	Q20, Q24, Q25, Q31, Q41, Q42, Q44-SBS, Q56, Q65, Q83, Q84, Q112, Q115
24	Jamaica Av/Sutphin Blvd	Кеер	C, LIRR, Air Train JFK, Q1, Q6, Q8, Q9, Q20, Q24, Q25, Q40, Q41, Q44-SBS, Q54, Q56, Q60, Q65
	Archer Av/Sutphin Blvd	Removed due to new routing	

LOCAL

Q31 Utopia Parkway Service between Bay Terrace and Jamaica

PROPOSED ROUTE SUMMARY

The Q31 will be rerouted to serve more of Bell Blvd, terminating at The Bay Terrace Shopping Center. Alternative service in the discontinued area will be provided by the Q16, Q28, and Q76. In Jamaica, Bay Terrace-bound buses will travel on Archer Av instead of Jamaica Av. School trips to Bayside High School will be maintained.

What's changed since the Proposed Final Plan?



Minor stop balancing

Existing service along 47/48 Avs and Bell Blvd restored and extended north to The Bay Terrace Shopping Center

EXISTING ROUTES

Q31

PROPOSED CONNECTIONS

300

LIRR

AirTrain JFK

Q1, Q2, Q3, Q4, Q5, Q6, Q8, Q9, Q12, Q13, Q17, Q20, Q24, Q25, Q26, Q27, Q28, Q30, Q36, Q40, Q41, Q42, Q43, Q44-SBS, Q45, Q46, Q48, Q54, Q56, Q60, Q65, Q74, Q75, Q76, Q77, Q82, Q83, Q84, Q85, Q86, Q87, Q88, Q89, Q110, Q111, Q112, Q113, Q114, Q115

AVERAGE STOP SPACING

Existing: 762 ft

Proposed: 1,163 ft

PROPOSED FREQUENCIES* AND HOURS OF OPERATION

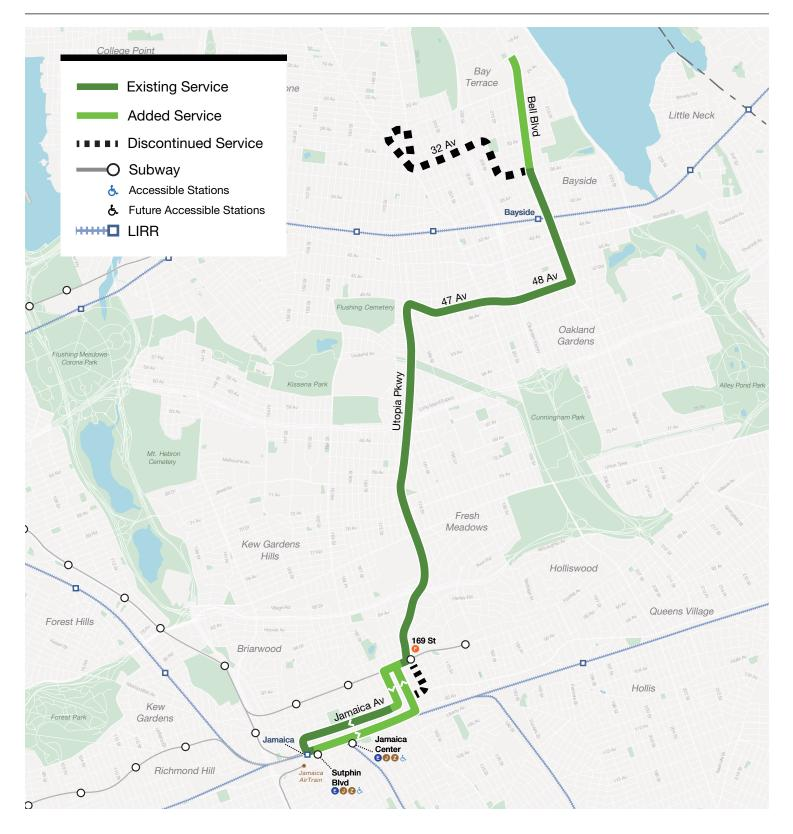
	Service Span	Overnight	Early Morning	AM Peak	Midday	PM Peak	Evening	Late Evening
WEEKDAY		12 am - 4 am	4 am - 6 am	6 am - 9 am	9 am - 3 pm	3 pm - 7 pm	7 pm - 9 pm	9 pm - 12 am
Existing	5:40 AM - 11:35 PM	-	30	9	13	8	20	26
Proposed	5:40 AM - 11:35 PM	-	30	9	13	9	20	26
SATURDAY								
Existing	8:20 AM - 8:00 PM	-	-	30	30	24	40	-
Proposed	8:20 AM - 8:00 PM	-	-	30	30	24	40	-
SUNDAY						-	-	-
Existing	9:10 AM - 7:40 PM	-	-	-	30	30	30	-
Proposed	9:10 AM - 7:40 PM	-	-	-	30	30	30	-

*Frequencies indicate how often the bus arrives on average in the peak direction in minutes.

no change added service reduced service

LOCAL

Q31 Utopia Parkway Service between Bay Terrace and Jamaica



Q31 Utopia Parkway

NORTHBOUND to Bay Terrace

On	Street/At Street	Proposal Note	Connections
1	Archer Av/Sutphin Blvd	Кеер	 J. LIRR, Air Train JFK, Q1, Q6, Q8, Q9, Q20, Q24, Q25, Q40, Q41, Q44-SBS, Q54, Q56, Q60, Q65
2	Archer Av/158 St	Кеер	 Q2, Q4, Q5, Q6, Q8, Q9, Q24, Q25, Q41, Q42, Q44-SBS, Q54, Q56, Q65, Q83, Q84, Q85, Q86, Q87, Q110, Q112, Q115
3	Archer Av/Guy R Brewer Blvd	Кеер	Q4, Q5, Q6, Q8, Q9, Q41, Q42, Q56, Q83, Q84, Q85, Q86, Q87, Q89, Q110, Q112, Q115
4	Archer Av/168 St	Кеер	Q4, Q5, Q20, Q42, Q44-SBS, Q83, Q84, Q85, Q86, Q87, Q89, Q110
	Jamaica Av/168 St	Removed due to new routing	
	170 St/Jamaica Av	Removed due to new routing	
	Hillside Av/Homelawn St	Removed due to new routing	
5	168 St/Jamaica Av	Added at existing bus stop	Q2, Q3, Q6, Q8, Q9, Q36, Q41, Q54, Q56, Q76, Q77, Q82, Q110
6	168 St/Hillside Av	Added at existing bus stop	Q1, Q2, Q3, Q17, Q36, Q43, Q76, Q77, Q82, QM68
7	Homelawn St/Highland Av	Кеер	
	Homelawn St/Gothic Dr	Removed to improve speed & reliability	
8	Homelawn St/Aspen Pl	Кеер	
	Homelawn St/Croydon Rd	Removed to improve speed & reliability	
9	Homelawn St/Charlecote Ridge	Кеер	
10	Utopia Pkwy/Kildare Rd	Кеер	
	Utopia Pkwy/80 Dr	Removed to improve speed & reliability	
11	Utopia Pkwy/Union Tpke	Кеер	Q45, Q46, Q48, QM1, QM5, QM7, QM8, QM31, QM35
	Utopia Pkwy/76 Av	Removed to improve speed & reliability	
12	Utopia Pkwy/75 Av	Кеер	Q30, Q75
13	Utopia Pkwy/73 Av	Кеер	
	Utopia Pkwy/Jewel Av	Removed to improve speed & reliability	
14	Utopia Pkwy/69 Av	Кеер	
	Utopia Pkwy/67 Av	Removed to improve speed & reliability	
15	Utopia Pkwy/65 Av	Кеер	Q30,Q75
16	Utopia Pkwy/Horace Harding Expwy	Кеер	Q17, Q74, Q88
17	Utopia Pkwy/58 Av	Кеер	Q30,Q75
	Utopia Pkwy/56 Av	Removed to improve speed & reliability	

NORTHBOUND to Bay Terrace

On Street/At Street		Proposal Note	Connections	
18	Utopia Pkwy/50 Av Keep			
	Utopia Pkwy/Underhill Av	Removed to improve speed & reliability		
19	Utopia Pkwy/48 Av	Кеер		
	Utopia Pkwy/47 Av	Removed to improve speed & reliability		
20	Utopia Pkwy/Hollis Ct Blvd	Кеер	Q26, Q27	
	Hollis Ct Blvd/190 St	Removed to improve speed & reliability		
21	47 Av/193 St	Кеер	Q26	
	47 Av/195 St	Removed to improve speed & reliability		
22	47 Av/197 St	Кеер	Q76	
23	47 Av/Francis Lewis Blvd	Кеер	Q76	
	Rocky Hill Rd/202 St	Removed to improve speed & reliability		
24	Rocky Hill Rd/203 St	Кеер		
	48 Av/206 St	Removed to improve speed & reliability		
25	48 Av/208 St	Кеер		
	48 Av/211 St	Removed to improve speed & reliability		
26	48 Av/Bell Blvd	Кеер		
27	Bell Blvd/46 Av	Кеер	Q12,Q13	
28	Bell Blvd/Northern Blvd	Кеер	Q12	
29	Bell Blvd/42 Av	Keep	LIRR	
	Bell Blvd/40 Av	Removed to improve speed & reliability		
30	Bell Blvd/38 Av	Keep		
	Bell Blvd/36 Av	Removed to improve speed & reliability		
31	Bell Blvd/35 Av	Keep		
	35 Av/211 St	Removed due to new routing		
	Corporal Kennedy St/35 Av	Removed due to new routing		
	Corporal Kennedy St/33 Av	Removed due to new routing		
	Corporal Kennedy St/32 Av	Removed due to new routing		
	31 AV/Clearview Expwy Sr E	Removed due to new routing		
	32 AV/Clearview Expwy Sr W	Removed due to new routing		
	32 Av/204 St	Removed due to new routing		
	32 Av/201 St	Removed due to new routing		
	32 Av/Jordan St	Removed due to new routing		
	Francis Lewis Blvd/172 St	Removed due to new routing		
	Francis Lewis Blvd/28 Av	Removed due to new routing		
	Francis Lewis Blvd/27 Av	Removed due to new routing		
32	Bell Blvd/33 Rd	Added at existing bus stop		
33	Bell Blvd/32 Av	Added at existing bus stop		
34	Bell Blvd/28 Av	Added at existing bus stop		
35	Bell Blvd/24 Av	Added at existing bus stop	Q28	
36	23 Av/Bell Blvd	Added at existing bus stop	Q13, Q28, QM2, QM32	

SOUTHBOUND to Jamaica

On	Street/At Street	Proposal Note	Connections
1	213 Pl/Bay Terrace Shopping Center	Added at existing bus stop	Q13, QM2, QM32
2	Bell Blvd/24 Av	Added at existing bus stop	Q28
3	Bell Blvd/28 Av	Added at existing bus stop	
4	Bell Blvd/32 Av	Added at existing bus stop	
5	Bell Blvd/33 Av	Added at existing bus stop	
	32 Av/Clearview Expwy	Removed to improve speed & reliability	
	32 Av/204 St	Removed to improve speed & reliability	
	32 Av/Jordan St	Removed to improve speed & reliability	
	32 Av/Francis Lewis Blvd	Removed due to new routing	
	32 Av/200 St	Removed due to new routing	
	32 Av/202 St	Removed due to new routing	
	32 Av/205 St	Removed due to new routing	
	33 Av/208 St	Removed due to new routing	
	32 Av/Corporal Kennedy St	Removed due to new routing	
	Corporal Kennedy St/33 Av	Removed due to new routing	
	Corporal Kennedy St/35 Av	Removed due to new routing	
	35 Av/212 St	Removed due to new routing	
6	Bell Blvd/35 Av	Кеер	
	Bell Blvd/38 Av	Removed to improve speed & reliability	
7	Bell Blvd/39 Av	Кеер	LIRR
8	Bell Blvd/41 Av	Кеер	LIRR
	Bell Blvd/43 Av	Removed to improve speed & reliability	
9	Bell Blvd/Northern Blvd	Кеер	Q12
10	Bell Blvd/46 Av	Кеер	
11	48 Av/Bell Blvd	Кеер	
	48 Av/212 St	Removed to improve speed & reliability	
12	48 Av/Oceania St	Кеер	
	48 Av/207 St	Removed to improve speed & reliability	
13	Rocky Hill Rd/Clearview Expwy	Кеер	
	Rocky Hill Rd/202 St	Removed to improve speed & reliability	
14	47 Av/Francis Lewis Blvd	Кеер	Q76
	47 Av/197 St	Removed to improve speed & reliability	
15	47 Av/196 St	Кеер	
	47 Av/193 St	Removed to improve speed & reliability	
16	Hollis Ct Blvd/190 St	Keep Q26	
17	Utopia Pkwy/Ashby Av	Кеер	Q26,Q27
18	Utopia Pkwy/47 Av	Кеер	
	Utopia Pkwy/Fairchild Av	Removed to improve speed & reliability	
19	Utopia Pkwy/Pidgeon Meadow Rd	Кеер	
	Utopia Pkwy/Peck Av	Removed to improve speed & reliability	

SOUTHBOUND to Jamaica

On	Street/At Street	Proposal Note	Connections
20	Utopia Pkwy/50 Av	Кеер	
	Utopia Pkwy/56 Av	Removed to improve speed & reliability	
21	Utopia Pkwy/Booth Memorial Av	Кеер	Q17, Q30, Q74, Q75, Q88
22	Utopia Pkwy/Horace Harding Expwy	Кеер	Q17, Q74, Q88
23	Utopia Pkwy/65 Av	Кеер	
	Utopia Pkwy/67 Av	Removed to improve speed & reliability	
24	Utopia Pkwy/69 Av	Кеер	Q30,Q75
25	Utopia Pkwy/Jewel Av	Кеер	
	Utopia Pkwy/73 Av	Removed to improve speed & reliability	
26	Utopia Pkwy/75 Av	Кеер	
	Utopia Pkwy/76 Av	Removed to improve speed & reliability	
27	Utopia Pkwy/Union Tpke	Кеер	Q45, Q46, Q48, QM1, QM5, QM7, QM8, QM31, QM35
	Utopia Pkwy/80 Rd	Removed to improve speed & reliability	
28	Utopia Pkwy/Stadium Rd	Кеер	Q30, Q75
29	Utopia Pkwy/St Johns University	Кеер	
30	Homelawn St/173 St	Кеер	
31	Homelawn St/84 Rd	Кеер	
	Homelawn St/Gothic Dr	Removed to improve speed & reliability	
32	Homelawn St/Highland Av	Кеер	Q1, Q17, Q30, Q43, Q75
	169 St/Hillside Av	Removed due to new routing	
	169 St/89 Av	Removed due to new routing	
	169 St/Jamaica Av	Removed due to new routing	
33	Hillside Av/169 St	Added at existing bus stop	(3 , Q2, Q3, Q36, Q76, Q77, Q82
34	Merrick Blvd/90 Av	Added at existing bus stop	Q2, Q3, Q6, Q8, Q9, Q17, Q36, Q41, Q54, Q56, Q76, Q77, Q82, Q110
	Jamaica Av/Merrick Blvd	Removed due to new routing	
35	Jamaica Av/162 St	Кеер	Q4, Q5, Q6, Q8, Q9, Q20, Q25, Q41, Q42, Q54, Q56, Q65, Q85, Q86, Q87, Q89, Q110, Q111, Q112, Q113, Q114, Q115
	Jamaica Av/Parsons Blvd	Removed to improve speed & reliability	
36	Jamaica Av/150 St	Keep Q6, Q8, Q9, Q20, Q24, Q30, Q42, Q44-SBS, Q Q75, Q83, Q84, Q112, Q	
37	Jamaica Av/Sutphin Blvd	Кеер	 Image: Constraint of the system of the system
	Archer Av/Sutphin Blvd	Removed to improve speed & reliability	

LOCAL

Q32 Jackson Heights – Penn Station

PROPOSED ROUTE SUMMARY

The Q32 will mostly maintain its existing routing except for a minor change approaching the Queensboro Bridge to avoid congestion.

What's changed since the Proposed Final Plan?

Minor stop balancing

EXISTING ROUTES

Q32

PROPOSED CONNECTIONS

12345678D M B N Q R W S

LIRR

B24, M1, M2, M3, M4, M5, M7, M15, M15-SBS, M20, M31, M34-SBS, M34A-SBS, M42, M50, M55, M57, M101, M102, M103, Q18, Q29, Q33, Q39, Q47, Q49, Q53-SBS, Q60, Q63, Q66, Q69, Q70-SBS, Q100, Q101, Q102, Q104

AVERAGE STOP SPACING

Existing: 733 ft

Proposed: 1,101 ft

PROPOSED FREQUENCIES* AND HOURS OF OPERATION

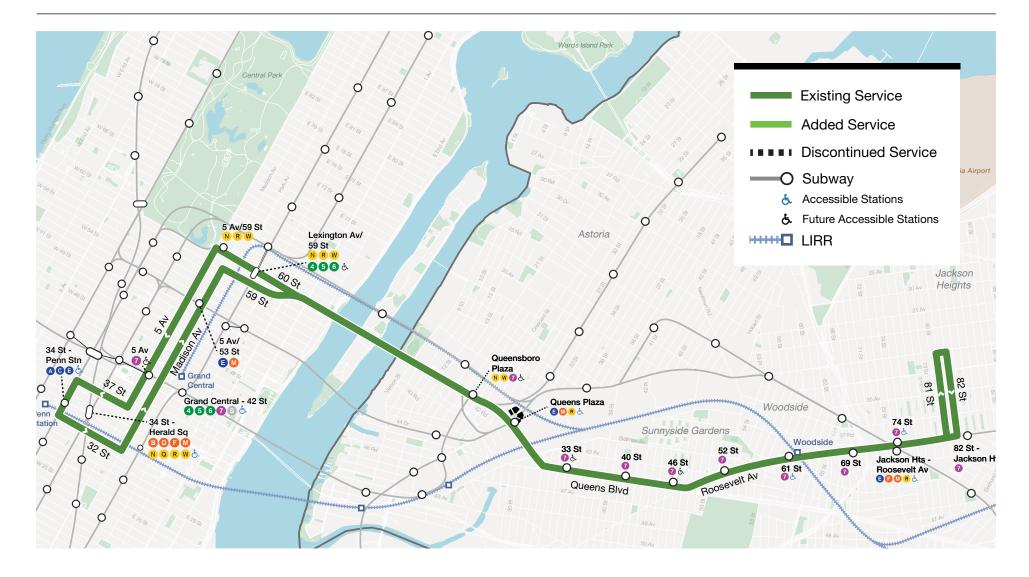
	Service Span	Overnight	Early Morning	AM Peak	Midday	PM Peak	Evening	Late Evening
WEEKDAY		12 am - 4 am	4 am - 6 am	6 am - 9 am	9 am - 3 pm	3 pm - 7 pm	7 pm - 9 pm	9 pm - 12 am
Existing	4:45 AM - 1:25 AM	-	40	10	11	9	10	16
Proposed	4:45 AM - 1:25 AM	-	30	10	12	10	10	15
SATURDAY								
Existing	5:25 AM - 1:00 AM	-	30	14	11	10	11	16
Proposed	5:25 AM - 1:00 AM	-	30	14	10	10	12	16
SUNDAY			-			-		
Existing	6:15 AM - 11:15 PM	-	-	20	10	10	15	23
Proposed	6:15 AM - 11:15 PM	-	-	20	10	10	15	23
opoocu				20			10	20

*Frequencies indicate how often the bus arrives on average in the peak direction in minutes.

no change added service reduced service



Q32 Jackson Heights – Penn Station



Q32 Jackson Heights – Penn Station

EASTBOUND to Jackson Heights

On Street/At Street		Proposal Note	Connections
1	W32St/7Av	Кеер	1 2 3, M5, M7, M20, M34- SBS, M34A-SBS, M55
2	W 32 St/Broadway	Кеер	 D D M N Q R W, M1, M2, M3, M5, M7, M34-SBS, M34A-SBS, M55, QM1, QM2, QM4, QM5, QM6, QM10, QM12, QM15, QM16, QM17, QM18, QM20, QM24
	E32St/5Av	Removed to improve speed & reliability	
3	Madison Av/E 32 St	Кеер	6,M1,M2,M3,M5,M34-SBS, M34A-SBS,M55,QM1,QM2, QM4,QM5,QM6,QM10,QM12, QM15,QM16,QM17,QM18, QM20,QM21,QM24,QM63, QM64
	Madison Av/E34 St	Removed to improve speed & reliability	
4	Madison Av/E 38 St	Кеер	M1, M2, M5, M55, QM21, QM63, QM64, QM68
	Madison Av/E 40 St	Removed to improve speed & reliability	
5	Madison Av/E 42 St	Кеер	(S), M1, M2, M5, M42, M55, QM21, QM63, QM64, QM68
	Madison Av/E 45 St	Removed to improve speed & reliability	
6	Madison Av/E 47 St	Кеер	M1, M2, M3, M4, M5, M50, QM21, QM63, QM64, QM68
	Madison Av/E 49 St	Removed to improve speed & reliability	
7	Madison Av/E 52 St	Кеер	■ M, M1, M2, M5, M50, QM21, QM63, QM64, QM68
	Madison Av/E 55 St	Removed to improve speed & reliability	
8	Madison Av/E 57 St	Кеер	M1, M2, M5, M31, M57, QM1, QM2, QM4, QM5, QM6, QM10, QM12, QM15, QM16, QM17, QM18, QM20, QM21, QM24
	E 59 St/Madison Av	Кеер	M1, M2, M3, M4, M31, M57, Q32, QM1, QM4, QM5, QM6, QM10, QM12, QM15, QM16, QM17, QM18, QM24
9	E 59 St/Lexington Av	Кеер	4 6 6 N R W, M31, M57, M101, M102, M103, QM1, QM4, QM5, QM6, QM10, QM12, QM15, QM16, QM17, QM18, QM21, QM24
	E 59 St/3 Av (southwest corner)	Removed to improve speed & reliability	

EASTBOUND to Jackson Heights

On	Street/At Street	Proposal Note	Connections
10	E 59 St/3 Av (midblock)	Keep	M15, M15-SBS, M31, M57, M101, M102, M103, Q60, QM15, QM16, QM17, QM18, QM21, QM63, QM64, QM68
11	Queens Plaza S/28 St	Кеер	N W 7 E M R , Q39, Q63, Q66, Q69, Q100, Q101, Q102
12	Queens Blvd/Skillman Av	Кеер	Q39
13	Queens Blvd/35 St	Кеер	0
14	Queens Blvd/38 St	Кеер	0
15	Queens Blvd/41St	Кеер	0
16	Queens Blvd/44 St	Кеер	7, B24, Q104
17	Queens Blvd/46 St	Кеер	7, B24, Q104
	Roosevelt Av/49 St	Removed to improve speed & reliability	
18	Roosevelt Av/51St	Кеер	7 ,Q60
	Roosevelt Av/53 St	Removed to improve speed & reliability	
19	Roosevelt Av/56 St	Кеер	Q18
	Roosevelt Av/58 St	Removed to improve speed & reliability	
20	Roosevelt Av/61St	Кеер	7, LIRR, Q18, Q53-SBS, Q70- SBS
21	Roosevelt Av/63 St	Кеер	7, LIRR, Q53-SBS, Q70-SBS
	Roosevelt Av/65 Pl	Removed to improve speed & reliability	
22	Roosevelt Av/69 St	Кеер	0
	Roosevelt Av/72 St	Removed to improve speed & reliability	
23	Roosevelt Av/75 St	Кеер	7 E 6 0 R, Q33, Q47, Q49, Q53-SBS, Q70-SBS
24	Roosevelt Av/78 St	Кеер	
	Roosevelt Av/80 St	Removed to improve speed & reliability	
25	81St/RooseveltAv	Кеер	7 , Q29, Q33
26	81St/37 Av	Кеер	Q33,Q49
	81 St/35 Av (southeast corner)	Removed to improve speed & reliability	
27	81 St/35 Av (northheast corner)	New stop location	Q33, Q49
28	81St/34Av	Кеер	Q33, Q63, Q66
29	81St/Northern Blvd	Кеер	Q33, Q63, Q66

WESTBOUND to Penn Station

1	82 St/Northern Blvd	Кеер	Q63,Q66
2	82 St/34 Av	Кеер	Q33, Q49
3	82 St/35 Av	Кеер	Q49
4	82 St/37 Av	Кеер	Q33
5	Roosevelt Av/82 St	Кеер	7 ,Q29
	Roosevelt Av/80 St	Removed to improve speed & reliability	
6	Roosevelt Av/78 St	Кеер	Q49, Q53-SBS, Q70-SBS

WESTBOUND to Penn Station

On	Street/At Street	Proposal Note	Connections
7	Roosevelt Av/74 St	Кеер	7 E 7 M R, Q33, Q47, Q49, Q53-SBS, Q70-SBS
	Roosevelt Av/72 St	Removed to improve speed & reliability	
8	Roosevelt Av/69 St	Кеер	0
	Roosevelt Av/67 St	Removed to improve speed & reliability	
9	Roosevelt Av/64 St	Кеер	7, LIRR, Q53-SBS, Q70-SBS
10	Roosevelt Av/61St	Кеер	10, LIRR, Q18, Q53-SBS, Q70- SBS
	Roosevelt Av/58 St	Removed to improve speed & reliability	
11	Roosevelt Av/Skillman Av	Кеер	
	Roosevelt Av/54 St	Removed to improve speed & reliability	
12	Roosevelt Av/52 St	New stop location	7 ,Q60
	Roosevelt Av/51St	Removed to improve speed & reliability	
13	Queens Blvd/48 St	Кеер	7 , B24, Q104
14	Queens Blvd/45 St	Кеер	7, B24, Q104
15	Queens Blvd/41St	Кеер	0
	Queens Blvd/39 Pl	Removed to improve speed & reliability	
16	Queens Blvd/39 St	New stop location	0
	Queens Blvd/38 St	Removed to improve speed & reliability	
17	Queens Blvd/35 St	Keep	0
	Queens Blvd/33 St	Removed to improve speed & reliability	
18	Queens Blvd/Skillman Av	Кеер	Q39
19	Queens Blvd/Northern Blvd	Кеер	E () R , Q39, Q63, Q66, Q69, Q100, Q101, Q102
	Queens Plaza N/29 St	Removed due to new routing	
	Queens Plaza N/27 St	Removed due to new routing	
20	E60St/2Av	Кеер	M15, M101, M102, M103, Q60
21	E 60 St/Lexington Av	Кеер	4 5 6 N R W , M101, M102, M103, QM2, QM20
22	E 60 St/Madison Av	Кеер	№ № , M1, M2, M3, M4, QM2, QM20
23	5 Av/W 58 St	Кеер	N R W, M1, M2, M3, M4, M31, M57, QM1, QM2, QM4, QM5, QM6, QM10, QM12, QM15, QM16, QM17, QM18, QM20, QM24
	5 Av/W 55 St	Removed to improve speed & reliability	
24	5 Av/W 52 St	Кеер	😑 🕔, M2, M3, M5, M50
	5 Av/W 49 St	Removed to improve speed & reliability	
25	5 Av/W 47 St	Added at existing bus stop	M1, M4, M50, QM21
	5 Av/W 46 St	Removed to improve speed & reliability	
	5 Av/W 44 St	Removed to improve speed & reliability	

WESTBOUND to Penn Station

On	Street/At Street	Proposal Note	Connections	
26	5 Av/W 41St	Кеер	7 (S), M2, M3, M5, M42, QM63, QM64, QM68	
	5Av/W38St	Removed to improve speed & reliability		
27	W 37 St/5 Av	Кеер	M1, M2, M3, M5, M55, QM21	
28	W 37 St/Broadway	Кеер	M5, M7, M20, M55, QM1, QM2, QM4, QM5, QM6, QM10, QM12, QM15, QM16, QM17, QM18, QM20, QM24	
29	7Av/W37St	Кеер	M34-SBS, M34A-SBS	
30	W32St/7Av	Кеер	1 2 3 , M7, M20, M34-SBS, M34A-SBS	

LIMITED

Q33 LGA Terminal A – Jackson Heights

PROPOSED ROUTE SUMMARY

The Q33 will continue to serve 82 and 83 Sts but will be rerouted on its northern end to serve LaGuardia Airport Terminal A instead of 23 Av. Service on 23 Av will be discontinued and replaced by the Q47.

What's changed since the Proposed Final Plan?

+

Restored existing northbound routing along 83 St; Northbound routing in East Elmhurst subject to change with the NYC DOT Astoria Blvd Capital Project

EXISTING ROUTES

Q33

PROPOSED CONNECTIONS

7 🕒 🕞 М R

M60-SBS, Q19, Q29, Q32, Q47, Q49, Q53-SBS, Q63, Q66, Q69, Q70-SBS

AVERAGE STOP SPACING

Existing:705ft

Proposed: 1,242 ft

PROPOSED FREQUENCIES* AND HOURS OF OPERATION

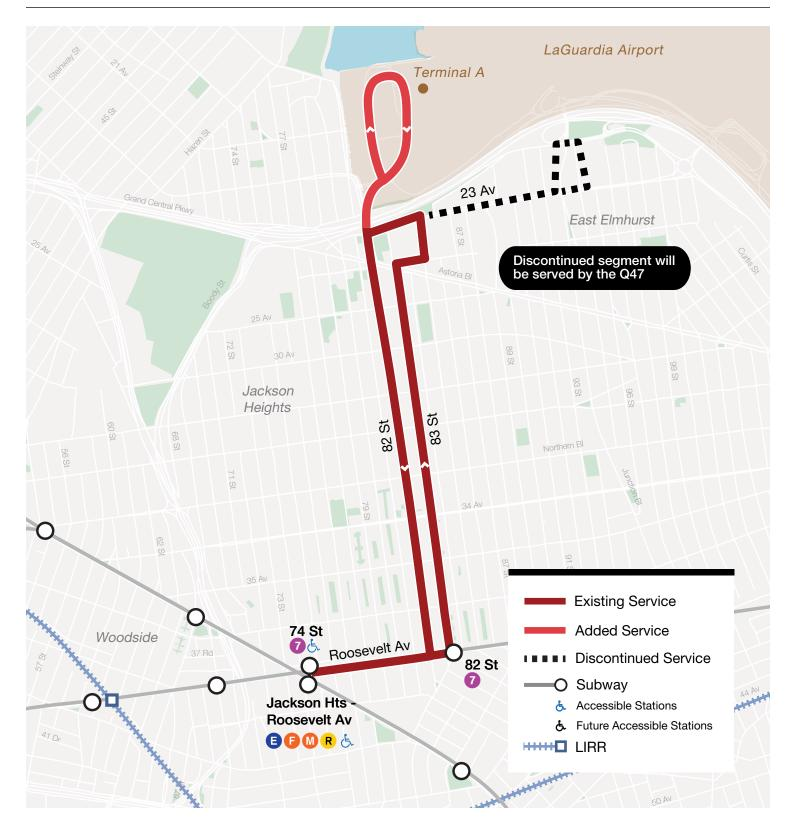
Existing 24 hours 30 15 6 10 8 8 1 Proposed 24 hours 30 15 6 10 8 8 1 SATURDAY 30 30 30 16 12 12 15 1 Existing 24 hours 30 30 16 12 12 15 1 Proposed 24 hours 30 30 16 12 12 15 1 SUNDAY 30 30 16 12 12 13 1		Service Span	Overnight	Early Morning	AM Peak	Midday	PM Peak	Evening	Late Evening
Proposed 24 hours 30 15 6 10 8 8 1 SATURDAY Saturation Saturation <t< td=""><td>WEEKDAY</td><td></td><td>12 am - 4 am</td><td>4 am - 6 am</td><td>6 am - 9 am</td><td>9 am - 3 pm</td><td>3 pm - 7 pm</td><td>7 pm - 9 pm</td><td>9 pm - 12 am</td></t<>	WEEKDAY		12 am - 4 am	4 am - 6 am	6 am - 9 am	9 am - 3 pm	3 pm - 7 pm	7 pm - 9 pm	9 pm - 12 am
SATURDAY Existing 24 hours 30 30 16 12 12 15 11 Proposed 24 hours 30 30 16 12 12 13 11 SUNDAY	Existing	24 hours	30	15	6	10	8	8	14
Existing 24 hours 30 30 16 12 12 15 11 Proposed 24 hours 30 30 16 12 12 13 15 SUNDAY 30 30 30 16 12 12 13 15	Proposed	24 hours	30	15	6	10	8	8	14
Proposed 24 hours 30 30 16 12 12 13 1 SUNDAY	SATURDAY						-	-	
SUNDAY	Existing	24 hours	30	30	16	12	12	15	18
	Proposed	24 hours	30	30	16	12	12	13	18
Evisting 24 hours 20 20 22 15 15 15	SUNDAY								
Existing 24 notis 30 30 23 13 13 13	Existing	24 hours	30	30	23	15	15	15	18
Proposed 24 hours 30 30 23 15 15 15	Proposed	24 hours	30	30	23	15	15	15	18

*Frequencies indicate how often the bus arrives on average in the peak direction in minutes.

no change added service reduced service

LIMITED

Q33 LGA Terminal A – Jackson Heights



Q33 LGA Terminal A – Jackson Heights

NORTHBOUND to LGA Terminal A

On	Street/At Street	Proposal Note	Connections
1	74 St/Roosevelt Av	Кеер	7 E M R , Q32, Q47, Q49, Q53-SBS, Q70-SBS
	Roosevelt Av/76 St	Removed to improve speed & reliability	
2	Roosevelt Av/78 St	Кеер	
	Roosevelt Av/80 St	Removed to improve speed & reliability	
3	Roosevelt Av/82 St	Кеер	7 , Q29, Q32
	83 St/37 Av	Removed to improve speed & reliability	
4	83 St/35 Av	Removed to improve speed & reliability	
	83 St/34 Av	Removed to improve speed & reliability	
5	83 St/Northern Blvd	Кеер	Q32, Q63, Q66
6	83 St/32 Av	Кеер	
	83 St/31 Av	Removed to improve speed & reliability	
7	83 St/30 Av	Кеер	
	83St/25Av	Removed to improve speed & reliability	
8	83 St/Astoria Blvd	Кеер	M60-SBS, Q19, Q47, Q69
	85 St/24 Av	Removed due to new routing	
	23 Av/87 St	Removed due to new routing	
	23 Av/89 St	Removed due to new routing	
	23 Av/92 St	Removed due to new routing	
	23 Av/94 St	Removed due to new routing	
	95 St/Ditmars Blvd	Removed due to new routing	
9	Ditmars Blvd/Marine Terminal Rd	Added at existing bus stop	M60-SBS, Q47, Q69
10	Bowery Bay Blvd/Fiorello Ln	Added at existing bus stop	
11	LaGuardia Airport/Terminal A	Added at existing bus stop	

SOUTHBOUND to Jackson Heights

1	LaGuardia Airport/Terminal A	Added at existing bus stop	M60-SBS
2	Ditmars Blvd/Grand Central Pkwy	Added at existing bus stop	Q19, Q47
	94 St/Ditmars Blvd	Removed due to new routing	
	94 St/23 Av	Removed due to new routing	
	23 Av/92 St	Removed due to new routing	
	23 Av/90 St	Removed due to new routing	
	23 Av/88 St	Removed due to new routing	
	23 Av/85 St	Removed due to new routing	
3	82 St/Astoria Blvd	Кеер	M60-SBS, Q19, Q47, Q69
	82 St/25 Av	Removed to improve speed & reliability	
4	82 St/30 Av	Кеер	
	82 St/31 Av	Removed to improve speed & reliability	

SOUTHBOUND to Jackson Heights

On	Street/At Street	Proposal Note	Connections
5	82 St/32 Av	Кеер	
	82 St/Northern Blvd (northwestern corner)	Removed to improve speed & reliability	
6	82 St/Northern Blvd (southwestern corner)	Added at existing bus stop	Q63, Q66
	82 St/34 Av	Removed to improve speed & reliability	
7	82 St/35 Av	Кеер	Q49
	82St/37Av	Removed to improve speed & reliability	
8	Roosevelt Av/82 St	Кеер	7 ,Q29
	Roosevelt Av/80 St	Removed to improve speed & reliability	
9	Roosevelt Av/78 St	Кеер	Q49, Q53-SBS, Q70-SBS
10	74 St/Roosevelt Av	Кеер	7 E B M R , Q32, Q47, Q49, Q53-SBS, Q70-SBS

RUSH

Q35 Rockaway Park – Brooklyn College

PROPOSED ROUTE SUMMARY

The Q35 will be extended east in the Rockaways to terminate at the Beach 108 St ferry landing. It will also be rerouted from Newport Av to Rockaway Beach Blvd. The Q35 will have limited-stop Rush service along Flatbush Av north of Kings Plaza, where the B41 will serve local stops. Overnight, the Q35 will continue to make local stops on Flatbush Av.

What's changed since the Proposed Final Plan?



Ш

Reversed direction of Beach 108 St turnaround

Stop changes on the Q35 on Flatbush Av will be implemented with Queens Redesign

EXISTING ROUTES

Q22,Q35

PROPOSED CONNECTIONS

25 A S

B2, B3, B7, B9, B11, B41, B44, B44-SBS, B46, B46-SBS, B47, B82, B82-SBS, B100, B103, Q22, Q53-SBS

AVERAGE STOP SPACING

Existing: 898 ft

Proposed: 1,203 ft

PROPOSED FREQUENCIES* AND HOURS OF OPERATION

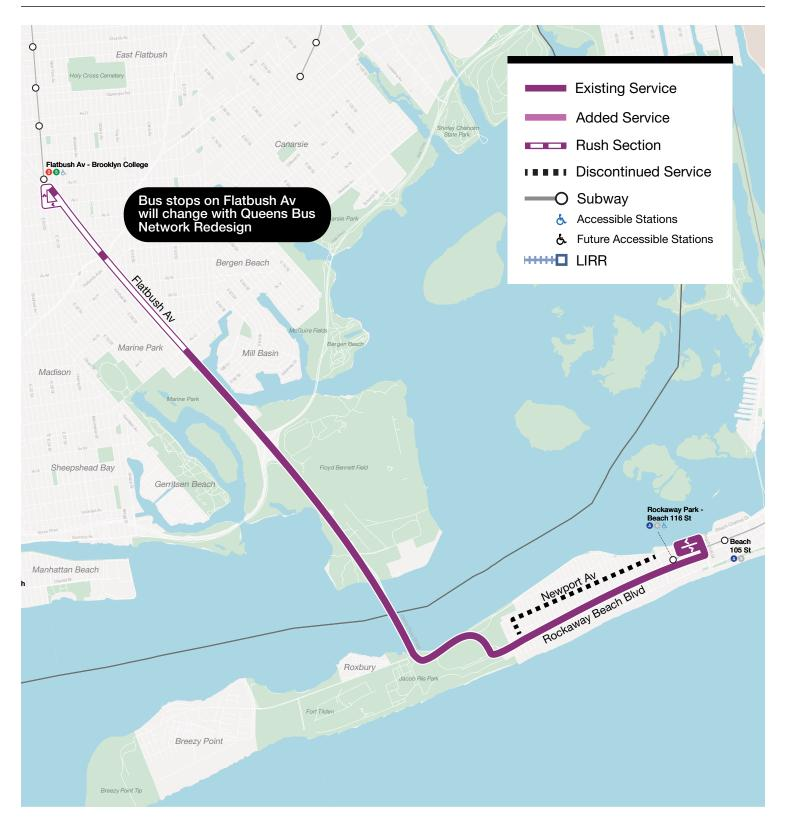
	Service Span	Overnight	Early Morning	AM Peak	Midday	PM Peak	Evening	Late Evening
WEEKDAY		12 am - 4 am	4 am - 6 am	6 am - 9 am	9 am - 3 pm	3 pm - 7 pm	7 pm - 9 pm	9 pm - 12 am
Existing	24 hours	30	30	11	15	10	17	26
Proposed	24 hours	30	24	11	14	10	17	26
SATURDAY								
Existing	24 hours	30	30	20	12	10	13	20
Proposed	24 hours	30	30	20	12	10	13	20
SUNDAY								
Existing	24 hours	30	24	20	12	10	15	20
Proposed	24 hours	30	24	18	12	10	15	20

*Frequencies indicate how often the bus arrives on average in the peak direction in minutes.

no change added service reduced service

RUSH

Q35 Rockaway Park – Brooklyn College



Q35 Rockaway Park – Brooklyn College

EASTBOUND to Rockaway Park

On	Street/At Street	Proposal Note	Connections		
1	Avenue H/Nostrand Av	Кеер	2 5 , B11, B41, B44, B44-SBS, B103		
2	Flatbush Av/Kings Hwy	Кеер	B7, B9, B82, B82-SBS		
	Flatbush Av/Quentin Rd	Stop only served overnight			
	Flatbush Av/Avenue S	Stop only served overnight	B2, B46, B46-SBS, B100		
3	Flatbush Av/Avenue U	Кеер	B2, B3, B9, B41, B46, B46-SBS, B47		
4	Flatbush Av/Marine Park Golf Course	Кеер			
5	Flatbush Av/Aviator Field	Кеер			
6	Flatbush Av/Floyd Bennett Field	Кеер			
7	Flatbush Av/Aviation Rd	Кеер			
8	Marine Pkwy Bridge/Rockaway Pt Blvd	Кеер			
	Rockaway Beach Blvd/Bathhouse #2	Removed due to new routing			
9	Rockaway Beach Blvd/Beach 149 St (SW corner)	Кеер	QM16		
	Rockaway Beach Blvd/Beach 149 St (SE corner)	Removed to improve speed & reliability			
10	Rockaway Beach Blvd/Beach 147 St	Added at existing bus stop			
11	Rockaway Beach Blvd/Beach 141 St	Added at existing bus stop			
12	Rockaway Beach Blvd/Beach 137 St	Added at existing bus stop	QM16		
13	Rockaway Beach Blvd/Beach 133 St	Added at existing bus stop	QM16		
14	Rockaway Beach Blvd/Beach 129 St	Added at existing bus stop	QM16		
15	Rockaway Beach Blvd/Beach 123 St	Added at existing bus stop	QM16		
16	Rockaway Beach Blvd/Beach 119 St	Added at existing bus stop	QM16		
17	Rockaway Beach Blvd/Beach 115 St	Added at existing bus stop	A (S), Q53-SBS		
18	Rockaway Beach Blvd/Beach 112 St	Added at existing bus stop	A S		
19	Beach 108 St/Rockaway Beach Blvd	New stop location	A (S), Q22, Q53-SBS		
20	Beach Channel Dr/Rockaway Ferry	Added at existing bus stop	Q22		
	Beach 147 St/Neponsit Av	Removed due to new routing			
	Newport Av/Beach 145 St	Removed due to new routing			
	Newport Av/Beach 143 St	Removed due to new routing			
	Newport Av/Beach 140 St	Removed due to new routing			
	Newport Av/Beach 139 St	Removed due to new routing			
	Newport Av/Beach 137 St	Removed due to new routing			
	Newport Av/Beach 135 St	Removed due to new routing			
	Newport Av/Beach 133 St	Removed due to new routing			
	Newport Av/Beach 132 St	Removed due to new routing			
	Newport Av/Beach 129 St	Removed due to new routing			
	Newport Av/Beach 127 St	Removed due to new routing			

EASTBOUND to Rockaway Park

On Street/At Street	Proposal Note	Connections
Newport Av/Beach 125 St	Removed due to new routing	
Newport Av/Beach 123 St	Removed due to new routing	
Newport Av/Beach 121 St	Removed due to new routing	
Newport Av/Beach 119 St	Removed due to new routing	
Newport Av/Beach 116 St	Removed due to new routing	

WESTBOUND to Brooklyn College

	Newport Av/Beach 116 St	Removed due to new routing	
	Newport Av/Beach 118 St	Removed due to new routing	
	Newport Av/Beach 120 St	Removed due to new routing	
	Newport Av/Beach 122 St	Removed due to new routing	
	Newport Av/Beach 124 St	Removed due to new routing	
	Newport Av/Beach 126 St	Removed due to new routing	
	Newport Av/Beach 128 St	Removed due to new routing	
	Newport Av/Beach 130 St	Removed due to new routing	
	Newport Av/Beach 132 St	Removed due to new routing	
	Newport Av/Beach 135 St	Removed due to new routing	
	Newport Av/Beach 136 St	Removed due to new routing	
	Newport Av/Beach 138 St	Removed due to new routing	
	Newport Av/Beach 140 St	Removed due to new routing	
	Newport Av/Beach 142 St	Removed due to new routing	
	Newport Av/Beach 144 St	Removed due to new routing	
	Newport Av/Beach 146 St	Removed due to new routing	
	Beach 147 St/Neponsit Av	Removed due to new routing	
	Beach 147 St/Rockaway Beach Blvd	Removed due to new routing	
1	Beach Channel Dr/Rockaway Ferry	Added at existing bus stop	
2	Rockaway Beach Blvd/Beach 110 St	Added at existing bus stop	Q22
3	Rockaway Beach Blvd/Beach 116 St	Added at existing bus stop	A S, Q22, Q53-SBS
4	Rockaway Beach Blvd/Beach 118 St	Added at existing bus stop	Q53-SBS, QM16
5	Rockaway Beach Blvd/Beach 124 St	Added at existing bus stop	QM16
6	Rockaway Beach Blvd/Beach 129 St	Added at existing bus stop	QM16
7	Rockaway Beach Blvd/Beach 133 St	Added at existing bus stop	QM16
8	Rockaway Beach Blvd/Beach 137 St	Added at existing bus stop	QM16
9	Rockaway Beach Blvd/Beach 141 St	Added at existing bus stop	
10	Rockaway Beach Blvd/Beach 145 St	Added at existing bus stop	QM16
11	Rockaway Beach Blvd/Beach 149 St	Кеер	QM16
	Rockaway Beach Blvd/Bathhouse #2	Removed due to new routing	
12	Beach 169 St/Rockaway Point Blvd	Кеер	
13	Flatbush Av/Aviation Rd	Кеер	
14	Flatbush Av/Floyd Bennett Field	Кеер	

WESTBOUND to Brooklyn College

On	Street/At Street	Proposal Note	Connections
15	Flatbush Av/Aviator Field	Кеер	
16	Flatbush Av/Marine Park Golf Course	Кеер	
17	Flatbush Av/Avenue U	Кеер	B2, B3, B9, B41, B46, B46-SBS, B47
	Flatbush Av/Utica Av	Stop only served overnight	B2, B46, B46-SBS, B100
	Flatbush Av/Troy Av	Stop only served overnight	
18	Flatbush Av/Kings Hwy	Кеер	B7, B9, B82, B82-SBS
19	Avenue H/Nostrand Av	Кеер	2 5 , B11, B41, B44, B44-SBS, B103

RUSH

Q36 Little Neck Parkway Service between Little Neck and Jamaica

PROPOSED ROUTE SUMMARY

The Q36 will be rerouted in Queens Village from 212 St/212 PI and Jamaica Av to Hillside Av and Springfield Blvd. The Q82 will replace service on 212 St/212 PI and the Q110 will replace service on Jamaica Av. The Q36 will have limited-stop Rush service along Hillside Av, where the Q1, Q3, and Q76 will serve local stops. On weekends, the Q36 will now operate its full route to the Little Neck LIRR station.

What's changed since the Proposed Final Plan?

Added weekend service

EXISTING ROUTES

Q1,Q36

PROPOSED CONNECTIONS



LIRR

Q1, Q2, Q3, Q6, Q8, Q9, Q12, Q17, Q27, Q30, Q31, Q41, Q43, Q46, Q48, Q54, Q56, Q75, Q76, Q77, Q82, Q88, Q110

AVERAGE STOP SPACING

Existing: 780 ft

Proposed: 1,251 ft

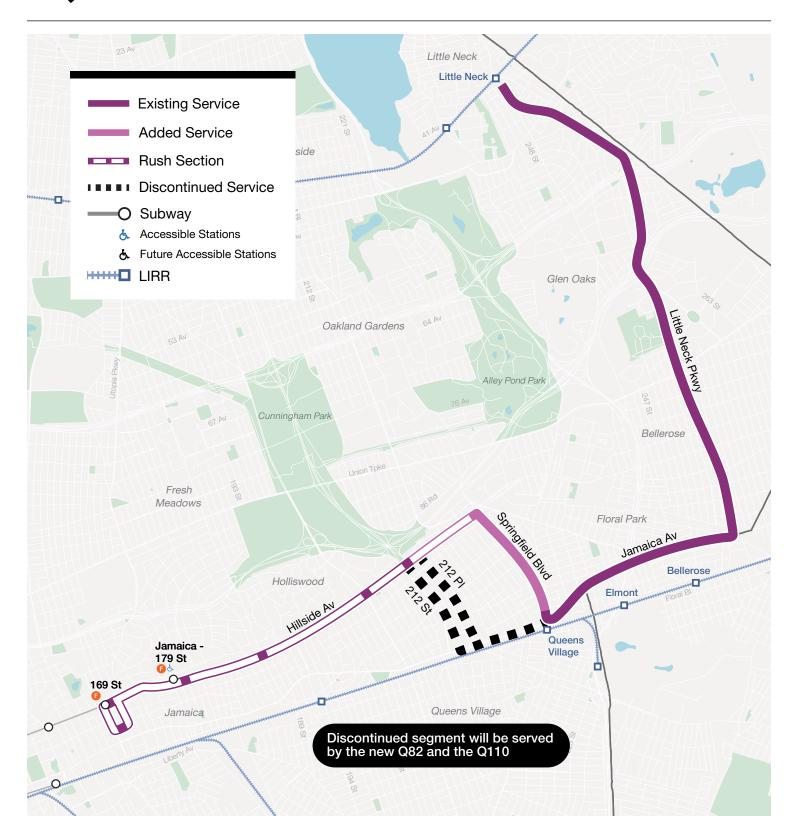
PROPOSED FREQUENCIES* AND HOURS OF OPERATION

	Service Span	Overnight	Early Morning	AM Peak	Midday	PM Peak	Evening	Late Evening
WEEKDAY		12 am - 4 am	4 am - 6 am	6 am - 9 am	9 am - 3 pm	3 pm - 7 pm	7 pm - 9 pm	9 pm - 12 am
Existing	4:45 AM - 8:30 PM	-	30	20	30	20	24	-
Proposed	4:25 AM - 9:45 PM	-	20	15	30	17	17	30
SATURDAY								
Existing	-	-	-	-	-	-	-	-
Proposed	5:35 AM - 8:45 PM	-	30	30	30	30	30	-
SUNDAY								
Existing	-	-	-	-	-	-	-	-
Proposed	5:40 AM - 8:45 PM	-	60	30	30	30	30	-
*Frequencies indicate how often the bus arrives on average in the peak direction in minutes.								

Existing Q36 frequencies reflect service levels of the existing Q36 Little Neck branch.

RUSH

Q36 Little Neck Parkway Service between Little Neck and Jamaica



Q36 Little Neck Parkway

EASTBOUND to Little Neck

On	Street/At Street	Proposal Note	Connections
	165 St Terminal/Bay 6	Removed due to new routing	
	165 St/Hillside Av	Removed due to new routing	
1	168 St/Terminal N	Newstoplocation	Q6, Q8, Q9, Q17, Q30, Q31, Q41, Q75, Q110
2	Hillside Av/168 Pl	Кеер	[], Q2, Q3, Q30, Q31, Q43, Q75, Q76, Q77, QM68
	Hillside Av/171 St	Removed to provide nonstop "Rush" service	
	Hillside Av/175 St	Removed to provide nonstop "Rush" service	
3	Hillside Av/180 St	Кеер	[], Q1, Q2, Q3, Q17, Q43, Q76, Q77, QM68
	Hillside Av/182 Pl	Removed to provide nonstop "Rush" service	
	Hillside Av/184 St	Removed to provide nonstop "Rush" service	
	Hillside Av/187 Pl	Removed to provide nonstop "Rush" service	
4	Hillside Av/189 St	Кеер	Q2, Q3, Q17, Q76, Q77, Q82, QM68
	Hillside Av/191St	Removed to provide nonstop "Rush" service	
	Hillside Av/193 St	Removed to provide nonstop "Rush" service	
	Hillside Av/195 Pl	Removed to provide nonstop "Rush" service	
	Hillside Av/199 St	Removed to provide nonstop "Rush" service	
	Hillside Av/202 St	Removed to provide nonstop "Rush" service	
5	Hillside Av/205 St	Кеер	Q43, Q76, Q77, Q82, QM68
	Hillside Av/207 St	Removed to provide nonstop "Rush" service	
	Hillside Av/210 St	Removed to provide nonstop "Rush" service	
6	Hillside Av/212 St	Кеер	
	212 Pl/89 Av	Removed due to new routing	
	212 PI/90 Av Removed due to new routing		
	212 PI/91 Av Removed due to new routing		
	212 PI/93 Av	Removed due to new routing	
	212 PI/94 Av	Removed due to new routing	

EASTBOUND to Little Neck

On	Street/At Street	Proposal Note	Connections
	212 Pl/Jamaica Av	Removed due to new routing	
	Jamaica Av/213 St	Removed due to new routing	
	Jamaica Av/214 Pl	Removed due to new routing	
	Jamaica Av/215 St	Removed due to new routing	
	Jamaica Av/216 St	Removed due to new routing	
	Jamaica Av/218 St	Removed due to new routing	
	Jamaica Av/Springfield Blvd	Removed due to new routing	
7	Hillside Av/Springfield Blvd	Added at existing bus stop	Q27,Q88
8	Springfield Blvd/90 Av	Added at existing bus stop	
9	Springfield Blvd/92 Av	Added at existing bus stop	
10	Springfield Blvd/93 Av	Added at existing bus stop	
11	Jamaica Av/220 St	Кеер	Q27, Q88, Q110
12	Jamaica Av/222 St	Кеер	
	Jamaica Av/224 St	Removed to improve speed & reliability	
13	Jamaica Av/240 St	Кеер	
14	Jericho Tpke/246 St	Кеер	Q1
	Jericho Tpke/Massachusetts Blvd	Removed to improve speed & reliability	
15	Jericho Tpke/Commonwealth Blvd	Кеер	
16	Jericho Tpke/Pennsylvania Blvd	Кеер	
	Jericho Tpke/Tulip Av	Removed due to new routing	
17	Little Neck Pkwy/87 Dr	Кеер	Q110
	Little Neck Pkwy/87 Terr	Removed to improve speed & reliability	
18	Little Neck Pkwy/87 Av	Кеер	
	Little Neck Pkwy/86 Av	Removed to improve speed & reliability	
19	Little Neck Pkwy/85 Av	Кеер	Q43, QM68
20	Little Neck Pkwy/Hillside Av	Кеер	Q43, QM68
	Little Neck Pkwy/83 Av	Removed to improve speed & reliability	
21	Little Neck Pkwy/82 Av	Кеер	
	Little Neck Pkwy/81 Av	Removed to improve speed & reliability	
22	Little Neck Pkwy/80 Av	Кеер	Q46, Q48, QM6, QM36
	Little Neck Pkwy/75 Av	Removed to improve speed & reliability	
23	Little Neck Pkwy/74 Av	Кеер	
24	Little Neck Pkwy/73 Rd	Кеер	
25	Little Neck Pkwy/260 St	Кеер	QM5, QM8, QM35
	Little Neck Pkwy/Grand Central Pkwy	Removed to improve speed & reliability	
26	Little Neck Pkwy/255 St	Кеер	
27	Little Neck Pkwy/61 Av	Кеер	
28	Little Neck Pkwy/58 Av	Кеер	
29	Little Neck Pkwy/Horace Harding Expwy	Кеер	Q30, QM5, QM8, QM35
30	Little Neck Pkwy/Leeds Rd	Кеер	

EASTBOUND to Little Neck

On	Street/At Street	Proposal Note	Connections
	Little Neck Pkwy/Bates Rd Removed to improve speed & reliability		
31	Little Neck Pkwy/Annadale Ln Keep		
	Little Neck Pkwy/West End Dr	Removed to improve speed & reliability	
32	Little Neck Pkwy/Northern Blvd	Кеер	Q12
	Little Neck Pkwy/43 Av	Removed to improve speed & reliability	
33	Little Neck Pkwy/41 Dr	New stop location	
	41 Av/Little Neck Pkwy	Removed to improve speed & reliability	
34	40 Av/Little Neck Pkwy	Кеер	LIRR

WESTBOUND to Jamaica

1	40 Av/Little Neck Pkwy	Кеер	LIRR
2	Little Neck Pkwy/Marathon Pkwy	Keep	Q12
3	Little Neck Pkwy/Northern Blvd	Кеер	Q12
	Little Neck Pkwy/West End Dr	Removed to improve speed & reliability	
4	Little Neck Pkwy/Annadale Ln	Keep	
	Little Neck Pkwy/Brattle Av	Removed to improve speed & reliability	
5	Little Neck Pkwy/Leeds Rd	Кеер	
6	Little Neck Pkwy/Nassau Blvd	Кеер	Q30, QM5, QM8, QM35
7	Little Neck Pkwy/58 Av	Кеер	
8	Little Neck Pkwy/61 Av	Кеер	
9	Little Neck Pkwy/Cullman Av	Кеер	
	Little Neck Pkwy/Grand Central Pkwy	Removed to improve speed & reliability	
10	Little Neck Pkwy/252 St	Кеер	Q48, QM5, QM8, QM35
11	Little Neck Pkwy/73 Rd	Кеер	Q48
12	Little Neck Pkwy/74 Av	Кеер	
	Little Neck Pkwy/Shiloh Av	Removed to improve speed and reliability	
13	Little Neck Pkwy/Union Tpke	Кеер	Q46, Q48, QM6, QM36
	Little Neck Pkwy/81 Av	Removed to improve speed & reliability	
14	Little Neck Pkwy/82 Av	Кеер	
	Little Neck Pkwy/83 Av	Removed to improve speed & reliability	
15	Little Neck Pkwy/Hillside Av	Кеер	Q43, QM68
16	Little Neck Pkwy/85 Av	Кеер	
	Little Neck Pkwy/86 Av	Removed to improve speed & reliability	
17	Little Neck Pkwy/87 Av	Кеер	
	Little Neck Pkwy/87 Rd	Removed to improve speed & reliability	
	257 St/Jericho Tpke	Removed due to new routing	
18	Jericho Tpke/Little Neck Pkwy	Кеер	
	Jericho Tpke/251St	Removed to improve speed & reliability	
19	Jericho Tpke/250 St	Кеер	
20	Jericho Tpke/Commonwealth Blvd	Кеер	
	Jericho Tpke/91Av	Removed to improve speed & reliability	
	Jericho Tpke/246 St	Removed to improve speed & reliability	
-			

Queens Bus Network Redesign

Proposed Final Plan Addendum

On	Street/At Street	Proposal Note	Connections
21	Jericho Tpke/Braddock Av	Кеер	Q1
	Jamaica Av/242 St	Removed to improve speed & reliability	
22	Jamaica Av/239 St	Кеер	
23	Jamaica Av/224 St	Кеер	
	Jamaica Av/222 St	Removed to improve speed & reliability	
24	Jamaica Av/Springfield Blvd	Кеер	LIRR, Q27, Q88
	Jamaica Av/218 St	Removed due to new routing	
	Jamaica Av/216 St	Removed due to new routing	
	Jamaica Av/215 St	Removed due to new routing	
	Jamaica Av/214 Pl	Removed due to new routing	
	Jamaica Av/212 Pl	Removed due to new routing	
	212 St/94 Av	Removed due to new routing	
	212 St/93 Av	Removed due to new routing	
	212 St/91 Av	Removed due to new routing	
	212 St/90 Av	Removed due to new routing	
	212 St/89 Av	Removed due to new routing	
	Springfield Blvd/94 Dr	Removed to improve speed & reliability	
25	Springfield Blvd/93 Av	Added at existing bus stop	
26	Springfield Blvd/92 Av	Added at existing bus stop	
27	Springfield Blvd/90 Av	Added at existing bus stop	
28	Hillside Av/Springfield Blvd	Added at existing bus stop	Q27,Q88
29	Hillside Av/212 St	Кеер	Q82, QM68
	Hillside Av/211 St	Removed to provide nonstop "Rush" service	
	Hillside Av/209 St	Removed to provide nonstop "Rush" service	
30	Hillside Av/Francis Lewis Blvd	Кеер	Q43,Q76,QM68
	Hillside Av/202 St	Removed to provide nonstop "Rush" service	
	Hillside Av/198 St	Removed to provide nonstop "Rush" service	
	Hillside Av/193 St	Removed to provide nonstop "Rush" service	
	Hillside Av/191 St	Removed to provide nonstop "Rush" service	
31	Hillside Av/188 St	Кеер	Q2, Q3, Q17, QM68
	Hillside Av/187 St	Removed to provide nonstop "Rush" service	
	Hillside Av/Avon St	Removed to provide nonstop "Rush" service	
32	Hillside Av/Midland Pkwy	Кеер	[], Q1, Q2, Q3, Q17, Q43
	Hillside Av/Edgerton Blvd	Removed to provide nonstop "Rush" service	

On	Street/At Street	Proposal Note	Connections
	Hillside Av/172 St	Removed to provide nonstop "Rush" service	
	Hillside Av/Homelawn St	Removed due to new routing	
	165 St/165 St Term	Removed due to new routing	
33	169 St/Hillside Av	Added at existing bus stop	I, Q1, Q17, Q30, Q31, Q43, Q75
34	169 St/Terminal N	Newstoplocation	Q6, Q8, Q9, Q17, Q30, Q31, Q41, Q54, Q56, Q75, Q110

LOCAL

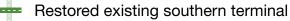
037 111th Street Service between Kew Gardens and South Ozone Park

PROPOSED ROUTE SUMMARY

The Q37 will still serve 111 St but will be rerouted from 114 St and 133 Av to Rockaway Blvd and Lefferts Blvd to reduce turns.

What's changed since the Proposed Final Plan?

Minor stop balancing



Restored existing frequencies and service spans

EXISTING ROUTES

Q37

PROPOSED CONNECTIONS

Q7, Q8, Q10, Q24, Q41, Q45, Q46, Q48, Q54, Q55, Q56, Q60, Q80.Q112

AVERAGE STOP SPACING

Existing: 985 ft

Proposed: 1,271 ft

PROPOSED FREQUENCIES* AND HOURS OF OPERATION

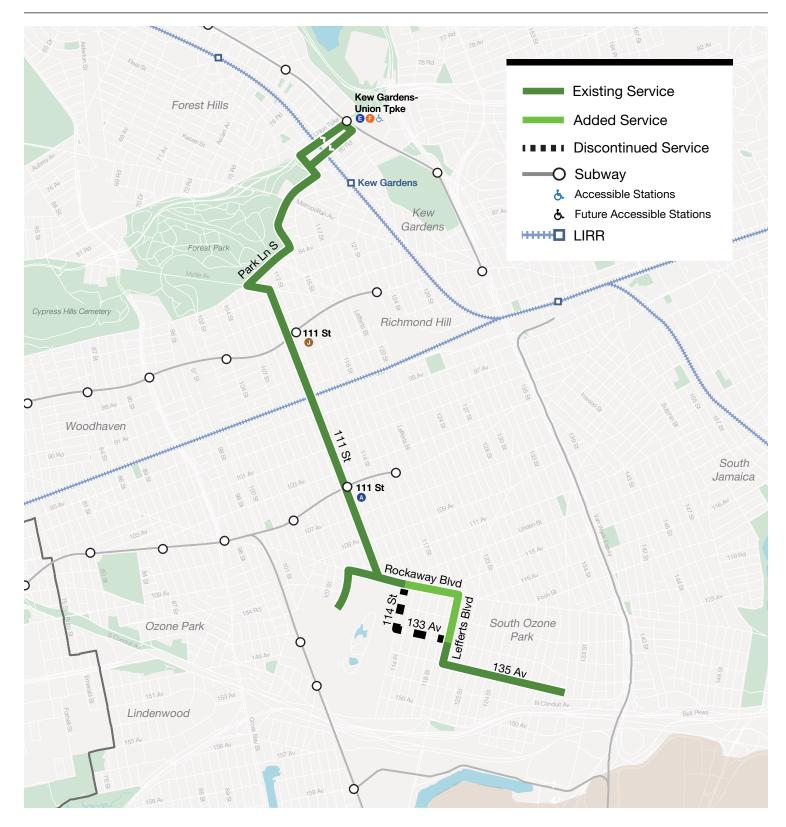
	Service Span	Overnight	Early Morning	AM Peak	Midday	PM Peak	Evening	Late Evening
WEEKDAY		12 am - 4 am	4 am - 6 am	6 am - 9 am	9 am - 3 pm	3 pm - 7 pm	7 pm - 9 pm	9 pm - 12 am
Existing	5:00 AM - 1:30 AM	-	20	5	13	7	10	26
Proposed	5:00 AM - 1:30 AM	-	20	5	13	7	10	26
SATURDAY	SATURDAY							
Existing	5:30 AM - 1:30 AM	-	60	20	20	20	24	30
Proposed	5:30 AM - 1:30 AM	-	60	20	20	20	24	30
SUNDAY								
Existing	5:30 AM - 1:30 AM	-	60	20	20	20	24	30
Proposed	5:30 AM - 1:30 AM	-	60	20	20	20	24	30

*Frequencies indicate how often the bus arrives on average in the peak direction in minutes.

no change added service reduced service

LOCAL

Q37 111th Street Service between Kew Gardens and South Ozone Park



Q37 111th Street

NORTHBOUND to Kew Gardens

On	Street/At Street	Proposal Note	Connections
1	135 Rd/130 Pl	Кеер	Q10, QM18
2	135 Av/130 Pl	Newstoplocation	Q10, QM18
	135 Av/129 St	Removed to improve speed & reliability	
3	135 Av/127 St	Кеер	
	135 Av/125 St	Removed to improve speed & reliability	
4	135 Av/123 St	Кеер	
	135 Av/122 St	Removed to improve speed & reliability	
5	Lefferts Blvd/135 Av	Кеер	
6	Lefferts Blvd/Rockaway Blvd	New stop location	Q7, Q10, Q80, QM18
7	Rockaway Blvd/116 St	Added at existing bus stop	
	133 Av/Lefferts Blvd	Removed due to new routing	
	133 Av/116 St	Removed due to new routing	
	114 St/Sutter Av	Removed due to new routing	
	114 St/Rockaway Blvd	Removed due to new routing	
8	Rockaway Blvd/111St	Кеер	
9	Aqueduct Racetrack/Resorts World	Кеер	
10	111 St/109 Av	Кеер	Q41
11	111 St/107 Av	Кеер	
12	111 St/Liberty Av	Кеер	(A),Q112
13	111 St/101 Av	Кеер	Q8
	111 St/95 Av	Removed to improve speed & reliability	
14	111 St/Atlantic Av	Кеер	Q24
15	111St/91Av	Кеер	
16	111 St/Jamaica Av	Кеер	J ,Q56
17	111 St/86 Av	Кеер	1 ,Q56
18	111 St/Myrtle Av	Кеер	Q55
19	Myrtle Av/Park Ln S	Кеер	Q55
20	ParkLnS/115St	Кеер	
21	Park Ln S/Metropolitan Av	Кеер	Q54
22	Park Ln S/Abingdon Rd	Кеер	
23	Union Tpke/Grenfell St	Кеер	Q80
24	Union Tpke/Kew Gardens Rd	Кеер	(E) (D), Q45, Q46, Q48, Q60, Q80, QM18, QM63, QM64, QM65, QM68

SOUTHBOUND to South Ozone Park

Union Tpke/Kew Gardens Rd

(], Q10, Q45, Q46, Q48, Q60, Q80, QM18, QM63, QM64, QM65, QM68

1

Keep

SOUTHBOUND to South Ozone Park

On	Street/At Street	Proposal Note	Connections
2	80 Rd/Austin St	Кеер	Q10
	80 Rd/Park Ln S	Removed to improve speed & reliability	
3	Park Ln S/Abingdon Rd	Кеер	
4	Park Ln S/Metropolitan Av	Кеер	Q54
5	Park Ln S/115 St	Кеер	
6	Park Ln S/Myrtle Av	Кеер	Q55
7	Myrtle Av/111St	Кеер	
8	111 St/86 Av	Кеер	J ,Q56
9	111 St/Jamaica Av	Кеер	J ,Q56
10	111St/91Av	Кеер	
11	111 St/Atlantic Av	Кеер	Q24
	111 St/95 Av	Removed to improve speed & reliability	
12	111 St/101 Av	Кеер	Q8
13	111St/LibertyAv	Кеер	(A),Q112
14	111 St/107 Av	Кеер	Q41
15	111 St/109 Av	Кеер	Q41
16	111St/Rockaway Blvd	Кеер	Q7
17	Aqueduct Racetrack/Resorts World	Кеер	
18	Rockaway Blvd/113 St	Кеер	
19	Rockaway Blvd/115 St	New stop location	
20	Rockaway Blvd/Lefferts Blvd	Added at existing bus stop	Q10, Q80, QM18
	114 St/Sutter Av	Removed due to new routing	
	133 Av/115 St	Removed due to new routing	
	Lefferts Blvd/133 Av	Removed to improve speed & reliability	
21	135 Av/Lefferts Blvd	Кеер	Q80
	135 Av/121 St	Removed to improve speed & reliability	
22	135 Av/122 Pl	Кеер	
	135 Av/124 St	Removed to improve speed & reliability	
23	135 Av/126 St	Keep	
	135 Av/128 St	Removed to improve speed & reliability	
24	135 Av/129 St	New stop location	Q10, QM18
25	135 Rd/130 Pl	Кеер	Q10, QM18



Q38 Rego Park – Maspeth

PROPOSED ROUTE SUMMARY

The Q38 will be split in two and will no longer operate as a loop. Service between Rego Park and Maspeth will be maintained. Service on the existing northern half of the route will be replaced by the Q14, providing new connections between East Elmhurst and Ridgewood.

What's changed since the Proposed Final Plan?

Minor stop balancing

EXISTING ROUTES

Q38

PROPOSED CONNECTIONS

Q11, Q14, Q23, Q29, Q39, Q47, Q52-SBS, Q53-SBS, Q54, Q58, Q59, Q60, Q67, Q72, Q88, Q98

AVERAGE STOP SPACING

Existing: 767 ft

Proposed: 987 ft

PROPOSED FREQUENCIES* AND HOURS OF OPERATION

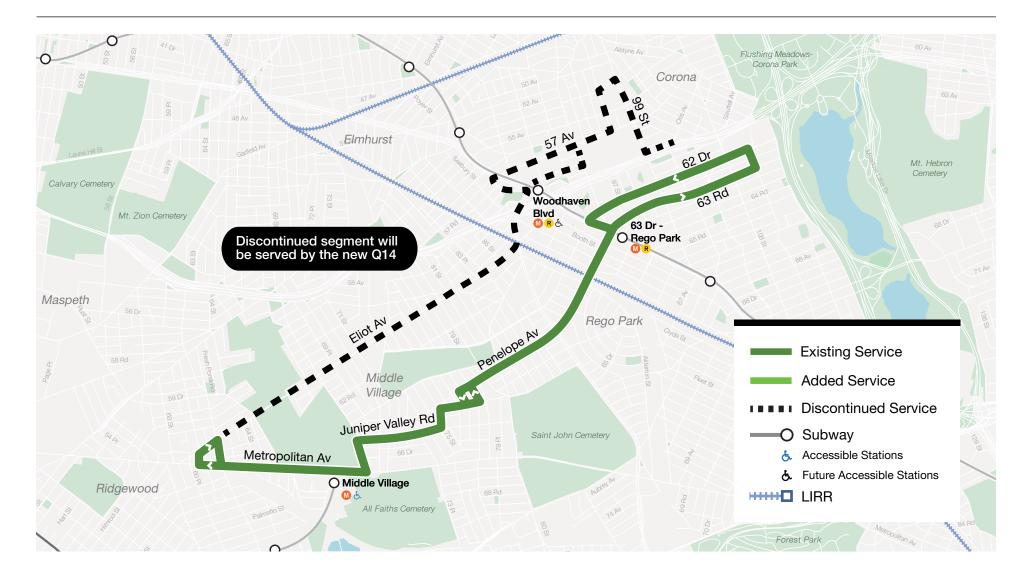
Existing 5:30 AM - 12:15 AM - 20 13 20 1	- 7 pm 7 pm - 9 pr 11 17 11 15	m 9 pm - 12 am 30 26
Proposed 5:30 AM - 12:30 AM - 30 11 18 1		
	1 15	26
SATURDAY		
Existing 6:00 AM - 12:15 AM 36 20 2	20 24	30
Proposed 6:00 AM - 12:30 AM 30 21 2	20 20	30
SUNDAY		-
Existing 7:30 AM - 12:15 AM 40 30 2	20 30	30
Proposed 7:50 AM - 12:30 AM 40 28 2	20 30	30

*Frequencies indicate how often the bus arrives on average in the peak direction in minutes.

no change added service reduced service

LOCAL

Q38 Rego Park – Maspeth



Q38 Rego Park – Maspeth

NORTHBOUND to Rego Park

On	Street/At Street	Proposal Note	Connections
	Horace Harding Expwy/Otis Av	Removed due to new routing	
	99 St/60 Av	Removed due to new routing	
	99 St/58 Av	Removed due to new routing	
	99 St/Lewis Av	Removed due to new routing	
	Christie Av/99 St	Removed due to new routing	
	57 Av/98 St	Removed due to new routing	
	57 Av/97 St	Removed due to new routing	
	57 Av/Junction Blvd	Removed due to new routing	
	57 Av/94 St	Removed due to new routing	
	57 Av/92 St	Removed due to new routing	
	Hoffman Dr/58 Av	Removed due to new routing	
	Eliot Av/85 St	Removed due to new routing	
	Eliot Av/83 Pl	Removed due to new routing	
	Eliot Av/82 St	Removed due to new routing	
	Eliot Av/80 St	Removed due to new routing	
	Eliot Av/78St	Removed due to new routing	
	Eliot Av/77 St	Removed due to new routing	
	Eliot Av/76 St	Removed due to new routing	
	Eliot Av/74 St	Removed due to new routing	
	Eliot Av/71St	Removed due to new routing	
	Eliot Av/69 Ln	Removed due to new routing	
	Eliot Av/69 St	Removed due to new routing	
	Eliot Av/67 St	Removed due to new routing	
	Eliot Av/Mt Olivet Cres	Removed due to new routing	
	Eliot Av/Fresh Pond Rd	Removed due to new routing	
	Metropolitan Av/61St	Removed due to new routing	
1	60 Ln/Metropolitan Av	Newstoplocation	Q14, Q39, Q54, Q58, Q67, Q98, QM24, QM25, QM34
2	Metropolitan Av/Fresh Pond Rd	Кеер	Q58, Q98, QM24, QM25, QM34
	Metropolitan Av/Admiral Av	Removed to improve speed & reliability	
3	Metropolitan Av/65 St	Кеер	Q54
4	Metropolitan Av/Metro Mall	Кеер	
	Metropolitan Av/Toys RUs	Removed to improve speed & reliability	
5	Metropolitan Av/Christ The King HS	Кеер	0
6	69 St/Metropolitan Av	Кеер	Q54
7	69 St/66 Rd	Кеер	
8	Juniper Valley Rd/70 St	Кеер	Q67

NORTHBOUND to Rego Park

On	Street/At Street	Proposal Note	Connections
9	Juniper Valley Rd/73 Pl	Кеер	
	Juniper Valley Rd/75 St	Removed to improve speed & reliability	
10	75 Pl/65 Dr	Кеер	
11	Furmanville Av/77 St	Кеер	
	Furmanville Av/78 St	Removed to improve speed & reliability	
12	Penelope Av/79 St	Кеер	Q29, Q47
13	Penelope Av/Dry Harbor Rd	Кеер	Q29, Q47
	Penelope Av/83 St	Removed to improve speed & reliability	
14	Penelope Av/84 St	Кеер	Q11, Q52-SBS, Q53-SBS, QM15
15	63 Dr/Woodhaven Blvd	Кеер	Q11, Q52-SBS, Q53-SBS, QM15
	63 Dr/Fichett St	Removed to improve speed & reliability	
16	63 Dr/Haring St	Кеер	
17	63 Dr/Austin St	Кеер	
18	63 Dr/Queens Blvd	Кеер	() R, Q60, Q72, QM10, QM11, QM18, QM40
19	63 Rd/Queens Blvd	Кеер	() (R) , Q60, Q72, QM18
20	63 Rd/98 Pl	Кеер	QM12,QM42
	63 Rd/99 St	Removed to improve speed & reliability	
21	63 Rd/102 St	Кеер	QM12,QM42
22	63 Rd/Yellowstone Blvd	Кеер	Q23, QM10, QM11, QM12, QM40, QM42
23	63 Rd/108 St	Кеер	Q23, QM10, QM11, QM12, QM40, QM42
24	62 Dr/108 St	Кеер	Q23, Q88, Q98, QM10, QM11, QM40

SOUTHBOUND to Maspeth

1	62 Dr/108 St	Кеер	Q23, Q88, Q98, QM10, QM11, QM12, QM40, QM42
2	62 Dr/Yellowstone Blvd	Keep	QM10, QM11, QM40
	62 Dr/102 St	Removed to improve speed & reliability	
3	62 Dr/99 St	Keep	Q88, Q98, QM10, QM11, QM12, QM40, QM42
	62 Dr/98 St	Removed to improve speed & reliability	
4	62 Dr/97 St	Кеер	Q59, Q72, Q88, QM10, QM11, QM12, QM40, QM42
5	Queens Blvd/63 Av	Added at existing bus stop	Q59, Q72, QM10, QM11, QM18, QM40
6	63 Dr/Queens Blvd	Keep	() (R), Q60, Q72, QM10, QM11, QM18, QM40
	63 Dr/Booth St	Removed to improve speed and reliability	

SOUTHBOUND to Maspeth

On	Street/At Street	Proposal Note	Connections
7	63 Dr/Austin St	Кеер	
8	63 Dr/Haring St	Кеер	
	63 Dr/Carlton St	Removed to improve speed & reliability	
9	63 Dr/Woodhaven Blvd	Кеер	Q11, Q52-SBS, Q53-SBS, QM15
	Penelope Av/84 Pl	Removed to improve speed & reliability	
10	Penelope Av/83 Pl	Кеер	Q29
	Penelope Av/82 Pl	Removed to improve speed & reliability	
	Penelope Av/Dry Harbor Rd (northwest corner)	Removed to improve speed & reliability	
11	Penelope Av/Dry Harbor Rd (northeast corner)	New stop location	Q29,Q47
	Penelope Av/80 St	Removed to improve speed & reliability	
12	Penelope Av/78 St	Кеер	Q47
13	Furmanville Av/77 Pl	Кеер	
14	Furmanville Av/75 Pl	Кеер	
15	Juniper Valley Rd/74 St	Кеер	
	Juniper Valley Rd/Pleasantview St	Removed to improve speed & reliability	
16	Juniper Valley Rd/71St	Кеер	
17	69 St/Juniper Valley Rd	Кеер	
	69 St/Metropolitan Av	Removed to improve speed & reliability	
18	Metropolitan Av/69 St	Added at existing bus stop	Q54
19	Metropolitan Av/Metro Mall	Кеер	
20	Metropolitan Av/Mt Olivet Cres	Кеер	
	Metropolitan Av/65 St	Removed to improve speed & reliability	
	Metropolitan Av/62 St	Removed to improve speed & reliability	
21	Metropolitan Av/Fresh Pond Rd	Added at existing bus stop	Q14, Q39, Q58, Q98, QM24, QM25, QM34
	Metropolitan Av/61St	Removed to improve speed & reliability	
	Eliot Av/Fresh Pond Rd	Removed due to new routing	
	Eliot Av/64 St	Removed due to new routing	
	Eliot Av/67 St	Removed due to new routing	
	Eliot Av/69St	Removed due to new routing	
	Eliot Av/69 La	Removed due to new routing	
	Eliot Av/71St	Removed due to new routing	
	Eliot Av/74 St	Removed due to new routing	
	Eliot Av/76 St	Removed due to new routing	
	Eliot Av/77 Pl	Removed due to new routing	
	Eliot Av/78 St	Removed due to new routing	
	Eliot Av/80 St	Removed due to new routing	
	Eliot Av/82 St	Removed due to new routing	

SOUTHBOUND to Maspeth

On Street/At Street	Proposal Note	Connections
Eliot Av/83Rd Pl	Removed due to new routing	
Eliot Av/85 St	Removed due to new routing	
Eliot Av/Woodhaven Blvd	Removed due to new routing	
Woodhaven Bl/Wetherole St	Removed due to new routing	
59 Av/92 St	Removed due to new routing	
59 Av/94 St	Removed due to new routing	
57 Av/Junction Blvd	Removed due to new routing	
98 St/57 Av	Removed due to new routing	
Christie Av/98 St	Removed due to new routing	
99 St/Christie Av	Removed due to new routing	
99 St/55 Av	Removed due to new routing	
99 St/57 Av	Removed due to new routing	
60 Av/99 St	Removed due to new routing	
Otis Av/60 Av	Removed due to new routing	

LOCAL

Q39 Glendale – Long Island City

PROPOSED ROUTE SUMMARY

The Q39 will mostly maintain its existing routing between Long Island City and Glendale. The northern turnaround will be revised to use Jackson Av in both directions, terminating at Queens Plaza.

What's changed since the Proposed Final Plan?

B Minor stop changes in response to public feedback

EXISTING ROUTES

Q39

PROPOSED CONNECTIONS

7 **G N R W**

B13, B20, B24, B38, B57, Q14, Q32, Q38, Q54, Q55, Q58, Q59, Q60, Q63, Q66, Q67, Q69, Q98, Q100, Q101, Q102

AVERAGE STOP SPACING

Existing: 824 ft

Proposed: 1,189 ft

PROPOSED FREQUENCIES* AND HOURS OF OPERATION

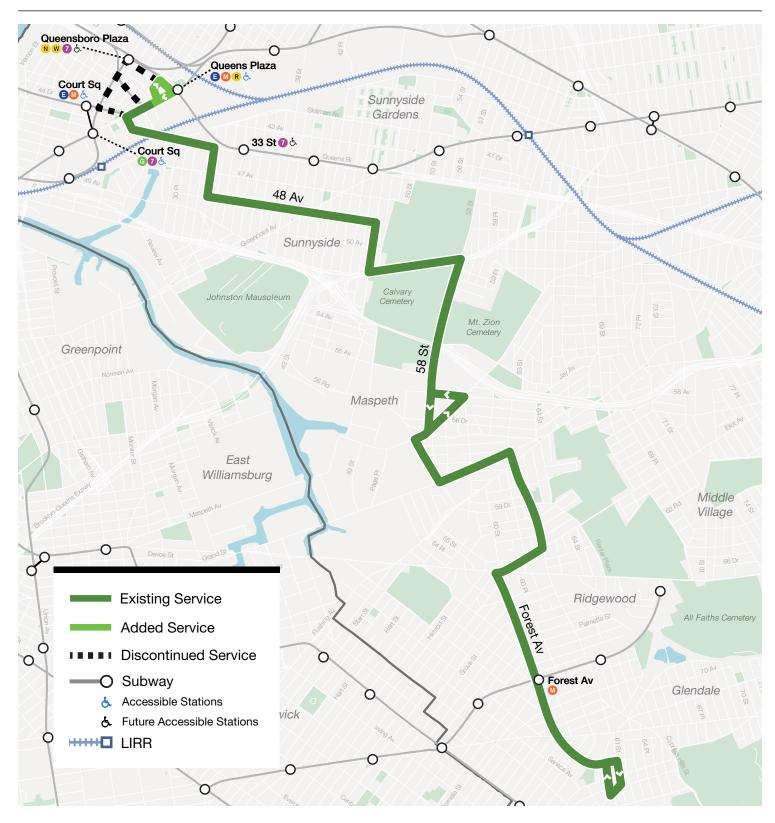
	Service Span	Overnight	Early Morning	AM Peak	Midday	PM Peak	Evening	Late Evening
WEEKDAY		12 am - 4 am	4 am - 6 am	6 am - 9 am	9 am - 3 pm	3 pm - 7 pm	7 pm - 9 pm	9 pm - 12 am
Existing	24 hours	48	24	6	13	9	24	30
Proposed	24 hours	48	24	6	13	9	24	30
SATURDAY								
Existing	24 hours	48	40	30	20	20	30	30
Proposed	24 hours	60	40	30	20	20	30	30
SUNDAY								
Existing	24 hours	48	60	30	30	30	30	30
Proposed	24 hours	48	60	30	30	30	30	30

*Frequencies indicate how often the bus arrives on average in the peak direction in minutes.

no change added service reduced service

LOCAL

Q39 Glendale – Long Island City



Q39 Glendale – Long Island City

EASTBOUND to Glendale

On	Street/At Street	Connections	
	42 Rd/Hunter St	Removed due to new routing	
1	28 St/Queens Plaza S	Added at existing bus stop	 № ♥ ⑦ E Ø R, Q32, Q60, Q63, Q66, Q69, Q100, Q101, Q102
	Jackson Av/43 Av	Removed to improve speed & reliability	
	23 St/43 Av	Removed due to new routing	
	44 Dr/23 St	Removed due to new routing	
	44 Dr/Jackson Av (northwest corner)	Removed due to new routing	
2	44 Dr/Jackson Av (southwest corner)	Newstoplocation	G, Q67, Q101, Q102
3	Thomson Av/Skillman Av	Newstoplocation	
	Thomson Av/30 Pl	Removed to improve speed and reliability	
4	Thomson Av/31Pl	Кеер	Q32,Q60
5	Van Dam St/47 Av	Кеер	
6	48 Av/Van Dam St	Кеер	
	48 Av/33 St	Removed to improve speed & reliability	
	48 Av/35 St	Removed to improve speed & reliability	
7	48 Av/37 St	Кеер	B24
	48 Av/39 St	Removed to improve speed & reliability	
8	48 Av/Greenpoint Av	Кеер	B24
9	48 Av/43 St	Кеер	B24
	48 Av/45 St	Removed to improve speed & reliability	
10	48 Av/47 St	Кеер	B24
11	48 St/50 Av	Кеер	Q67
12	Laurel Hill Blvd/48 St	Кеер	B24,Q67
13	Laurel Hill Blvd/58 St	Кеер	
14	58 St/53 Av	Кеер	
15	58 St/Borden Av	Кеер	
16	58St/55Dr	Кеер	
	58 St/56 Dr	Removed to improve speed & reliability	
17	Rust St/57 Dr	Кеер	
18	Grand Av/Rust St	Кеер	
19	Grand Av/59 St	Кеер	B57
20	61St/Flushing Av	Кеер	B57, Q58, Q59, Q98
	61St/59Av	Removed to improve speed & reliability	
21	Fresh Pond Rd/59 Dr	Added at existing bus stop	Q58
	Fresh Pond Rd/60 Av	Removed to improve speed & reliability	
22	Fresh Pond Rd/Eliot Av	Кеер	Q14, Q38, Q54, Q58, Q67, QM24, QM25, QM34

EASTBOUND to Glendale

On	Street/At Street	Proposal Note	Connections
	Eliot Av/Metropolitan Av	Removed to improve speed & reliability	
23	Forest Av/Harman St	Кеер	Q54
24	Forest Av/Bleecker St	Кеер	
	Forest Av/Grove St	Removed to improve speed & reliability	
25	Forest Av/Gates Av	Кеер	B13
	Forest Av/Woodbine St	Removed to improve speed & reliability	
26	Forest Av/Putnam Av	Кеер	M, B20, Q14, Q58, Q98
27	Forest Av/68 Rd	Кеер	B13, B20, B38, Q14, Q58, Q98
	Forest Av/69 Av	Removed to improve speed & reliability	
28	Forest Av/Myrtle Av	Кеер	Q55
	Forest Av/Stephen St	Removed to improve speed & reliability	
29	Forest Av/Summerfield St	Кеер	B20,Q55
	75 Av/60 Ln	Removed to improve speed & reliability	
30	61St/St Felix Av	Кеер	
	60 Ln/St Felix Av	Removed due to new routing	

WESTBOUND to Long Island City

1	60 Ln/St Felix Av	Кеер	B13
	60 Ln/75 Av	Removed to improve speed & reliability	
2	Forest Av/Summerfield St	Кеер	B20, Q55
3	Forest Av/Myrtle Av	Кеер	B20, Q55
4	Forest Av/69 Av	Кеер	B38,Q55
	Forest Av/68 Rd	Removed to improve speed & reliability	
5	Forest Av/67 Av	Кеер	🚺, B13, B20, Q14, Q58, Q98
	Forest Av/Woodbine St	Removed to improve speed & reliability	
6	Forest Av/Gates Av	Кеер	B13
	Forest Av/Grove St	Removed to improve speed & reliability	
7	Forest Av/Bleecker St	Кеер	Q54
	Forest Av/Harman St	Removed to improve speed & reliability	
8	Metropolitan Av/Forest Av	Added at existing bus stop	
	Eliot Av/60 Pl	Removed to improve speed & reliability	
9	Eliot Av/60 Ln	Кеер	Q14, Q38, Q54, Q67, QM24, QM25, QM34
10	Fresh Pond Rd/60 Rd	Кеер	Q14, QM24, QM25, QM34
11	61St/59Av	Кеер	B57, Q58, Q98
	61St/Flushing Av	Removed to improve speed & reliability	
12	61St/Grand Av	Кеер	B57, Q58, Q59, Q98
	Grand Av/58 Av	Removed to improve speed & reliability	
13	Grand Av/59 St	Кеер	B57
14	Rust St/58 Rd	Кеер	Q59
	Rust St/58 Av	Removed to improve speed & reliability	

WESTBOUND to Long Island City

On	Street/At Street	Proposal Note	Connections
15	Maurice Av/Maspeth Av	Кеер	
16	58 St/55 Dr	Кеер	
17	58 St/Borden Av	Кеер	
18	58 St/53 Av	Кеер	
19	Laurel Hill Blvd/58 St	Кеер	
	Laurel Hill Blvd/58 St	Removed to improve speed & reliability	
20	48 St/Brooklyn-Queens Expwy	Кеер	Q67
	48 St/50 Av	Removed to improve speed & reliability	
21	48 Av/48 St	Кеер	B24
	48 Av/46 St	Removed to improve speed & reliability	
22	48 Av/44 St	Кеер	B24
23	48 Av/Greenpoint Av	Кеер	B24
	48 Av/39 Pl	Removed to improve speed & reliability	
24	48 Av/38 St	Кеер	B24
	48 Av/36 St	Removed to improve speed & reliability	
25	48 Av/34 St	Кеер	
26	48 Av/Van Dam St	Кеер	
27	Van Dam St/47 Av	Кеер	
28	Thomson Av/Van Dam St	Кеер	Q32,Q60
29	Thomson Av/Skillman Av	Кеер	
30	44 Dr/Jackson Av	New stop location	G , Q63, Q67, Q101, Q102
31	42 Rd/Jackson Av	Added at existing bus stop	N W 7 E N R, Q32, Q60, Q63, Q66, Q69, Q100, Q101, Q102
	44 Dr/Hunter St	Removed due to new routing	
	23 St/43 Av	Removed due to new routing	
	23 St/Queens Plaza S	Removed due to new routing	
	Queens Plaza S/24 St	Removed due to new routing	
	28 St/Queens Plaza S	Removed due to new routing	

RUSH

Q40 142nd Street Service between Jamaica and South Ozone Park

PROPOSED ROUTE SUMMARY

The Q40 will maintain its existing routing. The route will have limited-stop Rush service along Lakewood Av and Sutphin Blvd. The Q41 will serve local stops along Lakewood Av and Sutphin Blvd.

What's changed since the Proposed Final Plan?

No changes

EXISTING ROUTES

Q40

PROPOSED CONNECTIONS

BBOC

LIRR

AirTrain JFK

Q1, Q6, Q7, Q8, Q9, Q20, Q24, Q25, Q30, Q31, Q41, Q43, Q44-SBS, Q51, Q54, Q56, Q60, Q65, Q75, Q112

AVERAGE STOP SPACING

Existing: 728 ft

Proposed: 1,074 ft

PROPOSED FREQUENCIES* AND HOURS OF OPERATION

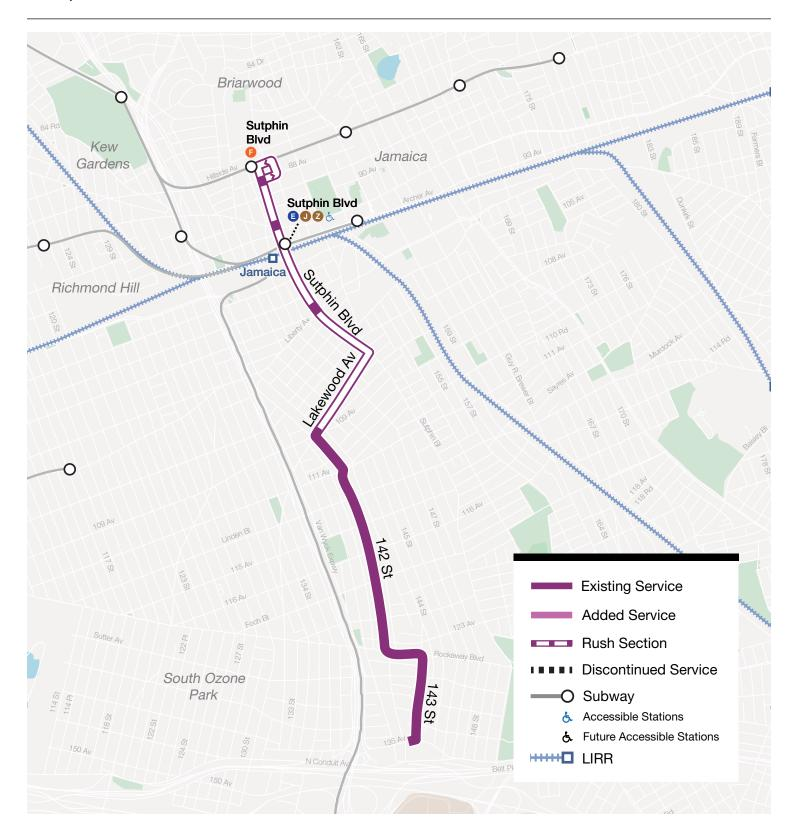
	Service Span	Overnight	Early Morning	AM Peak	Midday	PM Peak	Evening	Late Evening
WEEKDAY		12 am - 4 am	4 am - 6 am	6 am - 9 am	9 am - 3 pm	3 pm - 7 pm	7 pm - 9 pm	9 pm - 12 am
P de la com		40	00	-	40	•		00
Existing	3:50 AM - 2:00 AM	48	20	7	13	8	11	20
Proposed	3:50 AM - 2:00 AM	48	17	7	14	8	11	20
SATURDAY								
Existing	3:50 AM - 2:00 AM	48	60	18	15	15	20	26
Proposed	3:50 AM - 2:00 AM	48	60	18	15	15	20	26
SUNDAY						-	-	-
Existing	3:50 AM - 2:00 AM	48	60	36	20	20	20	26
Proposed	3:50 AM - 2:00 AM	48	60	36	20	20	20	26
-			•••					

*Frequencies indicate how often the bus arrives on average in the peak direction in minutes.

no change added service reduced service

RUSH

Q40 142nd Street Service between Jamaica and South Ozone Park



Q40 142nd Street

NORTHBOUND to Jamaica

On	Street/At Street	Proposal Note	Connections
1	135 Av/142 St	Кеер	
2	143 St/130 Av	Кеер	
	143 St/Sutter Av	Removed to improve speed & reliability	
3	Rockaway Blvd/143 St	Кеер	
4	142 St/Rockaway Blvd	Кеер	Q7
	142 St/120 Av	Removed to improve speed & reliability	
5	142 St/Foch Blvd	Кеер	
6	142 St/116 Av	Кеер	
	142 St/115 Av	Removed to improve speed & reliability	
7	142 St/Linden Blvd	Кеер	Q51, QM21, QM65
8	142 St/111 Av	Кеер	Q51, QM21, QM65
	142 St/Glassboro Av	Removed to improve speed & reliability	
9	142 St/Lakewood Av	Кеер	Q41
	Lakewood Av/Pinegrove St	Removed to provide nonstop "Rush" service	
	Lakewood Av/Princeton St	Removed to provide nonstop "Rush" service	
	Lakewood Av/Liverpool St	Removed to provide nonstop "Rush" service	
	Lakewood Av/Sutphin Blvd	Removed to provide nonstop "Rush" service	
	Sutphin Blvd/Tuskegee Airmen Way	Removed to provide nonstop "Rush" service	
10	Sutphin Blvd/Liberty Av	Кеер	Q8, Q9, Q112
	Sutphin Blvd/95 Av	Removed to provide nonstop "Rush" service	
11	Sutphin Blvd/Archer Av	Кеер	E O O, LIRR, Air Train JFK, Q1, Q6, Q20, Q24, Q25, Q30, Q31, Q43, Q44-SBS, Q54, Q56, Q60, Q65, Q75
	Sutphin Blvd/Jamaica Av	Removed to provide nonstop "Rush" service	
	Sutphin Blvd/89 Av	Removed to provide nonstop "Rush" service	
12	88 Av/Sutphin Blvd	Кеер	[], Q1, Q43, Q44-SBS

EASTBOUND to South Ozone Park

1	Sutphin Blvd/88 Av	Кеер	🕞, Q1, Q43, Q44-SBS
	Sutphin Blvd/88 Av	Removed to improve speed & reliability	
	Sutphin Blvd/89 Av	Removed to provide nonstop "Rush" service	

EASTBOUND to South Ozone Park

On	Street/At Street	Proposal Note	Connections
2	Sutphin Blvd/Jamaica Av	Кеер	E O O, Q6, Q8, Q9, Q20, Q24, Q30, Q31, Q41, Q44-SBS, Q54, Q56, Q60, Q75
	Sutphin Blvd/97 Av	Removed to provide nonstop "Rush" service	
3	Sutphin Blvd/Liberty Av	Кеер	Q8, Q9, Q112
	Sutphin Blvd/Tuskegee Airmen Way	Removed to provide nonstop "Rush" service	
	Lakewood Av/Sutphin Blvd	Removed to provide nonstop "Rush" service	
	Lakewood Av/Liverpool St	Removed to provide nonstop "Rush" service	
	Lakewood Av/Princeton St	Removed to provide nonstop "Rush" service	
4	Lakewood Av/Remington St	Кеер	
	142 St/Glassboro Av	Removed due to new routing	
5	142 St/111 Av	Кеер	Q51, QM21, QM65
6	142 St/Linden Blvd	Кеер	Q51, QM21, QM65
	142 St/115 Av	Removed due to new routing	
7	142 St/116 Av	Кеер	
8	142 St/Foch Blvd	Кеер	
	142 St/120 Av	Removed to improve speed & reliability	
9	142 St/Rockaway Blvd	Кеер	Q7
10	143 St/Rockaway Blvd	Кеер	Q7
	143 St/Sutter Av	Removed to improve speed & reliability	
11	143 St/130 Av	Кеер	
12	143 St/135 Av	Кеер	



041 109th Avenue Service between Jamaica and Howard Beach

PROPOSED ROUTE SUMMARY

The Q41 will be extended along 109 Av and Sutphin Blvd, providing new connections to South Jamaica. Q41 service along 127/128 Sts and Atlantic Av in South Richmond Hill will be discontinued. Alternative service will be provided by the Q8, Q24, new Q41, and Q112.

What's changed since the Proposed Final Plan?

Minor stop balancing **EXISTING ROUTES**

Q41

PROPOSED CONNECTIONS

LIRR

AirTrain JFK

B15, Q1, Q2, Q3, Q4, Q5, Q6, Q7, Q8, Q9, Q10, Q11, Q17, Q20, Q24, Q25, Q30, Q31, Q36, Q37, Q40, Q42, Q43, Q44-SBS, Q51, Q52-SBS, Q53-SBS, Q54, Q56, Q60, Q65, Q75, Q76, Q77, Q80, Q82, Q83, Q84, Q85, Q86, Q87, Q89, Q110, Q111, Q112, Q113, Q114,Q115

AVERAGE STOP SPACING

Existing: 888 ft

Proposed: 1,295 ft

PROPOSED FREQUENCIES* AND HOURS OF OPERATION

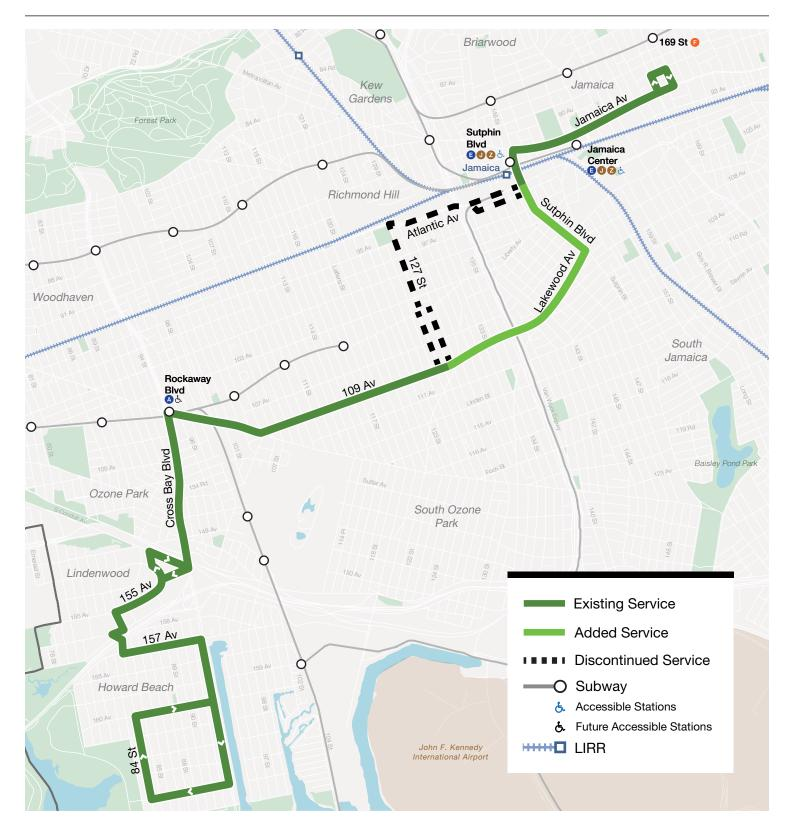
	Service Span	Overnight	Early Morning	AM Peak	Midday	PM Peak	Evening	Late Evening
WEEKDAY		12 am - 4 am	4 am - 6 am	6 am - 9 am	9 am - 3 pm	3 pm - 7 pm	7 pm - 9 pm	9 pm - 12 am
Existing	5:00 AM - 12:55 AM	-	24	8	16	9	17	36
Proposed	4:55 AM - 12:55 AM	-	20	8	16	10	17	30
SATURDAY								
Existing	5:20 AM - 12:55 AM	-	60	18	15	15	24	45
Proposed	5:00 AM - 12:55 AM	-	60	18	15	15	24	45
SUNDAY						-	-	-
Existing	6:15 AM - 12:55 AM	-	60	36	30	30	60	60
Proposed	6:00 AM - 12:55 AM	-	60	36	30	30	60	60

*Frequencies indicate how often the bus arrives on average in the peak direction in minutes.

no change added service reduced service



Q41 109th Avenue Service between Jamaica and Howard Beach



Q41 109th Avenue

NORTHBOUND to Jamaica

On	Street/At Street	Proposal Note	Connections
1	164 Av/92 St	Кеер	Q52-SBS, Q53-SBS, QM16, QM17
	164 Av/89 St	Removed to improve speed & reliability	
2	164 Av/87 St	Кеер	
	164 Av/84 St	Removed to improve speed & reliability	
3	84 St/163 Av	Кеер	
4	84 St/161 Av	Кеер	
	160 Av/84 St	Removed to improve speed & reliability	
5	160 Av/86 St	Кеер	
	160 Av/89 St	Removed to improve speed & reliability	
6	160 Av/92 St	Кеер	QM16,QM17
7	157 Av/Cross Bay Blvd	Кеер	Q52-SBS, Q53-SBS
8	157 Av/89 St	Кеер	
	157 Av/86 St	Removed to improve speed & reliability	
9	157 Av/84 St	Кеер	
	84 St/Shore Pkwy	Removed to improve speed & reliability	
10	84 St/155 Av	Кеер	
	155 Av/86 St	Removed to improve speed & reliability	
11	155 Av/89 St	Кеер	
12	89 St/151 Av	Кеер	
13	Cross Bay Blvd/149 Av	Кеер	B15, Q52-SBS, Q53-SBS
14	Cross Bay Blvd/Pitkin Av	Кеер	Q52-SBS, Q53-SBS
	Cross Bay Blvd/Linden Blvd	Removed to improve speed & reliability	
15	Cross Bay Blvd/Sutter Av	Кеер	Q112
16	Liberty Av/95 St	Кеер	(A), Q7, Q11, Q51, Q52-SBS, Q53-SBS, QM15
	Rockaway Blvd/97 St	Removed to improve speed & reliability	
17	Rockaway Blvd/98 St	Кеер	Q7, Q51, Q112
18	Rockaway Blvd/101St	Кеер	(A),Q112
	Rockaway Blvd/103 St	Removed to improve speed & reliability	
19	109 Av/Rockaway Blvd	Кеер	Q7,Q51
	109 Av/110 St	Removed to improve speed & reliability	
20	109 Av/111 St	Кеер	Q37
	109 Av/113 St	Removed to improve speed & reliability	
21	109 Av/116 St	Кеер	
22	109 Av/Lefferts Blvd	Кеер	Q10, Q80, QM18
	109 Av/121 St	Removed to improve speed & reliability	
23	109 Av/124 St	Кеер	

NORTHBOUND to Jamaica

On	Street/At Street	Proposal Note	Connections
	128 St/109 Av	Removed due to new routing	
	128 St/107 Av	Removed due to new routing	
	128 St/Liberty Av	Removed due to new routing	
	127 St/103 Av	Removed due to new routing	
	127 St/101 Av	Removed due to new routing	
	127 St/97 Av	Removed due to new routing	
	127 St/95 Av	Removed due to new routing	
	Atlantic Av/130 St	Removed due to new routing	
	Atlantic Av/132 St	Removed due to new routing	
	Atlantic Av/134 St	Removed due to new routing	
	95 Av/Cresskill Pl	Removed due to new routing	
	95 Av/Liverpool St	Removed due to new routing	
24	109 Av/130 St	Newstoplocation	
25	109 Av/Van Wyck Expwy W	Newstoplocation	Q9
26	Lakewood Av/Pinegrove St	Added at existing bus stop	Q40
27	Lakewood Av/Liverpool St	Added at existing bus stop	Q60
28	Sutphin Blvd/Tuskegee Airmmen Wy	Added at existing bus stop	Q40, Q112
29	Sutphin Blvd/Liberty Av	Added at existing bus stop	Q6, Q40, Q41, Q60, Q112
30	Sutphin Blvd/95 Av	Added at existing bus stop	AirTrain JFK, Q9, Q24, Q25, Q65
31	Sutphin Blvd/Archer Av	Кеер	 Q, LIRR, Air Train JFK, Q1, Q6, Q20, Q24, Q25, Q30, Q31, Q43, Q44-SBS, Q54, Q56, Q60, Q65, Q75
	Jamaica Av/148 St	Removed to improve speed & reliability	
32	Jamaica Av/150 St	Added at existing bus stop	Q6, Q8, Q9, Q20, Q24, Q25, Q30, Q31, Q42, Q44-SBS, Q54, Q65, Q75, Q83, Q84, Q112, Q115
	Jamaica Av/153 St	Removed to improve speed & reliability	
33	Jamaica Av/Parsons Blvd	Added at existing bus stop	 Q2, Q4, Q5, Q6, Q8, Q9, Q20, Q25, Q30, Q31, Q42, Q65, Q75, Q85, Q86, Q87, Q89, Q110, Q111, Q112, Q113, Q114, Q115
	Jamaica Av/162 St	Removed to improve speed & reliability	
34	Jamaica Av/165 St	Кеер	Q4, Q5, Q9, Q17, Q20, Q30, Q31, Q42, Q44-SBS, Q54, Q56, Q75, Q83, Q84, Q85, Q86, Q87, Q89, Q110
	168 St/Jamaica Av	Removed to improve speed & reliability	
35	168 St/Terminal S	New stop location	Q2, Q3, Q17, Q30, Q31, Q36, Q75, Q76, Q77, Q82, Q110
	165 St Terminal/MTA Bus Stand	Removed due to new routing	

Queens Bus Network Redesign

SOUTHBOUND to Howard Beach

On	Street/At Street	Proposal Note	Connections
	165 St Terminal/Q41 Stand	Removed due to new routing	
1	169 St/Terminal S	New stop location	Q2, Q3, Q17, Q30, Q31, Q36, Q54, Q56, Q75, Q76, Q77, Q82, Q110
2	Jamaica Av/164 St	Кеер	Q4, Q5, Q9, Q17, Q20, Q30, Q31, Q42, Q54, Q56, Q75, Q83, Q84, Q85, Q86, Q87, Q89, Q110
	Jamaica Av/162 St	Removed to improve speed & reliability	
3	Jamaica Av/160 St	Кеер	 Q2, Q4, Q5, Q6, Q9, Q20, Q25, Q30, Q31, Q42, Q54, Q56, Q65, Q75, Q85, Q86, Q87, Q89, Q110, Q111, Q112, Q113, Q114, Q115
4	Jamaica Av/150 St	Кеер	Q6, Q8, Q9, Q20, Q24, Q25, Q30, Q42, Q44-SBS, Q65, Q75, Q83, Q84, Q112, Q115
5	Sutphin Blvd/Archer Av	Кеер	 LIRR, Air Train JFK, Q1, Q6, Q9, Q20, Q24, Q25, Q30, Q31, Q40, Q43, Q44-SBS, Q54, Q56, Q60, Q65, Q75
	94 Av/143 St	Removed due to new routing	
	Atlantic Av/Van Wyck Expwy W	Removed due to new routing	
	Atlantic Av/133 St	Removed due to new routing	
	Atlantic Av/130 St	Removed due to new routing	
	127 St/95 Av	Removed due to new routing	
	127 St/101 Av	Removed due to new routing	
	127 St/103 Av	Removed due to new routing	
	127 St/Liberty Av	Removed due to new routing	
	127 St/107 Av	Removed due to new routing	
	127 St/109 Av	Removed due to new routing	
6	Sutphin Blvd/97 Av	Added at existing bus stop	Q24, Q25, Q40, Q65, Q112
7	Sutphin Blvd/Liberty Av	Added at existing bus stop	Q8, Q9, Q112
8	Sutphin Blvd/Tuskegee Airmen Wy	Added at existing bus stop	Q112
9	Lakewood Av/Liverpool St	Added at existing bus stop	
10	Lakewood Av/Remington St	Added at existing bus stop	
11	109 Av/Van Wyck Expwy E	New stop location	Q9
12	109 Av/129 St	Newstoplocation	
13	109 Av/124 St	Кеер	
	109 Av/121 St	Removed to improve speed & reliability	
14	109 Av/Lefferts Blvd	Кеер	Q10, Q80, QM18
15	109 Av/116 St	Кеер	
	109 Av/113 St	Removed to improve speed & reliability	

SOUTHBOUND to Howard Beach

On	Street/At Street	Proposal Note	Connections
16	109 Av/111 St	Кеер	Q37
	109 Av/108 St	Removed to improve speed & reliability	
17	109 Av/Rockaway Blvd	Кеер	Q7,Q51
18	Rockaway Blvd/102 St	Кеер	(A),Q112
19	Rockaway Blvd/Liberty Av	Кеер	(A), Q11, Q52-SBS, Q53-SBS, Q112, QM15
20	Cross Bay Blvd/Liberty Av	Кеер	(A), Q7, Q11, Q51, Q52-SBS, Q53-SBS, QM15
21	Cross Bay Blvd/Sutter Av	Кеер	Q112
	Cross Bay Blvd/Doxsey Pl	Removed to improve speed & reliability	
22	Cross Bay Blvd/Pitkin Av	Кеер	Q52-SBS, Q53-SBS
23	Cross Bay Blvd/149 Av	Кеер	B15, Q52-SBS, Q53-SBS
	153 Av/151 Av	Removed to improve speed & reliability	
24	155 Av/89 St	Кеер	
	155 Av/86 St	Removed to improve speed & reliability	
25	84 St/155 Av	Кеер	
	84 St/Shore Pkwy	Removed to improve speed & reliability	
26	84 St/157 Av	Кеер	
	157 Av/87 St	Removed to improve speed & reliability	
27	157 Av/89 St	Кеер	
28	157 Av/Cross Bay Blvd	Кеер	Q52-SBS, Q53-SBS
29	Cross Bay Blvd/159 Av	Кеер	
30	Cross Bay Blvd/161 Av	Кеер	
31	Cross Bay Blvd/163 Av	Кеер	Q52-SBS, Q53-SBS
32	164 Av/92 St	Кеер	Q52-SBS, Q53-SBS, QM16, QM17
	164 Av/89 St	Removed due to new routing	
	164 Av/87 St	Removed due to new routing	
	164 Av/84 St	Removed due to new routing	
	84 St/163 Av	Removed due to new routing	
	84 St/161 Av	Removed due to new routing	
	160 Av/84 St	Removed due to new routing	
	160 Av/86 St	Removed due to new routing	
	160 Av/89 St	Removed due to new routing	
	160 Av/92 St	Removed due to new routing	

LOCAL

Q42 Addisleigh Park – Jamaica

PROPOSED ROUTE SUMMARY

The Q42 will maintain its existing routing between Addisleigh Park and Jamaica.

What's changed since the Proposed Final Plan?

⊜

Minor stop changes in response to public feedback

EXISTING ROUTES

Q42

PROPOSED CONNECTIONS

Q4, Q5, Q6, Q8, Q9, Q20, Q24, Q25, Q30, Q31, Q41, Q44-SBS, Q54, Q56, Q65, Q75, Q83, Q84, Q85, Q86, Q87, Q89, Q110, Q111, Q112, Q113, Q114, Q115

AVERAGE STOP SPACING

Existing: 732 ft

Proposed: 1,031 ft

PROPOSED FREQUENCIES* AND HOURS OF OPERATION

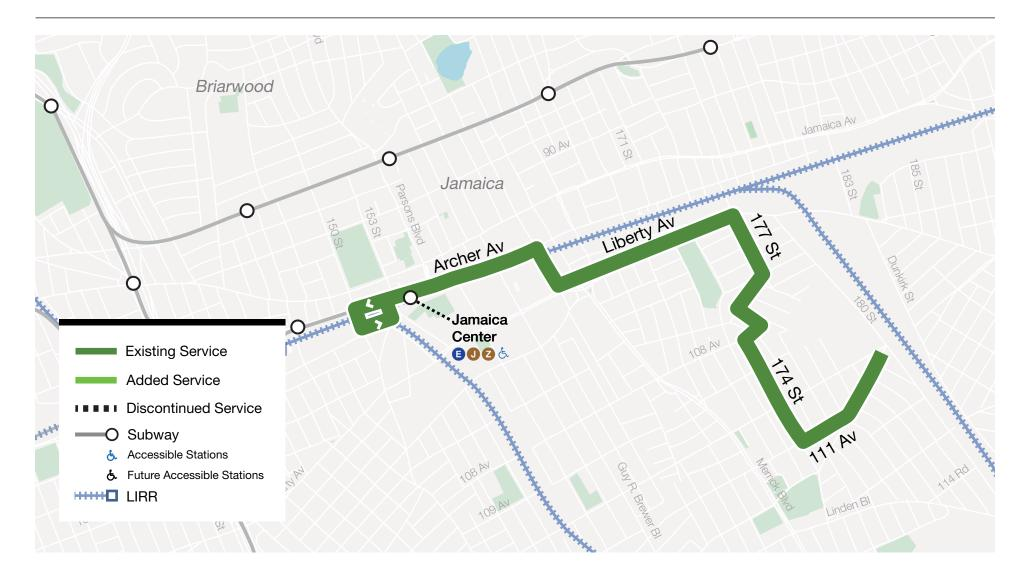
	Service Span	Overnight	Early Morning	AM Peak	Midday	PM Peak	Evening	Late Evening
WEEKDAY		12 am - 4 am	4 am - 6 am	6 am - 9 am	9 am - 3 pm	3 pm - 7 pm	7 pm - 9 pm	9 pm - 12 am
Existing	5:20 AM - 8:00 PM	-	30	12	28	20	30	-
Proposed	5:20 AM - 8:00 PM	-	30	11	28	18	30	-
SATURDAY								
Existing	-	-	-	-	-	-	-	-
Proposed	-	-	-	-	-	-	-	-
SUNDAY								
Existing	-	-	-	-	-	-	-	-
Proposed	-	-	-	-	-	-	-	-

 $\ensuremath{^*}\xspace$ Frequencies indicate how often the bus arrives on average in the peak direction in minutes.

no change added service reduced service



Q42 Addisleigh Park – Jamaica



Q42 Addisleigh Park – Jamaica

EASTBOUND to Addisleigh Park

On	Street/At Street	Proposal Note	Connections
	Archer Av/153 St	Removed due to new routing	
1	Jamaica Center/Bay E	Кеер	 Q2, Q4, Q6, Q8, Q9, Q20, Q24, Q25, Q30, Q31, Q41, Q44- SBS, Q56, Q65, Q75, Q83, Q85, Q89, Q112, Q115
2	Archer Av/160 St	Added at existing bus stop	Q4, Q5, Q6, Q8, Q9, Q20, Q25, Q30, Q31, Q41, Q54, Q56, Q65, Q75, Q85, Q86, Q87, Q89, Q110, Q111, Q112, Q115
3	Archer Av/165 St	Кеер	Q4, Q5, Q6, Q8, Q20, Q30, Q31, Q41, Q44-SBS, Q54, Q56, Q75, Q84, Q85, Q86, Q87, Q89, Q110, Q112, Q115
4	Liberty Av/168 Pl	Кеер	Q5
5	Liberty Av/170 St	Кеер	Q5, QM64
6	Liberty Av/173 St	Кеер	QM64
7	Liberty Av/177 St	Кеер	
	177 St/104 Av	Removed to improve speed & reliability	
8	177 St/106 Av	Кеер	
	Polhemas Av/Watson Pl	Removed to improve speed & reliability	
9	Fern PI/Rex Rd	Кеер	
	174 St/108 Av	Removed to improve speed & reliability	
10	174 St/109 Av	Кеер	
11	174 St/110 Av	Кеер	
	174 St/111 Av	Removed to improve speed & reliability	
12	111 Av/175 St	Кеер	
	111 Av/177 St	Removed to improve speed & reliability	
13	Sayres Av/178 St	Кеер	
	Sayres Av/179 St	Removed to improve speed & reliability	
	Sayres Av/180 St	Removed to improve speed & reliability	
14	Sayres Av/179 Pl	Added at existing bus stop	

1	Sayres Av/179 Pl	Кеер	
	Sayres Av/178 Pl	Removed to improve speed & reliability	
2	Sayres Av/178 St	Кеер	
	111 Av/177 St	Removed to improve speed & reliability	
3	111 Av/175 St	Кеер	
4	174 St/110 Av	Кеер	
5	174 St/109 Av	Кеер	

On	Street/At Street	Proposal Note	Connections
	174 St/108 Av	Removed to improve speed & reliability	
6	Rex Rd/Fern Pl	Кеер	
	Fern PI/Polhemas Av	Removed to improve speed & reliability	
7	106 Av/177 St	Кеер	
	177 St/104 Av	Removed to improve speed & reliability	
8	177 St/Liberty Av	Кеер	Q83, QM64
9	Liberty Av/172 St	Кеер	
10	Liberty Av/170 St	Кеер	QM64
11	Liberty Av/Merrick Blvd	Кеер	Q4, Q5, Q83, Q84, Q85, Q86, Q87, Q89, QM64
12	Archer Av/165 St	Кеер	Q4, Q5, Q6, Q8, Q20, Q30, Q31, Q41, Q44-SBS, Q54, Q56, Q75, Q84, Q85, Q86, Q87, Q89, Q110, Q112, Q115
	Archer Av/Parsons Blvd	Removed to improve speed & reliability	
13	Archer Av/153 St	Кеер	 Q2, Q4, Q5, Q6, Q8, Q9, Q20, Q30, Q31, Q41, Q44-SBS, Q56, Q75, Q85, Q86, Q87, Q89, Q111, Q112, Q113, Q114, Q115

RUSH

Q43 Floral Park – Jamaica

PROPOSED ROUTE SUMMARY

The Q43 will maintain its existing routing between Floral Park and Jamaica. The route will have limited-stop Rush service on Hillside Av west of Braddock Av. The Q1, Q3, and Q76 will serve local stops on Hillside Av west of Braddock Av.

What's changed since the Proposed Final Plan?

€

Minor stop changes in response to public feedback

EXISTING ROUTES

Q43

PROPOSED CONNECTIONS

300

LIRR

AirTrain JFK

Q1, Q2, Q3, Q6, Q8, Q9, Q17, Q20, Q24, Q25, Q27, Q30, Q31, Q36, Q40, Q41, Q44-SBS, Q54, Q56, Q60, Q65, Q75, Q76, Q77, Q82, Q83, Q88, Q110, Q111, Q112, Q113, Q114, Q115

AVERAGE STOP SPACING

Existing:777 ft

Proposed: 1,062 ft

PROPOSED FREQUENCIES* AND HOURS OF OPERATION

	Service Span	Overnight	Early Morning	AM Peak	Midday	PM Peak	Evening	Late Evening
WEEKDAY		12 am - 4 am	4 am - 6 am	6 am - 9 am	9 am - 3 pm	3 pm - 7 pm	7 pm - 9 pm	9 pm - 12 am
Existing	24 hours	34	12	4	7	5	7	13
Proposed	24 hours	40	13	4	8	6	9	16
SATURDAY								
Existing	24 hours	34	20	10	9	10	12	18
Proposed	24 hours	34	24	13	12	12	15	23
SUNDAY								
Existing	24 hours	34	30	15	13	15	15	23
Proposed	24 hours	40	24	15	15	15	15	23

*Frequencies indicate how often the bus arrives on average in the peak direction in minutes.

no change added service reduced service

RUSH

Q43 Floral Park – Jamaica



Q43 Floral Park – Jamaica

EASTBOUND to Floral Park

On	Street/At Street	Proposal Note	Connections
1	Archer Av/Sutphin Blvd	Кеер	 LIRR, AirTrain JFK, Q1, Q6, Q8, Q9, Q20, Q24, Q25, Q40, Q41, Q44-SBS, Q54, Q56, Q60, Q65
2	Sutphin Blvd/Jamaica Av	Кеер	Contemporary Co
	Sutphin Blvd/89 Av	Removed to provide nonstop "Rush" service	
3	Sutphin Blvd/Hillside Av	Кеер	[], Q40, Q44-SBS
	Hillside Av/150 St	Removed to provide nonstop "Rush" service	
4	Hillside Av/Parsons Blvd	Кеер	Q1, Q24, Q25, Q65, Q83, Q110, Q111, Q112, Q113, Q114, Q115
	Hillside Av/161St	Removed to provide nonstop "Rush" service	
5	Hillside Av/163 St	Кеер	Q65, QM68
	Hillside Av/165 St	Removed to provide nonstop "Rush" service	
6	Hillside Av/168 St	Кеер	 G. Q1, Q2, Q3, Q17, Q30, Q31, Q36, Q75, Q76, Q77, Q82, QM68
	Hillside Av/171 St	Removed to provide nonstop "Rush" service	
	Hillside Av/175 St	Removed to provide nonstop "Rush" service	
7	Hillside Av/180 St	Кеер	[], Q1, Q2, Q3, Q17, Q36, Q76, Q77, Q82
	Hillside Av/182 Pl	Removed to provide nonstop "Rush" service	
	Hillside Av/184 St	Removed to provide nonstop "Rush" service	
	Hillside Av/187 St	Removed to provide nonstop "Rush" service	
8	Hillside Av/189 St	Кеер	Q2, Q3, Q17, Q76, Q77, Q82, QM68
	Hillside Av/191 St	Removed to provide nonstop "Rush" service	
	Hillside Av/193 St	Removed to provide nonstop "Rush" service	

EASTBOUND to Floral Park

On	Street/At Street	Proposal Note	Connections
	Hillside Av/195 Pl	Removed to provide nonstop "Rush" service	
	Hillside Av/199 St	Removed to provide nonstop "Rush" service	
	Hillside Av/202 St	Removed to provide nonstop "Rush" service	
9	Hillside Av/Francis Lewis Blvd	Кеер	Q1, Q36, Q76
	Hillside Av/207 St	Removed to provide nonstop "Rush" service	
	Hillside Av/210 St	Removed to provide nonstop "Rush" service	
10	Hillside Av/212 St	Кеер	
	Hillside Av/214 St	Removed to provide nonstop "Rush" service	
	Hillside Av/215 Pl	Removed to provide nonstop "Rush" service	
	Hillside Av/218 St	Removed to provide nonstop "Rush" service	
11	Hillside Av/Springfield Blvd	Кеер	Q27,Q88
12	Hillside Av/88 Av	Кеер	Q1
13	Hillside Av/231St	Кеер	
14	Hillside Av/Winchester Blvd	Кеер	
	Hillside Av/Range St	Removed to improve speed & reliability	
15	Hillside Av/235 Ct	Кеер	
16	Hillside Av/239 St	Кеер	
	Hillside Av/241St	Removed to improve speed & reliability	
	Hillside Av/Cross Island Pkwy	Removed to improve speed & reliability	
17	Hillside Av/Commonwealth Blvd	Кеер	
	Hillside Av/247 St	Removed to improve speed & reliability	
18	Hillside Av/250 St	New stop location	
	Hillside Av/251St	Removed to improve speed & reliability	
19	Hillside Av/Little Neck Pkwy	Кеер	Q36
20	Hillside Av/256 St	Кеер	Q36, QM68
	Hillside Av/259 St	Removed to improve speed & reliability	
21	Hillside Av/261St	Кеер	
22	Hillside Av/264 St	Кеер	QM68
23	Hillside Av/267 St	Кеер	

1	Hillside Av/268 St	Кеер	QM68
	Hillside Av/266 St	Removed to improve speed & reliability	
2	Hillside Av/264 St	Кеер	QM68

On	Street/At Street	Proposal Note	Connections
3	Hillside Av/261St	Кеер	
4	Hillside Av/258 St	Кеер	
5	Hillside Av/Little Neck Pkwy	Кеер	Q36
	Hillside Av/251St	Removed to improve speed & reliability	
6	Hillside Av/249 St	New stop location	
	Hillside Av/247 St	Removed to improve speed & reliability	
7	Hillside Av/Commonwealth Blvd	Кеер	
	Hillside Av/243 St	Removed to improve speed & reliability	
8	Hillside Av/240 St	Кеер	
9	Hillside Av/235 Ct	Кеер	
	Hillside Av/Range St	Removed to improve speed & reliability	
10	Hillside Av/Winchester Blvd	Кеер	
11	Hillside Av/231St	Кеер	
	Hillside Av/229 St	Removed to improve speed & reliability	
12	Hillside Av/Manor Rd	Кеер	Q1, Q27, Q36, Q88, QM68
13	Hillside Av/Springfield Blvd	Кеер	Q27,Q88
	Hillside Av/218 St	Removed to provide nonstop "Rush" service	
	Hillside Av/215 Pl	Removed to provide nonstop "Rush" service	
	Hillside Av/214 St	Removed to provide nonstop "Rush" service	
14	Hillside Av/212 St	Кеер	Q82,QM68
	Hillside Av/211St	Removed to provide nonstop "Rush" service	
	Hillside Av/209 St	Removed to provide nonstop "Rush" service	
15	Hillside Av/205St	Кеер	Q1, Q36, Q76, Q77, Q82, QM68
	Hillside Av/202 St	Removed to provide nonstop "Rush" service	
	Hillside Av/198 St	Removed to provide nonstop "Rush" service	
	Hillside Av/197 St	Removed to provide nonstop "Rush" service	
	Hillside Av/193 St	Removed to provide nonstop "Rush" service	
	Hillside Av/191St	Removed to provide nonstop "Rush" service	
16	Hillside Av/188 St	Кеер	Q2, Q3, Q17, QM68
	Hillside Av/Chelsea St	Removed to provide nonstop "Rush" service	
	Hillside Av/Dalny Rd	Removed to provide nonstop "Rush" service	

On	Street/At Street	Proposal Note	Connections
	Hillside Av/Avon St	Removed to provide nonstop "Rush" service	
17	Hillside Av/179 Pl	Кеер	(, Q1, Q2, Q3, Q17, Q36, Q76, Q77, Q82, QM68
	Hillside Av/Edgerton Blvd	Removed to provide nonstop "Rush" service	
	Hillside Av/172 St	Removed to provide nonstop "Rush" service	
18	Hillside Av/169 St	Кеер	6, Q2, Q3, Q36, Q76, Q77, Q82
	Hillside Av/166 St	Removed to provide nonstop "Rush" service	
19	Hillside Av/164 St	Кеер	Q65, QM68
	Hillside Av/162 St	Removed to provide nonstop "Rush" service	
20	Hillside Av/Parsons Blvd	Кеер	(3 , Q24, Q25, Q65, Q83, Q110, Q111, Q112, Q113, Q114, Q115
	Hillside Av/150 St	Removed to provide nonstop "Rush" service	
21	Sutphin Blvd/Hillside Av	Кеер	[], Q40, Q44-SBS
	Sutphin Blvd/89 Av	Removed to provide nonstop "Rush" service	
22	Sutphin Blvd/Jamaica Av	Кеер	E O Z, Q6, Q8, Q9, Q20, Q24, Q30, Q31, Q41, Q44-SBS, Q54, Q56, Q60, Q75
	Archer Av/Sutphin Blvd	Removed to provide nonstop "Rush" service	

SELECT BUS SERVICE

Q44 Bronx Zoo – Jamaica

PROPOSED ROUTE SUMMARY

The Q44 will maintain its existing routing between the Bronx Zoo and Jamaica.

What's changed since the Proposed Final Plan?

No changes

EXISTING ROUTES

Q44

PROPOSED CONNECTIONS

2567502

LIRR

AirTrain JFK

Bx4, Bx4A, Bx5, Bx9, Bx11, Bx21, Bx22, Bx36, Bx39, Bx40, Bx42, Q1, Q4, Q5, Q6, Q8, Q9, Q12, Q13, Q15, Q16, Q17, Q19, Q20, Q24, Q25, Q26, Q27, Q28, Q30, Q31, Q40, Q41, Q42, Q43, Q45, Q46, Q48, Q50, Q54, Q56, Q58, Q60, Q61, Q63, Q64, Q65, Q66, Q74, Q75, Q76, Q83, Q84, Q85, Q86, Q87, Q88, Q89, Q90, Q98, Q110, Q112, Q115

AVERAGE STOP SPACING

Existing: 1,935 ft

Proposed: 1,935 ft

PROPOSED FREQUENCIES* AND HOURS OF OPERATION

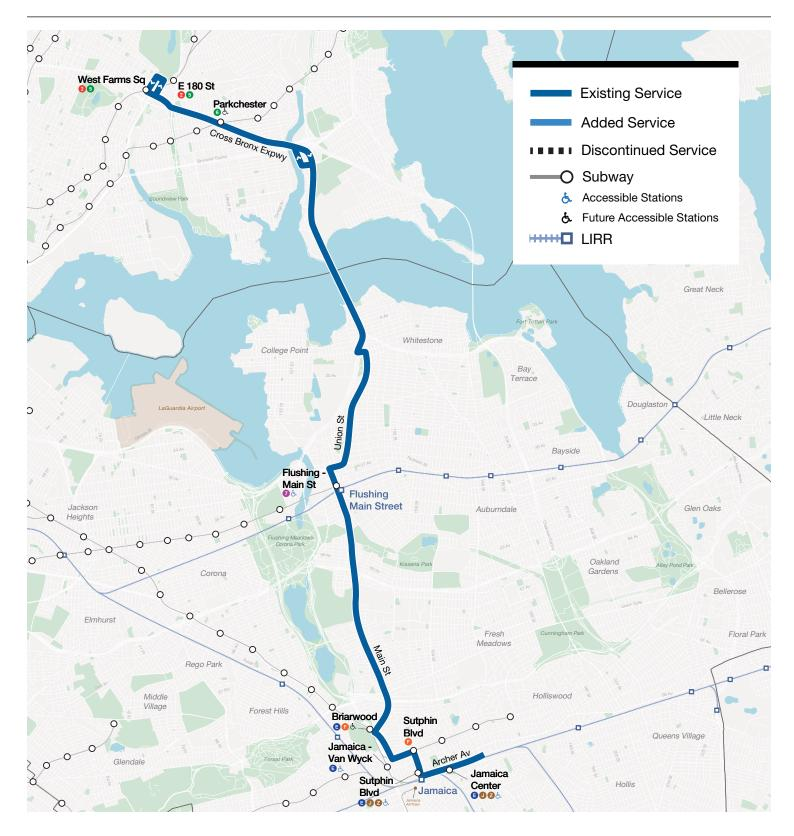
	Service Span	Overnight	Early Morning	AM Peak	Midday	PM Peak	Evening	Late Evening
WEEKDAY		12 am - 4 am	4 am - 6 am	6 am - 9 am	9 am - 3 pm	3 pm - 7 pm	7 pm - 9 pm	9 pm - 12 am
F 1.11.	041	45	•	-	-	-	-	40
Existing	24 hours	15	6	5	7	7	7	10
Proposed	24 hours	15	6	5	7	7	7	10
SATURDAY								
Existing	24 hours	18	10	8	8	8	9	11
Proposed	24 hours	18	10	8	8	8	9	11
SUNDAY						-	-	
Existing	24 hours	18	13	9	8	8	9	10
Proposed	24 hours	13	13	9	8	8	9	10
-								

*Frequencies indicate how often the bus arrives on average in the peak direction in minutes.

no change added service reduced service

SELECT BUS SERVICE

Q44 Bronx Zoo – Jamaica



Q44 Bronx Zoo – Jamaica

NORTHBOUND to Bronx Zoo

On	Street/At Street	Proposal Note	Connections
1	Merrick Blvd/Archer Av	Кеер	Q4, Q5, Q6, Q8, Q17, Q30, Q31, Q41, Q42, Q54, Q56, Q75, Q83, Q84, Q85, Q86, Q87, Q89, Q110
2	Archer Av/153 St	Кеер	 Q2, Q4, Q6, Q8, Q9, Q24, Q25, Q30, Q31, Q41, Q42, Q56, Q65, Q75, Q83, Q84, Q85, Q89, Q112, Q115
3	Archer Av/Sutphin Blvd	Кеер	 Q, LIRR, AirTrain JFK, Q1, Q6, Q8, Q9, Q24, Q25, Q30, Q31, Q40, Q41, Q43, Q54, Q56, Q60, Q65, Q75
4	Sutphin Blvd/Jamaica Av	Кеер	 Q, Q6, Q8, Q9, Q20, Q24, Q30, Q31, Q40, Q41, Q54, Q56, Q60, Q75
5	Sutphin Blvd/Hillside Av	Кеер	() , Q1, Q40, Q43
6	Main St/Manton St	Кеер	(E) (P), Q60, QM21, QM65, QM68
7	Main St/Union Tpke	Кеер	Q45, Q46, Q48, QM1, QM5, QM7, QM8, QM31, QM35, Q44
8	Main St/73 Av	Кеер	
9	Main St/Jewel Av	Кеер	Q64, Q74, QM4, QM44
10	Main St/Melbourne Av	Keep	
11	Main St/146 St	Кеер	Q88
12	Main St/60 Av	Keep	Q88
13	Main St/Booth Memorial Av	Кеер	Q20
14	Main St/Elder Av	Keep	
15	Main St/Kissena Blvd	Кеер	 LIRR, Q12, Q17, Q19, Q25, Q26, Q27, Q50, Q58, Q61, Q63, Q65, Q66, Q90, Q98
16	Main St/38 Av	Кеер	 Q12, Q13, Q15, Q16, Q17, Q19, Q25, Q26, Q27, Q28, Q50, Q61, Q63, Q65, Q66, Q90
17	Union St/35 Av	Кеер	Q12,Q28
18	Union St/Bayside Av	Кеер	
19	Union St/26 Av	Кеер	Q61, QM2, QM20, QM32
20	Parsons Blvd/20 Av	Кеер	Q50, QM2, QM32
21	Parsons Blvd/14 Av	Кеер	Q50, Q76, QM2, QM32
22	Lafayette Av/Hutchinson River Pkwy	Кеер	
23	Brush Av/Bruckner Blvd	Кеер	
24	Cross Bronx Expwy/Zerega Av	Кеер	Bx5

NORTHBOUND to Bronx Zoo

On	Street/At Street	Proposal Note	Connections
25	Cross Bronx Expwy/Haviland Av	Кеер	Bx22
26	Cross Bronx Expwy/Newbold Av	Кеер	Bx4
27	Hugh J Grant Circle/Cross Bronx Expwy	Кеер	6, Bx11, Bx36, Bx39
28	Cross Bronx Expwy/Taylor Av	Кеер	Bx11
29	Cross Bronx Expwy/Commonwealth Av	Кеер	Bx11
30	Devoe Av/Wyatt Av	Кеер	2 5, Bx9, Bx21, Bx36
31	E 180 St/Devoe Av	Кеер	Bx9, Bx40, Bx42

SOUTHBOUND to Jamaica

1	Boston Rd/E 180 St	Кеер	Bx40, Bx42
2	East Tremont Av/E 177 St	Кеер	2 5 , Bx9, Bx21, Bx36
3	Cross Bronx Expwy/Rosedale Av	Кеер	Bx11
4	Cross Bronx Expwy/Beach Av	Кеер	
5	Westchester Av/Hugh J Grant Circle	Кеер	6), Bx4, Bx4A, Bx11, Bx36, Bx39
6	Cross Bronx Expwy/Pugsley Av	Кеер	Bx4
7	Cross Bronx Expwy/Castle Hill Av	Кеер	Bx22
8	Bruckner Blvd/Brush Av	Кеер	Q50
9	Hutchinson River Pkwy/Lafayette Av	Кеер	
10	Parsons Blvd/14 Av	Кеер	Q50, Q76, QM2, QM32
11	Parsons Blvd/20 Av	Кеер	Q50, QM2, QM32
12	Union St/26 Av	Кеер	QM2, QM32
13	Union St/31Rd	Кеер	Q16
14	Union St/35 Av	Кеер	Q12, Q28
15	Main St/39 Av	Кеер	7, Q13, Q15, Q16, Q17, Q25, Q26, Q27, Q28, Q50, Q61, Q65, Q90
16	Main St/41Av	Кеер	7, LIRR, Q17, Q19, Q25, Q26, Q27, Q58, Q63, Q65, Q66, Q90, Q98
17	Main St/Elder Av	Кеер	
18	Main St/Booth Memorial Av	Кеер	
19	Main St/Horace Harding Expwy N	Кеер	Q88
20	Main St/63 Av	Кеер	
21	Main St/Melbourne Av	Кеер	
22	Main St/Jewel Av	Кеер	Q64, Q74, QM4, QM44
23	Main St/75 Av	Кеер	
24	Main St/Union Tpke	Кеер	Q45, Q46, Q48, QM1, QM5, QM7, QM8, QM31, QM35
25	Main St/139 St	Кеер	Q60, QM21, QM65, QM68

SOUTHBOUND to Jamaica

On	Street/At Street	Proposal Note	Connections
26	Queens Blvd/Main St	Кеер	🕒 🕞, QM21, QM65
27	Sutphin BI/Hillside Av	Кеер	() ,Q40
28	Sutphin BI/Jamaica Av	Кеер	Contraction (Contraction)
29	Archer Av/Sutphin Blvd	Кеер	 Q, LIRR, AirTrain JFK, Q1, Q6, Q8, Q9, Q25, Q30, Q31, Q40, Q41, Q43, Q54, Q56, Q60, Q65, Q75
30	Archer Av/158St	Кеер	 Q, Q4, Q5, Q6, Q8, Q9, Q24, Q25, Q41, Q42, Q54, Q56, Q65, Q83, Q84, Q85, Q86, Q87, Q110, Q112, Q115
31	Archer Av/Merrick Blvd	Кеер	Q4, Q5, Q30, Q31, Q42, Q54, Q56, Q75, Q83, Q84, Q85, Q86, Q87, Q89, Q110



Q45 Union Turnpike Service between Fresh Meadows and Kew Gardens

PROPOSED ROUTE SUMMARY

The new Q45 will provide all-day frequent service along Union Tpke and create a new direct connection between 188 St and Kew Gardens.

What's changed since the Proposed Final Plan?

No changes

EXISTING ROUTES

Q46

PROPOSED CONNECTIONS

88

Q10, Q17, Q20, Q25, Q30, Q31, Q37, Q44-SBS, Q46, Q48, Q60, Q65, Q74, Q75, Q80, Q88

AVERAGE STOP SPACING

Existing: N/A

Proposed: 1,451 ft

PROPOSED FREQUENCIES* AND HOURS OF OPERATION

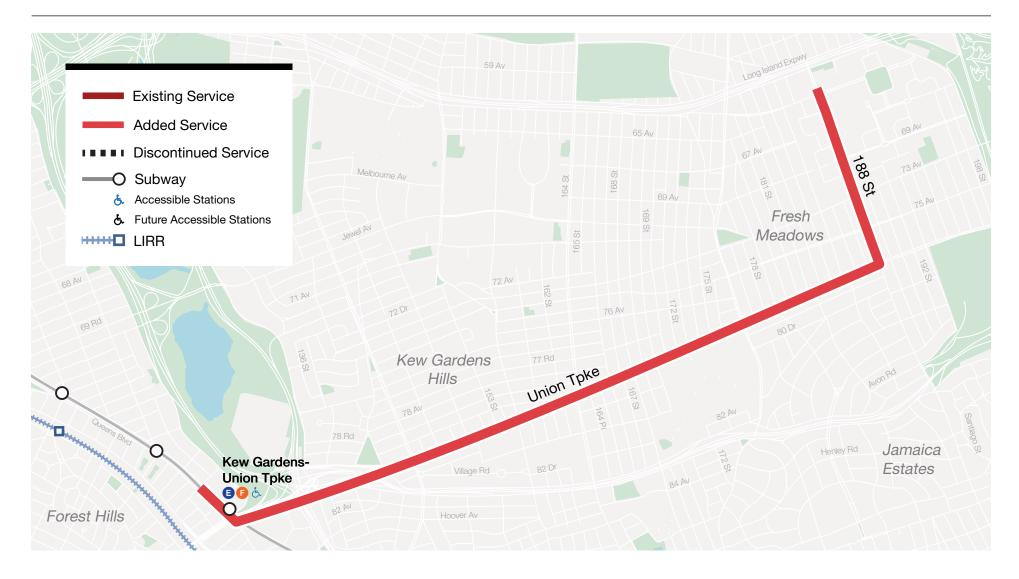
	Service Span	Overnight	Early Morning	AM Peak	Midday	PM Peak	Evening	Late Evening
WEEKDAY		12 am - 4 am	4 am - 6 am	6 am - 9 am	9 am - 3 pm	3 pm - 7 pm	7 pm - 9 pm	9 pm - 12 am
Existing	-	-	-	-	-	-	-	
				-				-
Proposed	24 hours	48	24	8	10	8	9	16
SATURDAY								
Existing	-	-	-	-	-	-	-	-
Proposed	24 hours	48	24	20	15	15	15	20
SUNDAY								
Existing	-	-	-	-	-	-	-	-
Proposed	24 hours	48	30	18	15	15	15	23
					_			

 $\ensuremath{^*\text{Frequencies}}$ indicate how often the bus arrives on average in the peak direction in minutes.

no change added service reduced service

LIMITED

Q45 Union Turnpike Service between Fresh Meadows and Kew Gardens



Q45 Union Turnpike

EASTBOUND to Fresh Meadows

On	Street/At Street	Proposal Note	Connections
1	Queens Blvd/78 Av	Added at existing bus stop	(2) (2), Q37, Q60, QM18, QM63, QM64, QM65, QM68
2	Union Tpke/Queens Blvd	Added at existing bus stop	😑 🕞, Q10, Q37, Q60, Q80
3	Union Tpke/135 St	Added at existing bus stop	
4	Union Tpke/Main St	Added at existing bus stop	Q20, Q44-SBS
5	Union Tpke/150 St	Added at existing bus stop	Q46, Q48
6	Union Tpke/Parsons Blvd	Added at existing bus stop	Q25
7	Union Tpke164 St	Added at existing bus stop	Q65
8	Union Tpke/168 St	Added at existing bus stop	
9	Union Tpke/173 St	Added at existing bus stop	
10	Union Tpke/Utopia Pkwy	Added at existing bus stop	Q30, Q31, Q75
11	Union Tpke/Kent St	Added at existing bus stop	
12	188 St/Union Tpke	New stop location	Q17, Q46, Q48, QM1, QM5, QM6, QM7, QM8, QM31, QM35, QM36
13	188 St/73 Av	Added at existing bus stop	Q88
14	188 St/69 Av	Added at existing bus stop	
15	188 St/64 Av	Added at existing bus stop	

1	188 St/64 Av	Added at existing bus stop	Q30, Q74, Q75, QM1, QM31
2	188 St/186 Ln	Added at existing bus stop	
3	188 St/73 Av	Added at existing bus stop	Q88
4	Union Tpke/188 St	Added at existing bus stop	Q17, QM1, QM5, QM6, QM7, QM8, QM31, QM35, QM36
5	Union Tpke/183 St	Added at existing bus stop	
6	Union Tpke/Utopia Pkwy	Added at existing bus stop	Q30, Q31, Q75, QM1, QM7, QM8, QM31, QM35
7	Union Tpke/174 St	Added at existing bus stop	
8	Union Tpke/168 St	Added at existing bus stop	
9	Union Tpke/164 St	Added at existing bus stop	Q65
10	Union Tpke/Parsons Blvd	Added at existing bus stop	Q25
11	Union Tpke/150 St	Added at existing bus stop	QM1, QM5, QM7, QM8, QM31, QM35
12	Union Tpke/Main St	Added at existing bus stop	Q20, Q44-SBS, QM1, QM5, QM7, QM8, QM31, QM35
13	Union Tpke/Vleigh Pl	Added at existing bus stop	
14	Queens Blvd/78 Cres	Added at existing bus stop	 P. Q10, Q37, Q60, Q80, QM18, QM63, QM64, QM65, QM68

RUSH

Q46 LIJ Hospital – Kew Gardens

PROPOSED ROUTE SUMMARY

The Q46 will maintain its existing routing between Long Island Jewish Medical Center and Kew Gardens. The existing Glen Oaks branch will be discontinued and replaced by the new Q48. The Q46 will have limited-stop Rush service along Union Tpke west of 188 St, where the Q45 will serve local stops.

What's changed since the Proposed Final Plan?

Minor stop changes in response to public feedback

EXISTING ROUTES

Q46

PROPOSED CONNECTIONS

80

Q10, Q17, Q20, Q25, Q27, Q30, Q31, Q36, Q37, Q44-SBS, Q45, Q48, Q60, Q65, Q75, Q76, Q80, Q88

AVERAGE STOP SPACING

Existing: 860 ft

Proposed: 1,251 ft

PROPOSED FREQUENCIES* AND HOURS OF OPERATION

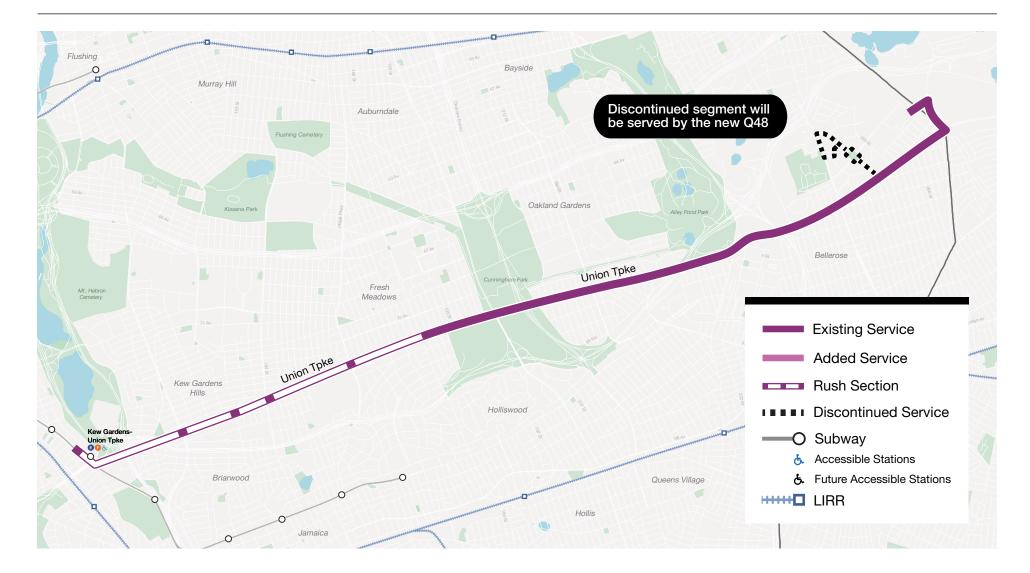
	Service Span	Overnight	Early Morning	AM Peak	Midday	PM Peak	Evening	Late Evening
WEEKDAY		12 am - 4 am	4 am - 6 am	6 am - 9 am	9 am - 3 pm	3 pm - 7 pm	7 pm - 9 pm	9 pm - 12 am
Existing	24 hours	34	13	7	11	8	10	11
Proposed	24 hours	48	15	7	12	7	12	16
SATURDAY	SATURDAY							
Existing	24 hours	34	20	8	7	7	8	12
Proposed	24 hours	48	24	13	12	12	12	15
SUNDAY								
Existing	24 hours	40	30	12	9	8	9	13
Proposed	24 hours	48	24	16	12	12	15	20

*Frequencies indicate how often the bus arrives on average in the peak direction in minutes.

no change added service reduced service

Existing Q46 frequencies reflect service levels of the existing Q46 LIJ Hospital branch.

Q46 LIJ Hospital – Kew Gardens



Q46 LIJ Hospital – Kew Gardens

EASTBOUND to LIJ Hospital

On	Street/At Street	Proposal Note	Connections		
1	Queens Blvd/78 Av	Кеер	E D , Q37, Q60, QM18, QM63, QM64, QM65, QM68		
2	Union Tpke/Queens Blvd	Кеер	E B, Q10, Q37, Q60, Q80		
	Union Tpke/135 St	Removed to provide nonstop "Rush" service			
	Union Tpke/141St	Removed to provide nonstop "Rush" service			
3	Union Tpke/Main St	Кеер	Q20, Q44-SBS		
	Union Tpke/147 St	Removed to provide nonstop "Rush" service			
	Union Tpke/150 St	Removed to provide nonstop "Rush" service			
4	Union Tpke/Parsons Blvd	Кеер	Q25		
	Union Tpke/160 St	Removed to provide nonstop "Rush" service			
5	Union Tpke/164 St	Кеер	Q65		
	Union Tpke/165 St	Removed to provide nonstop "Rush" service			
	Union Tpkke/168 St	Removed to provide nonstop "Rush" service			
	Union Tpke/170 St	Removed to provide nonstop "Rush" service			
	Union Tpke/173 St	Removed to provide nonstop "Rush" service			
	Union Tpke/175 St	Removed to provide nonstop "Rush" service			
6	Union Tpke/Utopia Pkwy	Кеер	Q30, Q31, Q75		
	Union Tpke/Surrey Pl	Removed to provide nonstop "Rush" service			
	Union Tpke/Kent St	Removed to provide nonstop "Rush" service			
	Union Tpke/Chevy Chase St	Removed to provide nonstop "Rush" service			
7	Union Tpke/188 St	Кеер	Q17, Q45, QM1, QM5, QM6, QM7, QM8, QM31, QM35, QM36		
	Union Tpke/190 St	Removed to improve speed & reliability			
8	Union Tpke/193 St	Кеер			
	Union Tpke/196 St	Removed to improve speed & reliability			
9	Union Tpke/198 St	Кеер	Q76		
10	Union Tpke/Francis Lewis Blvd	Кеер	Q76		

EASTBOUND to LIJ Hospital

On	Street/At Street	Proposal Note	Connections	
11	Union Tpke/Hollis Hills Terr	Кеер		
12	Union Tpke/211St	Кеер		
13	Union Tpke/Bell Blvd	Кеер		
14	Union Tpke/Stewart Rd	Кеер		
15	Union Tpke/Springfield Blvd	Кеер	Q27, Q88, QM6, QM36	
	Union Tpke/226 St	Removed to improve speed & reliability		
16	Union Tpke/Grand Central Pkwy	Кеер	QM6, QM36	
	Union Tpke/Stronghurst Av	Removed to improve speed & reliability		
17	Union Tpke/234 St	Кеер		
	Union Tpke/236 St	Removed to improve speed & reliability		
18	Union Tpke/Winchester Blvd	Кеер		
19	Union Tpke/Cross Island Pkwy	Кеер		
	Union Tpke/Commonwealth Blvd	Removed to improve speed & reliability		
20	Union Tpke/248 St	Кеер		
21	Union Tpke/252 St	Кеер	Q36	
22	Union Tpke/256 St	Кеер		
	Union Tpke/258 St	Removed to improve speed & reliability		
23	Union Tpke/260 St	Кеер	Q48	
24	Union Tpke/263 St	Кеер	QM6, QM36	
	Union Tpke/265 St	Removed to improve speed & reliability		
25	Union Tpke/268 St	Кеер		
26	Union Tpke/271St	Кеер		
	Lakeville Rd/Union Tpke	Removed to improve speed & reliability		
27	Lakeville Rd/Hewlett St	Кеер	QM6, QM36	
28	LIJ Medical Center/271St	Кеер	QM6, QM36	

1	LIJ Medical Center/271St	Кеер	QM6, QM36
2	Lakeville Rd/LIJ Medical Center	Кеер	
	Lakeville Rd/Hewlett St	Removed to improve speed & reliability	
3	Union Tpke/Hewlett St	Кеер	
	Union Tpke/270 St	Removed to improve speed & reliability	
4	Union Tpke/267 St	Кеер	QM6, QM36
	Union Tpke/265 St	Removed to improve speed & reliability	
5	Union Tpke/263 St	Кеер	Q48, QM5, QM6, QM8, QM35, QM36
6	Union Tpke/260 St	Кеер	QM5, QM8, QM35
	Union Tpke/258 St	Removed to improve speed & reliability	
7	Union Tpke/255 St	Кеер	Q36, QM6, QM36
8	Union Tpke/Little Neck Pkwy	Кеер	Q36
	Union Tpke/251St	Removed to improve speed & reliability	

On	Street/At Street	Proposal Note	Connections		
9	Union Tpke/248 St	Кеер			
	Union Tpke/Commonwealth Blvd	Removed to improve speed & reliability			
10	Union Tpke/Cross Island Pkwy	Кеер			
11	Union Tpke/Winchester Blvd	Кеер			
12	Union Tpke/235 St	Кеер			
	Union Tpke/Grand Central Pkwy	Removed to improve speed & reliability			
13	Union Tpke/Cloverdale Blvd	Кеер	QM6, QM36		
	Union Tpke/226 St	Removed to improve speed & reliability			
14	Union Tpke/Springfield Blvd	Кеер	Q27, Q88, QM6, QM36		
	Union Tpke/222 St	Removed to improve speed & reliability			
15	Union Tpke/220 Pl	Кеер			
16	Union Tpke/Bell Blvd	Кеер			
17	Union Tpke/211 St	Кеер			
18	Union Tpke/Hollis Hills Terr	Кеер			
19	Union Tpke/Francis Lewis Blvd	Кеер	Q76		
20	Union Tpke/197 St	Кеер			
	Union Tpke/196 St	Removed to improve speed & reliability			
21	Union Tpke/193 St	Кеер			
	Union Tpke/190 St	Removed to improve speed & reliability			
22	Union Tpke/188 St	Кеер	Q17, QM1, QM5, QM6, QM7, QM8, QM31, QM35, QM36		
	Union Tpke/185 St	Removed to provide nonstop "Rush" service			
	Union Tpke/183 St	Removed to provide nonstop "Rush" service			
	Union Tpke/179 St	Removed to provide nonstop "Rush" service			
23	Union Tpke/Utopia Pkwy	Кеер	Q30, Q31, Q75, QM1, QM7, QM8, QM31, QM35		
	Union Tpke/174 St	Removed to provide nonstop "Rush" service			
	Union Tpke/171 St	Removed to provide nonstop "Rush" service			
	Union Tpke/168 St	Removed to provide nonstop "Rush" service			
	Union Tpke/166 St	Removed to provide nonstop "Rush" service			
24	Union Tpke/164 St	Кеер	Q65		
	Union Tpke/160 St	Removed to provide nonstop "Rush" service			
25	Union Tpke/Parsons Blvd	Кеер	Q25		
	Union Tpke/153 St	Removed to provide nonstop "Rush" service			

On	Street/At Street	Proposal Note	Connections
	Union Tpke/150 St Removed to provide nonstop "R service		
	Union Tpke/147 St	Removed to provide nonstop "Rush" service	
26	Union Tpke/Main St	Кеер	Q20, Q44-SBS, QM1, QM5, QM7, QM8, QM31, QM35
	Union Tpke/Vleigh Pl	Removed to provide nonstop "Rush" service	
27	Queens Blvd/78 Cres	Кеер	 P. Q10, Q37, Q60, Q80, QM18, QM63, QM64, QM65, QM68

LOCAL

Q47 East Elmhurst – Glendale

PROPOSED ROUTE SUMMARY

The Q47 will be rerouted through Woodside and Jackson Heights and extended along 23 Av to the existing Q33 terminal at 94 St/Ditmars Blvd. Q47 service to LaGuardia Airport Terminal A will be discontinued and replaced by the Q33. The Q47 will serve Bulova Corporate Center from Astoria Blvd and from 80 St.

What's changed since the Proposed Final Plan?

Stop changes in response to public feedback

EXISTING ROUTES

Q33,Q47

PROPOSED CONNECTIONS

7 🖪 🕞 🚺 R

M60-SBS, Q14, Q18, Q19, Q29, Q32, Q33, Q38, Q49, Q53-SBS, Q54, Q58, Q59, Q60, Q63, Q66, Q69, Q70-SBS, Q72, Q98

AVERAGE STOP SPACING

Existing: 824 ft

Proposed: 1,037 ft

PROPOSED FREQUENCIES* AND HOURS OF OPERATION

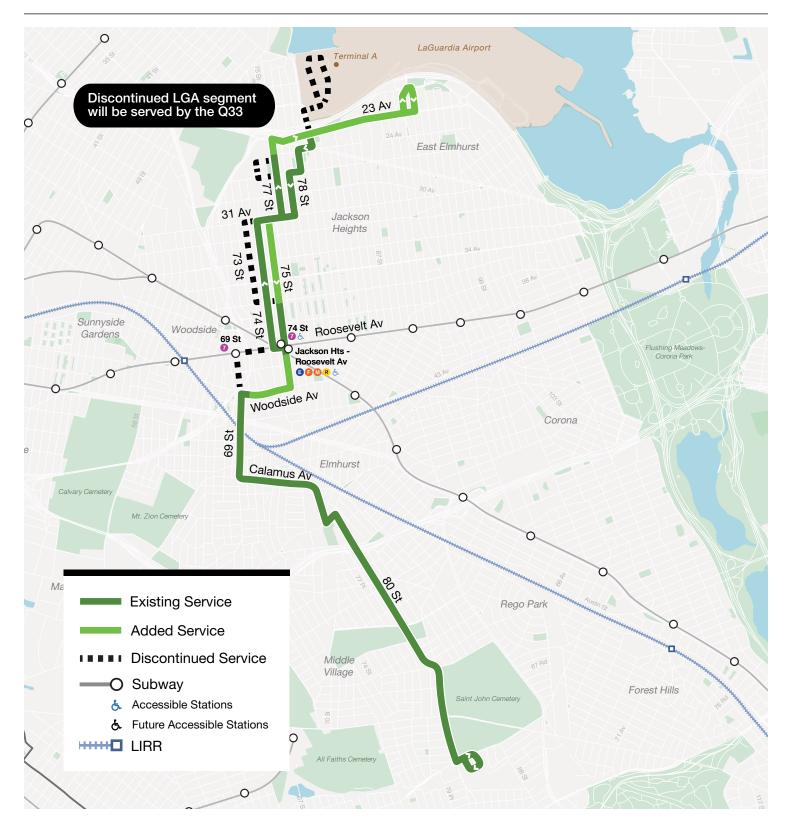
	Service Span	Overnight	Early Morning	AM Peak	Midday	PM Peak	Evening	Late Evening
WEEKDAY		12 am - 4 am	4 am - 6 am	6 am - 9 am	9 am - 3 pm	3 pm - 7 pm	7 pm - 9 pm	9 pm - 12 am
Existing	5:00 AM - 12:30 AM	-	12	8	17	9	11	26
Proposed	5:00 AM - 12:30 AM	-	12	8	17	9	12	26
SATURDAY								
Existing	6:30 AM - 12:00 AM	-	60	23	24	20	17	30
Proposed	5:55 AM - 12:30 AM	-	60	23	24	20	17	30
SUNDAY								
Existing	6:30 AM - 12:00 AM	-	-	36	30	30	30	30
Proposed	6:30 AM - 12:30 AM	-	-	36	30	30	30	30
•								

*Frequencies indicate how often the bus arrives on average in the peak direction in minutes.

no change added service reduced service

LOCAL

Q47 East Elmhurst – Glendale



Q47 East Elmhurst – Glendale

NORTHBOUND to East Elmhurst

On	Street/At Street	Proposal Note	Connections
	Cooper Av/81St	Removed due to new routing	
1	80 St/Cooper Av	Кеер	
2	80 St/68 Av	Кеер	Q54
3	80 St/Metropolitan Av	Кеер	Q54
4	80 St/Juniper Valley Rd	Кеер	
5	80 St/Furmanville Av	Кеер	Q29, Q38
6	80 St/Penelope Av	Кеер	Q29,Q38
7	80 St/Juniper Blvd N	Кеер	Q29
8	80 St/Eliot Av	Кеер	Q14, QM24, QM25, QM34
9	80 St/58 Av	Кеер	
	80 St/57 Av	Removed to improve speed & reliability	
10	80 St/54 Av	Кеер	Q59
	80 St/Grand Av	Removed to improve speed & reliability	
11	79 St/Grand Av	Кеер	Q58, Q59, Q98
	79 St/Elks Rd	Removed to improve speed & reliability	
	79 St/Calamus Av	Removed to improve speed & reliability	
12	Calamus Av/74 St	Кеер	
13	Calamus Av/71St	Кеер	
	Calamus Av/69 Pl	Removed to improve speed & reliability	
14	51 Av/69 St	New stop location	Q18
	69 St/Garfield Av	Removed to improve speed & reliability	
15	69 St/49 Av	Кеер	Q18
	69 St/Queens Blvd	Removed to improve speed & reliability	
16	69 St/44 Av	Кеер	Q60
	69 St/Woodside Av	Removed due to new routing	
	69 St/Roosevelt Av	Removed due to new routing	
	Roosevelt Av/72 St	Removed due to new routing	
	Roosevelt Av/74 St	Removed due to new routing	
17	Woodside Av/72 St	New stop location	
18	75 St/Woodside Av	New stop location	
19	Broadway/Roosevelt Av	Added at existing bus stop	7 B 0 R , Q32, Q33, Q49, Q53-SBS, Q70-SBS
20	74 St/37 Av	Кеер	7,Q32,Q70-SBS
21	74 St/35 Av	Кеер	Q49
22	74 St/34 Av	Кеер	Q49, Q63, Q66
23	74 St/Northern Blvd	Кеер	Q63, Q66
	74 St/32 Av	Removed to improve speed & reliability	
24	74 St/31 Av	Кеер	

NORTHBOUND to East Elmhurst

On	Street/At Street	Proposal Note	Connections
25	31Av/76St	Кеер	
26	77 St/30 Av	Кеер	
	77 St/25 Av	Removed to improve speed & reliability	
	Bulova Corporate Park/77 St	Removed due to new routing	
	25 Av/80 St	Removed due to new routing	
	80 St/Astoria Blvd	Removed due to new routing	
	82 St/Astoria Blvd	Removed due to new routing	
	Ditmars Blvd/Marine Terminal Rd	Removed due to new routing	
	Bowery Bay Blvd/Fiorello Ln	Removed due to new routing	
	LaGuardia Airport/Terminal A	Removed due to new routing	
27	Astoria Blvd S/77 St	Added at existing bus stop	Q69
28	23 Av/82 St	Added at existing bus stop	Q19, Q33, Q69
29	23 Av/87 St	Added at existing bus stop	
30	23 Av/91 St	New stop location	
31	23 Av/94 St	Added at existing bus stop	M60-SBS,Q72
32	95 St/Ditmars Blvd	Added at existing bus stop	M60-SBS, Q70-SBS, Q72

SOUTHBOUND to Glendale

	LaGuardia Airport/Terminal A	Removed due to new routing	
	Marine Terminal Rd/Fiorello Ln	Removed due to new routing	
	Ditmars Blvd/Grand Central Pkwy	Removed due to new routing	
1	94 St/Ditmars Blvd	Added at existing bus stop	M60-SBS, Q72
2	94 St/23 Av	Added at existing bus stop	M60-SBS
3	23 Av/90 St	Added at existing bus stop	M60-SBS
4	23 Av/85 St	Added at existing bus stop	M60-SBS
5	82 St/Astoria Blvd	Кеер	M60-SBS, Q19, Q33
6	80 St/Astoria Blvd	Кеер	M60-SBS, Q19, Q33, Q69
	80 St/25 Av	Removed to improve speed & reliability	
	Bulova Corporate Ct/77 St	Removed due to new routing	
7	25 Av/79 St	New stop location	
	78 St/25 Av	Removed to improve speed & reliability	
8	78 St/30 Av	New stop location	
	77 St/30 Av	Removed due to new routing	
9	31Av/77St	Кеер	
	31Av/75St	Removed to improve speed & reliability	
	73St/31Av	Removed due to new routing	
	73 St/32 Av	Removed due to new routing	
	73 St/Northern Blvd	Removed due to new routing	
	73 St/34 Av	Removed due to new routing	
	35 Av/73 St	Removed due to new routing	
10	75 St/32 Av	New stop location	

SOUTHBOUND to Glendale

On Street/At Street		Proposal Note	Connections		
11	75 St/Northern Blvd	New stop location	Q63,Q66		
12	75 St/34 Av	New stop location	Q49		
13	75 St/35 Av	Newstoplocation	Q49		
14	75 St/37 Av	Кеер	7,Q32,Q70-SBS		
15	75 St/Broadway	New stop location	7 E P R, Q32, Q33, Q49, Q53-SBS, Q70-SBS		
	Broadway/Roosevelt Av	Removed due to new routing			
	Roosevelt Av/72 St	Removed due to new routing			
	69 St/Roosevelt Av	Removed due to new routing			
	69 St/Woodside Av	Removed due to new routing			
	69 St/Queens Blvd	Removed due to new routing			
16	Woodside Av/75 St	New stop location			
17	Woodside Av/71St	New stop location			
18	69 St/Queens Blvd	Кеер	Q60		
19	69 St/48 Av	Кеер	Q18		
	69 St/50 Av	Removed to improve speed & reliability			
20	69 St/Maurice Av	New stop location	Q18		
	Calamus Av/69 Pl	Removed to improve speed & reliability			
21	Calamus Av/71St	Кеер	Q18		
22	Calamus Av/74 St	Кеер			
	79 St/Calamus Av	Removed to improve speed & reliability			
	79 St/Ankener Av	Removed to improve speed & reliability			
	79 St/Grand Av	Removed to improve speed & reliability			
23	Grand Av/79 St	Added at existing bus stop	Q58,Q98		
	80 St/Grand Av	Removed to improve speed & reliability			
24	80 St/54 Av	Кеер	Q59		
	80 St/57 Av	Removed to improve speed & reliability			
25	80 St/58 Av	Кеер			
26	80 St/Eliot Av	Кеер	Q14, QM24, QM25, QM34		
27	80 St/Juniper Blvd N	Кеер	Q29		
28	80 St/Penelope Av	Кеер	Q29,Q38		
29	80 St/Furmanville Av	Кеер	Q29		
30	80 St/Juniper Valley Rd	Кеер			
31	80 St/Metropolitan Av	Кеер			
32	80 St/68 Rd	Кеер	Q54		
33	Cooper Av/81St	Кеер	Q29,Q54		

RUSH

Q48 Glen Oaks – Kew Gardens

PROPOSED ROUTE SUMMARY

The new Q48 will serve the existing Glen Oaks branch of the Q46. The route will have limited-stop Rush service along Union Tpke west of 188 St, where the Q45 will serve local stops.

What's changed since the Proposed Final Plan?

Minor stop changes in response to public feedback

EXISTING ROUTES

Q46

PROPOSED CONNECTIONS

88

Q10, Q17, Q20, Q25, Q27, Q30, Q31, Q36, Q37, Q44-SBS, Q45, Q60, Q65, Q75, Q76, Q80, Q88

AVERAGE STOP SPACING

Existing: N/A

Proposed: 1,237 ft

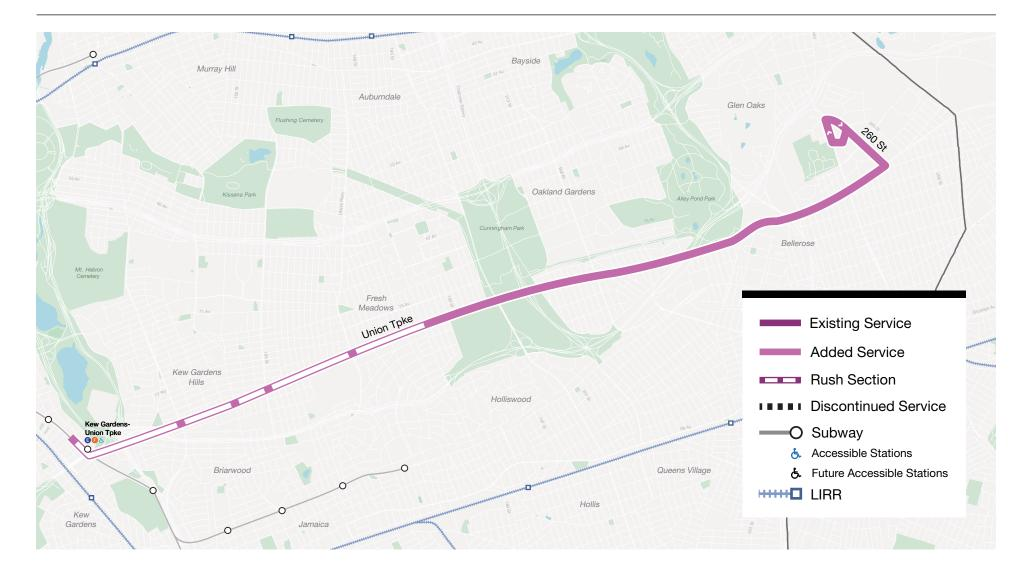
PROPOSED FREQUENCIES* AND HOURS OF OPERATION

	Service Span	Overnight	Early Morning	AM Peak	Midday	PM Peak	Evening	Late Evening
WEEKDAY		12 am - 4 am	4 am - 6 am	6 am - 9 am	9 am - 3 pm	3 pm - 7 pm	7 pm - 9 pm	9 pm - 12 am
Existing	5:15 AM - 11:00 PM	-	15	7	11	9	9	17
Proposed	5:00 AM - 10:40 PM	-	20	9	19	11	13	20
SATURDAY								
Existing	-	-	-	-	-	-	-	-
Proposed	-	-	-	-	-	-	-	-
SUNDAY								
Existing	-	-	-	-	-	-	-	-
Proposed	-	-	-	-	-	-	-	-
*Frequencies indicate how often the bus arrives on average in the peak direction in minutes.								

Existing Q48 frequencies reflect service levels of the existing Q46 Glen Oaks branch.



Q48 Glen Oaks – Kew Gardens



Q48 Glen Oaks – Kew Gardens

EASTBOUND to Glen Oaks

On	Street/At Street	Proposal Note	Connections
1	Queens Blvd/78 Av	Added at existing bus stop	Contracting (Contracting), Q37, Q60, QM18, QM63, QM64, QM65, QM68
2	Union Tpke/Queens Blvd	Added at existing bus stop	🕒 🕞 , Q10, Q37, Q60, Q80
3	Union Tpke/Main St	Added at existing bus stop	Q20, Q44-SBS
4	Union Tpke/Parsons Blvd	Added at existing bus stop	Q25
5	Union Tpke/164 St	Added at existing bus stop	Q65
6	Union Tpke/Utopia Pkwy	Added at existing bus stop	Q30, Q31, Q75
7	Union Tpke/188 St	Added at existing bus stop	Q17, Q45, QM1, QM5, QM6, QM7, QM8, QM31, QM35, QM36
8	Union Tpke/193 St	Added at existing bus stop	
9	Union Tpke/198 St	Added at existing bus stop	Q76
10	Union Tpke/Francis Lewis Blvd	Added at existing bus stop	Q76
11	Union Tpke/Hollis Hills Terr	Added at existing bus stop	
12	Union Tpke/211St	Added at existing bus stop	
13	Union Tpke/Bell Blvd	Added at existing bus stop	
14	Union Tpke/Stewart Rd	Added at existing bus stop	
15	Union Tpke/Springfield Blvd	Added at existing bus stop	Q27, Q88, QM6, QM36
16	Union Tpke/Grand Central Pkwy	Added at existing bus stop	QM6, QM36
17	Union Tpke/234 St	Added at existing bus stop	
18	Union Tpke/Winchester Blvd	Added at existing bus stop	
19	Union Tpke/Cross Island Pkwy	Added at existing bus stop	
20	Union Tpke/248 St	Added at existing bus stop	
21	Union Tpke/252 St	Added at existing bus stop	Q36
22	Union Tpke/256 St	Added at existing bus stop	
23	260 St/74 Av	Added at existing bus stop	
24	260 St/73 Av	Added at existing bus stop	QM5, QM8, QM35
25	Little Neck Pkwy/73 Rd	Added at existing bus stop	
26	Little Neck Pkwy/260 St	Added at existing bus stop	QM5, QM8, QM35

1	260 St/Little Neck Pkwy	Added at existing bus stop	Q36
2	260 St/73 Av	Added at existing bus stop	QM5, QM8, QM35
3	260 St/74 Av	Added at existing bus stop	
4	Union Tpke/260 St	Added at existing bus stop	QM5, QM8, QM35
5	Union Tpke/255 St	Added at existing bus stop	Q36, QM6, QM36
6	Union Tpke/Little Neck Pkwy	Added at existing bus stop	Q36
7	Union Tpke/248 St	Added at existing bus stop	
8	Union Tpke/Cross Island Pkwy	Added at existing bus stop	

On	Street/At Street	Proposal Note	Connections
9	Union Tpke/Winchester Blvd	Added at existing bus stop	
10	Union Tpke/235 St	Added at existing bus stop	
11	Union Tpke/Cloverdale Blvd	Added at existing bus stop	QM6, QM36
12	Union Tpke/Springfield Blvd	Added at existing bus stop	Q27, Q88, QM6, QM36
13	Union Tpke/220 Pl	Added at existing bus stop	
14	Union Tpke/Bell Blvd	Added at existing bus stop	
15	Union Tpke/211St	Added at existing bus stop	
16	Union Tpke/Hollis Hills Terr	Added at existing bus stop	
17	Union Tpke/Francis Lewis Blvd	Added at existing bus stop	Q76
18	Union Tpke/197 St	Added at existing bus stop	
19	Union Tpke/193 St	Added at existing bus stop	
20	Union Tpke/188 St	Added at existing bus stop	Q17, QM1, QM5, QM6, QM7, QM8, QM31, QM35, QM36
21	Union Tpke/Utopia Pkwy	Added at existing bus stop	Q30, Q31, Q75, QM1, QM7, QM8, QM31, QM35
22	Union Tpke/164 St	Added at existing bus stop	Q65
23	Union Tpke/Parsons Blvd	Added at existing bus stop	Q25
24	Union Tpke/Main St	Added at existing bus stop	Q20, Q44-SBS, QM1, QM5, QM7, QM8, QM31, QM35
25	Queens Blvd/78 Cres	Added at existing bus stop	P. Q10, Q37, Q60, Q80, QM18, QM63, QM64, QM65, QM68

LOCAL

Q49 East Elmhurst – Jackson Heights

PROPOSED ROUTE SUMMARY

The Q49 will maintain its existing routing between East Elmhurst and Jackson Heights.

What's changed since the Proposed Final Plan?

Minor stop changes in response to public feedback

EXISTING ROUTES

Q49

PROPOSED CONNECTIONS

7 🕒 🗗 🚺 R

Q14, Q19, Q32, Q33, Q47, Q53-SBS, Q63, Q66, Q70-SBS, Q72

AVERAGE STOP SPACING

Existing: 627 ft

Proposed: 953 ft

PROPOSED FREQUENCIES* AND HOURS OF OPERATION

	Service Span	Overnight	Early Morning	AM Peak	Midday	PM Peak	Evening	Late Evening
WEEKDAY		12 am - 4 am	4 am - 6 am	6 am - 9 am	9 am - 3 pm	3 pm - 7 pm	7 pm - 9 pm	9 pm - 12 am
Existing	4:00 AM - 1:40 AM	-	9	4	10	5	5	13
Proposed	4:00 AM - 1:40 AM	-	9	4	10	5	5	13
SATURDAY								
Existing	4:00 AM - 1:40 AM	-	24	9	12	10	9	18
Proposed	4:00 AM - 1:40 AM	-	24	9	11	10	9	16
SUNDAY								
Existing	4:00 AM - 1:40 AM	-	30	15	15	15	15	20
Proposed	4:00 AM - 1:40 AM	-	30	15	15	13	13	20

*Frequencies indicate how often the bus arrives on average in the peak direction in minutes.

no change added service reduced service



Q49 East Elmhurst – Jackson Heights



Q49 East Elmhurst – Jackson Heights

EASTBOUND to East Elmhurst

On	Street/At Street	Proposal Note	Connections
1	74 St/Roosevelt Av	Кеер	⑦ ■ □ 00 ℝ, Q32, Q33, Q47, Q53-SBS, Q70-SBS
2	74 St/37 Av	Keep	7,Q32,Q70-SBS
	74 St/35 Av	Removed to improve speed & reliability	
3	35 Av/76 St	Keep	Q47
	35 Av/78 St	Removed to improve speed & reliability	
4	35 Av/80 St	Кеер	Q32, Q33
	35 Av/82 St	Removed to improve speed & reliability	
5	35 Av/83 St	New stop location	Q32, Q33
	35 Av/84 St	Removed to improve speed & reliability	
6	35 Av/86 St	Кеер	
7	89 St/35 Av	Кеер	
8	89 St/34 Av	Кеер	Q63,Q66
9	89 St/Northern Blvd	Кеер	Q63,Q66
	89 St/32 Av (southeast corner)	Removed to improve speed and reliability	
10	89 St/32 Av (northeast corner)	Кеер	
	89 St/31 Av	Removed to improve speed and reliability	
11	89 St/30 Av	Кеер	Q19
	Astoria Blvd/90 St	Removed to improve speed and reliability	
12	Astoria Blvd/92 St	Кеер	Q72
13	Astoria Blvd/94 St	Кеер	Q72
	Astoria Blvd/96 St	Removed to improve speed and reliability	
14	Astoria Blvd/98 St	Кеер	
	Astoria Blvd/100 St	Removed to improve speed & reliability	
15	Astoria Blvd/102 St	Кеер	Q14
	31Av/102St	Removed to improve speed & reliability	

WESTBOUND to Jackson Heights

1	31 Av/102 St	Кеер	Q19
	Astoria Blvd/100 St	Removed to improve speed & reliability	
2	Astoria Blvd/98 St	Кеер	
	Astoria Blvd/96 St	Removed to improve speed & reliability	
3	Astoria Blvd/94 St	Кеер	Q72
4	92 St/Astoria Blvd	Кеер	Q19, Q72
	92 St/30 Av	Removed to improve speed & reliability	
5	92 St/31 Av	Кеер	Q72
	92 St/32 Av	Removed due to new routing	
6	90 St/32 Av	Кеер	Q63,Q66

WESTBOUND to Jackson Heights

On	Street/At Street	Proposal Note	Connections
7	90 St/Northern Blvd	Кеер	Q63,Q66
8	90 St/34 Av	Кеер	Q63, Q66
9	90 St/35 Av	Кеер	
	35 Av/88 St	Removed to improve speed & reliability	
10	35 Av/86 St	Кеер	Q33
	35 Av/84 St	Removed to improve speed & reliability	
11	35 Av/83 St	New stop location	Q32, Q33
	35 Av/82 St	Removed to improve speed & reliability	
12	35 Av/80 St	Кеер	Q32, Q33
	35 Av/78 St	Removed to improve speed & reliability	
13	35 Av/76 St	Кеер	Q47
14	75 St/37 Av	Кеер	7, Q32, Q70-SBS
15	74 St/Roosevelt Av	Кеер	7,Q32,Q70-SBS



Q50 Co-op City/Pelham Bay – Flushing

PROPOSED ROUTE SUMMARY

The Q50 will maintain its existing routing between Co-op City/Pelham Bay and Flushing. The route will have new overnight service between Pelham Bay and Flushing.

What's changed since the Proposed Final Plan?

- Added stops at Whitestone Expwy/14 Av to improve connections for College Point and Whitestone riders
- -----
- Restored existing routing due to operational challenges near LaGuardia Airport
- Restored existing daytime frequencies

EXISTING ROUTES

Q50

PROPOSED CONNECTIONS

67

Bx5, Bx8, Bx12, Bx12-SBS, Bx24, Bx25, Bx26, Bx28, Bx29, Bx30, Bx38, Bx40, Bx42, Q12, Q13, Q15, Q16, Q17, Q19, Q20, Q25, Q26, Q27, Q28, Q44-SBS, Q61, Q63, Q65, Q66, Q76, Q90

AVERAGE STOP SPACING

Existing: 1,879 ft

Proposed: 1,946 ft

PROPOSED FREQUENCIES* AND HOURS OF OPERATION

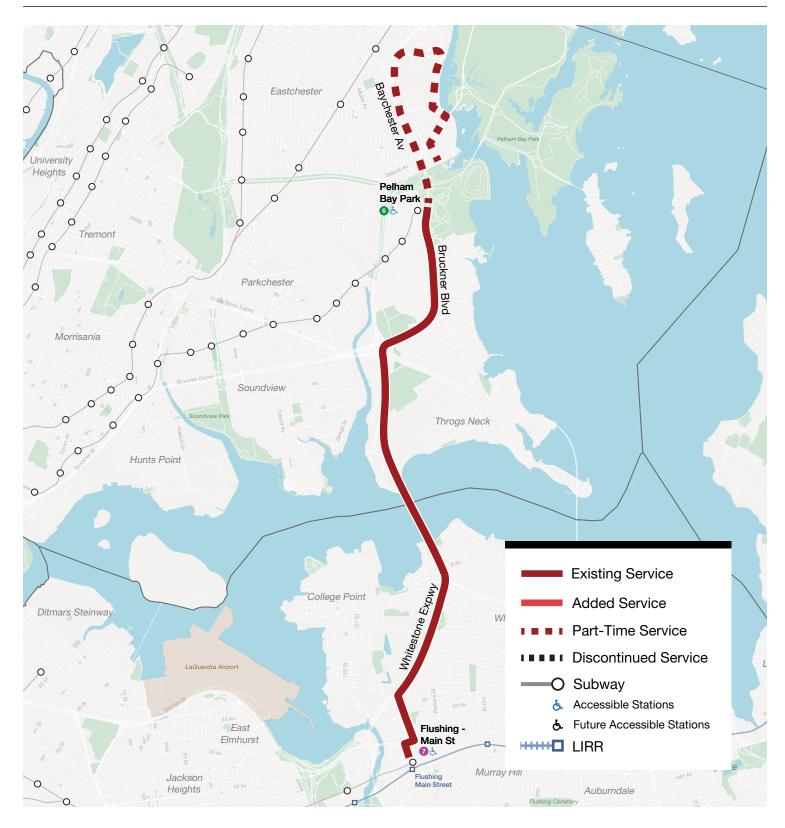
	Service Span	Overnight	Early Morning	AM Peak	Midday	PM Peak	Evening	Late Evening
WEEKDAY		12 am - 4 am	4 am - 6 am	6 am - 9 am	9 am - 3 pm	3 pm - 7 pm	7 pm - 9 pm	9 pm - 12 am
Existing	3:30 AM - 1:15 AM	-	20	15	20	15	24	36
Proposed	24 hours	27	20	14	21	13	24	30
SATURDAY	SATURDAY							
Existing	5:05 AM - 1:05 AM	-	30	30	30	30	30	45
Proposed	24 hours	30	30	30	30	30	30	30
SUNDAY						-	-	-
Existing	5:05 AM - 1:05 AM	-	30	30	30	30	30	45
Proposed	24 hours	30	30	30	30	30	30	30

*Frequencies indicate how often the bus arrives on average in the peak direction in minutes.

no change added service reduced service

LIMITED

Q50 Co-op City/Pelham Bay – Flushing



Q50 Co-op City/Pelham Bay – Flushing

NORTHBOUND to Co-op City/Pelham Bay

On	Street/At Street	Proposal Note	Connections
1	Main St/Roosevelt Av	Кеер	7, Q12, Q13, Q15, Q16, Q17, Q19, Q20, Q25, Q26, Q27, Q28, Q44-SBS, Q63, Q65, Q66
2	Main St/Northern Blvd	Кеер	Q17, Q19, Q26, Q63, Q66
	Linden Pl/35 Av	Removed to improve speed & reliability	
3	Linden PI/31 Rd	Кеер	Q61, QM2, QM20, QM32
	Whitestone Expwy/Linden Pl	Removed to improve speed & reliability	
4	Whitestone Expwy/20 Av	Кеер	Q20,Q44-SBS
5	Whitestone Expwy/14 Av	Added at existing bus stop	Q44-SBS, Q76
6	Lafayette Av/Hutchinson River Pkwy	Кеер	Q44-SBS
7	Brush Av/Bruckner Blvd	Кеер	Q44-SBS
8	Bruckner Blvd/East Tremont Av	Кеер	Bx8, Bx40, Bx42
9	Bruckner Blvd/Kearney Av	Кеер	Bx24
10	MacDonough Pl/Country Club Rd	Кеер	Bx24
11	Bruckner Blvd/Buhre Av	Кеер	
12	Bruckner Blvd/Wilkinson Av	Кеер	6, Bx5, Bx12, Bx12-SBS, Bx24, Bx29
13	Baychester Av/Bartow Av	Service provided weekday peak period only	Bx5, Bx12-SBS, Bx26, Bx28, Bx30
14	Baychester Av/Aldrich St	Service provided weekday peak period only	Bx26
15	Baychester Av/Donizetti Pl	Service provided weekday peak period only	Bx26
16	Baychester Av/Darrow Pl	Service provided weekday peak period only	
17	Co-Op City Blvd/Dreiser Loop	Service provided weekday peak period only	Bx25, Bx28, Bx30, Bx38
18	Co-Op City Blvd/Carver Loop	Service provided weekday peak period only	
19	Co-Op City Blvd/Bellamy Loop N	Service provided weekday peak period only	
20	Co-Op City Blvd/Bellamy Loop S	Service provided weekday peak period only	Bx26, Bx30
21	Bartow Av/Co-Op City Blvd	Service provided weekday peak period only	
22	Bartow Av/Co-Op City Power Plant	Service provided weekday peak period only	
23	Hutchinson River Pkwy/Einstein Loop N	Service provided weekday peak period only	Bx25,Bx38
24	Hutchinson River Pkwy/Einstein Loop S	Service provided weekday peak period only	

NORTHBOUND to Co-op City/Pelham Bay

On	Street/At Street	Proposal Note	Connections
25	Hunter Av/Boller Av	Service provided weekday peak period only	
26	Earhart Ln/Erskine Pl	Service provided weekday peak period only	Bx26, Bx28, Bx30

SOUTHBOUND to Flushing

1	Earhart Ln/Erskine Pl	Service provided weekday peak period only	
2	Hunter Av/Earhart Ln	Service provided weekday peak period only	
3	Hutchinson River Pkwy/Boller Av	Service provided weekday peak period only	Bx26, Bx30
4	Hutchinson River Pkwy/Einstein Loop S	Service provided weekday peak period only	Bx25, Bx38
5	Hutchinson River Pkwy/Einstein Loop N	Service provided weekday peak period only	Bx25, Bx38
6	Bartow Av/Co-Op City Power Plant	Service provided weekday peak period only	Bx25, Bx38
7	Bartow Av/Co-Op City Blvd	Service provided weekday peak period only	Bx25, Bx38
8	Co-Op City Blvd/Bellamy Loop N	Service provided weekday peak period only	
9	Co-Op City Blvd/Peartree Av	Service provided weekday peak period only	
10	Co-op City Blvd/Carver Loop	Service provided weekday peak period only	
11	Co-Op City Blvd/Dreiser Loop	Service provided weekday peak period only	Bx25, Bx28, Bx38
12	Baychester Av/Darrow Pl	Service provided weekday peak period only	
13	Baychester Av/Donizetti Pl	Service provided weekday peak period only	Bx26, Bx28
14	Baychester Av/Aldrich St	Service provided weekday peak period only	
15	Edson Av/Bartow Av	Service provided weekday peak period only	Bx5, Bx12, Bx12-SBS, Bx25, Bx26, Bx28, Bx38
16	Bruckner Blvd/Wilkinson Av	Кеер	6, Bx5, Bx12, Bx12-SBS, Bx24
17	Bruckner Blvd/Willow La	Кеер	
18	Bruckner Blvd/Jarvis Av	Кеер	
19	Bruckner Blvd/Baisley Av	Кеер	Bx8
20	Bruckner Blvd/East Tremont Av	Кеер	Bx5, Bx40, Bx42
21	Hutchinson River Pkwy/Lafayette Av	Кеер	Q44-SBS
22	Whitestone Expwy/14 Av	Added at existing bus stop	Q44-SBS, Q76
23	Whitestone Expwy/20 Av	Кеер	Q20

SOUTHBOUND to Flushing

On	Street/At Street	Proposal Note	Connections	
24	Whitestone Expwy/New York Times	Кеер	QM2,QM32	
	Linden PI/Whitestone Expwy	Removed to improve speed & reliability		
25	Linden PI/31 Rd	Кеер	QM20	
	Linden PI/35 Av	Removed to improve speed & reliability		
26	Main St/Northern Blvd	Кеер	Q17, Q19, Q44-SBS, Q63, Q66	
27	39 Av/Main St	Кеер	7, Q12, Q17, Q20, Q25, Q26, Q27, Q44-SBS, Q61, Q65, Q90	



051 Linden Boulevard Service between Cambria Heights and Ozone Park

PROPOSED ROUTE SUMMARY

The Q51 will provide a new east-west link along Linden Blvd between Cambria Heights and Ozone Park.

What's changed since the Proposed Final Plan?

Minor stop changes to improve accessibility

EXISTING ROUTES

N/A

PROPOSED CONNECTIONS

A

LIRR

Q3, Q4, Q5, Q6, Q7, Q9, Q10, Q11, Q27, Q40, Q41, Q52-SBS, Q53-SBS, Q77, Q80, Q84, Q85, Q86, Q87, Q89, Q111, Q112, Q113, Q114, Q115

AVERAGE STOP SPACING

Existing: N/A

Proposed: 2,356 ft

PROPOSED FREQUENCIES* AND HOURS OF OPERATION

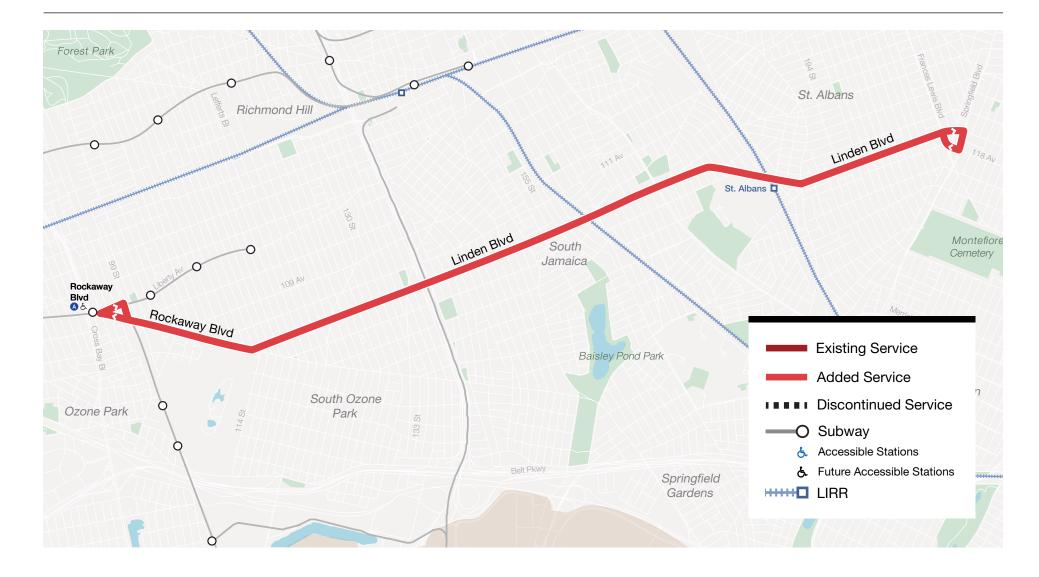
	Service Span	Overnight	Early Morning	AM Peak	Midday	PM Peak	Evening	Late Evening
WEEKDAY		12 am - 4 am	4 am - 6 am	6 am - 9 am	9 am - 3 pm	3 pm - 7 pm	7 pm - 9 pm	9 pm - 12 am
Existing	-	-	-	-	-	-	-	-
Proposed	4:20 AM - 10:40 PM	-	20	15	18	15	24	30
SATURDAY								
Existing	-	-	-	-	-	-	-	-
Proposed	5:35 AM - 10:15 PM	-	30	20	20	20	30	40
SUNDAY								
Existing	-	-	-	-	-	-	-	-
Proposed	5:40 AM - 10:15 PM	-	60	30	20	20	30	40

*Frequencies indicate how often the bus arrives on average in the peak direction in minutes.

no change added service reduced service

LIMITED

Q51 Linden Boulevard Service between Cambria Heights and Ozone Park



Q51 Linden Boulevard

EASTBOUND to Cambria Heights

On	Street/At Street	Proposal Note	Connections
1	Rockaway Blvd/Liberty Av	Added at existing bus stop	(A), Q11, Q52-SBS, Q53-SBS, Q112, QM15
2	Rockaway Blvd/Centreville St	Added at existing bus stop	Q41
3	Linden Blvd/Lefferts Blvd	New stop location	Q10, Q80
4	Linden Blvd/132 St	New stop location	Q9
5	Linden Blvd/142 St	Added at existing bus stop	Q40
6	Linden Blvd/Sutphin Blvd	Added at existing bus stop	Q6
7	Linden Blvd/Guy R Brewer Blvd	Added at existing bus stop	Q111, Q113, Q114, Q115
8	Linden Blvd/172 St	Added at existing bus stop	Q5, Q84, Q85, Q86, Q87, Q89, QM63
9	Linden Blvd/179 St	Added at existing bus stop	
10	Linden Blvd/Newburg St	Added at existing bus stop	LIRR
11	Linden Blvd/Farmers Blvd	Added at existing bus stop	Q3
12	Linden Blvd/197 St	Added at existing bus stop	
13	Linden Blvd/Francis Lewis Blvd	Added at existing bus stop	Q27,Q77

WESTBOUND to Ozone Park

1	Linden Blvd/Nashville Blvd	New stop location	Q4, Q27, Q77, QM64
2	Linden Blvd/Francis Lewis Blvd	Added at existing bus stop	Q77
3	Linden Blvd/197 St	Added at existing bus stop	
4	Linden Blvd/Farmers Blvd	Added at existing bus stop	Q3, QM64
5	Linden Blvd/NewburgSt	Added at existing bus stop	LIRR
6	Linden Blvd/179 St	Added at existing bus stop	
7	Linden Blvd/172 St	Added at existing bus stop	Q5, Q84, Q85, Q86, Q87, Q89, QM63
8	Linden Blvd/Guy Brewer Blvd	Added at existing bus stop	Q111, Q113, Q114, Q115
9	Linden Blvd/Sutphin Blvd	Added at existing bus stop	Q6
10	Linden Blvd/142St	Added at existing bus stop	Q40
11	Linden Blvd/132 St	New stop location	Q9
12	Linden Blvd/118 St	New stop location	Q10, Q80
13	Rockaway Blvd/109 Av	Added at existing bus stop	Q41
14	Rockaway Blvd/Liberty Av	Added at existing bus stop	(A), Q7, Q11, Q41, Q52-SBS, Q53-SBS, Q112, QM15

SELECT BUS SERVICE

Q52 Elmhurst – Edgemere

PROPOSED ROUTE SUMMARY

The Q52 will be extended further east to Beach 50 St in Edgemere. The first stop northbound will be OMNY-only.

What's changed since the Proposed Final Plan?



Route extended east to Beach 50 St

EXISTING ROUTES

Q52

PROPOSED CONNECTIONS

Q7, Q8, Q11, Q14, Q22, Q23, Q24, Q29, Q38, Q41, Q51, Q53-SBS, Q54, Q55, Q56, Q59, Q60, Q88, Q98, Q112

AVERAGE STOP SPACING

Existing: 2,802 ft

Proposed: 2,684 ft

PROPOSED FREQUENCIES* AND HOURS OF OPERATION

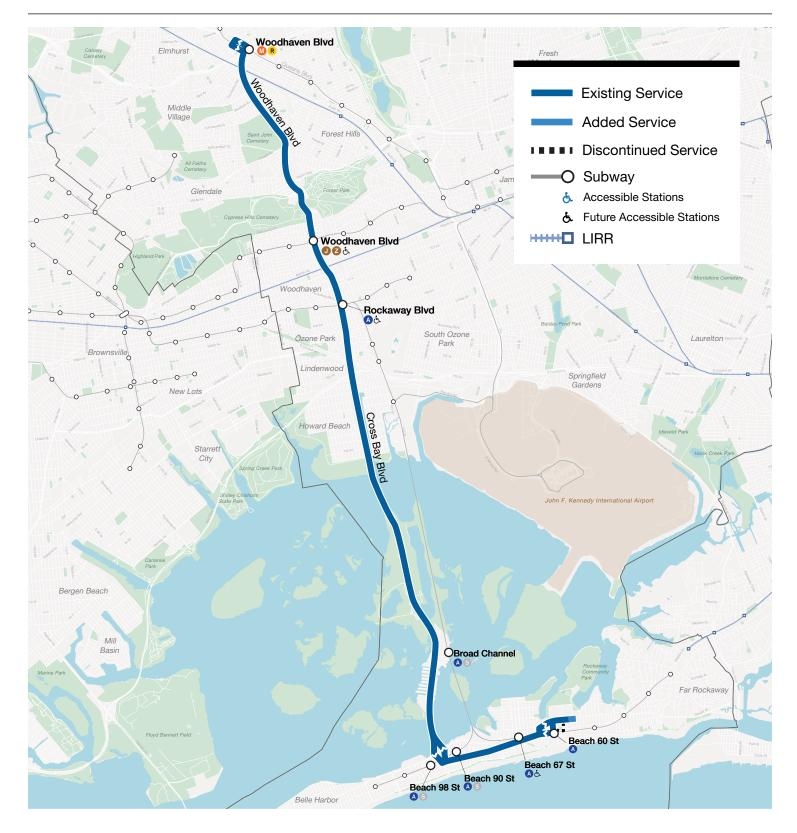
Service Span	Overnight	Early Morning	AM Peak	Midday	PM Peak	Evening	Late Evening
	12 am - 4 am	4 am - 6 am	6 am - 9 am	9 am - 3 pm	3 pm - 7 pm	7 pm - 9 pm	9 pm - 12 am
5:00 AM - 12:30 AM	-	15	15	19	15	15	30
5:00 AM - 12:30 AM	-	15	15	19	15	15	30
5:30 AM - 12:30 AM	-	60	23	20	18	30	30
5:30 AM - 12:30 AM	-	60	23	20	17	30	30
6:00 AM - 12:30 AM	-	-	26	19	20	24	30
6:00 AM - 12:30 AM	-	-	26	18	20	24	30
	5:00 AM - 12:30 AM 5:00 AM - 12:30 AM 5:30 AM - 12:30 AM 5:30 AM - 12:30 AM	12 am - 4 am 5:00 AM - 12:30 AM 5:00 AM - 12:30 AM 5:30 AM - 12:30 AM 5:30 AM - 12:30 AM 6:00 AM - 12:30 AM	12 am - 4 am 4 am - 6 am 5:00 AM - 12:30 AM - 15 5:00 AM - 12:30 AM - 15 5:30 AM - 12:30 AM - 60 5:30 AM - 12:30 AM - 60 5:30 AM - 12:30 AM - 60	12 am - 4 am 4 am - 6 am 6 am - 9 am 5:00 AM - 12:30 AM - 15 15 5:00 AM - 12:30 AM - 15 15 5:30 AM - 12:30 AM - 60 23 5:30 AM - 12:30 AM - 60 23 6:00 AM - 12:30 AM - 26 26	12 am - 4 am 4 am - 6 am 6 am - 9 am 9 am - 3 pm 5:00 AM - 12:30 AM - 15 15 19 5:00 AM - 12:30 AM - 15 15 19 5:30 AM - 12:30 AM - 60 23 20 5:30 AM - 12:30 AM - 60 23 20 6:00 AM - 12:30 AM - 26 19	12 am - 4 am 4 am - 6 am 6 am - 9 am 9 am - 3 pm 3 pm - 7 pm 5:00 AM - 12:30 AM - 15 15 19 15 5:00 AM - 12:30 AM - 15 15 19 15 5:30 AM - 12:30 AM - 60 23 20 18 5:30 AM - 12:30 AM - 60 23 20 17 6:00 AM - 12:30 AM - - 26 19 20	12 am - 4 am 4 am - 6 am 6 am - 9 am 9 am - 3 pm 3 pm - 7 pm 7 pm - 9 pm 5:00 AM - 12:30 AM - 15 15 19 15 15 5:00 AM - 12:30 AM - 15 15 19 15 15 5:00 AM - 12:30 AM - 60 23 20 18 30 5:30 AM - 12:30 AM - 60 23 20 17 30 6:00 AM - 12:30 AM - - 26 19 20 24

*Frequencies indicate how often the bus arrives on average in the peak direction in minutes.

no change added service reduced service

SELECT BUS SERVICE

Q52 Elmhurst – Edgemere



Q52 Elmhurst – Edgemere

NORTHBOUND to Elmhurst

On	Street/At Street	Proposal Note	Connections
1	Beach Channel Dr/Beach 51 St	Added at existing bus stop	
2	Beach Channel Dr/Beach 54 St	Кеер	Q22,QM17
3	Beach 59 St/Rockaway Fwy	Кеер	(A),Q22
4	Rockaway Beach Blvd/Beach 67 St	Кеер	
5	Rockaway Beach Blvd/Beach 73 St	Кеер	Q22
6	Rockaway Beach Blvd/Beach 84 St	Кеер	
7	Rockaway Beach Blvd/Beach 91St	Кеер	A S, Q22, QM17
8	Cross Bay Blvd/E 16 Rd	Кеер	Q53-SBS
9	Cross Bay Blvd/Noel Rd	Кеер	Q53-SBS
10	Cross Bay Blvd/Wildlife Refuge	Кеер	Q53-SBS
11	Cross Bay Blvd/163 Av	Кеер	Q41, Q53-SBS
12	Cross Bay Blvd/157 Av	Кеер	Q11, Q41, Q53-SBS, QM15, QM16, QM17
13	Cross Bay Blvd/Pitkin Av	Кеер	Q11, Q41, Q53-SBS, QM15
14	Cross Bay Blvd/Liberty Av	Кеер	(A), Q7, Q11, Q41, Q51, Q53-SBS, Q112, QM15
15	Woodhaven Blvd/101 Av	Кеер	Q8, Q53-SBS
16	Woodhaven Blvd/91Av	Кеер	Q11, Q53-SBS
17	Woodhaven Blvd/Jamaica Av	Кеер	1 2 , Q11, Q53-SBS, Q56, QM15
18	Woodhaven Blvd/Myrtle Av	Кеер	Q53-SBS, Q55, QM15
19	Woodhaven Blvd/Polo Pl	Кеер	Q11, Q23, Q53-SBS, Q54, QM12, QM15, QM42
20	Woodhaven Blvd/Everton St	Кеер	Q11, Q38, Q53-SBS, QM15
21	Queens Blvd/59 Av	Кеер	 R, Q14, Q53-SBS, Q59, Q60, Q88, Q98, QM10, QM11, QM12, QM40, QM42, QM63
22	Hoffman Dr/Woodhaven Blvd	Кеер	 R, Q14, Q29, Q53-SBS, Q59, Q60, Q88, Q98, QM10, QM11, QM12, QM40, QM42, QM63

SOUTHBOUND to Edgemere

1	Hoffman Dr/Woodhaven Blvd	Кеер	 R, Q11, Q14, Q29, Q53-SBS, Q59, Q60, Q88, Q98, QM10, QM11, QM12, QM40, QM42, QM63
2	Woodhaven Blvd/Penelope Av	Кеер	Q38, Q53-SBS
3	Woodhaven Blvd/Metropolitan Av	Кеер	Q23, Q53-SBS, Q54, QM12, QM42
4	Woodhaven Blvd/Myrtle Av	Кеер	Q11, Q53-SBS, Q55, QM15

SOUTHBOUND to Edgemere

On	Street/At Street	Proposal Note	Connections
5	Woodhaven Blvd/Jamaica Av	Кеер	 Q, Q11, Q53-SBS, Q56, QM15
6	Woodhaven Blvd/91Av	Кеер	Q11, Q24, Q53-SBS, QM15
7	Woodhaven Blvd/101 Av	Кеер	Q8, Q11, Q53-SBS, QM15
8	Cross Bay Blvd/Liberty Av	Кеер	(A), Q7, Q11, Q41, Q51, Q52-SBS, Q53-SBS, Q112, QM15
9	Cross Bay Blvd/Van Wicklen Rd	Кеер	Q11, Q41, Q53-SBS, QM15
10	Cross Bay Blvd/157 Av	Кеер	Q11, Q41, Q53-SBS, QM15, QM16, QM17
11	Cross Bay Blvd/163 Av	Кеер	Q53-SBS
12	Cross Bay Blvd/Wildlife Refuge	Кеер	Q53-SBS
13	Cross Bay Blvd/Noel Rd	Кеер	Q53-SBS
14	Cross Bay Blvd/W 17 Rd	Кеер	Q53-SBS
15	Rockaway Beach Blvd/Beach 92 St	Кеер	A S, Q22, QM17
16	Rockaway Beach Blvd/Beach 84 St	Кеер	Q22
17	Rockaway Beach Blvd/Beach 75 St	Кеер	Q22, QM17
18	Rockaway Beach Blvd/Beach 67 St	Кеер	
	Arverne Blvd/Beach 59 St	Removed due to new routing	
	Beach 54 St/Beach Channel Dr	Removed due to new routing	
19	Beach Channel Dr/Beach 59 St	Added at existing bus stop	
20	Beach Channel Dr/Beach 54 St	Added at existing bus stop	QM17
21	Beach Channel Dr/Beach 50 St	Added at existing bus stop	

SELECT BUS SERVICE

Q53 Woodside – Rockaway Park

PROPOSED ROUTE SUMMARY

The Q53 will maintain its existing routing between Woodside and Rockaway Park.

What's changed since the Proposed Final Plan?

No changes

EXISTING ROUTES

Q53

PROPOSED CONNECTIONS

LIRR

Q7, Q8, Q11, Q14, Q18, Q22, Q23, Q24, Q29, Q32, Q33, Q35, Q38, Q41, Q47, Q49, Q51, Q52-SBS, Q54, Q55, Q56, Q58, Q59, Q60, Q70-SBS, Q88, Q98, Q112

AVERAGE STOP SPACING

Existing: 2,814 ft

Proposed: 2,814 ft

PROPOSED FREQUENCIES* AND HOURS OF OPERATION

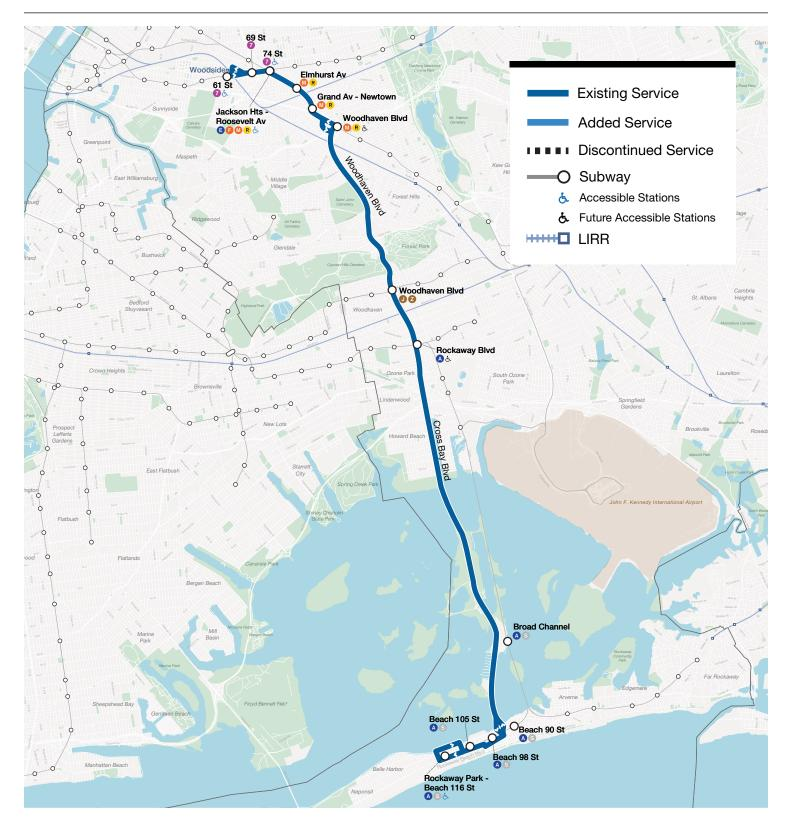
	Service Span	Overnight	Early Morning	AM Peak	Midday	PM Peak	Evening	Late Evening
WEEKDAY		12 am - 4 am	4 am - 6 am	6 am - 9 am	9 am - 3 pm	3 pm - 7 pm	7 pm - 9 pm	9 pm - 12 am
				_		_		
Existing	24 hours	48	17	8	10	9	12	23
Proposed	24 hours	48	17	8	10	9	12	23
SATURDAY								
Existing	24 hours	48	40	15	12	12	12	14
Proposed	24 hours	48	40	15	12	12	12	14
SUNDAY								-
Existing	24 hours	48	40	18	12	12	12	16
Proposed	24 hours	48	40	18	12	12	12	16

*Frequencies indicate how often the bus arrives on average in the peak direction in minutes.

no change added service reduced service

SELECT BUS SERVICE

Q53 Woodside – Rockaway Park



Q53 Woodside – Rockaway Park

NORTHBOUND to Woodside

On	Street/At Street	Proposal Note	Connections
1	Beach 116 St/Rockaway Beach Blvd	Кеер	A (S), Q22, Q35, QM16
2	Rockaway Beach Blvd/Beach 108 St	Кеер	A S, Q22, Q35, QM16
3	Rockaway Beach Blvd/Beach 102 St	Кеер	Q22, QM16
4	Rockaway Beach Blvd/Beach 96 St	Кеер	Q22, QM16
5	Cross Bay Blvd/E 16 Rd	Кеер	Q52-SBS
6	Cross Bay Blvd/Noel Rd	Кеер	Q52-SBS
7	Cross Bay Blvd/Wildlife Refuge	Кеер	Q52-SBS,
8	Cross Bay Blvd/163 Av	Кеер	Q41, Q52-SBS,
9	Cross Bay Blvd/157 Av	Кеер	Q11, Q41, Q52-SBS, QM15, QM16, QM17
10	Cross Bay Blvd/Pitkin Av	Кеер	Q11, Q41, Q52-SBS, QM15
11	Cross Bay Blvd/Liberty Av	Кеер	(A), Q7, Q11, Q41, Q51, Q52-SBS, Q112, QM15
12	Woodhaven Blvd/101 Av	Кеер	Q8,Q52-SBS
13	Woodhaven Blvd/91 Av	Кеер	Q11, Q52-SBS,
14	Woodhaven Blvd/Jamaica Av	Кеер	1 2 , Q11, Q52-SBS, Q56, QM15
15	Woodhaven Blvd/Myrtle Av	Кеер	Q52-SBS, Q55, QM15
16	Woodhaven Blvd/Polo Pl	Кеер	Q11, Q23, Q52-SBS, Q54, QM12, QM15, QM42
17	Woodhaven Blvd/Everton St	Кеер	Q11, Q38, Q52-SBS, QM15,
18	Queens Blvd/59 Av	Кеер	 R, Q11, Q14, Q29, Q52- SBS, Q88, QM10, QM11, QM12, QM40, QM42, QM63
19	Broadway/Justice Av	Кеер	🚺 R , Q58, Q59, Q60, Q98
20	Broadway/Whitney Av	Кеер	
21	Broadway/78St	Кеер	
22	Broadway/75St	Кеер	⑦ ■ ₱ ⑦ ℝ, Q32, Q33, Q47, Q49, Q70-SBS
23	61St/RooseveltAv	Кеер	7LIRR, Q18, Q32, Q70-SBS

SOUTHBOUND to Rockaway Park

1	Roosevelt Av/61St	Кеер	7, LIRR, Q18, Q32, Q70-SBS
2	Broadway/75St	Кеер	7 E G & R, Q32, Q33, Q47, Q49, Q70-SBS
3	Broadway/78St	Кеер	
4	Broadway/Whitney Av	Кеер	
5	Broadway/Queens Blvd	Кеер	🚺 R , Q58, Q59, Q60, Q98

SOUTHBOUND to Rockaway Park

On	Street/At Street	Proposal Note	Connections
6	Hoffman Dr/Woodhaven Blvd	Кеер	 R, Q11, Q14, Q29, Q52-SBS, Q59, Q60, Q88, Q98, QM10, QM11, QM12, QM40, QM42, QM63
7	Woodhaven Blvd/Penelope Av	Кеер	Q38, Q52-SBS
8	Woodhaven Blvd/Metropolitan Av	Кеер	Q23, Q52-SBS, Q54, QM12, QM42
9	Woodhaven Blvd/Myrtle Av	Кеер	Q11, Q52-SBS, Q55, QM15
10	Woodhaven Blvd/Jamaica Av	Кеер	1 2 , Q11, Q52-SBS, Q56, QM15
11	Woodhaven Blvd/91 Av	Кеер	Q11, Q24, Q52-SBS, QM15
12	Woodhaven Blvd/101 Av	Кеер	Q8, Q11, Q52-SBS, QM15
13	Woodhaven Blvd/Liberty Av	Кеер	(A), Q7, Q11, Q41, Q51, Q52-SBS, Q112, QM15
14	Cross Bay Blvd/Van Wicklen Rd	Кеер	Q11, Q41, Q52-SBS, QM15
15	Cross Bay Blvd/157 Av	Кеер	Q11, Q41, Q52-SBS, QM15, QM16, QM17
16	Cross Bay Blvd/163 Av	Кеер	Q52-SBS
17	Cross Bay Blvd/Wildlife Refuge	Кеер	Q52-SBS
18	Cross Bay Blvd/Noel Rd	Кеер	Q52-SBS
19	Cross Bay Blvd/W 17 Rd	Кеер	Q52-SBS
20	Rockaway Beach Blvd/Beach 96 St	Кеер	A (S), Q22, QM16
21	Rockaway Beach Blvd/Beach 102 St	Кеер	QM16
22	Rockaway Beach Blvd/Beach 108 St	Кеер	A (S), Q35
23	Beach 116 St/Rockaway Beach Blvd	Кеер	A (S), Q22, Q35, QM16



Q54

Metropolitan Avenue

Service between Jamaica and Williamsburg

PROPOSED ROUTE SUMMARY

The Q54 will maintain its existing routing between Jamaica and Williamsburg.

What's changed since the Proposed Final Plan?

B Minor stop changes in response to public feedback



Changes to the Q54 in Brooklyn will be part of the Brooklyn Bus Network Redesign

EXISTING ROUTES

Q54

PROPOSED CONNECTIONS

B G J Z L M

B24, B32, B38, B39, B43, B44, B44-SBS, B46, B48, B57, B60, B62, Q1, Q2, Q3, Q4, Q5, Q6, Q8, Q9, Q10, Q11, Q14, Q17, Q20, Q23, Q24, Q25, Q29, Q30, Q31, Q36, Q37, Q38, Q39, Q40, Q41, Q42, Q43, Q44-SBS, Q47, Q52-SBS, Q53-SBS, Q56, Q58, Q59, Q60, Q65, Q67, Q75, Q76, Q77, Q80, Q82, Q83, Q84, Q85, Q86, Q87, Q89, Q98, Q110, Q111, Q112, Q113, Q114, Q115

AVERAGE STOP SPACING

Existing: 774 ft Proposed: 1,259 ft

PROPOSED FREQUENCIES* AND HOURS OF OPERATION

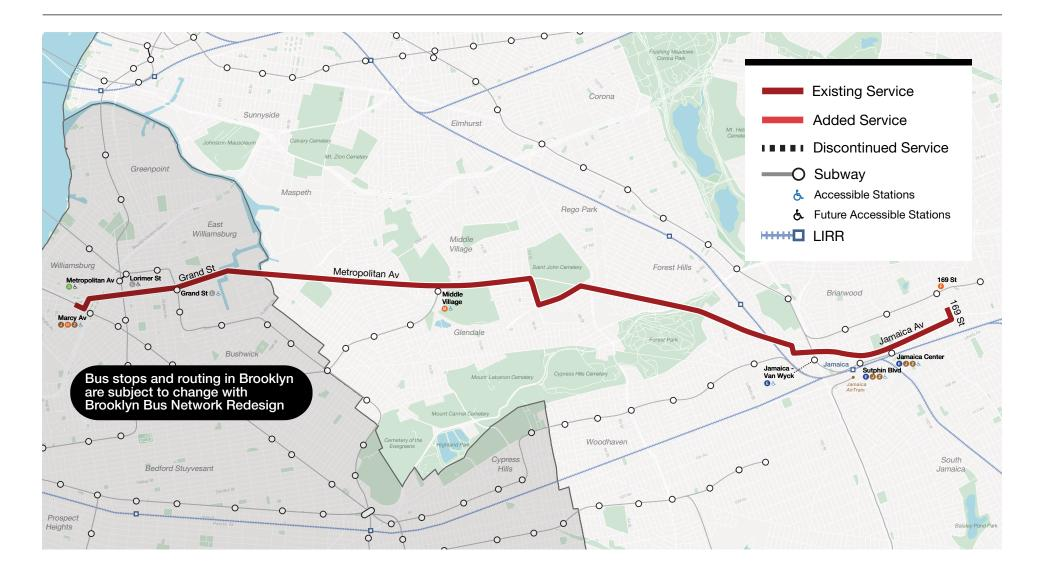
	Service Span	Overnight	Early Morning	AM Peak	Midday	PM Peak	Evening	Late Evening
WEEKDAY		12 am - 4 am	4 am - 6 am	6 am - 9 am	9 am - 3 pm	3 pm - 7 pm	7 pm - 9 pm	9 pm - 12 am
Existing	24 hours	24	9	8	12	8	15	18
Proposed	24 hours	24	9	7	8	8	9	15
SATURDAY								
Existing	24 hours	27	20	18	14	14	17	23
Proposed	24 hours	27	20	18	14	14	17	23
SUNDAY								
Existing	24 hours	30	24	20	19	14	17	20
Proposed	24 hours	30	24	20	19	14	17	20

*Frequencies indicate how often the bus arrives on average in the peak direction in minutes.

no change added service reduced service



Q54 Metropolitan Avenue Service between Jamaica and Williamsburg



Q54 Metropolitan Avenue

EASTBOUND to Jamaica

On	Street/At Street	Proposal Note	Connections
1	Williamsburg Bridge Plaza/Lane 2	Кеер	0 0 2 , B32, B39, B44, B44- SBS, B46, B60, B62, Q59
2	RodneySt/S5St	Кеер	J 🕖 Z , B46, B60
3	RodneySt/S3St	Кеер	B60
4	Borinquen PI/S1St	Кеер	B24,Q59
5	Grand St/Union Av	Кеер	G ,B48
6	Grand St/Lorimer St	Кеер	B48
7	Grand St/Graham Av	Кеер	B43
8	Grand St/Bushwick Av	Кеер	0
9	Grand St/Waterbury St	Кеер	0
10	Grand St/Morgan Av	Кеер	
11	Grand St/Metropolitan Av Bridge	Кеер	
12	Metropolitan Av/Stewart Av	Кеер	Q59
13	Metropolitan Av/Gardner Av	Кеер	Q59
	Metropolitan Av/Onderdonk Av	Removed to improve speed and reliability	
14	Metropolitan Av/Woodward Av	Кеер	
	Metropolitan Av/Flushing Av	Removed to improve speed & reliability	
15	Metropolitan Av/Flushing Av	New stop location	B38,B57
	Metropolitan Av/Starr St	Removed to improve speed & reliability	
	Metropolitan Av/Grandview Av	Removed to improve speed & reliability	
16	Metropolitan Av/Amory Ct	Кеер	
17	Metropolitan Av/Forest Av	Кеер	
	Metropolitan Av/60 Pl	Removed to improve speed & reliability	
	Metropolitan Av/61St	Removed to improve speed & reliability	
18	Metropolitan Av/Fresh Pond Rd	Кеер	Q58, Q98, QM24, QM25, QM34
	Metropolitan Av/Admiral Av	Removed to improve speed & reliability	
	Metropolitan Av/65 St	Removed to improve speed & reliability	
19	Metropolitan Av/Metro Mall	Кеер	
	Metropolitan Av/Rentar Plaza W	Removed to improve speed & reliability	
20	Metropolitan Av/Christ the King HS	Кеер	Μ
	Metropolitan Av/69 St	Removed to improve speed & reliability	
21	Metropolitan Av/71St	Кеер	
	Metropolitan Av/Pleasantview St	Removed to improve speed & reliability	
22	Metropolitan Av/73 Pl	Кеер	
	Metropolitan Av/75 St	Removed to improve speed & reliability	
23	Metropolitan Av/78 St	Кеер	
	Metropolitan Av/79 St	Removed to improve speed & reliability	

EASTBOUND to Jamaica

On Street/At Street		Proposal Note	Connections
24	80 St/Metropolitan Av	Кеер	
	80 St/68 Rd	Removed to improve speed & reliability	
25	Cooper Av/Atlas Park Mall	Кеер	Q29
26	Cooper Av/84 St	Кеер	
	Metropolitan Av/Cooper Av	Removed to improve speed & reliability	
	Metropolitan Av/Aubrey Av	Removed to improve speed & reliability	
27	Metropolitan Av/Woodhaven Blvd	Кеер	Q11, Q52-SBS, Q53-SBS, QM15
28	Metropolitan Av/Selfridge St	Кеер	QM12,QM42
	Metropolitan Av/69 Rd	Removed to improve speed & reliability	
29	Metropolitan Av/70 Av	New stop location	QM12,QM42
	Metropolitan Av/70 Rd	Removed to improve speed & reliability	
30	Metropolitan Av/71 Rd	Кеер	Q23
	Metropolitan Av/72 Av	Removed to improve speed & reliability	
31	Metropolitan Av/72 Dr	Keep	
	Metropolitan Av/Union Tpke	Removed to improve speed & reliability	
	Metropolitan Av/Forest Park Dr	Removed to improve speed & reliability	
32	Metropolitan Av/Park Ln S	Keep	Q37
	Metropolitan Av/118 St	Removed to improve speed & reliability	
33	Metropolitan Av/Lefferts Blvd	Keep	Q10, Q80, QM18
	Metropolitan Av/Brevoort St	Removed to improve speed & reliability	
34	Metropolitan Av/124 St	Кеер	
	Metropolitan Av/125 St	Removed to improve speed & reliability	
35	Metropolitan Av/Hillside Av	Кеер	Q56
	Metropolitan Av/132 St	Removed to improve speed & reliability	
36	132 St/Jamaica Av	Кеер	Q56
	Jamaica Av/134 St	Removed to improve speed & reliability	
37	Jamaica Av/Van Wyck Expwy	Кеер	() , Q20, Q60
38	Jamaica Av/138 St	Кеер	() ,Q20,Q60
	Jamaica Av/139 St	Removed to improve speed & reliability	
39	Jamaica Av/144 Pl	Кеер	
40	Jamaica Av/147 Pl	Кеер	E J Z , Q1, Q6, Q8, Q9, Q20, Q24, Q30, Q31, Q40, Q41, Q43, Q44-SBS, Q60, Q75, Q83
	Jamaica Av/150 St	Removed to improve speed & reliability	
41	Jamaica Av/Parsons Blvd	Кеер	 Q20, Q4, Q5, Q6, Q8, Q9, Q20, Q25, Q30, Q31, Q42, Q65, Q75, Q85, Q86, Q87, Q89, Q110, Q111, Q112, Q113, Q114, Q115
	Jamaica Av/160 St	Removed to improve speed & reliability	
	Jamaica Av/Guy R Brewer Blvd	Removed to improve speed & reliability	

EASTBOUND to Jamaica

On Street/At Street		Proposal Note	Connections	
42	Jamaica Av/165 St	Кеер	Q4, Q5, Q6, Q8, Q17, Q20, Q30, Q31, Q41, Q42, Q44-SBS, Q75, Q83, Q84, Q85, Q86, Q87, Q89	
	Jamaica Av/168 St	Removed to improve speed & reliability		
43	170 St/Jamaica Av	Кеер	Q2, Q3, Q6, Q8, Q9, Q36, Q41, Q76, Q77, Q82, Q110	

1	Jamaica Av/170 St	Кеер	Q2, Q3, Q6, Q8, Q9, Q36, Q41, Q76, Q77, Q82, Q110
	Jamaica Av/169 St	Removed to improve speed & reliability	
2	Jamaica Av/165 St	Кеер	Q4, Q5, Q6, Q8, Q17, Q20, Q30, Q31, Q41, Q42, Q44-SBS, Q75, Q83, Q84, Q85, Q86, Q87, Q89
	Jamaica Av/161 St	Removed to improve speed & reliability	
3	Jamaica Av/Parsons Blvd	Кеер	 Q20, Q4, Q5, Q6, Q8, Q9, Q20, Q24, Q25, Q30, Q31, Q42, Q44-SBS, Q65, Q75, Q83, Q84, Q85, Q86, Q87, Q89, Q111, Q112, Q113, Q114, Q115, Q110, Q54, Q56
	Jamaica Av/150 St	Removed to improve speed & reliability	
4	Jamaica Av/146 St	Added at existing bus stop	 Q2, Q1, Q6, Q8, Q9, Q20, Q24, Q30, Q31, Q40, Q41, Q43, Q44-SBS, Q60, Q75
	Jamaica Av/144 St	Removed to improve speed & reliability	
5	Jamaica Av/Queens Blvd	Кеер	Q20,Q60
	Jamaica Av/138 St	Removed to improve speed & reliability	
6	Jamaica Av/Metropolitan Av	Кеер	B
7	Jamaica Av/132 St	Кеер	Q56
	131 St/Metropolitan Av	Removed to improve speed & reliability	
8	Metropolitan Av/129 St	Кеер	
9	Metropolitan Av/125 St	Кеер	
	Metropolitan Av/Brevoort St	Removed to improve speed & reliability	
10	Metropolitan Av/Lefferts Blvd	Кеер	Q10, Q80, QM18
	Metropolitan Av/83 Av	Removed to improve speed & reliability	
11	Metropolitan Av/Park Ln S	Кеер	Q37
	Metropolitan Av/Forest Park Dr	Removed to improve speed & reliability	
	Metropolitan Av/75 Av	Removed to improve speed & reliability	
12	Metropolitan Av/Ascan Av	Кеер	
	Metropolitan Av/72 Av	Removed to improve speed & reliability	
13	Metropolitan Av/71 Av	Кеер	Q23
	Metropolitan Av/70 Av	Removed to improve speed & reliability	

On Street/At Street		Proposal Note	Connections
14	Metropolitan Av/69 Av	Кеер	Q23
15	Metropolitan Av/Alderton St	v/AldertonSt Keep	
	Metropolitan Av/Woodhaven Blvd	Removed to improve speed & reliability	
	Cooper Av/Metropolitan Av	Removed to improve speed & reliability	
16	Cooper Av/88 St	Кеер	
17	80 St/Cooper Av	Кеер	
	80 St/68 Av	Removed to improve speed & reliability	
18	Metropolitan Av/80 St	Кеер	Q29,Q47
19	Metropolitan Av/79 St	Кеер	
20	Metropolitan Av/74 St	Кеер	
	Metropolitan Av/Pleasantview St	Removed to improve speed & reliability	
21	Metropolitan Av/71St	Кеер	Q38,Q67
	Metropolitan Av/69 St	Removed to improve speed & reliability	
22	Metropolitan Av/Metro Mall	Кеер	M
23	Metropolitan Av/Mt Olivet Cres	Кеер	
	Metropolitan Av/65 St	Removed to improve speed & reliability	
	Metropolitan Av/62 St	Removed to improve speed & reliability	
24	Metropolitan Av/Fresh Pond Rd	Кеер	Q14, Q39, Q58, Q98, QM24, QM25, QM34
	Metropolitan Av/60 Ln	Removed to improve speed & reliability	
	Metropolitan Av/Eliot Av	Removed to improve speed & reliability	
25	Metropolitan Av/Forest Av	Кеер	Q14,Q39
26	Metropolitan Av/Andrews Av	Кеер	
	Metropolitan Av/Arnold Av	Removed to improve speed & reliability	
	Metropolitan Av/Nurge Av	Removed to improve speed & reliability	
27	Metropolitan Av/Flushing Av	Кеер	B38,B57
	Metropolitan Av/Churchill Furn	Removed to improve speed & reliability	
28	Metropolitan Av/Woodward Av	Кеер	
29	Metropolitan Av/Onderdonk Av	Кеер	
30	Metropolitan Av/Gardner Av	Кеер	Q59
31	Grand St/Morgan Av	Кеер	
32	Grand St/Olive St	Кеер	0
33	Grand St/Bushwick Av	Кеер	b ,B43
34	Grand St/Graham Av	Кеер	B43
35	Grand St/Lorimer St	Кеер	B48
36	Grand St/Union Av	Кеер	G ,B48
37	Borinquen PI/S1St	Кеер	B24
38	Marcy Av/S4St	Кеер	0 0 2 , B32, B39, B44, B44- SBS, B46, Q59

On Street/At Street		Proposal Note	Connections
39	Broadway/Marcy Av	Кеер	0 (1) (2) , B32, B39, B44, B44- SBS, B62, Q59
40	Williamsburg Bridge Plaza/Lane 2	Кеер	0 0 2 , B24, B32, B39, B44, B44-SBS, B46, B60, B62, Q59



Q55 Myrtle Avenue Service between Richmond Hill and Ridgewood

PROPOSED ROUTE SUMMARY

The Q55 will maintain its existing routing between Richmond Hill and Ridgewood.

What's changed since the Proposed Final Plan?



Minor stop changes in response to public feedback

Restored existing routing due to operational challenges in Kew Gardens

EXISTING ROUTES

Q55

PROPOSED CONNECTIONS

B13, B20, B26, B38, B52, B54, Q10, Q11, Q29, Q37, Q39, Q52-SBS, Q53-SBS, Q56, Q58, Q80, Q98

AVERAGE STOP SPACING

Existing: 703 ft

Proposed: 1,052 ft

PROPOSED FREQUENCIES* AND HOURS OF OPERATION

	Service Span	Overnight	Early Morning	AM Peak	Midday	PM Peak	Evening	Late Evening
WEEKDAY		12 am - 4 am	4 am - 6 am	6 am - 9 am	9 am - 3 pm	3 pm - 7 pm	7 pm - 9 pm	9 pm - 12 am
Existing	24 hours	48	12	7	14	10	13	16
Proposed	24 hours	48	13	7	14	10	13	16
SATURDAY						-		
Existing	24 hours	48	24	12	14	12	13	26
Proposed	24 hours	48	24	12	14	12	13	26
SUNDAY								
Existing	24 hours	48	40	20	20	20	20	26
Proposed	24 hours	48	40	20	20	20	20	26

*Frequencies indicate how often the bus arrives on average in the peak direction in minutes.

no change added service reduced service



Q55 Myrtle Avenue Service between Richmond Hill and Ridgewood



Q55 Myrtle Avenue

EASTBOUND to Richmond Hill

On Street/At Street		Proposal Note	Connections
1	Palmetto St/Myrtle Av	Кеер	(1), B13, B26, B52, B54, Q58, Q98
2	Myrtle Av/Madison St	Кеер	B26, B52, B54, Q58, Q98
	Myrtle Av/Cornelia St	Removed to improve speed & reliability	
3	Myrtle Av/Seneca Av	Кеер	B38
	Myrtle Av/Centre St	Removed to improve speed & reliability	
4	Myrtle Av/Forest Av	Кеер	B20,Q39
5	Myrtle Av/Summerfield St	Кеер	B13, B20, Q39, QM24, QM25, QM34
6	Myrtle Av/62 St	Кеер	B13, B20, QM24, QM25, QM34
7	Myrtle Av/Cypress Hills St	Кеер	B13
	Myrtle Av/65 Pl	Removed to improve speed & reliability	
8	Myrtle Av/66 Pl	Кеер	QM24, QM25, QM34
	Myrtle Av/67 Pl	Removed to improve speed & reliability	
9	Myrtle Av/69 St	Кеер	
	Myrtle Av/70 St	Removed to improve speed & reliability	
10	Myrtle Av/72 St	Кеер	
11	Myrtle Av/73 Pl	Кеер	
	Myrtle Av/76 St	Removed to improve speed & reliability	
12	Myrtle Av/79 Pl	Кеер	Q29
13	Myrtle Av/81St	Кеер	Q29
	Myrtle Av/83 St	Removed to improve speed & reliability	
14	Myrtle Av/85 St	Кеер	
15	Myrtle Av/81 Av	Кеер	
16	Myrtle Av/88 St	Кеер	
	Myrtle Av/88 Ln	Removed to improve speed & reliability	
	Myrtle Av/Woodhaven Blvd N	Removed to improve speed & reliability	
17	Myrtle Av/Woodhaven Blvd	Кеер	Q11, Q52-SBS, Q53-SBS, QM15
18	Myrtle Av/Freedom Dr	Кеер	
19	Myrtle Av/Park Ln S	Кеер	Q37
20	Myrtle Av/111St	Кеер	
21	Myrtle Av/114 St	Кеер	
	Myrtle Av/115 St	Removed to improve speed & reliability	
22	117 St/Jamaica Av	Кеер	Q10, Q56, Q80, QM18

WESTBOUND to Ridgewood

On	Street/At Street	Proposal Note	Connections
1	Myrtle Av/Hillside Av	Кеер	Q10, Q56, Q80, QM18
	Myrtle Av/115 St	Removed to improve speed & reliability	
2	Myrtle Av/114 St	Кеер	Q37
3	Myrtle Av/85 Av	Кеер	Q37
4	Myrtle Av/Park Ln S	Кеер	Q37
5	Myrtle Av/Freedom Dr	Кеер	
6	Myrtle Av/Woodhaven Blvd (northeast corner)	Кеер	Q11, Q52-SBS, Q53-SBS, QM15
	Myrtle Av/Woodhaven Blvd (northwest corner)	Removed to improve speed & reliability	
7	Myrtle Av/82 Av	Кеер	Q11, QM15
8	Myrtle Av/81 Av	Кеер	
9	Myrtle Av/85St	Кеер	
	Myrtle Av/83 St	Removed to improve speed & reliability	
10	Myrtle Av/81St	Кеер	Q29
11	Myrtle Av/79 St	Кеер	
	Myrtle Av/76 St	Removed to improve speed & reliability	
12	Myrtle Av/74 St	Кеер	QM24, QM25, QM34
	Myrtle Av/73St	Removed to improve speed & reliability	
13	Myrtle Av/71Pl	Кеер	
14	Myrtle Av/69 St	Кеер	QM24, QM25, QM34
	Myrtle Av/68 St	Removed to improve speed & reliability	
15	Myrtle Av/67 St	Кеер	QM24, QM25, QM34
	Myrtle Av/66 St	Removed to improve speed & reliability	
16	Myrtle Av/Cypress Hills St	Кеер	B13
	Myrtle Av/64 St	Removed to improve speed & reliability	
17	Myrtle Av/Fresh Pond Rd	Кеер	B13, B20
18	Myrtle Av/60 Ln	Кеер	B13, B20, Q39, QM24, QM25, QM34
	Myrtle Av/60 St	Removed to improve speed & reliability	
19	Myrtle Av/Forest Av	Кеер	Q39
	Myrtle Av/Onderdonk Av	Removed to improve speed & reliability	
20	Myrtle Av/Seneca Av	Кеер	B38,Q58
21	Myrtle Av/Cypress Av	Кеер	B38, Q58, Q98
	Myrtle Av/St Nicholas Av	Removed to improve speed & reliability	
22	Myrtle Av/Palmetto Av	Кеер	(1) (1), B13, B26, B52, B54, Q58, Q98

LOCAL

Q56 Jamaica Avenue West Service between Jamaica and Broadway Junction

PROPOSED ROUTE SUMMARY

The Q56 will maintain its existing routing between Jamaica and Broadway Junction.

What's changed since the Proposed Final Plan?



Minor stop balancing



Changes to the Q56 in Brooklyn will be part of the Brooklyn Bus Network Redesign

EXISTING ROUTES

Q56

PROPOSED CONNECTIONS

B12, B13, B20, B25, B83, Q1, Q2, Q3, Q4, Q5, Q6, Q7, Q8, Q9, Q10, Q11, Q17, Q20, Q24, Q25, Q30, Q31, Q36, Q37, Q40, Q41, Q42, Q43, Q44-SBS, Q52-SBS, Q53-SBS, Q54, Q55, Q60, Q65, Q75, Q76, Q77, Q80, Q82, Q83, Q84, Q85, Q86, Q87, Q89, Q110, Q111, Q112, Q113, Q114, Q115

AVERAGE STOP SPACING

Existing: 619 ft

Proposed: 878 ft

PROPOSED FREQUENCIES* AND HOURS OF OPERATION

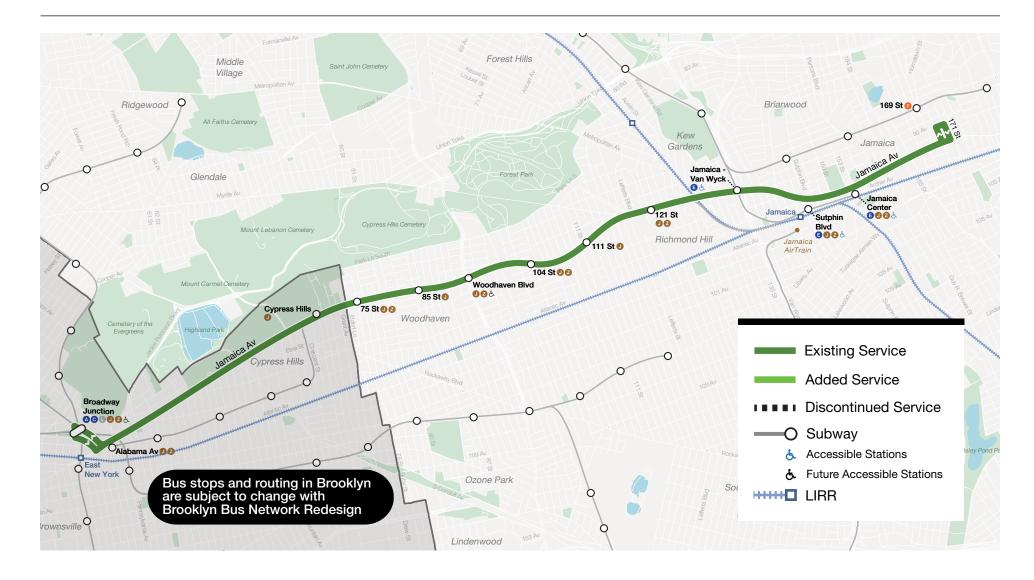
	Service Span	Overnight	Early Morning	AM Peak	Midday	PM Peak	Evening	Late Evening
WEEKDAY		12 am - 4 am	4 am - 6 am	6 am - 9 am	9 am - 3 pm	3 pm - 7 pm	7 pm - 9 pm	9 pm - 12 am
Existing	24 hours	48	13	8	11	13	17	23
Proposed	24 hours	48	15	8	11	13	17	23
SATURDAY								
Existing	24 hours	40	24	15	12	13	20	20
Proposed	24 hours	40	24	15	12	13	20	20
SUNDAY						-	-	
Existing	24 hours	48	24	20	18	16	20	26
Proposed	24 hours	48	24	20	18	16	20	26

*Frequencies indicate how often the bus arrives on average in the peak direction in minutes.

no change added service reduced service



Q56 Jamaica Avenue West Service between Jamaica and Broadway Junction



Q56 Jamaica Avenue West

EASTBOUND to Jamaica

On	Street/At Street	Proposal Note	Connections		
1	Van Sinderen Av/Fulton St	Кеер	A C J Z D , B25		
2	Jamaica Av/Georgia Av	Кеер	J Z, B12, B20, B25		
3	Jamaica Av/Pennsylvania Av	Кеер	J Z, B20, B83, Q24		
4	Jamaica Av/Wyona St	Кеер			
5	Jamaica Av/Bradford St	Кеер			
6	Jamaica Av/Van Siclen Av	Кеер			
7	Jamaica Av/Schenck Av	Кеер			
8	Jamaica Av/Jerome St	Кеер			
9	Jamaica Av/Warwick St	Кеер			
10	Jamaica Av/Elton St	Кеер			
11	Jamaica Av/Shepherd Av	Кеер			
12	Jamaica Av/Hale Av	Кеер			
13	Jamaica Av/Logan St	Кеер			
14	Jamaica Av/Euclid Av	Кеер	B13		
15	Jamaica Av/Crescent St	Кеер	0		
16	Jamaica Av/Hemlock St	Кеер	J		
17	Jamaica Av/Autumn Av	Кеер	1 ,B13		
18	Jamaica Av/Nichols Av	Кеер	Q7		
19	Jamaica Av/Eldert Ln	Кеер	J Z ,Q7		
	Jamaica Av/75 St	Removed to improve speed & reliability			
20	Jamaica Av/77 St	Кеер			
21	Jamaica Av/80 St	Кеер	0		
	Jamaica Av/85 St	Removed to improve speed & reliability			
22	Jamaica Av/87 St	Кеер			
	Jamaica Av/89 St	Removed to improve speed & reliability			
	Jamaica Av/90 St	Removed to improve speed & reliability			
23	Jamaica Av/Woodhaven Blvd	Кеер	1 2 , Q11, Q52-SBS, Q53- SBS, QM15		
24	Jamaica Av/94 St	Кеер	1 2 , Q11, Q52-SBS, Q53- SBS, QM15		
	Jamaica Av/96 St	Removed to improve speed & reliability			
25	Jamaica Av/98 St	Кеер			
	Jamaica Av/102 St	Removed to improve speed & reliability			
26	Jamaica Av/104 St	Кеер	00		
27	Jamaica Av/107 St	Кеер			
	Jamaica Av/109 St	Removed to improve speed & reliability			
28	Jamaica Av/111 St	Кеер	1 ,Q37		
	Jamaica Av/113 St	Removed to improve speed & reliability			

EASTBOUND to Jamaica

On	Street/At Street	Proposal Note	Connections
29	Jamaica Av/115 St	Кеер	Q55
	Jamaica Av/117 St	Removed to improve speed & reliability	
30	Jamaica Av/Lefferts Blvd	Кеер	1 2 , Q10, Q55, Q80, QM18
	Jamaica Av/121St	Removed to improve speed & reliability	
31	Jamaica Av/124 St	Кеер	00
	Jamaica Av/126 St	Removed to improve speed & reliability	
32	Jamaica Av/130 St	Кеер	Q54
	Jamaica Av/132 St	Removed to improve speed & reliability	
	Jamaica Av/134 St	Removed to improve speed & reliability	
33	Jamaica Av/Van Wyck Expwy	Кеер	B , Q20, Q60
34	Jamaica Av/138 St	Кеер	B , Q20, Q60
	Jamaica Av/139 St	Removed to improve speed & reliability	
35	Jamaica Av/144 Pl	Кеер	
36	Jamaica Av/147 Pl	Кеер	E O Z , Q1, Q6, Q8, Q9, Q20, Q24, Q30, Q31, Q40, Q41, Q43, Q44-SBS, Q60, Q75, Q83
37	Jamaica Av/150 St	Кеер	Q6, Q8, Q9, Q20, Q24, Q25, Q30, Q31, Q42, Q44-SBS, Q54, Q65, Q75, Q83, Q84, Q112, Q115
38	Jamaica Av/Parsons Blvd	Кеер	 Q20, Q4, Q5, Q6, Q8, Q9, Q20, Q25, Q30, Q31, Q42, Q65, Q75, Q85, Q86, Q87, Q89, Q110, Q111, Q112, Q113, Q114, Q115
	Jamaica Av/160 St	Removed to improve speed & reliability	
39	Jamaica Av/Guy R Brewer Blvd	Кеер	Q6, Q8, Q9, Q20, Q30, Q31, Q41, Q75, Q112, Q115
40	Jamaica Av/165 St	Кеер	Q4, Q5, Q6, Q8, Q17, Q20, Q30, Q31, Q41, Q42, Q44-SBS, Q75, Q83, Q84, Q85, Q86, Q87, Q89
	Jamaica Av/168 St	Removed to improve speed & reliability	
41	170 St/Jamaica Av	Кеер	Q2, Q3, Q6, Q8, Q9, Q36, Q41, Q76, Q77, Q82, Q110

WESTBOUND to Broadway Junction

1	Jamaica Av/170 St	Кеер	Q2, Q3, Q6, Q8, Q9, Q36, Q41, Q76, Q77, Q82, Q110
	Jamaica Av/169 St	Removed to improve speed & reliability	
2	Jamaica Av/165 St	Кеер	Q4, Q5, Q6, Q8, Q17, Q20, Q30, Q31, Q41, Q42, Q44-SBS, Q75, Q83, Q84, Q85, Q86, Q87, Q89

WESTBOUND to Broadway Junction

On	Street/At Street	Proposal Note	Connections
3	Jamaica Av/161St	Кеер	Q4, Q5, Q6, Q8, Q9, Q20, Q25, Q30, Q31, Q41, Q42, Q54, Q65, Q75, Q85, Q86, Q87, Q89, Q111, Q112, Q113, Q114, Q115
4	Jamaica Av/Parsons Blvd	Кеер	 Q20, Q24, Q25, Q6, Q8, Q9, Q20, Q24, Q25, Q30, Q31, Q42, Q44-SBS, Q65, Q75, Q83, Q84, Q85, Q86, Q87, Q89, Q111, Q112, Q113, Q114, Q115, Q110, Q54, Q56
5	Jamaica Av/150 St	Кеер	Q6, Q8, Q9, Q20, Q24, Q25, Q30, Q42, Q44-SBS, Q65, Q75, Q83, Q84, Q112, Q115
6	Jamaica Av/146 St	Кеер	E 0 2 , Q1, Q6, Q8, Q9, Q20, Q24, Q30, Q31, Q40, Q41, Q43, Q44-SBS, Q60, Q75
7	Jamaica Av/144 St	Кеер	Q54
8	Jamaica Av/Queens Blvd	Кеер	Q20,Q60
	Jamaica Av/Van Wyck Expwy	Removed to improve speed & reliability	
9	Jamaica Av/Metropolitan Av	Кеер	G
	Jamaica Av/132 St	Removed to improve speed & reliability	
10	Jamaica Av/129 St	Кеер	Q54
	Jamaica Av/127 St	Removed to improve speed & reliability	
11	Jamaica Av/124 St	Кеер	00
	Jamaica Av/122 St	Removed to improve speed & reliability	
12	Jamaica Av/Lefferts Blvd	Кеер	🖲 🙋, Q10, Q55, Q80, QM18
	Jamaica Av/118 St	Removed to improve speed & reliability	
	Jamaica Av/116 St	Removed to improve speed & reliability	
13	Jamaica Av/115 St	New stop location	1 , Q55
	Jamaica Av/114 St	Removed to improve speed & reliability	
14	Jamaica Av/112 St	Кеер	J ,Q37
	Jamaica Av/110 St	Removed to improve speed & reliability	
15	Jamaica Av/108 St	Кеер	
	Jamaica Av/106 St	Removed to improve speed & reliability	
16	Jamaica Av/104 St	Кеер	02
	Jamaica Av/102 St	Removed to improve speed & reliability	
17	Jamaica Av/98 St	Кеер	
	Jamaica Av/96 St	Removed to improve speed & reliability	
	Jamaica Av/94 St	Removed to improve speed & reliability	
18	Jamaica Av/Woodhaven Blvd E	Кеер	0, Q11, Q52-SBS, Q53- SBS, QM15
19	Jamaica Av/Woodhaven Blvd W	Кеер	1 2 , Q11, Q52-SBS, Q53- SBS, QM15

WESTBOUND to Broadway Junction

On	Street/At Street	Proposal Note	Connections
	Jamaica Av/90 St	Removed to improve speed & reliability	
20	Jamaica Av/88 St	Кеер	
	Jamaica Av/86 St	Removed to improve speed & reliability	
21	Jamaica Av/Forest Pkwy	Кеер	
	Jamaica Av/80 St	Removed to improve speed & reliability	
22	Jamaica Av/78 St	Кеер	
	Jamaica Av/76 St	Removed to improve speed & reliability	
	Jamaica Av/Dexter Ct	Removed to improve speed & reliability	
23	Jamaica Av/Eldert Ln	Кеер	00
24	Jamaica Av/Lincoln Av	Кеер	1 , B13
25	Jamaica Av/Hemlock St	Кеер	1 , B13
26	Jamaica Av/Crescent St	Кеер	1 , B13
27	Jamaica Av/Cypress Hills St	Кеер	B13
28	Jamaica Av/Richmond St	Кеер	
29	Jamaica Av/Norwood Av	Кеер	
30	Jamaica Av/Shepherd Av	Кеер	
31	Jamaica Av/Linwood St	Кеер	
32	Jamaica Av/Cleveland St	Кеер	
33	Jamaica Av/Warwick St	Кеер	
34	Jamaica Av/Barbey St	Кеер	
35	Jamaica Av/Hendrix St	Кеер	
36	Jamaica Av/Miller Av	Кеер	
37	Jamaica Av/Marginal St E	Кеер	1 2 , B20, B83, Q24
38	Jamaica Av/Fanchon Pl	Кеер	1 2 , B12, B25
39	Broadway/Jamaica Av	Кеер	J Z , B12, B20, B25, Q24
40	Van Sinderen Av/Fulton St	Кеер	A C D Z D , B20, B25, B83, Q24

LIMITED

Q58 Flushing – Corona – Ridgewood

PROPOSED ROUTE SUMMARY

The Q58 will maintain its existing routing between Flushing and Ridgewood. The new Q98 will complement the Q58 with a more direct connection between the two terminals via Horace Harding Expwy.

What's changed since the Proposed Final Plan?

😔 🛛 Minor stop balancing

Restored some off-peak weekday and weekend trips in response to public feedback

EXISTING ROUTES

Q58

PROPOSED CONNECTIONS

LIRR

B13, B20, B26, B38, B52, B54, B57, Q14, Q17, Q18, Q20, Q23, Q25, Q26, Q27, Q29, Q38, Q39, Q44-SBS, Q47, Q53-SBS, Q54, Q55, Q59, Q60, Q65, Q67, Q72, Q88, Q98

AVERAGE STOP SPACING

Existing: 694 ft

Proposed: 1,366 ft

PROPOSED FREQUENCIES* AND HOURS OF OPERATION

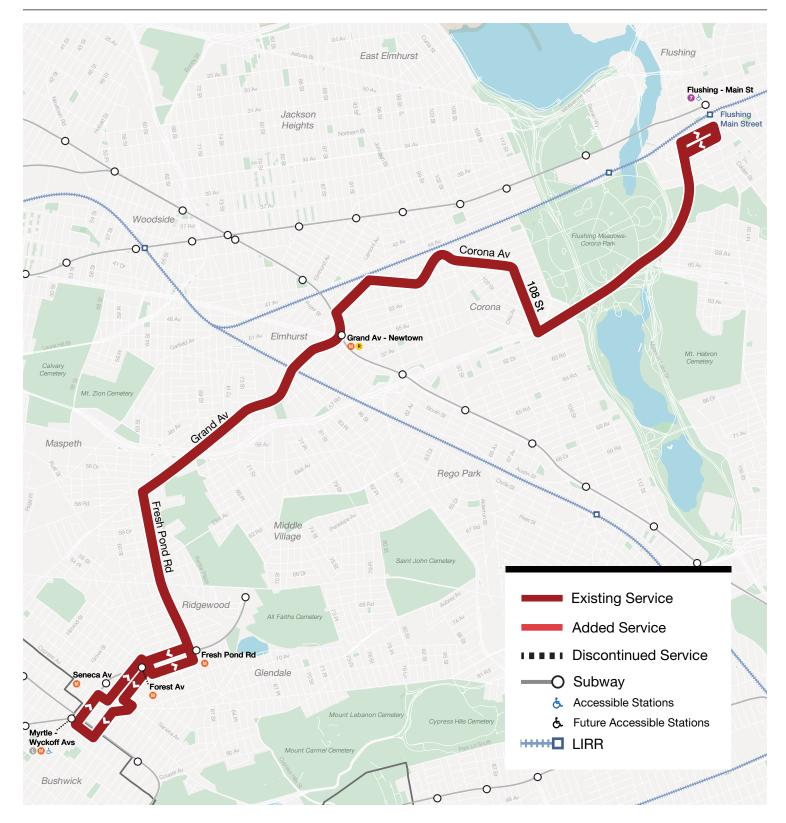
	Service Span	Overnight	Early Morning	AM Peak	Midday	PM Peak	Evening	Late Evening
WEEKDAY		12 am - 4 am	4 am - 6 am	6 am - 9 am	9 am - 3 pm	3 pm - 7 pm	7 pm - 9 pm	9 pm - 12 am
Existing	24 hours	24	4	3	4	4	4	9
Proposed	24 hours	34	7	5	7	6	8	11
SATURDAY								
Existing	24 hours	27	9	5	5	5	6	9
Proposed	24 hours	40	8	8	8	8	9	13
SUNDAY								
Existing	24 hours	34	20	8	5	5	7	11
Proposed	24 hours	40	17	9	8	9	12	15

*Frequencies indicate how often the bus arrives on average in the peak direction in minutes.

no change added service reduced service

LIMITED

Q58 Flushing – Corona – Ridgewood



Q58 Flushing – Corona – Ridgewood

EASTBOUND to Flushing

On	Street/At Street	Proposal Note	Connections	
1	Palmetto St/Wyckoff Av	Кеер	🕕 🚺, B13, B52, B54, Q55	
	Cypress Av/Palmetto St	Removed to improve speed & reliability		
2	Madison St/Cypress Av	Кеер	M, B38, Q55	
	Madison St/Seneca Av	Removed to improve speed & reliability		
3	Madison St/Onderdonk Av	Кеер	M, B38	
	Madison St/Woodward Av	Removed to improve speed & reliability		
	Madison St/Fairview Av	Removed to improve speed & reliability		
4	Fairview Av/Putnam Av	Newstoplocation	M, B13, B20, Q14, Q39	
	Fairview Av/Forest Av	Removed to improve speed & reliability		
	67 Av/60 St	Removed to improve speed & reliability		
	67 Av/Fresh Pond Rd	Removed to improve speed & reliability		
5	Fresh Pond Rd/Putnam Av	Кеер	(M), B13, B20	
	Fresh Pond Rd/Woodbine St	Removed to improve speed & reliability		
6	Fresh Pond Rd/Linden St	Кеер		
7	Fresh Pond Rd/Bleecker St	Кеер	Q38, Q54, Q67	
	Fresh Pond Rd/Eliot Av	Removed to improve speed & reliability		
8	Fresh Pond Rd/60 Rd	Кеер	Q14, QM24, QM25, QM34	
	Fresh Pond Rd/59 Dr	Removed to improve speed & reliability		
	Fresh Pond Rd/59 Av	Removed to improve speed & reliability		
9	Fresh Pond Rd/Flushing Av	Кеер	B57, Q39, Q59	
	Flushing Av/64 St	Removed to improve speed & reliability		
10	Grand Av/66 St	Кеер	Q18,Q67	
	Grand Av/Queens Midtown Expwy	Removed to improve speed & reliability		
11	Grand Av/69 Pl	Кеер	Q18,Q67	
12	Grand Av/71St	Кеер		
	Grand Av/73 Pl	Removed to improve speed & reliability		
13	Grand Av/74 St	Кеер	Q47	
	Grand Av/79 St	Removed to improve speed & reliability		
14	Grand Av/84 St	Кеер		
	Grand Av/Haspel St	Removed to improve speed & reliability		
15	Grand Av/Van Horn St	Кеер	Q60, Q98	
16	Grand Av/Queens Blvd	Кеер	🚺 R, Q53-SBS, Q60	
17	Broadway/Queens Blvd	Кеер	() R, Q53-SBS, Q59, Q60, Q98	
18	Broadway/Corona Av	Кеер	Q53-SBS	
	Corona Av/88 St	Removed to improve speed & reliability		
	Corona Av/90 St	Removed to improve speed & reliability		
19	Corona Av/91 Pl	Кеер		

EASTBOUND to Flushing

On	Street/At Street	Proposal Note	Connections
	Corona Av/93 St	Removed to improve speed & reliability	
	Corona Av/94 St	Removed to improve speed & reliability	
20	Corona Av/Junction Blvd	Кеер	Q72
	Corona Av/Alstyne Av	Removed to improve speed & reliability	
21	Corona Av/98 Pl	Кеер	Q14
22	Corona Av/102 St	Кеер	Q14
	Corona Av/104 St	Removed to improve speed & reliability	
23	Corona Av/51 Av	Кеер	Q23
	108 St/53 Av	Removed to improve speed & reliability	
	108 St/Martense Av	Removed to improve speed & reliability	
24	108 St/Otis Av	New stop location	
	108 St/Waldron St	Removed to improve speed & reliability	
25	108 St/Horace Harding Expwy N	Кеер	Q88, Q98, QM10, QM11, QM40
	College Pt Blvd/Horace Harding Expwy	Removed to improve speed & reliability	
26	College Pt Blvd/58 Rd	Кеер	
	College Pt Blvd/57 Rd	Removed to improve speed & reliability	
	College Pt Blvd/Booth Memorial Av	Removed to improve speed & reliability	
27	College Pt Blvd/Avery Av	Кеер	Q98
	College Pt Blvd/Maple Av	Кеер	Q58
28	41 Rd/College Pt Blvd	Кеер	Q98
29	41 Rd/Main St	Кеер	LIRR, Q17, Q20, Q25, Q26, Q27, Q44-SBS, Q65

WESTBOUND to Ridgewood

	41Rd/MainSt	Remove to improve speed & reliability	
1	Sanford Av/Main St	Newstoplocation	Q17, Q20, Q25, Q26, Q27, Q44- SBS, Q65
2	College Pt Blvd/Sanford Av	Кеер	
	College Pt Blvd/Fowler Av	Removed to improve speed & reliability	
3	College Pt Blvd/Fowler Av	Newstoplocation	
	College Pt Blvd/Van Wyck Expwy Exit	Removed to improve speed & reliability	
4	College Pt Blvd/58 Av	Кеер	
	College Pt Blvd/59 Av	Removed to improve speed & reliability	
	Horace Harding Exp/Waldron St	Removed to improve speed & reliability	
5	108 St/Horace Harding Expwy N	Кеер	Q88, Q98, QM10, QM11, QM40
	108 St/Waldron St	Removed to improve speed & reliability	
6	108 St/Van Cleef St	Кеер	
	108 St/Martense Av	Removed to improve speed & reliability	
7	Corona Av/51 Av	Кеер	Q23
	Corona Av/104 St	Removed to improve speed & reliability	
8	Corona Av/102 St	Кеер	Q14

Queens Bus Network Redesign

WESTBOUND to Ridgewood

On	Street/At Street	Proposal Note	Connections
9	Corona Av/National St	Кеер	Q14
	Corona Av/46 Av	Removed to improve speed & reliability	
10	Corona Av/Junction Blvd	Кеер	Q72
	Corona Av/94 St	Removed to improve speed & reliability	
11	Corona Av/91 Pl	Кеер	Q29
	Corona Av/90 St	Removed to improve speed & reliability	
	Corona Av/88 St	Removed to improve speed & reliability	
12	Broadway/Corona Av	Кеер	Q53-SBS,Q60
13	Broadway/Queens Blvd	Кеер	
14	Grand Av/Queens Blvd	Кеер	M R, Q53-SBS, Q60
15	Grand Av/Goldsmith St	Кеер	Q60
	Grand Av/Haspel St	Removed to improve speed & reliability	
16	Grand Av/Calamus Av	Кеер	
	Grand Av/82 St	Removed to improve speed & reliability	
	Grand Av/79 St	Removed to improve speed & reliability	
17	Grand Av/74 St	Кеер	
	Grand Av/73 St	Removed to improve speed & reliability	
18	Grand Av/72 St	Кеер	
19	Grand Av/69 Pl	Кеер	Q18,Q67
	Grand Av/Borden Av	Removed to improve speed & reliability	
	Grand Av/Queens Midtown Expwy	Removed to improve speed & reliability	
20	Grand Av/Hamilton Pl	Кеер	Q18,Q67
	Grand Av/Remsen Pl	Removed to improve speed & reliability	
	Flushing Av/64 St	Removed to improve speed & reliability	
21	Fresh Pond Rd/Flushing Av	Кеер	B57,Q39,Q59
	Fresh Pond Rd/59 Av	Removed to improve speed & reliability	
	Fresh Pond Rd/59 Dr	Removed to improve speed & reliability	
22	Fresh Pond Rd/60 Av	Кеер	Q39
	Fresh Pond Rd/Eliot Av	Removed to improve speed & reliability	
23	Fresh Pond Rd/Metropolitan Av	Кеер	Q38,Q54,Q67
24	Fresh Pond Rd/Grove St	Кеер	
	Fresh Pond Rd/Palmetto St	Removed to improve speed & reliability	
25	Putnam Av/Fresh Pond Rd	Кеер	0, QM24, QM25, QM34
26	Putnam Av/Forest Av	Кеер	(,Q14,Q39
	Putnam Av/Woodward Av	Removed to improve speed & reliability	
27	Putnam Av/Onderdonk Av	Кеер	B38,Q55
	Seneca Av/Cornelia St	Removed to improve speed & reliability	
28	Putnam Av/Myrtle Av	Кеер	B26,Q55
	Putnam Av/Wyckoff Av	Removed to improve speed & reliability	
29	Palmetto St/Wyckoff Av	Keep	D () , B13, B26, B54, Q55

LOCAL

Q59 Grand Avenue / Grand Street Service between Rego Park and Williamsburg

PROPOSED ROUTE SUMMARY

The Q59 will maintain its existing routing between Rego Park and Williamsburg.

What's changed since the Proposed Final Plan?



Existing routing in Queens restored pending NYC DOT Queens Blvd Capital Project changes



Changes to the Q59 in Brooklyn will be part of the Brooklyn Bus Network Redesign

EXISTING ROUTES

Q59

PROPOSED CONNECTIONS

G J Z L M R

B24, B32, B39, B43, B44, B44-SBS, B46, B48, B57, B60, B62, Q11, Q14, Q18, Q29, Q38, Q39, Q47, Q52-SBS, Q53-SBS, Q54, Q58, Q60, Q67, Q72, Q88, Q98

AVERAGE STOP SPACING

Existing:831ft

Proposed: 1,015 ft

PROPOSED FREQUENCIES* AND HOURS OF OPERATION

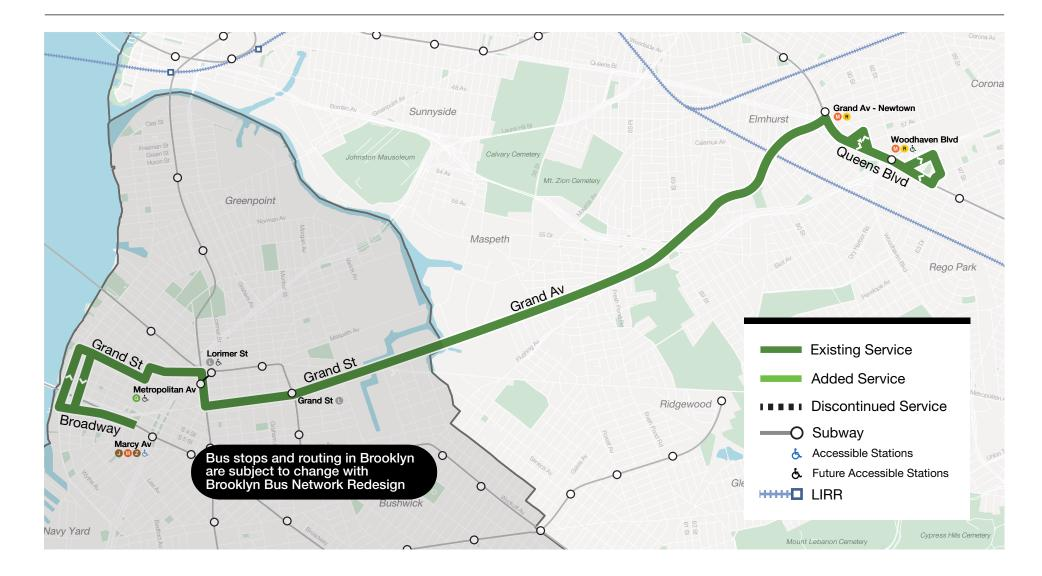
	Service Span	Overnight	Early Morning	AM Peak	Midday	PM Peak	Evening	Late Evening
WEEKDAY		12 am - 4 am	4 am - 6 am	6 am - 9 am	9 am - 3 pm	3 pm - 7 pm	7 pm - 9 pm	9 pm - 12 am
Existing	24 hours	40	20	11	18	11	17	23
Proposed	24 hours	40	20	11	18	11	17	23
SATURDAY								
Existing	24 hours	40	30	20	16	12	13	23
Proposed	24 hours	40	30	20	16	12	13	23
SUNDAY								-
Existing	24 hours	40	40	30	17	13	24	30
Proposed	24 hours	40	40	30	17	13	24	30

*Frequencies indicate how often the bus arrives on average in the peak direction in minutes.

no change added service reduced service



Q59 Grand Avenue / Grand Street Service between Rego Park and Williamsburg



Q59 Grand Avenue / Grand Street

EASTBOUND to Rego Park

On	Street/At Street	Proposal Note	Connections
1	Broadway/RoeblingSt	Кеер	B24, B39, B44, B44-SBS, B46, B60, Q54
2	Broadway/Bedford Av	Кеер	B62
3	Broadway/Wythe Av	Кеер	
4	Kent Av/S6St	Кеер	
5	Kent Av/S3St	Кеер	
6	Kent Av/S1St	Кеер	
7	Grand St/Wythe Av	Кеер	B32
8	Grand St/Bedford Av	Кеер	B62
9	Roebling St/Grand St	Кеер	B62
10	Metropolitan Av/Havemeyer St	Кеер	B24
11	Metropolitan Av/Rodney St	Кеер	GD ,B24
12	Grand St/Union Av	Кеер	G ,B48
13	Grand St/Lorimer St	Кеер	B48
14	Grand St/Graham Av	Кеер	B43
15	Grand St/Bushwick Av	Кеер	0
16	Grand St/Waterbury St	Кеер	0
17	Grand St/Morgan Av	Кеер	
18	Grand St/Metropolitan Av Bridge	Кеер	
19	Grand St/Stewart Av	New stop location	Q54
	Gardner Av/Grand St	Removed due to new routing	
20	Grand St/Grand St Bridge	Кеер	
	Grand Av/47 St	Removed to improve speed & reliability	
21	Grand Av/Page Pl	Кеер	
22	Grand Av/54 St	Кеер	
	Grand Av/56 St	Removed to improve speed & reliability	
23	Grand Av/Rust St	Кеер	
24	Grand Av/59 St	Кеер	B57
	Grand Av/58 Av	Removed to improve speed & reliability	
25	Grand Av/61St	Кеер	B57, Q39, Q58, Q98
	Grand Av/64 St	Removed to improve speed & reliability	
26	Flushing Av/64 St	Added at existing bus stop	B57, Q58, Q98
27	Grand Av/66 St	Кеер	Q18,Q67
	Grand Av/Queens Midtown Expwy	Removed to improve speed & reliability	
28	Grand Av/69 Pl	Кеер	Q18,Q67
29	Grand Av/71St	Кеер	
30	Grand Av/73 Pl	Кеер	Q58, Q98
31	Grand Av/74 St	Кеер	Q47

EASTBOUND to Rego Park

On	Street/At Street	Proposal Note	Connections
32	Grand Av/79 St	Кеер	Q58,Q98
33	Grand Av/84 St	Кеер	
	Grand Av/Haspel St	Removed to improve speed & reliability	
34	Grand Av/Van Horn St	Кеер	Q60, Q98
35	Grand Av/Queens Blvd	Кеер	🚺 R, Q53-SBS, Q60
36	Queens Blvd/55 Av	Кеер	🚺 R, Q58, Q98
	Queens Blvd/56 Av	Removed to improve speed & reliability	
37	Queens Blvd/Woodhaven Blvd	Кеер	 R, Q11, Q14, Q29, Q52-SBS, Q53-SBS, Q88, QM10, QM11, QM12, QM40, QM42
38	Horace Harding Expwy/Queens Blvd	Кеер	🚺 R, Q14, Q60
39	Junction Blvd/Horace Harding Expwy	Кеер	Q38, Q88, QM11, QM12, QM42

1	Queens Blvd/62 Dr	Кеер	Q38, Q60, Q72
2	Queens Blvd/59 Av	Кеер	 R, Q11, Q14, Q29, Q52-SBS, Q53-SBS, Q88, QM10, QM11, QM12, QM40, QM42, QM63
	90 St/57 Av	Removed to improve speed & reliability	
3	56 Av/Queens Blvd	Кеер	Q29, Q60
4	Grand Av/Queens Blvd	Кеер	🚺 R, Q53-SBS, Q60
5	Grand Av/Goldsmith St	Кеер	Q60
	Grand Av/Haspel St	Removed to improve speed & reliability	
6	Grand Av/Calamus Av	Кеер	
	Grand Av/82 St	Removed to improve speed & reliability	
7	Grand Av/79 St	Кеер	Q47, Q58, Q98
8	Grand Av/74 St	Кеер	
9	Grand Av/73 St	Кеер	Q58,Q98
10	Grand Av/72 St	Кеер	
11	Grand Av/69 Pl	Кеер	Q18,Q67
	Grand Av/Borden Av	Removed to improve speed & reliability	
	Grand Av/Queens Midtown Expwy	Removed to improve speed & reliability	
12	Grand Av/Hamilton Pl	Кеер	Q18,Q67
	Grand Av/Remsen Pl	Removed to improve speed & reliability	
13	Grand Av/Maspeth Av	Кеер	B57, Q39, Q58, Q98
14	Grand Av/61St	Кеер	B57, Q39, Q58, Q98
	Grand Av/58 Av	Removed to improve speed & reliability	
15	Grand Av/59 St	Кеер	B57
16	Grand Av/Rust St	Кеер	Q39
17	Grand Av/54 St	Кеер	
18	Grand Av/Page Pl	Кеер	
	Grand Av/47 St	Removed to improve speed & reliability	

On	Street/At Street	Proposal Note	Connections
19	Grand St/Grand St Bridge	Кеер	
20	Grand St/Gardner Av	Кеер	Q54
21	Grand St/Metropolitan Av Br	Keep	Q54
22	Grand St/Morgan Av	Keep	
23	Grand St/Olive St	Кеер	0
24	Grand St/Bushwick Av	Keep	B 43
25	Grand St/Graham Av	Keep	B43
26	Grand St/Lorimer St	Keep	B48
27	Grand St/Union Av	Keep	G , B48
28	Metropolitan Av/Macri Sq	Keep	6, 0
29	Metropolitan Av/N5St	Кеер	B24
30	Grand St/Roebling St	Keep	B62
31	Grand St/Bedford Av	Keep	B62
32	Wythe Av/Grand St	Keep	B32
33	Wythe Av/S3St	Keep	
34	Wythe Av/S5St	Keep	
35	Broadway/Wythe Av	Кеер	
36	Broadway/Bedford Av	Кеер	B62
37	Broadway/RoeblingSt	Кеер	J M Z , B24, B39, B44, B44- SBS, B46, B60, B62, Q54

LOCAL

Q60 Queens Boulevard Service between South Jamaica and the Upper East Side

PROPOSED ROUTE SUMMARY

The Q60 will mostly maintain its existing routing except for a minor change approaching the Queensboro Bridge to avoid congestion. Bus stop locations on Queens Blvd are under further review as part of the NYC DOT Queens Blvd Capital Project.

What's changed since the Proposed Final Plan?

Minor stop changes in response to public feedback

EXISTING ROUTES

Q60

PROPOSED CONNECTIONS

LIRR

AirTrain JFK

B24, M15, Q1, Q6, Q8, Q9, Q10, Q11, Q14, Q18, Q20, Q23, Q24, Q25, Q29, Q30, Q31, Q32, Q37, Q38, Q39, Q40, Q41, Q43, Q44-SBS, Q45, Q46, Q47, Q48, Q52-SBS, Q53-SBS, Q54, Q56, Q58, Q59, Q63, Q64, Q65, Q66, Q69, Q72, Q74, Q75, Q80, Q88, Q98, Q100, Q101, Q102, Q104, Q112

AVERAGE STOP SPACING

Existing: 919 ft

Proposed: 1,130 ft

PROPOSED FREQUENCIES* AND HOURS OF OPERATION

	Service Span	Overnight	Early Morning	AM Peak	Midday	PM Peak	Evening	Late Evening
WEEKDAY		12 am - 4 am	4 am - 6 am	6 am - 9 am	9 am - 3 pm	3 pm - 7 pm	7 pm - 9 pm	9 pm - 12 am
Existing	24 hours	30	17	8	9	8	8	18
Proposed	24 hours	30	17	8	9	8	8	18
SATURDAY								
Existing	24 hours	30	20	12	10	10	12	18
Proposed	24 hours	30	20	12	10	10	12	18
SUNDAY								
Existing	24 hours	24	24	15	11	11	12	20
Proposed	24 hours	30	30	15	12	12	12	20
-								

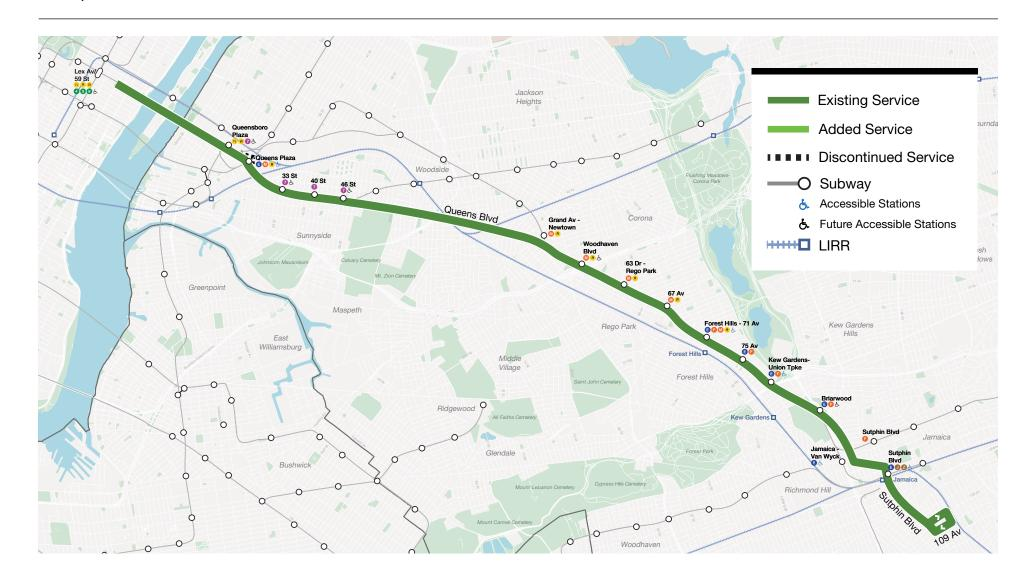
*Frequencies indicate how often the bus arrives on average in the peak direction in minutes.

no change added service reduced service

Queens Bus Network Redesign



Q60 Queens Boulevard Service between South Jamaica and the Upper East Side



Q60 Queens Boulevard

EASTBOUND to South Jamaica

On	Street/At Street	Proposal Note	Connections
1	E60St/2Av	Кеер	M15, Q32
2	Queens Plaza S/28 St	Кеер	N W 7 E M R , Q39, Q63, Q66, Q69, Q100, Q101, Q102
3	Queens Blvd/Skillman Av	Кеер	Q39
4	Queens Blvd/35St	Кеер	0
5	Queens Blvd/38 St	Кеер	0
6	Queens Blvd/41St	Кеер	0
7	Queens Blvd/44 St	Кеер	7, B24, Q104
8	Queens Blvd/46 St	Кеер	7, B24, Q104
	Queens Blvd/48 St	Removed to improve speed & reliability	
9	Queens Blvd/52 St	Кеер	7 Q32
	Queens Blvd/56 St	Removed to improve speed & reliability	
10	Queens Blvd/58 St	Кеер	
11	Queens Blvd/60 St	Кеер	
12	Queens Blvd/61St	Кеер	Q18
13	Queens Blvd/65 Pl	Кеер	Q18
14	Queens Blvd/69 St	Кеер	Q47
15	Queens Blvd/72 St	Кеер	
16	Queens Blvd/Ireland St	Кеер	
17	Queens Blvd/51 Av	Кеер	
18	Queens Blvd/Goldsmith St	Кеер	Q53-SBS, Q58, Q59, Q98
19	Queens Blvd/Grand Av	Кеер	() R, Q53-SBS, Q58, Q59, Q98
20	Queens Blvd/55 Av	Кеер	M R, Q58, Q98
21	Queens Blvd/Woodhaven Blvd	Кеер	 R, Q11, Q14, Q29, Q52-SBS, Q53-SBS, Q88, QM10, QM11, QM12, QM40, QM42
22	Queens Blvd/Eliot Av	Кеер	M R, Q59
23	Queens Blvd/63 Av	Кеер	Q59, Q72, QM10, QM11, QM18, QM40
24	Queens Blvd/63 Dr	Кеер	() (R), Q38, Q72, QM10, QM11, QM40
25	Queens Blvd/65 Rd	Кеер	QM11
	Queens Blvd/66 Av	Removed to improve speed & reliability	
26	Queens Blvd/67 Av	Кеер	
	Queens Blvd/67 Dr	Removed to improve speed & reliability	
27	Queens Blvd/68 Dr	Кеер	Q23, QM4, QM12, QM42, QM44

EASTBOUND to South Jamaica

On	Street/At Street	Proposal Note	Connections
28	Queens Blvd/Yellowstone Blvd	Кеер	Q23, Q74, QM4, QM12, QM42, QM44
29	Queens Blvd/71 Av	Кеер	E D W R , LIRR, Q23, Q64, Q74
	Queens Blvd/72 Av	Removed to improve speed & reliability	
30	Queens Blvd/Ascan Av	Кеер	B B
	Queens Blvd/75 Av	Removed to improve speed & reliability	
31	Queens Blvd/76 Av	Кеер	
32	Queens Blvd/77 Av	Кеер	Q45, Q46, Q48, QM18, QM63, QM64, QM65, QM68
33	Queens Blvd/Union Tpke	Кеер	(E) , Q10, Q37, Q45, Q46, Q48, Q80
34	Queens Blvd/80 Rd	Кеер	E , Q10, Q37, Q45, Q46, Q48, Q80, QM18, QM63, QM64, QM65, QM68
35	Queens Blvd/83 Av	Кеер	QM18, QM64, QM68
36	Queens Blvd/Main St	Кеер	E , Q44-SBS, QM21, QM65
	Queens Blvd/86 Av	Removed to improve speed & reliability	
37	Queens Blvd/87 Av	Кеер	
	Queens Blvd/Hillside Av	Removed to improve speed & reliability	
38	Queens Blvd/Jamaica Av	Кеер	() , Q54, Q56
	Jamaica Av/139 St	Removed to improve speed & reliability	
39	Jamaica Av/144 Pl	Added at existing bus stop	
40	Sutphin Blvd/91 Av	Кеер	E O Z , LIRR, Q1, Q6, Q8, Q9, Q20, Q24, Q30, Q31, Q40, Q41, Q43, Q44-SBS, Q54, Q56, Q75
41	Sutphin Blvd/97 Av	Кеер	Q24, Q25, Q40, Q65, Q112
42	Sutphin Blvd/Liberty Av	Кеер	Q8, Q9, Q112
43	Sutphin Blvd/Tuskegee Airmen Wy	Кеер	Q112
	Sutphin Blvd/Lakewood Av	Removed to improve speed & reliability	
44	108 Av/Sutphin Blvd	Кеер	Q6
	108 Av/157 St	Removed to improve speed & reliability	
45	157 St/109 Av	Кеер	

WESTBOUND to the Upper East Side

1	109 Av/157 St	Кеер	
2	Sutphin Blvd/109 Av	Кеер	
3	Sutphin Blvd/Yates Rd	Кеер	Q6, Q41
4	Sutphin Blvd/Tuskegee Airmen Wy	Кеер	Q40, Q112
5	Sutphin Blvd/Liberty Av	Кеер	Q8, Q9, Q112
6	Sutphin Blvd/95 Av	Кеер	AirTrain JFK, Q9, Q24, Q25, Q65

WESTBOUND to the Upper East Side

On	Street/At Street	Proposal Note	Connections
7	Sutphin Blvd/Archer Av	Кеер	 Image: Constraint of the system of the system
8	Jamaica Av/144 St	Кеер	Q54
9	Queens Blvd/Jamaica Av	Кеер	E ,Q54,Q56
10	Queens Blvd/87 Av	Кеер	
	Queens Blvd/86 Av	Removed to improve speed & reliability	
11	Queens Blvd/Main St	Кеер	🕒 🕞, Q20, Q44-SBS
12	Queens Blvd/Hoover Av	Кеер	QM18, QM21, QM63, QM64, QM65, QM68
	Queens Blvd/82 Av	Removed to improve speed & reliability	
13	Queens Blvd/Union Tpke	Кеер	E B, Q10, Q37, Q45, Q46, Q48, Q80, QM18, QM63, QM64, QM65, QM68
14	Queens Blvd/78 Av	Кеер	E , Q37, Q45, Q46, Q48
15	Queens Blvd/76 Rd	Кеер	80
	Queens Blvd/75 Av	Removed to improve speed & reliability	
16	Queens Blvd/72 Dr	Кеер	
	Queens Blvd/72 Av	Removed to improve speed & reliability	
17	Queens Blvd/108 St	Кеер	E B M R, Q23, Q64, Q74, QM4, QM11, QM18, QM44
18	Queens Blvd/70 Av	Кеер	E B M R, Q23, Q64, Q74, QM4, QM12, QM42, QM44
19	Queens Blvd/68 Dr	Кеер	QM4, QM12, QM42, QM44
	Queens Blvd/67 Rd	Removed to improve speed & reliability	
20	Queens Blvd/67 Av	Кеер	MR
21	Queens Blvd/65 Av	Кеер	QM11
22	Queens Blvd/63 Dr	Кеер	(M) (R), Q38, Q72, QM10, QM11, QM40
23	Queens Blvd/62 Dr	Кеер	Q38, Q59, Q72
24	Queens Blvd/59 Av	Кеер	M R, Q11, Q14, Q29, Q52-SBS, Q53-SBS, Q88, QM10, QM11, QM12, QM40, QM42, QM63
25	Queens Blvd/56 Av	Кеер	Q29,Q59
26	Queens Blvd/Reeder St	Кеер	M R, Q53-SBS, Q58, Q59, Q98
27	Queens Blvd/Van Loon St	Кеер	M R, Q53-SBS, Q58, Q59, Q98
28	Queens Blvd/Cornish Av	Кеер	
29	Queens Blvd/74 St	Кеер	
30	Queens Blvd/70 St	Keep	Q47
31	Queens Blvd/69 St	Keep	Q47

WESTBOUND to the Upper East Side

On	Street/At Street	Proposal Note	Connections
32	Queens Blvd/65 Pl	Кеер	Q18
33	Queens Blvd/63 St	Кеер	
34	Queens Blvd/60 St	Кеер	
35	Queens Blvd/58 St	Кеер	
	Queens Blvd/55 St	Removed to improve speed & reliability	
36	Queens Blvd/52 St	Кеер	7 ,Q32
37	Queens Blvd/48 St	Кеер	7, B24, Q104
38	Queens Blvd/45 St	Кеер	7, B24, Q104
39	Queens Blvd/41St	Кеер	0
	Queens Blvd/39 Pl	Removed to improve speed & reliability	
40	Queens Blvd/39 St	New stop location	0
	Queens Blvd/38 St	Removed to improve speed & reliability	
41	Queens Blvd/35 St	Кеер	0
	Queens Blvd/33 St	Removed to improve speed & reliability	
42	Queens Blvd/Skillman Blvd	Кеер	Q39
43	Queens Blvd/Queens Plaza E	Кеер	E 🕼 R, Q39, Q63, Q66, Q69, Q100, Q101, Q102
	Queens Plaza N/29 St	Removed due to new routing	
	Queens Plaza N/27 St	Removed due to new routing	
44	E60St/2Av	Кеер	M15,Q32



Q61 Beechhurst – Flushing

PROPOSED ROUTE SUMMARY

The new Q61 will connect Beechhurst to Flushing, providing new service along Willets Point Blvd. The route will replace existing Q15 service in Beechhurst and existing Q34 service in Linden Hill.

What's changed since the Proposed Final Plan?



Minor stop changes to improve accessibility

- New limited-stop routing replaces existing Q15 service in Beechhurst and existing Q34 service in Linden Hill
- Added new weekend service in Linden Hill

EXISTING ROUTES

Q15, Q34

PROPOSED CONNECTIONS

7

Q12, Q13, Q15, Q16, Q17, Q19, Q20, Q25, Q26, Q27, Q28, Q44-SBS, Q50, Q63, Q65, Q66, Q76, Q90

AVERAGE STOP SPACING

Existing: N/A

Proposed: 1,660 ft

PROPOSED FREQUENCIES* AND HOURS OF OPERATION

WEEKDAY			Early Morning	AM Peak	Midday	PM Peak	Evening	Late Evening
		12 am - 4 am	4 am - 6 am	6 am - 9 am	9 am - 3 pm	3 pm - 7 pm	7 pm - 9 pm	9 pm - 12 am
Existing	-	-	-	-	-	-	-	-
Proposed 4	:45 AM - 11:55 PM	-	20	12	14	12	13	18
SATURDAY								
Existing	-	-	-	-	-	-	-	-
Proposed 4	:55 AM - 1:00 AM	-	40	20	20	20	20	23
SUNDAY								
Existing	-	-	-	-	-	-	-	-
Proposed 4	:55 AM - 1:00 AM	-	30	20	20	20	20	23

*Frequencies indicate how often the bus arrives on average in the peak direction in minutes.

no change added service reduced service

LIMITED

Q61 Beechhurst – Flushing



Q61 Beechhurst – Flushing

EASTBOUND to Beechhurst

On	Street/At Street	Proposal Note	Connections
1	Main St/Roosevelt Av	Added at existing bus stop	7, Q12, Q13, Q15, Q16, Q17, Q19, Q20, Q25, Q26, Q27, Q28, Q44-SBS, Q63, Q65, Q66
2	Main St/Northern Blvd	Added at existing bus stop	Q17, Q19, Q26, Q63, Q66
3	Linden PI/35 Av	Added at existing bus stop	
4	Linden PI/32 Av	Added at existing bus stop	Q25,Q50
5	31 Rd/138 St	Added at existing bus stop	Q25, Q50, QM2, QM32
6	28 Av/141 St	Added at existing bus stop	Q20, Q44-SBS
7	Union St/Parsons Blvd	Added at existing bus stop	Q44-SBS
8	WIllets Pt Blvd/149 St	Added at existing bus stop	Q15
9	Willets Pt Blvd/154 St	Added at existing bus stop	
10	Francis Lewis Blvd/Willets Pt Blvd	New stop location	QM20
11	Francis Lewis Blvd/16 Av	Added at existing bus stop	
12	154 St/14 Av	Added at existing bus stop	
13	154 St/9 Av	Added at existing bus stop	
14	Powells Cove Blvd/157 St	Added at existing bus stop	
15	166 St/Powells Cove Blvd	Added at existing bus stop	QM2,QM32

WESTBOUND to Flushing

1	166 St/Powells Cove Blvd	Added at existing bus stop	
2	Powells Cove Blvd/159 St	Added at existing bus stop	
3	154 St/Powells Cove Blvd	Added at existing bus stop	
4	154 St/14 Av	Added at existing bus stop	
5	Cross Island Pkwy/Clintonville St	Added at existing bus stop	
6	Francis Lewis Blvd/17 Av	Added at existing bus stop	
7	Willets Pt Blvd/20 Rd	New stop location	Q76, QM20
8	Willets Pt Blvd/154 St	Added at existing bus stop	
9	Willets Pt Blvd/149 St	Added at existing bus stop	
10	Willets Pt Blvd/Parsons Blvd	Added at existing bus stop	Q20
11	Union St/26 Av	Added at existing bus stop	Q44-SBS, QM2, QM32
12	139 St/28 Rd	Added at existing bus stop	
13	Linden Pl/31 Rd	Added at existing bus stop	QM20
14	Linden Pl/35 Av	Added at existing bus stop	
15	Main St/Northern Blvd	Added at existing bus stop	Q17, Q19, Q44-SBS, Q63, Q66
16	39 Av/Lippman Plaza	Added at existing bus stop	7, Q12, Q13, Q15, Q17, Q20, Q25, Q26, Q27, Q44-SBS, Q50, Q65, Q90

RUSH

Q63 Northern Boulevard West Service between Flushing and Long Island City

PROPOSED ROUTE SUMMARY

The new Q63 will run the length of Northern Blvd between Flushing and Long Island City. The route will have limited-stop Rush service on Northern Blvd between Main St and 114 St and on Northern Blvd/Jackson Av between 49 St and Court Square. The Q66 will serve local stops between Main St and 114 St. The Q101 will serve local stops between 49 St and Court Square. The Q63 will make local stops between the Rush segments.

What's changed since the Proposed Final Plan?

Swapped route labels with Q66 in response to public feedback

EXISTING ROUTES

Q66

PROPOSED CONNECTIONS

7 🖪 G 🚺 R

LIRR

Q12, Q14, Q17, Q18, Q20, Q23, Q25, Q26, Q27, Q32, Q33, Q39, Q44-SBS, Q47, Q49, Q50, Q60, Q61, Q65, Q66, Q67, Q69, Q72, Q90, Q100, Q101, Q102, Q104

AVERAGE STOP SPACING

Existing: N/A

Proposed: 1,084 ft

PROPOSED FREQUENCIES* AND HOURS OF OPERATION

	Service Span	Overnight	Early Morning	AM Peak	Midday	PM Peak	Evening	Late Evening
WEEKDAY		12 am - 4 am	4 am - 6 am	6 am - 9 am	9 am - 3 pm	3 pm - 7 pm	7 pm - 9 pm	9 pm - 12 am
Existing	-	-	-	-	-	-	-	-
Proposed	4:45 AM - 12:45 AM	-	20	7	17	13	20	30
SATURDAY								
Existing	-	-	-	-	-	-	-	-
Proposed	5:45 AM - 12:45 AM	-	60	23	20	18	24	30
SUNDAY								
Existing	-	-	-	-	-	-	-	-
Proposed	5:45 AM - 12:45 AM	-	60	30	20	20	30	30

*Frequencies indicate how often the bus arrives on average in the peak direction in minutes.

no change added service reduced service



Q63 Northern Boulevard West Service between Flushing and Long Island City



Q63 Northern Boulevard West

EASTBOUND to Flushing

On Street/At Street		Proposal Note	Connections
1	Thomson Av/Jackson Av	Added at existing bus stop	7 G, Q39, Q67, Q101, Q102
2	Jackson Av/Orchard St	Added at existing bus stop	E 🕼 R, Q32, Q39, Q60, Q66, Q69, Q100
3	Northern Blvd/Standard Ln	Added at existing bus stop	
4	Northern Blvd/48 St	Added at existing bus stop	Q104
5	Northern Blvd/Woodside Av	Added at existing bus stop	Q18
6	Northern Blvd/54St	Added at existing bus stop	🚺 R ,Q18
7	Northern Blvd/60 St	Added at existing bus stop	
8	Northern Blvd/70 St	Added at existing bus stop	
9	Northern Blvd/74 St	Added at existing bus stop	Q47
10	Northern Blvd/78 St	Added at existing bus stop	Q32
11	Northern Blvd/82St	Added at existing bus stop	Q32,Q33
12	Northern Blvd/85 St	Added at existing bus stop	Q33
13	Northern Blvd/89 St	Added at existing bus stop	Q49
14	Northern Blvd/93St	Added at existing bus stop	Q72
15	Northern Blvd/Junction Blvd	Added at existing bus stop	Q72
16	Northern Blvd/97 St	Added at existing bus stop	
17	Northern Blvd/101 St	Added at existing bus stop	Q14
18	Northern Blvd/105 St	Added at existing bus stop	Q14,Q23
19	Northern Blvd/109 St	Added at existing bus stop	Q23
20	Northern Blvd/114 St	Added at existing bus stop	
21	Northern Blvd/Main St	Added at existing bus stop	Q20, Q25, Q26, Q50, Q61
22	39 Av/Main St	Added at existing bus stop	7, Q12, Q17, Q20, Q25, Q26, Q27, Q44-SBS, Q61, Q65, Q90

WESTBOUND to Long Island City

1	Roosevelt Av/Main St	Added at existing bus stop	 LIRR, Q12, Q17, Q20, Q25, Q26, Q27, Q44-SBS, Q50, Q61, Q65, Q90
2	Main St/Northern Blvd	Added at existing bus stop	Q17, Q20, Q25, Q44-SBS, Q50, Q61
3	Northern Blvd/114 St	Added at existing bus stop	
4	Northern Blvd/108 St	Added at existing bus stop	Q23
5	Northern Blvd/102 St	Added at existing bus stop	Q14
6	Northern Blvd/98 St	Added at existing bus stop	
7	Northern Blvd/Junction Blvd	Added at existing bus stop	Q72
8	Northern Blvd/92 St	Added at existing bus stop	Q49,Q72
9	Northern Blvd/90 St	Added at existing bus stop	Q49
10	Northern Blvd/86 St	Added at existing bus stop	Q33

WESTBOUND to Long Island City

On	Street/At Street	Proposal Note	Connections
11	Northern Blvd/82St	Added at existing bus stop	Q32,Q33
12	Northern Blvd/78 St	Added at existing bus stop	Q47
13	Northern Blvd/74 St	Added at existing bus stop	Q47
14	Northern Blvd/70 St	Added at existing bus stop	
15	Northern Blvd/60 St	Added at existing bus stop	
16	Northern Blvd/Broadway	Added at existing bus stop	🚺 R ,Q18
17	Northern Blvd/Newtown Rd	Added at existing bus stop	Q104
18	Northern Blvd/49 St	Added at existing bus stop	Q104
19	Northern Blvd/37 St	Added at existing bus stop	
20	Jackson Av/Queens Plaza S	Added at existing bus stop	E 🕼 R, Q32, Q39, Q60, Q66, Q69, Q100
21	44 Dr/Jackson Av	New stop location	G , Q67, Q101, Q102

Q64 Jewel Avenue Service between Electchester and Forest Hills

PROPOSED ROUTE SUMMARY

The Q64 will maintain its existing routing between Electchester and Forest Hills. The new Q74 will also provide service on Jewel Av with new connections to Fresh Meadows and Queensborough Community College.

What's changed since the Proposed Final Plan?

Jewel Av will see the same level of service as in the PFP with some trips shifted to the new Q74

EXISTING ROUTES

Q64

PROPOSED CONNECTIONS

Q20, Q23, Q25, Q44-SBS, Q60, Q65, Q74

AVERAGE STOP SPACING Existing: 661 ft

Proposed: 1,017 ft

PROPOSED FREQUENCIES* AND HOURS OF OPERATION

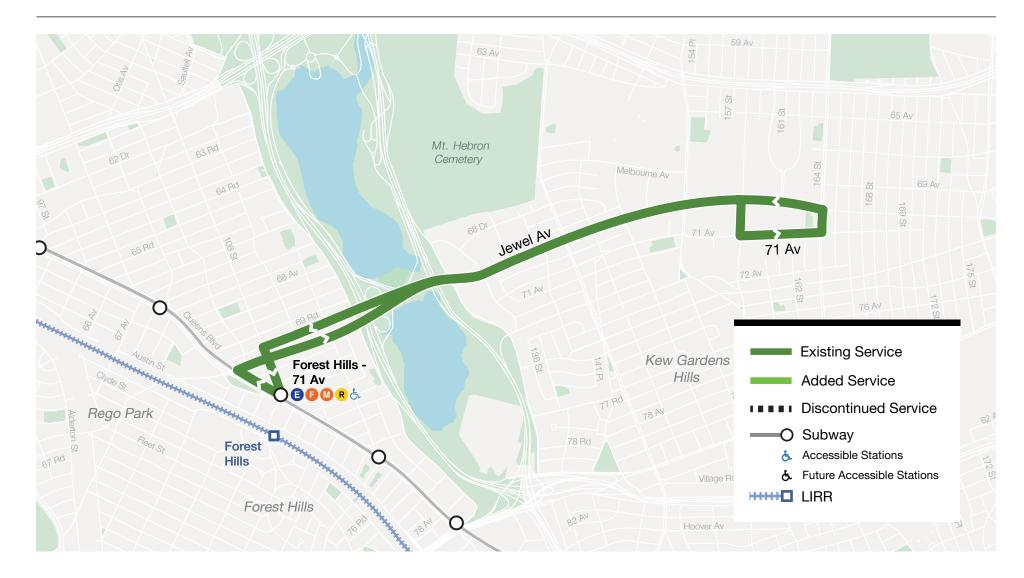
	Service Span	Overnight	Early Morning	AM Peak	Midday	PM Peak	Evening	Late Evening
WEEKDAY		12 am - 4 am	4 am - 6 am	6 am - 9 am	9 am - 3 pm	3 pm - 7 pm	7 pm - 9 pm	9 pm - 12 am
					•			10
Existing	24 hours	30	15	4	9	4	4	13
Proposed	24 hours	27	13	5	9	6	6	13
SATURDAY	SATURDAY							
Existing	24 hours	30	30	14	12	12	15	20
Proposed	24 hours	30	30	14	12	12	13	20
SUNDAY								
Existing	24 hours	30	24	15	12	12	12	18
Proposed	24 hours	30	24	15	12	12	12	16

*Frequencies indicate how often the bus arrives on average in the peak direction in minutes.

no change added service reduced service



Q64 Jewel Avenue Service between Electchester and Forest Hills



Q64 Jewel Avenue

EASTBOUND to Electchester

On	Street/At Street	Proposal Note	Connections
1	Queens Blvd/70 Rd	Кеер	E D M R , Q23, Q60, Q74, QM4, QM11, QM18, QM44
2	Jewel Av/108 St	Кеер	E F M R, Q23, Q60, QM11, QM12, QM18, QM42
	Jewel Av/110 St	Removed to improve speed & reliability	
3	Jewel Av/112 St	Кеер	
4	Jewel Av/Park Dr E	Кеер	Q74, QM4, QM44
5	Jewel Av/136 St	Кеер	
	Jewel Av/138 St	Removed to improve speed & reliability	
6	Jewel Av/140 St	Кеер	Q20, Q44-SBS, Q74, QM4, QM44
7	Jewel Av/Main St	Кеер	Q20,Q44-SBS
	Jewel Av/147 St	Removed to improve speed & reliability	
8	Jewel Av/150 St	Кеер	
	Jewel Av/152 St	Removed to improve speed & reliability	
9	Jewel Av/Kissena Blvd (Se Corner)	Кеер	Q25
	Jewel Av/Kissena Blvd (Mid-Block)	Removed to improve speed & reliability	
10	Parsons Blvd/Jewel Av	Кеер	Q74, QM4, QM44
11	71 Av/Parsons Blvd	Кеер	Q74, QM4, QM44
	71Av/162St	Removed to improve speed & reliability	
12	71Av/164St	Кеер	Q65, Q74, QM4, QM44
13	Jewel Av/164 St	Кеер	Q65, Q74, QM4, QM44

WESTBOUND to Forest Hills

1	Jewel Av/164 St	Кеер	Q65,QM4,QM44
2	Jewel Av/161 St	Keep	Q74
3	Jewel Av/Parsons Blvd (Nw Corner)	Кеер	
	Jewel Av/Parsons Blvd (Mid-Block)	Removed to improve speed & reliability	
4	Jewel Av/Kissena Blvd	Кеер	Q25
	Jewel Av/152 St	Removed to improve speed & reliability	
5	Jewel Av/150 St	Кеер	
	Jewel Av/147 St	Removed to improve speed & reliability	
6	Jewel Av/Main St	Кеер	Q20,Q44-SBS
7	Jewel Av/140 St	Кеер	Q20, Q44-SBS, Q74, QM4, QM44
	Jewel Av/138 St	Removed to improve speed & reliability	
8	Jewel Av/136 St	Кеер	
9	Jewel Av/Park Dr E	Кеер	Q74, QM4, QM44
10	69 Rd/112 St	Кеер	

WESTBOUND to Forest Hills

On	Street/At Street	Proposal Note	Connections
	69 Rd/110 St	Removed to improve speed & reliability	
11	108 St/69 Rd	Кеер	Q23, Q60, QM4, QM11, QM12, QM18, QM42, QM44
12	108 St/Queens Blvd	Кеер	E B M R , Q23, Q60, Q74, QM4, QM11, QM18, QM44



Q65 164th Street Service between Flushing and Jamaica

PROPOSED ROUTE SUMMARY

The Q65 will be shortened to Flushing. In Flushing, the Q65 will be rerouted from 45 Av and Bowne St to 162 St and Sanford Av to replace Q12 service. Alternative service near Flushing Hospital will be provided by the Q26 and Q27. Q65 service from College Point to Flushing will be discontinued and replaced by the Q26 to improve reliability.

What's changed since the Proposed Final Plan?

Minor stop changes in response to public feedback

EXISTING ROUTES

Q65

PROPOSED CONNECTIONS

7800

LIRR

AirTrain JFK

Q1, Q4, Q5, Q6, Q8, Q9, Q12, Q13, Q15, Q16, Q17, Q19, Q20, Q24, Q25, Q26, Q27, Q28, Q30, Q31, Q40, Q41, Q42, Q43, Q44-SBS, Q45, Q46, Q48, Q50, Q54, Q56, Q58, Q60, Q61, Q63, Q64, Q66, Q74, Q75, Q83, Q84, Q85, Q86, Q87, Q88, Q89, Q90, Q98, Q110, Q111, Q112, Q113, Q114, Q115

AVERAGE STOP SPACING

Existing: 918 ft

Proposed: 1,315 ft

	Service Span	Overnight	Early Morning	AM Peak	Midday	PM Peak	Evening	Late Evening
WEEKDAY		12 am - 4 am	4 am - 6 am	6 am - 9 am	9 am - 3 pm	3 pm - 7 pm	7 pm - 9 pm	9 pm - 12 am
Existing	24 hours	34	15	4	8	5	10	15
Proposed	24 hours	27	15	5	9	5	9	15
SATURDAY								
Existing	24 hours	40	40	14	12	10	13	23
Proposed	24 hours	27	24	13	12	10	13	26
SUNDAY								
Existing	24 hours	40	40	15	11	10	12	23
Proposed	24 hours	27	30	14	11	11	13	23

PROPOSED FREQUENCIES* AND HOURS OF OPERATION

*Frequencies indicate how often the bus arrives on average in the peak direction in minutes.

no change added service reduced service

Q65 164th Street Service between Flushing and Jamaica



Q65 164th Street

NORTHBOUND to Flushing

On	Street/At Street	Proposal Note	Connections
1	Sutphin Blvd/94 Av	Кеер	E 0 2 , LIRR, AirTrain JFK, Q6, Q8, Q9, Q20, Q30, Q31, Q40, Q41, Q43, Q44-SBS, Q60, Q75
2	Jamaica Center/Bay D	Кеер	 Q, Q4, Q5, Q6, Q8, Q9, Q20, Q24, Q30, Q31, Q42, Q44-SBS, Q75, Q84, Q85, Q86, Q87, Q89, Q111, Q112, Q113, Q114, Q115
3	Parsons Blvd/Jamaica Av	Кеер	 Q, Q4, Q5, Q6, Q8, Q9, Q20, Q24, Q30, Q31, Q41, Q42, Q56, Q75, Q83, Q84, Q85, Q86, Q87, Q89, Q110, Q111, Q112, Q113, Q114, Q115, Q25, Q65
	Parsons Blvd/89 Av	Removed to improve speed & reliability	
4	Parsons Blvd/88 Av	Кеер	(3 , Q1, Q24, Q43, Q83, Q110, Q111, Q112, Q113, Q114, Q115
5	164 St/Hillside Av	Кеер	Q1,Q43,QM68
6	164 St/Highland Av	Кеер	Q1,Q43
7	164 St/85 Av	Кеер	
8	164 St/84 Av	Кеер	
9	164 St/82 Rd	Keep	
10	164 St/Goethals Av	Кеер	Q45, Q46, Q48, QM1, QM5, QM7, QM8, QM31, QM35
11	164 St/Union Tpke	Кеер	Q45, Q46, Q48, QM1, QM5, QM7, QM8, QM31, QM35
	164 St/78 Av	Removed to improve speed & reliability	
12	164 St/77 Av	Keep	
	164 St/76 Av	Removed to improve speed & reliability	
13	164 St/75 Av	Кеер	
	164 St/72 Av	Removed to improve speed & reliability	
14	164 St/Jewel Av	Кеер	Q64
15	164 St/67 Av	Кеер	
	164 St/65 Av	Removed to improve speed & reliability	
16	164 St/Horace Harding Expwy	Кеер	Q17, Q74, Q88, QM4, QM44
17	164 St/Booth Memorial Av	Кеер	
18	164 St/Metcalf Av	Кеер	
	164 St/Lithonia Av	Removed to improve speed & reliability	
19	Pigeon Meadow Rd/164 St	Кеер	
20	Pidgeon Meadow Rd/46 Av	Кеер	Q26,Q27

NORTHBOUND to Flushing

On	Street/At Street	Proposal Note	Connections
	45 Av/162 St	Removed due to new routing	
	45 Av/158 St	Removed due to new routing	
	45 Av/156 St	Removed due to new routing	
	45 Av/149 St	Removed due to new routing	
	45 Av/Parsons Blvd	Removed due to new routing	
	Bowne St/45 Av	Removed due to new routing	
	Bowne St/Cherry Av	Removed due to new routing	
21	162 St/45 Av	Newstoplocation	
22	Sanford Av/162 St	Added at existing bus stop	Q12
23	Sanford Av/158 St	Added at existing bus stop	
24	Sanford Av/Murray St	New stop location	
25	Sanford Av/147 St	Added at existing bus stop	Q15
26	Sanford Av/Bowne St	Кеер	Q13
27	Kissena Blvd/Sanford Av	Кеер	Q20, Q44-SBS, Q58, Q98
28	Main St/Roosevelt Av	Кеер	 LIRR, Q12, Q13, Q15, Q16, Q17, Q19, Q20, Q25, Q26, Q27, Q28, Q44-SBS, Q50, Q61, Q63, Q66, Q90
	Main St/Northern Blvd	Removed due to new routing	
	Northern Blvd/College Pt Blvd	Removed due to new routing	
	College Pt Blvd/Whitestone Expwy	Removed due to new routing	
	College Pt Blvd/31 Av	Removed due to new routing	
	College Pt Blvd/30 Av	Removed due to new routing	
	College Pt Blvd/123 St	Removed due to new routing	
	College Pt Blvd/26 Av	Removed due to new routing	
	College Pt Blvd/25 Rd	Removed due to new routing	
	College Pt Blvd/23 Av	Removed due to new routing	
	College Pt Blvd/20 Av	Removed due to new routing	
	College Pt Blvd/18 Av	Removed due to new routing	
	14 Av/College Pt Blvd	Removed due to new routing	
	14 Av/119 St	Removed due to new routing	
	14 Av/115 St	Removed due to new routing	
	14 Av/110 St	Removed due to new routing	

SOUTHBOUND to Jamaica

110 St/14 Av	Removed due to new routing	
110 St/15 Av	Removed due to new routing	
15 Av/112 St	Removed due to new routing	
15 Av/114 St	Removed due to new routing	
15 Av/118 St	Removed due to new routing	
15 Av/119 St	Removed due to new routing	

SOUTHBOUND to Jamaica

On	Street/At Street	Proposal Note	Connections
	College Pt Blvd/15 Av	Removed due to new routing	
	College Pt Blvd/20 Av	Removed due to new routing	
	College Pt Blvd/23 Av	Removed due to new routing	
	College Pt Blvd/25 Rd	Removed due to new routing	
	College Pt Blvd/26 Av	Removed due to new routing	
	College Pt Blvd/123 St	Removed due to new routing	
	College Pt Blvd/30 Av	Removed due to new routing	
	College Pt Blvd/31 Av	Removed due to new routing	
	College Pt Blvd/Whitestone Expwy	Removed due to new routing	
	College Pt Blvd/32 Av	Removed due to new routing	
	Northern Blvd/College Pt Blvd	Removed due to new routing	
	Main St/Northern Blvd	Removed due to new routing	
1	Main St/Roosevelt Av	Кеер	7, Q12, Q13, Q15, Q16, Q17, Q19, Q20, Q25, Q26, Q27, Q28, Q44-SBS, Q63, Q65, Q66
2	Sanford Av/Kissena Blvd	Кеер	Q17, Q25
	Bowne St/Sanford Av	Removed due to new routing	
	Bowne St/Beech Av	Removed due to new routing	
	45 Av/Bowne St	Removed due to new routing	
	45 Av/Parsons Blvd	Removed due to new routing	
	45 Av/149 St	Removed due to new routing	
	45 Av/156 St	Removed due to new routing	
	45 Av/158 St	Removed due to new routing	
	45 Av/162 St	Removed due to new routing	
3	Sanford Av/Bowne St	Added at existing bus stop	Q15
4	Sanford Av/147 St	Added at existing bus stop	Q15
5	Sanford Av/Murray St	New stop location	Q15
6	Sanford Av/158 St	Added at existing bus stop	
7	162 St/Sanford Av	New stop location	Q12,Q13
8	162 St/45 Av	New stop location	
9	Pidgeon Meadow Rd/162 St	Кеер	Q26,Q27
	Pidgeon Meadow Rd/Laburnum Av	Removed to improve speed & reliability	
10	164 St/Oak Av	Кеер	
11	164 St/Metcalf Av	Кеер	
12	164 St/Booth Memorial Av	Кеер	
	164 St/59 Av	Removed to improve speed & reliability	
13	164 St/Horace Harding Expwy	Кеер	Q17, Q88
	164 St/65 Av	Removed to improve speed & reliability	
14	164 St/67 Av	Кеер	QM4, QM44
15	164 St/Jewel Av	Кеер	Q64, Q74, QM4, QM44
	164 St/71 Av	Removed to improve speed & reliability	

SOUTHBOUND to Jamaica

On	Street/At Street	Proposal Note	Connections
16	164 St/73 Av	Кеер	
	164 St/75 Rd	Removed to improve speed & reliability	
17	164 St/76 Rd	Кеер	
	164 St/77 Rd	Removed to improve speed & reliability	
18	164 St/Union Tpke	Кеер	Q45, Q46, Q48, QM1, QM5, QM7, QM8, QM31, QM35
19	164 St/Goethals Av	Кеер	
20	164 St/Queens General Hospital	Кеер	
	164 St/84 Av	Removed to improve speed & reliability	
21	164 St/84 Dr	Кеер	
	164 St/86 Av	Removed to improve speed & reliability	
22	164 St/Highland Av	Кеер	Q1,Q43
23	164 St/Hillside Av	Кеер	Q1, Q43, QM68
24	Parsons Blvd/Hillside Av	New stop location	[5], Q1, Q24, Q25, Q43, Q83, Q110, Q111, Q112, Q113, Q114, Q115
	Parsons Blvd/88 Av	Removed to improve speed & reliability	
25	Parsons Blvd/Jamaica Av	Кеер	 Q20, Q4, Q5, Q6, Q8, Q9, Q20, Q24, Q30, Q31, Q42, Q44-SBS, Q75, Q83, Q84, Q85, Q86, Q87, Q89, Q111, Q112, Q113, Q114, Q115
26	Jamaica Av/153 St	Кеер	 Q2, Q5, Q6, Q8, Q9, Q20, Q24, Q30, Q31, Q41, Q42, Q44- SBS, Q54, Q56, Q75, Q83, Q84, Q85, Q86, Q87, Q89, Q110, Q112, Q115
27	Sutphin Blvd/94 Av	Кеер	 D 2, LIRR, Air Train JFK, Q6, Q8, Q9, Q20, Q24, Q30, Q31, Q40, Q41, Q43, Q44-SBS, Q60, Q75

Q66 Northern Boulevard West / 35th Avenue Service between Flushing and Long Island City

PROPOSED ROUTE SUMMARY

The Q66 will maintain its existing routing between Flushing and Long Island City. The new Q63 will also provide new Rush service along Northern Blvd.

What's changed since the Proposed Final Plan?

Swapped route labels with Q63 in response to public feedback

EXISTING ROUTES

Q66

PROPOSED CONNECTIONS

LIRR

B62, Q12, Q14, Q17, Q18, Q20, Q23, Q25, Q26, Q27, Q32, Q33, Q39, Q44-SBS, Q47, Q49, Q50, Q60, Q61, Q63, Q65, Q69, Q72, Q90, Q100, Q101, Q102, Q103, Q104

AVERAGE STOP SPACING

Existing: 1,109 ft

Proposed: 1,098 ft

PROPOSED FREQUENCIES* AND HOURS OF OPERATION

	Service Span	Overnight	Early Morning	AM Peak	Midday	PM Peak	Evening	Late Evening
WEEKDAY		12 am - 4 am	4 am - 6 am	6 am - 9 am	9 am - 3 pm	3 pm - 7 pm	7 pm - 9 pm	9 pm - 12 am
				_				
Existing	24 hours	27	24	8	10	13	15	20
Proposed	24 hours	30	40	15	18	15	20	26
SATURDAY								
Existing	24 hours	30	30	16	12	10	13	23
Proposed	24 hours	30	30	26	20	17	24	30
SUNDAY								
Existing	24 hours	30	30	20	11	10	15	26
Proposed	24 hours	30	30	30	21	20	24	30

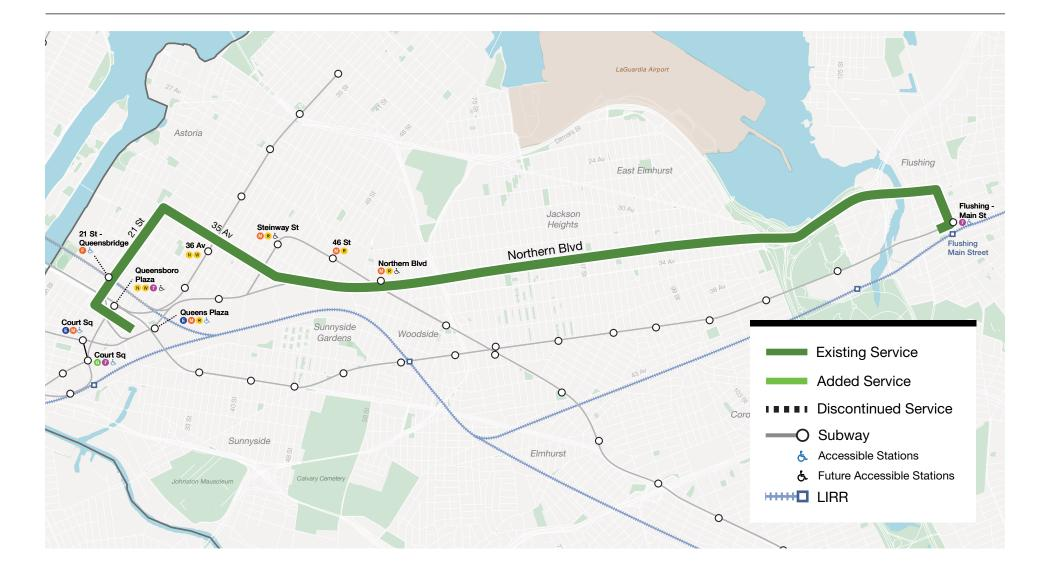
*Frequencies indicate how often the bus arrives on average in the peak direction in minutes.

no change added service reduced service

Existing Q66 frequencies reflect Q66 trips terminating in Queens Plaza.

Queens Bus Network Redesign

Q66 Northern Boulevard West / 35th Avenue Service between Flushing and Long Island City



Q66 Northern Boulevard West / 35th Avenue

EASTBOUND to Flushing

On	Street/At Street	Proposal Note	Connections
1	28 St/Queens Plaza S	Кеер	N W 7 E M R, Q32, Q39, Q60, Q63, Q69, Q100, Q101, Q102
2	23 St/Queens Plaza S	Added at existing bus stop	N W 7, B62, Q103
3	21St/Queens Plaza N	Кеер	(B, B62, Q100, Q103
4	21St/41Av	Кеер	6
5	21St/38 Av	Newstoplocation	
	21St/37Av	Removed to improve speed & reliability	
6	21St/36Av	New stop location	B62,Q102
7	21St/35Av	Кеер	Q102
8	35 Av/Crescent St	Кеер	Q102
9	35 Av/31St	Кеер	N W, Q102
10	35 Av/35 St	Кеер	
11	35 Av/Steinway St	Кеер	Q101
12	Northern Blvd/42 Pl	Кеер	
13	Northern Blvd/48 St	Кеер	Q104
14	Northern Blvd/Woodside Av	Кеер	Q18
15	Northern Blvd/54 St	Кеер	((R), Q18
16	Northern Blvd/60 St	Кеер	
17	Northern Blvd/70 St	Кеер	
18	Northern Blvd/74 St	Кеер	Q47
19	Northern Blvd/78 St	Кеер	Q32
20	Northern Blvd/82 St	Кеер	Q32,Q33
21	Northern Blvd/85 St	Кеер	Q33
22	Northern Blvd/89 St	Кеер	Q49
23	Northern Blvd/93 St	Кеер	Q72
24	Northern Blvd/Junction Blvd	Кеер	Q72
25	Northern Blvd/97 St	Кеер	
26	Northern Blvd/101 St	Кеер	Q14
27	Northern Blvd/105 St	Кеер	Q14, Q23
28	Northern Blvd/109 St	Кеер	Q23
29	Northern Blvd/114 St	Кеер	
30	Northern Blvd/126 Pl	Кеер	Q90
	Northern Blvd/127 Pl	Removed to improve speed & reliability	
31	Northern Blvd/Main St	Кеер	Q20, Q25, Q26, Q50, Q61
32	39 Av/Main St	Кеер	7, Q12, Q17, Q20, Q25, Q26, Q27, Q44-SBS, Q61, Q65, Q90

WESTBOUND to Long Island City

On	Street/At Street	Proposal Note	Connections
1	Roosevelt Av/Main St	Кеер	7, LIRR, Q12, Q17, Q20, Q25, Q26, Q27, Q44-SBS, Q50, Q61, Q65, Q90
2	Main St/Northern Blvd	Кеер	Q17, Q20, Q25, Q44-SBS, Q50, Q61
3	Northern Blvd/114 St	Кеер	
4	Northern Blvd/108 St	Кеер	Q23
5	Northern Blvd/102 St	Кеер	Q14
6	Northern Blvd/98 St	Кеер	
7	Northern Blvd/Junction Blvd	Кеер	Q72
8	Northern Blvd/92 St	Кеер	Q49,Q72
9	Northern Blvd/90 St	Кеер	Q49
10	Northern Blvd/86 St	Кеер	Q33
11	Northern Blvd/82St	Кеер	Q32,Q33
12	Northern Blvd/78 St	Кеер	Q47
13	Northern Blvd/74 St	Кеер	Q47
14	Northern Blvd/70 St	Кеер	
15	Northern Blvd/60 St	Кеер	
16	Northern Blvd/Broadway	Кеер	🚺 R ,Q18
17	Northern Blvd/Newtown Rd	Кеер	Q104
18	Northern Blvd/49 St	Кеер	Q104
19	Northern Blvd/44 St	Кеер	
20	35 Av/Steinway St	Кеер	((R), Q101
21	35 Av/35 St	Кеер	
22	35 Av/31St	Кеер	N W, Q102
23	35 Av/24 St	Кеер	B62, Q69, Q102
24	21St/35Av	Кеер	Q102
25	21St/36Av	Newstoplocation	B62,Q102
	21St/37Av	Removed to improve speed & reliability	
26	21St/38Av	New stop location	
27	21St/41Av	Кеер	6
28	Queens Plaza S/22 St	Кеер	B62, Q103
	Queens Plaza S/24 St	Removed to improve speed & reliability	
29	Queens Plaza S/27 St	Added at existing bus stop	N W 7 E M R , Q32, Q39, Q60, Q63, Q101, Q102

Q67 Ridgewood – Long Island City

PROPOSED ROUTE SUMMARY

The Q67 will mostly maintain its existing routing but will terminate at Court Square instead of Queens Plaza to improve reliability.

What's changed since the Proposed Final Plan?

Minor stop changes in response to public feedback

New turnaround in Long Island City to improve operations

EXISTING ROUTES

Q67

PROPOSED CONNECTIONS

7 E G 🚺

LIRR

B24, B32, B62, Q14, Q18, Q39, Q54, Q58, Q59, Q63, Q98, Q101, Q102

AVERAGE STOP SPACING

Existing: 850 ft

Proposed: 1,244 ft

PROPOSED FREQUENCIES* AND HOURS OF OPERATION

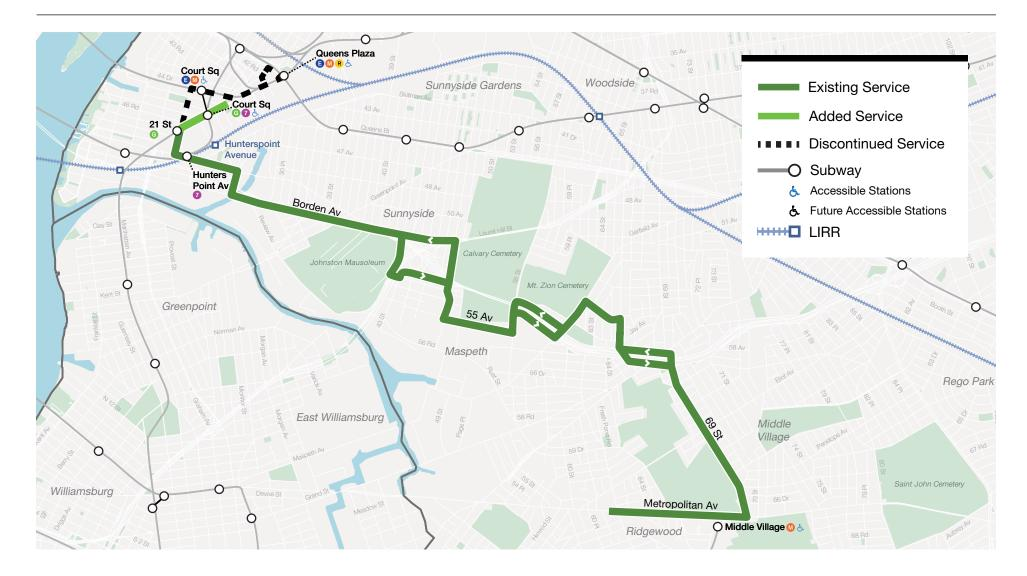
	Service Span	Overnight	Early Morning	AM Peak	Midday	PM Peak	Evening	Late Evening
WEEKDAY		12 am - 4 am	4 am - 6 am	6 am - 9 am	9 am - 3 pm	3 pm - 7 pm	7 pm - 9 pm	9 pm - 12 am
Existing	3:00 AM - 11:10 PM	-	24	11	28	15	60	60
Proposed	3:00 AM - 11:10 PM	-	17	9	26	14	40	60
SATURDAY								
Existing	7:00 AM - 11:10 PM	-	-	60	60	60	60	60
Proposed	7:00 AM - 11:10 PM	-	-	30	30	30	30	36
SUNDAY								
Existing	9:00 AM - 11:10 PM	-	-	-	60	60	60	60
Proposed	9:00 AM - 11:10 PM	-	-	-	28	30	30	36
Tiposed					20		50	00

*Frequencies indicate how often the bus arrives on average in the peak direction in minutes.

no change added service reduced service



Q67 Ridgewood – Long Island City



Q67 Ridgewood – Long Island City

EASTBOUND to Ridgewood

On	Street/At Street	Proposal Note	Connections
	28 St/Queens Plaza S	Removed due to new routing	
	Jackson Av/42 Rd	Removed due to new routing	
	Jackson Av/43 Av	Removed due to new routing	
	44 Dr/Hunter St	Removed due to new routing	
	44 Dr/23 St	Removed due to new routing	
1	Jackson Av/45 Av	Added at existing bus stop	7 G, Q39, Q63, Q101, Q102
2	Jackson Av/23 St	Added at existing bus stop	7 🕒 🔕 G, B32, Q63, Q102
	21St/44Dr	Removed due to new routing	
	21St/45 Rd	Removed due to new routing	
3	21St/Jackson Av	Кеер	7 G, B32, B62, Q101
4	49 Av/21St	Кеер	7 G, LIRR, B62, Q101
5	49 Av/25 St	Кеер	LIRR
	49 Av/27 St	Removed to improve speed & reliability	
6	27 St/Borden Av	Кеер	
	Borden Av/Review Av	Removed to improve speed & reliability	
7	Borden Av/Van Dam St	Кеер	B24
8	Borden Av/Greenpoint Av	Кеер	B24
9	54 Av/43 St	Кеер	
10	53 Av/48 St	Кеер	
11	55 Av/48 St	Кеер	
	55 Av/50 St	Removed to improve speed & reliability	
	55 Av/58 St	Removed to improve speed & reliability	
12	58 St/Borden Av	Кеер	
13	Maurice Av/Queens Midtown Expwy	Кеер	
14	53 Dr/63 St	Кеер	
15	65 PI/53 Dr	Кеер	
	Hamilton Pl/Jay Av	Removed to improve speed & reliability	
16	Queens Midtown Expwy/Hamilton Pl	Кеер	Q58, Q59, Q98
	Queens Midtown Expwy/Grand Av	Removed to improve speed & reliability	
17	69 St/58 Av	Кеер	Q58, Q59, Q98
	69 St/Caldwell Av	Removed to improve speed & reliability	
18	69 St/59 Dr	Кеер	
	69 St/60 Rd	Removed to improve speed & reliability	
19	69 St/Eliot Av	Кеер	Q14, QM24, QM25, QM34
	69 St/61 Dr	Removed to improve speed & reliability	
20	69 St/62 Rd	Кеер	
21	69 St/Juniper Valley Rd	Кеер	
	69 St/Metropolitan Av	Removed to improve speed & reliability	

EASTBOUND to Ridgewood

On Street/At Street		Proposal Note	Connections	
22	Metropolitan Av/69 St	Added at existing bus stop	Q54	
23	Metropolitan Av/Metro Mall	Кеер		
24	Metropolitan Av/Mt Olivet Cres	Кеер		
	Metropolitan Av/65 St	Removed to improve speed & reliability		
	Metropolitan Av/62 St	Removed to improve speed & reliability		
25	Metropolitan Av/Fresh Pond Rd	Кеер	Q14, Q39, Q58, Q98, QM24, QM25, QM34	

WESTBOUND to Long Island City

1	Metropolitan Av/Fresh Pond Rd	Кеер	Q58, Q98, QM24, QM25, QM34
	Metropolitan Av/Admiral Av	Removed to improve speed & reliability	
2	Metropolitan Av/65 St	Кеер	Q54
3	Metropolitan Av/Metro Mall	Кеер	
	Metropolitan Av/Rentar Plaza W	Removed to improve speed & reliability	
4	Metropolitan Av/Christ the King HS	Кеер	
5	69 St/Metropolitan Av	Кеер	Q54
6	69 St/66 Rd	Кеер	
7	69 St/62 Dr	Кеер	
	69 St/62 Av	Removed to improve speed & reliability	
8	69 St/Eliot Av	Кеер	Q14, QM24, QM25, QM34
	69 St/60 Rd	Removed to improve speed & reliability	
9	69 St/59 Dr	Кеер	
	69St/CaldwellAv	Removed to improve speed & reliability	
10	69 St/Queens Midtown Expwy	Кеер	Q18, Q58, Q59, Q98
	Queens Midtown Expwy/Grand Av	Removed to improve speed & reliability	
11	Borden Av/Hull Av	Кеер	Q58, Q59, Q98
	65 Pl/Jay Av	Removed to improve speed & reliability	
12	65 Pl/Claran Ct	Кеер	
	53Dr/64St	Removed to improve speed & reliability	
13	53Dr/62St	Кеер	
	Maurice Av/54 Av	Removed to improve speed & reliability	
14	Maurice Av/Queens Midtown Expwy	Кеер	
15	58 St/Borden Av	Кеер	
	55 Av/50 St	Removed to improve speed & reliability	
16	48 St/55 Av	Кеер	
	48 St/54 Av	Removed to improve speed & reliability	
17	48 St/47 St	Кеер	
18	Brooklyn-Queens Expwy/47 St	Кеер	Q39
	Brooklyn-Queens Expwy/45 St	Removed to improve speed & reliability	
19	Borden Av/43 St	Кеер	B24

WESTBOUND to Long Island City

On Street/At Street		Proposal Note	Connections
	Borden Av/41 St	Removed to improve speed & reliability	
20	Borden Av/39 Pl	Кеер	B24
	Borden Av/38 St	Removed to improve speed & reliability	
21	Borden Av/Greenpoint Av	Кеер	B24
22	Borden Av/Van Dam St	Кеер	
	Borden Av/31St	Removed to improve speed & reliability	
	Borden Av/Review Av	Removed to improve speed & reliability	
23	27 St/Borden Av	Кеер	
	27 St/49 Av	Removed to improve speed & reliability	
24	49 Av/25 St	Кеер	LIRR
25	49 Av/21St	Кеер	7 G, LIRR, B62, Q101
26	21St/JacksonAv	Кеер	G, B32, B62, Q101
27	Jackson Av/Davis St	Added at existing bus stop	7 G , Q63, Q102
28	Jackson Av/Thomson Av	Added at existing bus stop	7 G, Q39, Q63, Q101, Q102
	21St/46 Av	Removed due to new routing	
	44 Dr/21St	Removed due to new routing	
	44 Dr/23 St	Removed due to new routing	
	44 Dr/Jackson Av	Removed due to new routing	
	Jackson Av/Dutch Kills St	Removed due to new routing	
	28 St/Queens Plaza S	Removed due to new routing	

Q69 East Elmhurst – Long Island City

PROPOSED ROUTE SUMMARY

The Q69 will mostly maintain its existing routing but will terminate near Queens Plaza instead of Court Square to improve reliability.

What's changed since the Proposed Final Plan?

- Minor stop changes in response to public feedback
 - Route type changed from Rush to Local

EXISTING ROUTES

Q69

PROPOSED CONNECTIONS

B62, M60-SBS, Q18, Q19, Q32, Q33, Q39, Q47, Q60, Q63, Q66, Q100, Q101, Q102, Q103, Q104

AVERAGE STOP SPACING

Existing: 728 ft

Proposed: 1,000 ft

PROPOSED FREQUENCIES* AND HOURS OF OPERATION

	Service Span	Overnight	Early Morning	AM Peak	Midday	PM Peak	Evening	Late Evening
WEEKDAY		12 am - 4 am	4 am - 6 am	6 am - 9 am	9 am - 3 pm	3 pm - 7 pm	7 pm - 9 pm	9 pm - 12 am
Existing	5:00 AM - 1:15 AM	-	15	6	9	8	13	26
Proposed	5:00 AM - 1:15 AM	-	15	6	9	8	13	26
SATURDAY								
Existing	5:00 AM - 12:45 AM	-	20	20	10	10	15	26
Proposed	5:00 AM - 12:45 AM	-	20	20	10	10	17	26
SUNDAY								
Existing	6:00 AM - 12:45 AM	-	-	20	11	11	20	30
Proposed	6:00 AM - 12:45 AM	-	-	20	11	11	20	30
Fioposed	0:00 AWI - 12:43 AMI	-	-	20		11	20	30

*Frequencies indicate how often the bus arrives on average in the peak direction in minutes.

no change added service reduced service

Q69 East Elmhurst – Long Island City



Q69 East Elmhurst – Long Island City

NORTHBOUND to East Elmhurst

On	Street/At Street	Proposal Note	Connections
1	28 St/Queens Plaza S	Кеер	N W 7 E M R, Q32, Q39, Q60, Q63, Q66, Q100, Q101, Q102
	44 Dr/Hunter St	Removed due to new routing	
	44 Dr/23 St	Removed due to new routing	
	44 Dr/21St	Removed due to new routing	
	21St/43Av	Removed due to new routing	
	21St/QueensPlazaS	Removed due to new routing	
2	23 St/Queens Plaza S	Added at existing bus stop	N W 7, B62, Q103
3	21St/QueensPlazaN	Кеер	() , B62, Q100, Q103
4	21St/41Av	Кеер	6
	21St/40 Av	Removed to improve speed & reliability	
5	21St/38Av	New stop location	
	21St/37Av	Removed to improve speed & reliability	
6	21St/36Av	New stop location	B62,Q102
7	21St/35Av	Кеер	Q102
8	21St/34Av	Keep	
9	21St/Broadway	Keep	Q104
	21St/31Rd	Removed to improve speed & reliability	
10	21St/31Av	New stop location	
11	21St/30 Av	Keep	B62,Q18
	21St/28Av	Removed to improve speed & reliability	
12	21St/Astoria Blvd	Кеер	Q19
13	21St/25Rd	Keep	Q19
	21St/HoytAvN	Removed to improve speed & reliability	
14	21St/24 Av	Кеер	
	21St/23Dr	Removed to improve speed & reliability	
15	21St/23Av	Кеер	
16	21St/DitmarsBlvd	Кеер	
	Ditmars Blvd/24 St	Removed to improve speed & reliability	
17	Ditmars Blvd/26 St	Кеер	
	Ditmars Blvd/28 St	Removed to improve speed & reliability	
18	Ditmars Blvd/31St	Кеер	NW
19	Ditmars Blvd/36 St	Кеер	Q101
20	Ditmars Blvd/Steinway St	Keep	Q101
	Ditmars Blvd/42St	Removed to improve speed & reliability	
21	Ditmars Blvd/45 St	Кеер	
	Ditmars Blvd/47 St	Removed to improve speed & reliability	

NORTHBOUND to East Elmhurst

On	Street/At Street	Proposal Note	Connections
22	Ditmars Blvd/49 St	Кеер	Q19
23	Ditmars Blvd/71St	Кеер	Q19
	Ditmars Blvd/73 St	Removed to improve speed & reliability	
	Ditmars Blvd/75 St	Removed to improve speed and reliability	
24	Ditmars Blvd/76 St	Newstoplocation	M60-SBS, Q19
	Ditmars Blvd/77 St	Removed to improve speed and reliability	
25	Ditmars Blvd/79 St	Кеер	Q33
	Ditmars Blvd/81St	Removed to improve speed & reliability	
26	Ditmars Blvd/Grand Central Pkwy	Кеер	Q19, Q47
27	82 St/Astoria Blvd	Кеер	M60-SBS, Q19, Q33

SOUTHBOUND to Long Island City

1	Astoria Blvd/82 St	Кеер	M60-SBS, Q33, Q47
	Astoria Blvd/80 St	Removed to improve speed & reliability	
2	78 St/Astoria Blvd N	Кеер	M60-SBS, Q19, Q47
3	Ditmars Blvd/78 St	Кеер	M60-SBS, Q19
4	Ditmars Blvd/75 St	Кеер	
	Ditmars Blvd/74 St	Removed to improve speed & reliability	
5	Ditmars Blvd/72 St	Кеер	Q19
6	Ditmars Blvd/Hazen St	Кеер	Q19
	Ditmars Blvd/47 St	Removed to improve speed & reliability	
7	Ditmars Blvd/45 St	Кеер	
	Ditmars Blvd/42 St	Removed to improve speed & reliability	
8	Ditmars Blvd/Steinway St	Кеер	Q101
	Ditmars Blvd/37 St	Removed to improve speed & reliability	
9	Ditmars Blvd/36 St	New stop location	
	Ditmars Blvd/35 St	Removed to improve speed & reliability	
10	Ditmars Blvd/31St	Кеер	N W
11	Ditmars Blvd/27 St	Кеер	
	Ditmars Blvd/Crescent St	Removed to improve speed & reliability	
12	Ditmars Blvd/21St	Кеер	
13	21St/22Dr	Кеер	
	21St/23Dr	Removed to improve speed & reliability	
14	21St/24 Av	Кеер	
	21St/Hoyt Av N	Removed to improve speed & reliability	
	21St/25Rd	Removed to improve speed & reliability	
15	21St/Astoria Park S	Кеер	
16	21St/Astoria Blvd	Кеер	Q19
	21St/28Av	Removed to improve speed & reliability	
17	21St/30Av	Кеер	Q18

SOUTHBOUND to Long Island City

On	Street/At Street	Proposal Note	Connections
18	21St/31Av Keep		
19	21St/Broadway	Кеер	Q104
20	21St/34Av	Кеер	B62,Q66
21	21St/35Av	Кеер	Q102
22	21St/36 Av	New stop location	B62,Q102
	21St/37Av	Removed to improve speed & reliability	
23	21St/38Av	New stop location	
	21St/40Av	Removed to improve speed & reliability	
24	21St/41Av	Кеер	3
25	Queens Plaza S/22 St	Кеер	B62,Q103
	Queens Plaza S/24 St	Removed to improve speed & reliability	
26	Queens Plaza S/27 St	Added at existing bus stop	N W 7 E M R , Q32, Q39, Q60, Q63, Q101, Q102
	28 St/Queens Plaza S	Removed to improve speed & reliability	

SELECT BUS SERVICE

Q70 LaGuardia Link Service between LaGuardia Airport and Woodside

PROPOSED ROUTE SUMMARY

The Q70 will maintain its existing routing between LaGuardia Airport and Woodside.

What's changed since the Proposed Final Plan?

No changes

EXISTING ROUTES

Q70

PROPOSED CONNECTIONS

7 **C F M R**

LIRR

Q18, Q32, Q33, Q47, Q49, Q53-SBS, Q72

AVERAGE STOP SPACING

Existing: 3,708 ft

Proposed: 3,708 ft

PROPOSED FREQUENCIES* AND HOURS OF OPERATION

	Service Span	Overnight	Early Morning	AM Peak	Midday	PM Peak	Evening	Late Evening
WEEKDAY		12 am - 4 am	4 am - 6 am	6 am - 9 am	9 am - 3 pm	3 pm - 7 pm	7 pm - 9 pm	9 pm - 12 am
F oriations	04 h avera	00	40	0	0	0	0	40
Existing	24 hours	20	13	9	9	8	9	13
Proposed	24 hours	20	13	9	9	8	9	13
SATURDAY								
Existing	24 hours	20	20	12	10	10	10	12
Proposed	24 hours	20	20	12	10	10	10	12
SUNDAY								
Existing	24 hours	20	20	12	10	10	10	12
Proposed	24 hours	20	20	12	10	10	10	12

*Frequencies indicate how often the bus arrives on average in the peak direction in minutes.

no change added service reduced service

SELECT BUS SERVICE

Q70 LaGuardia Link Service between LaGuardia Airport and Woodside



Q70 LaGuardia Link

Service between LaGuardia Airport and Woodside

On	Street/At Street	Proposal Note	Connections
1	Roosevelt Av/62 St	Кеер	7, LIRR, Q18, Q32, Q53-SBS
2	74 St/Roosevelt Av	Кеер	7 E F & R, Q32, Q33, Q47, Q49, Q53-SBS
3	Laguardia Rd/94 St	Кеер	Q47,Q72
4	Laguardia Airport/Terminal C	Кеер	
5	Laguardia Airport/Terminal B	Кеер	
6	Roosevelt Av/74 St	Кеер	7 E D & R, Q32, Q33, Q47, Q49, Q53-SBS
7	Woodside Av/61St	Кеер	7, LIRR, Q18, Q32, Q53-SBS

Q72 Junction Boulevard Service between LaGuardia Airport and Rego Park

PROPOSED ROUTE SUMMARY

The Q72 will maintain its existing routing between LaGuardia Airport and Rego Park.

What's changed since the Proposed Final Plan?

⊜

Minor stop changes in response to public feedback

EXISTING ROUTES

Q72

PROPOSED CONNECTIONS

7 M R

M60-SBS, Q14, Q19, Q38, Q47, Q49, Q58, Q59, Q60, Q63, Q66, Q70-SBS, Q88

AVERAGE STOP SPACING

Existing:725ft

Proposed: 1,079 ft

PROPOSED FREQUENCIES* AND HOURS OF OPERATION

	Service Span	Overnight	Early Morning	AM Peak	Midday	PM Peak	Evening	Late Evening
WEEKDAY		12 am - 4 am	4 am - 6 am	6 am - 9 am	9 am - 3 pm	3 pm - 7 pm	7 pm - 9 pm	9 pm - 12 am
Existing	3:55 AM - 1:20 AM	-	30	9	15	14	17	26
Proposed	3:55 AM - 1:20 AM	-	30	10	15	14	13	26
SATURDAY	SATURDAY							
Existing	4:00 AM - 1:30 AM	-	60	23	20	20	24	26
Proposed	3:55 AM - 1:30 AM	-	60	23	20	20	24	26
SUNDAY							-	-
Existing	4:00 AM - 1:30 AM	-	60	36	30	30	30	26
Proposed	3:55 AM - 1:30 AM	-	60	36	30	30	30	26

*Frequencies indicate how often the bus arrives on average in the peak direction in minutes.

no change added service reduced service

Q72 Junction Boulevard Service between LaGuardia Airport and Rego Park



Q72 Junction Boulevard

NORTHBOUND to LaGuardia Airport

On	Street/At Street	Proposal Note	Connections
1	Junction Blvd/Queens Blvd	Кеер	() R, Q38, Q59, Q60, QM10, QM11, QM18, QM40
2	Junction Blvd/Horace Harding Expwy	Кеер	Q14, Q59, Q88, QM10, QM11, QM12, QM40, QM42
3	Junction Blvd/57 Av	Кеер	Q14, Q88, QM10, QM11, QM40
4	Junction Blvd/55 Av	Кеер	
5	Junction Blvd/Corona Av	Кеер	Q58
	Junction Blvd/46 Av	Removed to improve speed & reliability	
6	Junction Blvd/43 Av	Кеер	
	Junction Blvd/41 Av	Removed to improve speed & reliability	
7	Junction Blvd/38 Av	Кеер	0
8	Junction Blvd/37 Av	Кеер	
	Junction Blvd/35 Av	Removed to improve speed & reliability	
9	Junction Blvd/34 Av	Кеер	Q63,Q66
10	Junction Blvd/Northern Blvd	Кеер	Q63,Q66
	94 St/32 Av	Removed to improve speed & reliability	
11	94 St/31 Av	Кеер	Q49
	94 St/30 Av	Removed to improve speed & reliability	
12	94 St/Astoria Blvd	Кеер	Q19, Q49
	94 St/25 Av	Removed to improve speed & reliability	
13	94 St/24 Av	Кеер	Q47
14	94 St/23 Av	Added at existing bus stop	Q47
	94 St/Ditmars Blvd	Removed to improve speed & reliability	
15	Laguardia Rd/94 St	Кеер	M60-SBS, Q47, Q70-SBS
16	Laguardia Airport/Terminal C	Кеер	Q70-SBS

SOUTHBOUND to Rego Park

1	Laguardia Airport/Terminal C	Кеер	Q70-SBS
2	Laguardia Airport/Terminal B	Кеер	Q70-SBS
	94 St/Ditmars Blvd	Removed to improve speed & reliability	
3	94 St/23 Av	Кеер	M60-SBS
4	94 St/24 Av	Кеер	
	94 St/25 Av	Removed to improve speed & reliability	
5	94 St/Astoria Blvd	Кеер	Q19, Q49
	94 St/30 Av	Removed to improve speed & reliability	
6	94 St/31 Av	Кеер	Q49
	Junction Blvd/32 Av	Removed to improve speed & reliability	
7	Junction Blvd/Northern Blvd	Кеер	Q63,Q66

SOUTHBOUND to Rego Park

On	Street/At Street	Proposal Note	Connections
8	Junction Blvd/34 Av	Кеер	
	Junction Blvd/35 Av	Removed to improve speed & reliability	
9	Junction Blvd/37 Av	Кеер	
10	Junction Blvd/40 Rd	Кеер	0
	Junction Blvd/41 Av	Removed to improve speed & reliability	
11	Junction Blvd/43 Av	Кеер	
	Junction Blvd/45 Av	Removed to improve speed & reliability	
12	Junction Blvd/Corona Av	Кеер	Q58
13	Junction Blvd/53 Av	Кеер	
	Junction Blvd/55 Av	Removed to improve speed & reliability	
14	Junction Blvd/57 Av	Кеер	Q14, Q88, QM11
15	Junction Blvd/59 Av	Кеер	Q14, Q59, QM10, QM40
16	Junction Blvd/Horace Harding Expwy	Кеер	Q38, Q88, QM11, QM12, QM42
17	97 St/62 Dr	Кеер	Q38, Q60, QM10, QM11, QM12, QM18, QM40, QM42
18	63 Dr/Queens Blvd	Кеер	R, Q38, Q60, QM10, QM11, QM18, QM40



Q74 QCC – Forest Hills

PROPOSED ROUTE SUMMARY

The new Q74 will connect Queensborough Community College to Forest Hills via Horace Harding Expwy and Jewel Av. The route will complement the Q30, Q64, and new Q75, providing new and improved connections for Eastern Queens.

What's changed since the Proposed Final Plan?

New route introduced in response to public feedback

EXISTING ROUTES

Q30,Q64

PROPOSED CONNECTIONS

Q17, Q20, Q23, Q25, Q26, Q27, Q30, Q31, Q44-SBS, Q45, Q60, Q64, Q65, Q75, Q76, Q88

AVERAGE STOP SPACING

Existing: N/A

Proposed: 1,929 ft

PROPOSED FREQUENCIES* AND HOURS OF OPERATION

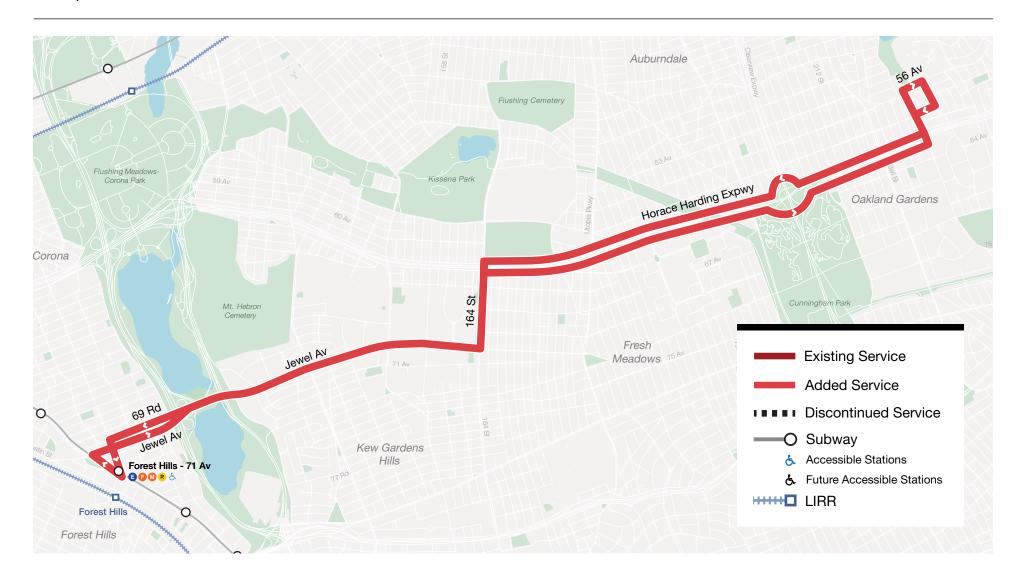
	Service Span	Overnight	Early Morning	AM Peak	Midday	PM Peak	Evening	Late Evening
WEEKDAY		12 am - 4 am	4 am - 6 am	6 am - 9 am	9 am - 3 pm	3 pm - 7 pm	7 pm - 9 pm	9 pm - 12 am
Existing	-	-	-	-	-	-	-	-
Proposed	5:00 AM - 12:30 AM	-	40	13	15	15	17	23
SATURDAY								
Existing	-	-	-	-	-	-	-	-
Proposed	5:00 AM- 12:30 AM	-	60	30	30	30	30	30
SUNDAY								
Existing	-	-	-	-	-	-	-	-
Proposed	5:00 AM - 12:30 AM	-	60	30	30	30	30	30

*Frequencies indicate how often the bus arrives on average in the peak direction in minutes.

no change added service reduced service

LIMITED

Q74 QCC – Forest Hills



Q74 QCC – Forest Hills

EASTBOUND to QCC

On	Street/At Street	Proposal Note	Connections
1	Queens Blvd/70 Rd	New stop location	E D W R , Q23, Q60, Q64, QM4, QM11, QM18, QM44
2	Jewel Av/108 St	Added at existing bus stop	E D M R, Q23, Q60, QM11, QM12, QM18, QM42
3	Jewel Av/112 St	Added at existing bus stop	
4	Jewel Av/136 St	Added at existing bus stop	
5	Jewel Av/Main St	Added at existing bus stop	Q20, Q44-SBS
6	Jewel Av/150 St	Added at existing bus stop	
7	Jewel Av/Kissena Blvd	Added at existing bus stop	Q25
8	Jewel Av/Parsons Blvd	Added at existing bus stop	Q64
9	164 St/Jewel Av	Added at existing bus stop	Q64
10	164 St/Horace Harding Expwy	Added at existing bus stop	Q17, Q65, Q88
11	Horace Harding Expwy/Utopia Pkwy	Added at existing bus stop	Q30,Q31,Q75
12	Horace Harding Expwy/188 St	Added at existing bus stop	Q17, Q45, Q88, QM1, QM5, QM7, QM31
13	Horace Harding Expwy/Francis Lewis Blvd	Added at existing bus stop	Q76
14	Horace Harding Expwy/Oceania St	Added at existing bus stop	
15	Springfield Blvd/Horace Harding Expwy N	Added at existing bus stop	Q30, QM5, QM8, QM35
16	56 Av/223 St	Added at existing bus stop	Q27

WESTBOUND to Forest Hills

1	56 Av/223 St	Added at existing bus stop	Q27
2	Horace Harding Expwy/Springfield Blvd	Added at existing bus stop	Q27, QM5, QM8, QM35
3	Horace Harding Expwy/Oceania St	Added at existing bus stop	
4	Horace Harding Expwy/Francis Lewis Blvd	Added at existing bus stop	Q26, Q76
5	Horace Harding Expwy/188 St	Added at existing bus stop	QM1, QM31
6	Horace Harding Expwy/175 Pl	Added at existing bus stop	Q30, Q31, Q75
7	164 St/Horace Harding Expwy	Added at existing bus stop	Q17,Q88
8	Jewel Av/164 St	Added at existing bus stop	Q65, QM4, QM44
9	Jewel Av/Parsons Blvd	Added at existing bus stop	
10	Jewel Av/Kissena Blvd	Added at existing bus stop	Q25
11	Jewel Av/150 St	Added at existing bus stop	
12	Jewel Av/Main St	Added at existing bus stop	Q20, Q44-SBS
13	Jewel Av/136 St	Added at existing bus stop	
14	69 Rd/112 St	Added at existing bus stop	

WESTBOUND to Forest Hills

On Street/At Street		Proposal Note	Connections
15	108 St/69 Rd	Added at existing bus stop	Q23, Q60, QM4, QM11, QM12, QM18, QM42, QM44
16	70 Rd/Queens Blvd	Newstoplocation	E B M R , Q60, Q64, QM4, QM11, QM18, QM44

Q75 QCC – Jamaica

PROPOSED ROUTE SUMMARY

The new Q75 will replace existing Q30 short trips between Queensborough Community College and Jamaica. The route will have limited-stop Rush service along Utopia Pkwy, where the Q31 will serve local stops.

What's changed since the Proposed Final Plan?



Now connects Queensborough Community College to Jamaica in response to public feedback; for service between QCC and Forest Hills, see the new Q74

EXISTING ROUTES

Q30

PROPOSED CONNECTIONS

LIRR

AirTrain JFK

Q1, Q2, Q3, Q4, Q5, Q6, Q8, Q9, Q17, Q20, Q24, Q25, Q26, Q27, Q30, Q31, Q36, Q40, Q41, Q42, Q43, Q44-SBS, Q45, Q46, Q48, Q54, Q56, Q60, Q65, Q74, Q76, Q77, Q82, Q83, Q84, Q85, Q86, Q87, Q88, Q89, Q110, Q111, Q112, Q113, Q114, Q115

AVERAGE STOP SPACING

Existing: N/A

Proposed: 1,340 ft

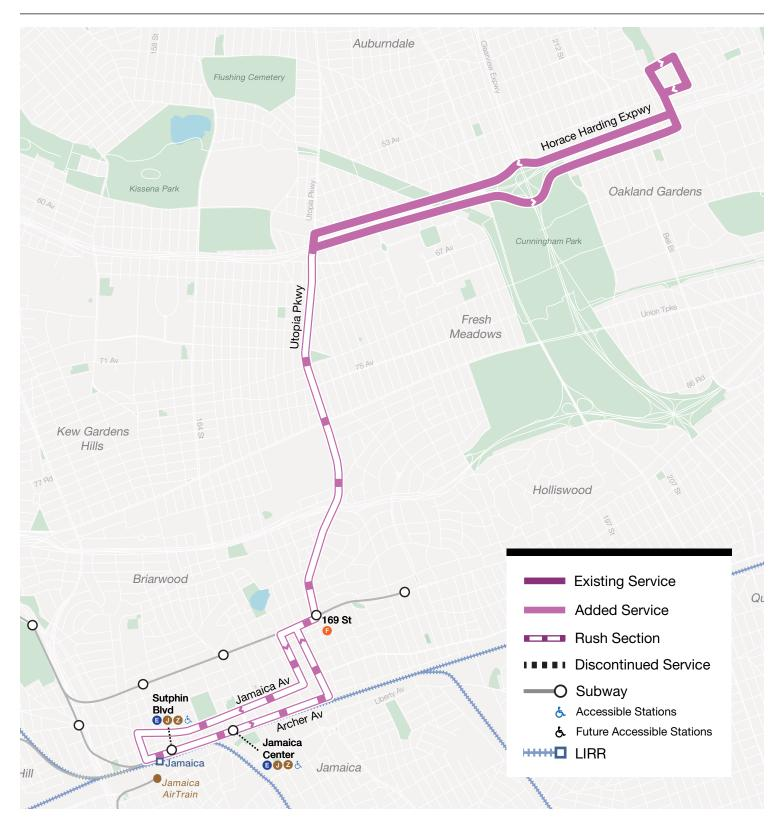
PROPOSED FREQUENCIES* AND HOURS OF OPERATION

	Service Span	Overnight	Early Morning	AM Peak	Midday	PM Peak	Evening	Late Evening
WEEKDAY		12 am - 4 am	4 am - 6 am	6 am - 9 am	9 am - 3 pm	3 pm - 7 pm	7 pm - 9 pm	9 pm - 12 am
Existing	6:25 AM - 12:00 AM	-	-	8	8	11	17	30
Proposed	6:25 AM - 12:00 AM	-	-	7	9	10	15	26
SATURDAY								
Existing	-	-	-	-	-	-	-	-
Proposed	-	-	-	-	-	-	-	-
SUNDAY								
Existing	-	-	-	-	-	-	-	-
Proposed	-	-	-	-	-	-	-	-
*Frequencies indicate how often the bus arrives on average in the peak direction in minutes.								

Existing Q75 frequencies reflect service levels of the existing Q30 QCC branch.

RUSH

Q75 QCC – Jamaica



Q75 QCC – Jamaica

EASTBOUND to QCC

On	Street/At Street	Proposal Note	Connections
1	Archer Av/Sutphin Blvd	Added at existing bus stop	 D 2, LIRR, AirTrain JFK, Q1, Q6, Q8, Q9, Q20, Q24, Q25, Q40, Q41, Q44-SBS, Q54, Q56, Q60, Q65
2	Archer Av/158 St	Added at existing bus stop	Contemporary Co
3	Archer Av/Guy R Brewer Blvd	Added at existing bus stop	Q4, Q5, Q6, Q8, Q9, Q41, Q42, Q56, Q83, Q84, Q85, Q86, Q87, Q89, Q110, Q112, Q115
4	Archer Av/168 St	Added at existing bus stop	Q4, Q5, Q20, Q42, Q44-SBS, Q83, Q84, Q85, Q86, Q87, Q89, Q110
5	168 St/Jamaica Av	Added at existing bus stop	Q2, Q3, Q6, Q8, Q9, Q36, Q41, Q54, Q56, Q76, Q77, Q82, Q110
6	168 St/Hillside Av	Added at existing bus stop	(5 , Q1, Q2, Q3, Q17, Q36, Q43, Q76, Q77, Q82, QM68
7	Utopia Pkwy/Kildare Rd	Added at existing bus stop	
8	Utopia Pkwy/Union Tpke	Added at existing bus stop	Q45, Q46, Q48, QM1, QM5, QM7, QM8, QM31, QM35
9	Utopia Pkwy/73 Av	Added at existing bus stop	
10	Utopia Pkwy/Horace Harding Expwy	Added at existing bus stop	Q17, Q74, Q88
11	Horace Harding Expwy/183 St	Added at existing bus stop	Q17, Q31, Q74, Q88
12	Horace Harding Expwy/188 St	Added at existing bus stop	Q17, Q45, Q88, QM1, QM5, QM7, QM31
13	Horace Harding Expwy/194 St	Added at existing bus stop	
14	Horace Harding Expwy/Francis Lewis Blvd	Added at existing bus stop	Q76
15	Horace Harding Expwy/Oceania St	Added at existing bus stop	
16	Horace Harding Expwy/214 St	Added at existing bus stop	
17	Horace Harding Expwy/218 St	Added at existing bus stop	Q74
18	Springfield Blvd/Horace Harding Expressway N	Added at existing bus stop	Q30, QM5, QM8, QM35
19	Springfield Blvd/56 AV	Added at existing bus stop	Q74
20	56 Av/223 St	Added at existing bus stop	Q27

WESTBOUND to Jamaica

1	56 Av/223 St	Added at existing bus stop	Q27
2	58 Av/223 St	Added at existing bus stop	Q27,Q74

WESTBOUND to Jamaica

On	Street/At Street	Proposal Note	Connections
3	Horace Harding Expwy/Springfield Blvd	Added at existing bus stop	Q27, QM5, QM8, QM35
4	Horace Harding Expwy/218 St	Added at existing bus stop	
5	Horace Harding Expwy/213 St	Added at existing bus stop	
6	Horace Harding Expwy/Oceania St	Added at existing bus stop	
7	Horace Harding Expwy/Francis Lewis Blvd	Added at existing bus stop	Q26, Q76
8	Horace Harding Expwy/Peck Av	Added at existing bus stop	
9	Horace Harding Expwy/188 St	Added at existing bus stop	QM1, QM31
10	Horace Harding Expwy/183 St	Added at existing bus stop	Q17, Q31, Q74, Q88
11	Utopia Pkwy/Horace Harding Expwy	Added at existing bus stop	Q17, Q74, Q88
12	Utopia Pkwy/Jewel Av	Added at existing bus stop	
13	Utopia Pkwy/Union Tpke	Added at existing bus stop	Q45, Q46, Q48, QM1, QM5, QM7, QM8, QM31, QM35
14	Utopia Pkwy/82 Av	Added at existing bus stop	
15	Hillside Av/169 St	Added at existing bus stop	(B), Q2, Q3, Q36, Q76, Q77, Q82
16	Merrick Bl/90 Av	Added at existing bus stop	Q2, Q3, Q6, Q8, Q9, Q17, Q36, Q41, Q54, Q56, Q76, Q77, Q82, Q110
17	Jamaica Av/162 St	Added at existing bus stop	Q4, Q5, Q6, Q8, Q9, Q20, Q25, Q41, Q42, Q54, Q56, Q65, Q85, Q86, Q87, Q89, Q110, Q111, Q112, Q113, Q114, Q115
18	Jamaica Av/150 St	Added at existing bus stop	Q20, Q24, Q25, Q31, Q41, Q42, Q44-SBS, Q56, Q65, Q83, Q84, Q112, Q115
19	Jamaica Av/Sutphin Blvd	Added at existing bus stop	 C, LIRR, Air Train JFK, Q1, Q6, Q8, Q9, Q20, Q24, Q25, Q40, Q41, Q44-SBS, Q54, Q56, Q60, Q65

LOCAL

Q76 Francis Lewis Boulevard North Service between College Point and Jamaica

PROPOSED ROUTE SUMMARY

The Q76 will continue to serve Francis Lewis Blvd, but will be rerouted from 20 Av to 14 Av in College Point to replace existing Q20B service. The Q20 will continue to serve 20 Av.

What's changed since the Proposed Final Plan?

+

Changed routing to serve Cross Island Pkwy and 14 Av in response to public feedback

Added weekend service for riders on 14 Av

EXISTING ROUTES

Q20B, Q76

Ø

PROPOSED CONNECTIONS

Q1, Q2, Q3, Q6, Q8, Q9, Q12, Q13, Q15, Q16, Q17, Q20, Q25, Q26, Q27, Q28, Q30, Q31, Q36, Q41, Q43, Q44-SBS, Q46, Q48, Q50, Q54, Q56, Q61, Q74, Q75, Q77, Q82, Q88, Q110

AVERAGE STOP SPACING

Existing:833ft

Proposed: 1,180 ft

PROPOSED FREQUENCIES* AND HOURS OF OPERATION

	Overnight	Early Morning	AM Peak	Midday	PM Peak	Evening	Late Evening
	12 am - 4 am	4 am - 6 am	6 am - 9 am	9 am - 3 pm	3 pm - 7 pm	7 pm - 9 pm	9 pm - 12 am
5:00 AM - 11:05 PM	-	30	9	14	12	20	36
4:55 AM - 11:05 PM	-	30	9	14	12	20	36
SATURDAY							
5:25 AM - 10:25 PM	-	30	26	30	22	30	40
5:25 AM - 10:25 PM	-	30	26	30	22	30	40
6:25 AM - 10:40 PM	-	-	36	30	30	30	30
6:25 AM - 10:40 PM	-	-	26	30	27	30	30
1 5 5	:55 AM - 11:05 PM :25 AM - 10:25 PM :25 AM - 10:25 PM :25 AM - 10:26 PM	:00 AM - 11:05 PM - :55 AM - 11:05 PM - :25 AM - 10:25 PM - :25 AM - 10:25 PM - :25 AM - 10:25 PM -	:00 AM - 11:05 PM - 30 :55 AM - 11:05 PM - 30 :25 AM - 10:25 PM - 30 :25 AM - 10:25 PM - 30 :25 AM - 10:26 PM	:25 AM - 11:05 PM - 30 9 :55 AM - 11:05 PM - 30 9 :25 AM - 10:25 PM - 30 26 :25 AM - 10:25 PM - 30 26 :25 AM - 10:25 PM - 30 26	:00 AM - 11:05 PM - 30 9 14 :55 AM - 11:05 PM - 30 9 14 :25 AM - 10:25 PM - 30 26 30 :25 AM - 10:25 PM - 30 26 30 :25 AM - 10:25 PM - 30 26 30 :25 AM - 10:25 PM - 30 26 30 :25 AM - 10:25 PM - 30 26 30 :25 AM - 10:40 PM - - 36 30	:00 AM - 11:05 PM - 30 9 14 12 :55 AM - 11:05 PM - 30 9 14 12 :25 AM - 10:25 PM - 30 26 30 22 :25 AM - 10:25 PM - 30 26 30 22 :25 AM - 10:25 PM - 30 26 30 22 :25 AM - 10:25 PM - 30 26 30 22	:00 AM - 11:05 PM - 30 9 14 12 20 :55 AM - 11:05 PM - 30 9 14 12 20 :25 AM - 10:25 PM - 30 26 30 22 30 :25 AM - 10:25 PM - 30 26 30 22 30 :25 AM - 10:25 PM - 30 26 30 22 30 :25 AM - 10:25 PM - 30 26 30 30 30 :25 AM - 10:25 PM - 30 30 30 30 30

*Frequencies indicate how often the bus arrives on average in the peak direction in minutes.

no change added service reduced service

LOCAL

Q76 Francis Lewis Boulevard North Service between College Point and Jamaica



Queens Bus Network Redesign

Proposed Final Plan Addendum

Q76 Francis Lewis Boulevard North

NORTHBOUND to College Point

On	Street/At Street	Proposal Note	Connections
	165 St Terminal/Bay 3	Removed due to new routing	
	165 St/Hillside Av	Removed due to new routing	
1	168 St/Terminal N	Newstoplocation	Q6, Q8, Q9, Q17, Q30, Q31, Q41, Q75, Q110
2	Hillside Av/168 Pl	Кеер	Q1, Q2, Q3, Q17, Q30, Q31, Q36, Q43, Q75, Q82
3	Hillside Av/171 St	Кеер	Q2, Q30, Q31, Q36, Q43, Q75, Q77, Q82, QM68
4	Hillside Av/175 St	Кеер	Q17, Q77
5	Hillside Av/179 St	Кеер	[], Q1, Q2, Q17, Q36, Q43, Q77, Q82, QM68
	Hillside Av/181St	Removed to improve speed & reliability	
6	Hillside Av/182 Pl	Кеер	Q1, Q17, Q36, Q82
	Hillside Av/184 St	Removed to improve speed & reliability	
7	Hillside Av/187 St	Кеер	Q1, Q17, Q36, Q43, Q77, Q82
	Hillside Av/189 St	Removed to improve speed & reliability	
8	Hillside Av/191 St	Кеер	Q1, Q36, Q43
	Hillside Av/193 St	Removed to improve speed & reliability	
9	Hillside Av/195 Pl	Кеер	Q1, QM68
	Hillside Av/199 St	Removed to improve speed & reliability	
10	Hillside Av/202 St	Кеер	Q1, Q36, Q43, Q77, Q82, QM68
11	Francis Lewis Blvd/Whitehall Terr	Кеер	Q1, Q36, Q43, Q77, Q82, QM68
12	Francis Lewis Blvd/86 Rd	Кеер	
	Francis Lewis Blvd/Epsom Course	Removed to improve speed & reliability	
13	Francis Lewis Blvd/Grand Central Pkwy	Кеер	
14	Francis Lewis Blvd/Union Tpke	Кеер	Q46,Q48
15	Francis Lewis Blvd/73 Av	Кеер	Q88, QM5, QM8, QM35
16	Francis Lewis Blvd/Horace Harding Expwy S	Кеер	Q30, Q74, Q75
17	Francis Lewis Blvd/Horace Harding Expwy N	Кеер	Q26, Q30, Q74, Q75
	Francis Lewis Blvd/58 Av	Removed to improve speed & reliability	
18	Francis Lewis Blvd/56 Av	Кеер	
	Francis Lewis Blvd/53 Av	Removed to improve speed & reliability	
19	Francis Lewis Blvd/50 Av	Кеер	
	Francis Lewis Blvd/48 Av	Removed to improve speed & reliability	
20	Francis Lewis Blvd/47 Av	Кеер	Q27,Q31
	Francis Lewis Blvd/46 Av	Removed to improve speed & reliability	

NORTHBOUND to College Point

On	Street/At Street	Proposal Note	Connections		
21	Francis Lewis Blvd/45 Rd	Кеер	Q12, Q13		
	Francis Lewis Blvd/44 Av	Removed to improve speed & reliability			
22	Francis Lewis Blvd/43 Av	Кеер	Q12,Q13		
23	Francis Lewis Blvd/42 Av	Newstoplocation			
	Francis Lewis Blvd/Station Rd	Removed to improve speed & reliability			
24	Francis Lewis Blvd/38 Av	Кеер			
25	Francis Lewis Blvd/35 Av	Кеер			
26	Francis Lewis Blvd/34 Av	Кеер			
	Francis Lewis Blvd/33 Av	Removed to improve speed & reliability			
27	Francis Lewis Blvd/32 Rd	Кеер			
28	Francis Lewis Blvd/172 St	Кеер	Q16		
	Francis Lewis Blvd/28 Av	Removed to improve speed & reliability			
29	Francis Lewis Blvd/169 St	Кеер	Q16		
	Francis Lewis Blvd/25 Av	Removed to improve speed & reliability			
30	Francis Lewis Blvd/24 Av	Кеер			
31	Francis Lewis Blvd/21 Rd	Кеер			
32	Francis Lewis Blvd/Willets Pt Blvd	Newstoplocation	QM20		
	Francis Lewis Blvd/160 St	Removed to improve speed & reliability			
33	Francis Lewis Blvd/17 Rd	Кеер	Q61		
34	Francis Lewis Blvd/16 Av	Кеер			
	Cross Island Pkwy/154 St	Removed to improve speed & reliability			
35	Cross Island Pkwy/Clintonville St	Кеер	Q61		
	Cross Island Pkwy/150 Pl	Removed to improve speed & reliability			
36	Cross Island Pkwy/150 St	Кеер	Q15		
37	14 Av/147 St	Кеер			
	14 Av/146 St	Removed to improve speed & reliability			
	Parsons Blvd/14 Av	Removed due to new routing			
	Parsons Blvd/17 Rd	Removed due to new routing			
	Parsons Blvd/20 Av	Removed due to new routing			
38	14 Av/Whitestone Expwy	New stop location	Q44-SBS, Q50, QM2, QM32		
39	14 Av/142 St	Added at existing bus stop			
40	14 Av/139 St	Added at existing bus stop			
41	14 Av/132 St	Added at existing bus stop			
42	14 Av/128 St	Added at existing bus stop	Q25		
43	14 Av/123 St	Added at existing bus stop	Q20, Q26		
	20 Av/Whitestone Expwy	Removed due to new routing			
	20 Av/Babies R Us	Removed due to new routing			
	20 Av/College Pt Center	Removed due to new routing			
	20 Av/132 St	Removed due to new routing			
	20 Av/131 St	Removed due to new routing			

NORTHBOUND to College Point

On	Street/At Street	Proposal Note	Connections
	131St/15Av	Removed due to new routing	
	132 St /20 Av	Removed due to new routing	

SOUTHBOUND to Jamaica

1	College Pt Blvd/15 Av	Added at existing bus stop	Q26
2	15 Av/127 St	Added at existing bus stop	Q25
3	14 Av/132 St	Added at existing bus stop	
4	14 Av/137 St	Added at existing bus stop	
5	14 Av/143 St	Added at existing bus stop	Q50, QM2, QM32
	132 St/20 Av	Removed due to new routing	
	20 Av/Opp Shoprite	Removed due to new routing	
	20 Av/College Pt Center	Removed due to new routing	
	20 Av/Postal Facility	Removed due to new routing	
	Parsons Blvd/20 Av	Removed due to new routing	
	Parsons Blvd/17 Av	Removed due to new routing	
6	14 Av/Parsons Blvd	Кеер	Q44-SBS, Q50, QM2, QM32
7	14 Av/146 Pl	Кеер	
	Cross Island Pkwy/149 St	Removed to improve speed & reliability	
8	Cross Island Pkwy/Murray St	Кеер	Q15
9	Cross Island Pkwy/Clintonville St	Кеер	
	Cross Island Pkwy/154 St	Removed to improve speed & reliability	
10	Francis Lewis Blvd/Locke Av	Кеер	Q61
11	Francis Lewis Blvd/17 Av	Кеер	
	Francis Lewis Blvd/18 Av	Removed to improve speed & reliability	
12	Francis Lewis Blvd/20 Rd	Кеер	Q61, QM20
	Francis Lewis Blvd/21 Av	Removed to improve speed & reliability	
13	Francis Lewis Blvd/163 St	Кеер	
	Francis Lewis Blvd/24 Av	Removed to improve speed & reliability	
14	Francis Lewis Blvd/25 Av	Кеер	
	Francis Lewis Blvd/168 St	Removed to improve speed & reliability	
15	Francis Lewis Blvd/169 St	Кеер	
	Francis Lewis Blvd/170 St	Removed to improve speed & reliability	
16	Francis Lewis Blvd/171 St	Кеер	Q16
17	Francis Lewis Blvd/32 Av	Кеер	Q16, Q28
18	Francis Lewis Blvd/33 Av	Кеер	
19	Francis Lewis Blvd/35 Av	Added at existing bus stop	
	Francis Lewis Blvd/192 St	Removed to improve speed & reliability	
	Francis Lewis Blvd/194 St	Removed to improve speed & reliability	
20	Francis Lewis Blvd/37 Av	Кеер	
	Francis Lewis Blvd/Station Rd	Removed to improve speed & reliability	
21	Francis Lewis Blvd/42 Av	Кеер	Q12,Q13

SOUTHBOUND to Jamaica

On Street/At Street		Proposal Note	Connections
22	Francis Lewis Blvd/44 Av	Кеер	Q12, Q13
	Francis Lewis Blvd/45 Av	Removed to improve speed & reliability	
23	Francis Lewis Blvd/45 Dr	Newstoplocation	Q27,Q31
	Francis Lewis Blvd/46 Av	Removed to improve speed & reliability	
24	Francis Lewis Blvd/47 Av	Кеер	Q27,Q31
	Francis Lewis Blvd/48 Av	Removed to improve speed & reliability	
25	Francis Lewis Blvd/50 Av	Кеер	
	Francis Lewis Blvd/53 Av	Removed to improve speed & reliability	
26	Francis Lewis Blvd/56 Av	Кеер	Q26
	Francis Lewis Blvd/58 Av	Removed to improve speed & reliability	
27	Francis Lewis Blvd/Horace Harding Expwy N	Кеер	Q26, Q30, Q74, Q75
28	Francis Lewis Blvd/Horace Harding Expwy S	Кеер	Q30, Q74, Q75
29	Francis Lewis Blvd/73 Av	Кеер	Q88, QM5, QM8, QM35
30	Francis Lewis Blvd/Union Tpke	Кеер	Q46,Q48
31	Francis Lewis Blvd/Mclaughlin Av	Кеер	
	Francis Lewis Blvd/Epsom Course	Removed to improve speed & reliability	
32	Francis Lewis Blvd/204 St	Кеер	
33	Francis Lewis Blvd/Hillside Av	Кеер	Q1, Q36, Q43, Q77, Q82, QM68
34	Hillside Av/202 St	Кеер	Q1, Q43, QM68
35	Hillside Av/198 St	Кеер	
36	Hillside Av/193 St	Кеер	
	Hillside Av/191St	Removed to improve speed & reliability	
37	Hillside Av/188 St	Кеер	Q2, Q3, Q17, QM68
	Hillside Av/187 St	Removed to improve speed & reliability	
38	Hillside Av/Chelsea St	New stop location	Q77,Q82
39	Hillside Av/Avon St	Кеер	Q36, Q43, Q82, QM68
40	Hillside Av/Midland Pkwy	Кеер	[], Q1, Q2, Q3, Q17, Q43
41	Hillside Av/Edgerton Blvd	Кеер	[], Q1, Q2, Q17, Q43, Q77
42	Hillside Av/172 St	Кеер	
	Hillside Av/169 St	Removed due to new routing	
	165 St / 165 St Terminal	Removed due to new routing	
43	169 St/Hillside Av	Added at existing bus stop	 Q1, Q17, Q30, Q31, Q43, Q75
44	169 St/Terminal N	New stop location	Q6, Q8, Q9, Q17, Q30, Q31, Q41, Q54, Q56, Q75, Q110

RUSH

Q77 Francis Lewis Boulevard South Service between Jamaica and Springfield Gardens

PROPOSED ROUTE SUMMARY

The Q77 will be extended south to provide new service along Springfield Blvd and 147 Av. The route will have limited-stop Rush service along Hillside Av, where the Q1, Q3, and Q76 will serve local stops.

What's changed since the Proposed Final Plan?

No changes

EXISTING ROUTES

Q77

Ø

PROPOSED CONNECTIONS

Q1, Q2, Q3, Q4, Q5, Q6, Q8, Q9, Q17, Q27, Q30, Q31, Q36, Q41, Q43, Q51, Q54, Q56, Q75, Q76, Q82, Q83, Q84, Q85, Q86, Q87, Q89, Q110, Q111, Q113, Q114

AVERAGE STOP SPACING

Existing: 788 ft

Proposed: 1,056 ft

PROPOSED FREQUENCIES* AND HOURS OF OPERATION

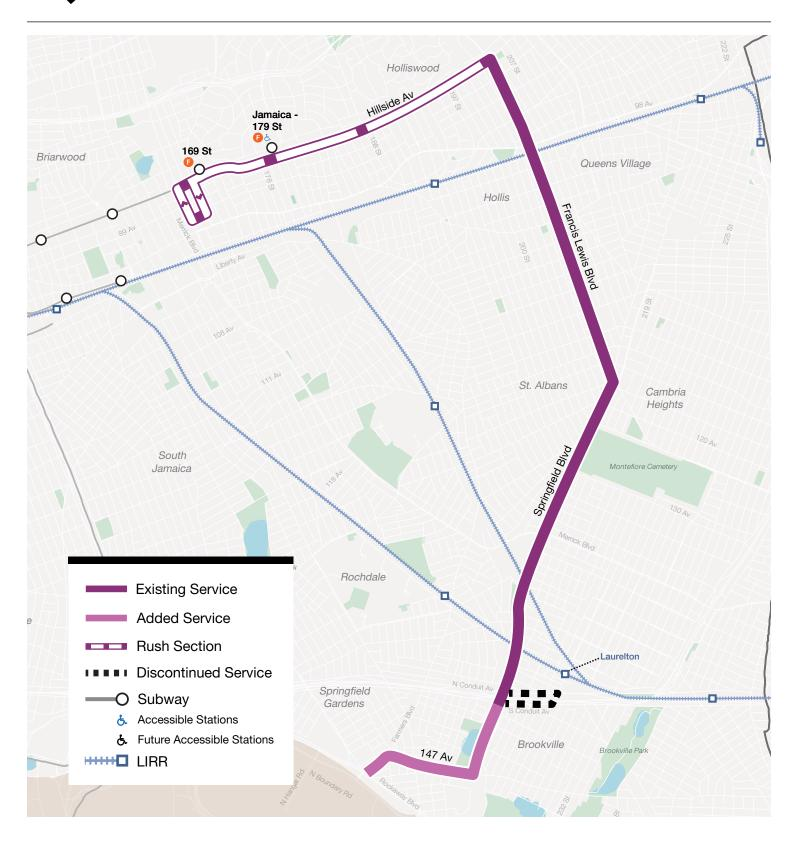
	Service Span	Overnight	Early Morning	AM Peak	Midday	PM Peak	Evening	Late Evening
WEEKDAY		12 am - 4 am	4 am - 6 am	6 am - 9 am	9 am - 3 pm	3 pm - 7 pm	7 pm - 9 pm	9 pm - 12 am
Existing	5:50 AM - 9:30 PM	-	20	8	11	8	15	30
Proposed	5:30 AM - 9:55 AM	-	20	8	11	8	13	30
SATURDAY								
Existing	6:15 AM - 9:00 PM	-	-	23	20	20	24	60
Proposed	6:15 AM - 9:00 PM	-	-	26	20	20	24	60
SUNDAY								
Existing	6:55 AM - 10:10 PM	-	-	36	30	30	30	40
Proposed	6:55 AM - 10:25 AM	-	-	36	30	30	30	40
-		-						-

*Frequencies indicate how often the bus arrives on average in the peak direction in minutes.

no change added service reduced service

RUSH

Q77 Francis Lewis Boulevard South Service between Jamaica and Springfield Gardens



Queens Bus Network Redesign

Q77 Francis Lewis Boulevard South

NORTHBOUND to Jamaica

On	Street/At Street	Proposal Note	Connections
1	Farmers Blvd/Rockaway Blvd	Added at existing bus stop	Q6
2	147 Av/Guy R Brewer Blvd	Added at existing bus stop	Q113,Q114
3	147 Av/184 St	Newstoplocation	
4	Springfield Blvd/Springfield Ln	Newstoplocation	Q111
5	Springfield Blvd/145 Rd	New stop location	
6	Springfield Blvd/145 Av	Кеер	Q85, Q89
	South Conduit Av/221St	Removed due to new routing	
7	Springfield Blvd/144 Av	Кеер	
8	Springfield Blvd/143 Av	Кеер	
	Springfield Blvd/141 Rd	Removed to improve speed & reliability	
9	Springfield Blvd/141 Av	Кеер	
10	Springfield Blvd/138 Rd	Кеер	
11	Springfield Blvd/Eastgate Plaza	Кеер	
12	Springfield Blvd/136 Av	Кеер	Q5, Q86, Q87, QM63, QM65
13	Springfield Blvd/Merrick Blvd	Кеер	Q5, Q86, Q87, QM63, QM65
14	Springfield Blvd/132 Rd	Кеер	
	Springfield Blvd/131 Av	Removed to improve speed & reliability	
15	Springfield Blvd/130 Av	Кеер	
16	Springfield Blvd/Montefiore Cemetery	Кеер	
	Springfield Blvd/121 Av	Removed to improve speed & reliability	
17	Springfield Blvd/120 Av	Кеер	Q84
18	Francis Lewis Blvd/Springfield Blvd	Кеер	Q27
19	Francis Lewis Blvd/Linden Blvd	Кеер	Q4, Q51, QM64
20	Francis Lewis Blvd/116 Av	Кеер	Q4, Q51, QM64
	Francis Lewis Blvd/115 Av	Removed to improve speed & reliability	
21	Francis Lewis Blvd/Murdock Av	Кеер	Q83
	Francis Lewis Blvd/113 Av	Removed to improve speed & reliability	
22	Francis Lewis Blvd/112 Av	Кеер	
	Francis Lewis Blvd/111 Av	Removed to improve speed & reliability	
23	Francis Lewis Blvd/Hollis Av	Кеер	Q2
	Francis Lewis Blvd/109 Av	Removed to improve speed & reliability	
	Francis Lewis Blvd/104 Av	Removed to improve speed & reliability	
24	Francis Lewis Blvd/100 Av	Кеер	Q110
25	Francis Lewis Blvd/Jamaica Av	Кеер	Q110
26	Francis Lewis Blvd/93 Av	Кеер	
	Francis Lewis Blvd/90 Av	Removed to improve speed & reliability	
27	Francis Lewis Blvd/89 Av	Кеер	Q1, Q36, Q43, Q76, Q82, QM68

NORTHBOUND to Jamaica

On	Street/At Street	Proposal Note	Connections
28	Hillside Av/205 St	Кеер	Q1, Q36, Q76, Q77, Q82, QM68
	Hillside Av/202 St	Removed to provide nonstop "Rush" service	
	Hillside Av/198 St	Removed to provide nonstop "Rush" service	
	Hillside Av/193 St	Removed to provide nonstop "Rush" service	
	Hillside Av/191 St	Removed to provide nonstop "Rush" service	
29	Hillside Av/188 St	Кеер	Q2, Q3, Q17, QM68
	Hillside Av/187 St	Removed to provide nonstop "Rush" service	
	Hillside Av/Dalny Rd	Removed to provide nonstop "Rush" service	
	Hillside Av/Avon St	Removed to provide nonstop "Rush" service	
30	Hillside Av/Midland Pkwy	Кеер	() , Q1, Q2, Q3, Q17, Q43
	Hillside Av/Edgerton Blvd	Removed to provide nonstop "Rush" service	
	Hillside Av/172 St	Removed to provide nonstop "Rush" service	
	Hillside Av/Homelawn St	Removed to provide nonstop "Rush" service	
	165 St/165 St Terminal	Removed due to new routing	
31	169 St/Hillside Av	Added at existing bus stop	() , Q1, Q17, Q30, Q31, Q43, Q75
32	169 St/Terminal N	New stop location	Q6, Q8, Q9, Q17, Q30, Q31, Q41, Q54, Q56, Q75, Q110

SOUTHBOUND to Springfield Gardens

	165 St Term/165 St Term Bay 8	Removed due to new routing	
	165 St/Hillside Av	Removed due to new routing	
1	168 St Terminal N	New stop location	Q6, Q8, Q9, Q17, Q30, Q31, Q41, Q75, Q110
2	Hillside Av/168 Pl	Кеер	[], Q1, Q2, Q3, Q17, Q30, Q31, Q36, Q43, Q75, Q82
	Hillside Av/171 St	Removed to provide nonstop "Rush" service	
	Hillside Av/175 St	Removed to provide nonstop "Rush" service	
3	Hillside Av/178 St	Кеер	[], Q1, Q2, Q3, Q36, Q43, Q76, Q82, QM68
	Hillside Av/181St	Removed to provide nonstop "Rush" service	

SOUTHBOUND to Springfield Gardens

On Street/At Street		Proposal Note	Connections
	Hillside Av/182 Pl	Removed to provide nonstop "Rush" service	
	Hillside Av/184 St	Removed to provide nonstop "Rush" service	
4	Hillside Av/187 Pl	Кеер	Q1, Q2, Q3, Q17, Q36, Q43, Q76, QM68
	Hillside Av/189 St	Removed to provide nonstop "Rush" service	
	Hillside Av/191 St	Removed to provide nonstop "Rush" service	
	Hillside Av/193 St	Removed to provide nonstop "Rush" service	
	Hillside Av/195 Pl	Removed to provide nonstop "Rush" service	
	Hillside Av/199 St	Removed to provide nonstop "Rush" service	
	Hillside Av/202 St	Removed to provide nonstop "Rush" service	
5	Hillside Av/Fancis Lewis Blvd	Кеер	Q1, Q36, Q76
6	Francis Lewis Blvd/89 Av	Кеер	Q1, Q36, Q43, Q82, QM68
	Francis Lewis Blvd/90 Av	Removed to improve speed & reliability	
7	Francis Lewis Blvd/93 Av	Кеер	
8	Francis Lewis Blvd/Jamaica Av	Кеер	Q110
9	Francis Lewis Blvd/99 Av	Кеер	Q110
	Francis Lewis Blvd/100 Av	Removed to improve speed & reliability	
10	Francis Lewis Blvd/104 Av	Кеер	
	Francis Lewis Blvd/109 Av	Removed to improve speed & reliability	
11	Francis Lewis Blvd/Hollis Av	Кеер	Q2
	Francis Lewis Blvd/111 Av	Removed to improve speed & reliability	
12	Francis Lewis Blvd/112 Av	Кеер	
	Francis Lewis Blvd/113 Av	Removed to improve speed & reliability	
13	Francis Lewis Blvd/Murdock Av	Кеер	Q83
	Francis Lewis Blvd/115 Av	Removed to improve speed & reliability	
14	Francis Lewis Blvd/116 Av	Кеер	Q4, Q51, QM64
15	Francis Lewis Blvd/Linden Blvd	Кеер	Q4, Q51, QM64
16	Francis Lewis Blvd/Nashville Blvd	Кеер	Q27
17	Springfield Blvd/120 Av	Кеер	Q27, Q84
	Springfield Blvd/121 Av	Removed to improve speed & reliability	
18	Springfield Blvd/122 Av	Кеер	
19	Springfield Blvd/197 St	Кеер	
	Springfield Blvd/193 St	Removed to improve speed & reliability	
20	Springfield Blvd/Lucas St	Кеер	

SOUTHBOUND to Springfield Gardens

On	Street/At Street	Proposal Note	Connections
21	Springfield Blvd/Merrick Blvd	Кеер	Q5, Q86, Q87, QM63, QM65
22	Springfield Blvd/135 Av	Кеер	Q5, Q86, Q87, QM63, QM65
23	Springfield Blvd/Eastgate Plz	Кеер	
24	Springfield Blvd/139 Av	Кеер	Q85, Q89
25	Springfield Blvd/141 Av	Кеер	
26	Springfield Blvd/143 Av	Кеер	
	SConduit Av/221St	Removed due to new routing	
27	Springfield Blvd/145 Rd	Кеер	
28	Springfield Blvd/147 Av	New stop location	Q111
29	147 Av/184 St	Added at existing bus stop	
30	147 Av/Guy R Brewer Blvd	Added at existing bus stop	Q113,Q114
31	Farmers Blvd/Rockaway Blvd	Added at existing bus stop	Q6

LIMITED

Q80 Lefferts Boulevard Service between Kew Gardens and JFK Airport

PROPOSED ROUTE SUMMARY

The new Q80 will replace the Q10 limited branch, providing more frequent and new overnight service along the entire length of Lefferts Blvd. With both the Q10 and Q80, Lefferts Blvd riders will see more frequent service overall.

What's changed since the Proposed Final Plan?



New route number in response to feedback from 130 St/Rockaway Blvd riders

EXISTING ROUTES

Q10

PROPOSED CONNECTIONS

LIRR

AirTrain JFK

B15, Q3, Q7, Q8, Q10, Q24, Q37, Q41, Q45, Q46, Q48, Q51, Q54, Q55, Q56, Q60, Q112

AVERAGE STOP SPACING

Existing: N/A

Proposed: 1,363 ft

PROPOSED FREQUENCIES* AND HOURS OF OPERATION

	Service Span	Overnight	Early Morning	AM Peak	Midday	PM Peak	Evening	Late Evening
WEEKDAY		12 am - 4 am	4 am - 6 am	6 am - 9 am	9 am - 3 pm	3 pm - 7 pm	7 pm - 9 pm	9 pm - 12 am
Existing	5:45 AM - 9:30 PM	-	60	15	15	13	15	60
Proposed	24 hours	30	17	10	13	10	13	26
SATURDAY	21110410			10			10	
SATUNDAT								
Existing	6:10 AM - 9:25 PM	-	-	15	15	15	15	-
Proposed	24 hours	30	20	15	15	15	15	26
SUNDAY								
Existing	6:10 AM - 9:25 PM	-	-	15	15	15	15	-
Proposed	24 hours	30	20	16	15	15	17	26

*Frequencies indicate how often the bus arrives on average in the peak direction in minutes.

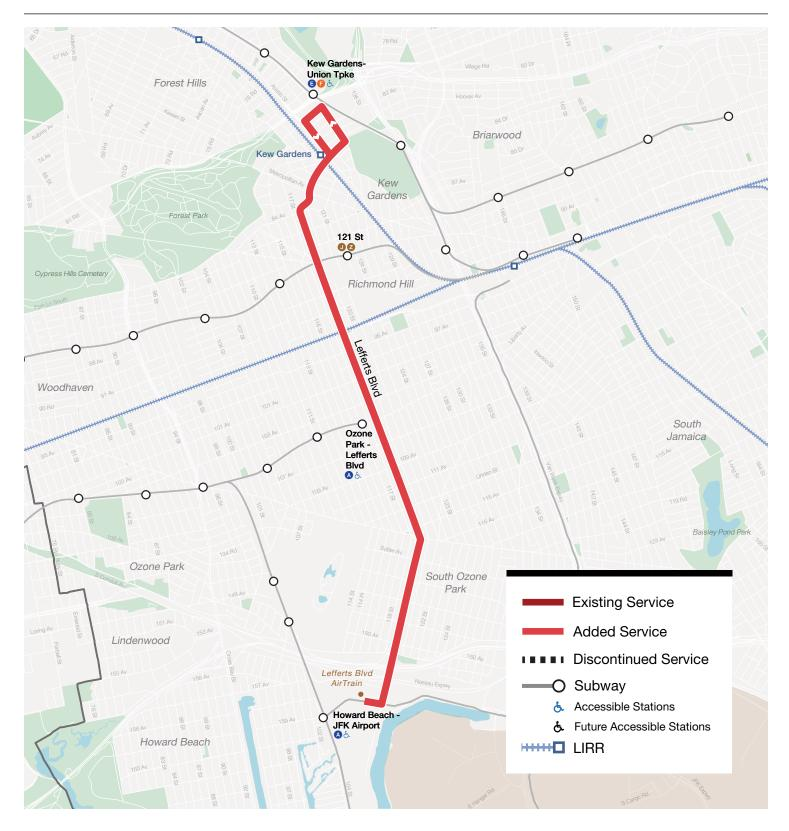
no change added service reduced service

Existing Q80 frequencies reflect service levels of the existing Q10 Limited branch that travels the entire length of Lefferts Blvd.

Queens Bus Network Redesign

LIMITED

Q80 Lefferts Boulevard Service between Kew Gardens and JFK Airport



Q80 Lefferts Boulevard

NORTHBOUND to Kew Gardens

On	Street/At Street	Proposal Note	Connections
1	Lefferts Blvd/AirTrain Station	Added at existing bus stop	AirTrain JFK, B15, Q3
2	Lefferts Blvd/150 Av	Added at existing bus stop	B15
3	Lefferts Blvd/135 Av	Added at existing bus stop	
4	Lefferts Blvd/Rockaway Blvd	Added at existing bus stop	Q7,Q37
5	Lefferts Blvd/Linden Blvd	Added at existing bus stop	Q51
6	Lefferts Blvd/109 Av	Added at existing bus stop	Q41
7	Lefferts Blvd/Liberty Av	Added at existing bus stop	(A),Q112
8	Lefferts Blvd/101 Av	Added at existing bus stop	Q8
9	Lefferts Blvd/94 Av	Added at existing bus stop	Q24
10	Lefferts Blvd/89 Av	Added at existing bus stop	
11	Lefferts Blvd/Jamaica Av	Added at existing bus stop	0 2 , Q55, Q56
12	Lefferts Blvd/85 Av	Added at existing bus stop	
13	Lefferts Blvd/Metropolitan Av	Added at existing bus stop	Q54
14	Lefferts Blvd/Austin St	Added at existing bus stop	LIRR
15	Kew Gardens Rd/82 Rd	Added at existing bus stop	Q10, QM18
16	Kew Gardens Rd/80 Rd	Added at existing bus stop	(E) (D), Q37, Q45, Q46, Q48, Q60, QM18, QM63, QM64, QM65, QM68

SOUTHBOUND to JFK Airport

1	Kew Gardens Rd/80 Rd	Added at existing bus stop	(E) (E), Q37, Q45, Q46, Q48, Q60, QM18, QM63, QM64, QM65, QM68
2	80 Rd/Austin St	Added at existing bus stop	Q10
3	Austin St/Mowbray Dr	Added at existing bus stop	LIRR, QM18
4	Lefferts Blvd/83 Av	Added at existing bus stop	LIRR, Q10
5	Lefferts Blvd/Metropolitan Av	Added at existing bus stop	Q54
6	Lefferts Blvd/85 Av	Added at existing bus stop	
7	Lefferts Blvd/Jamaica Av	Added at existing bus stop	Q55,Q56
8	Lefferts Blvd/89 Av	Added at existing bus stop	
9	Lefferts Blvd/Atlantic Av	Added at existing bus stop	Q24
10	Lefferts Blvd/101 Av	Added at existing bus stop	Q8
11	Lefferts Blvd/Liberty Av	Added at existing bus stop	(A),Q112
12	Lefferts Blvd/109 Av	Added at existing bus stop	Q41
13	Lefferts Blvd/Linden Blvd	Added at existing bus stop	Q51, QM18
14	Lefferts Blvd/115 Av	Added at existing bus stop	Q7,Q37
15	Lefferts Blvd/135 Av	Added at existing bus stop	Q37, QM18
16	Lefferts Blvd/150 Av	Added at existing bus stop	B15
17	Lefferts Blvd/Air Train Station	Added at existing bus stop	AirTrain JFK, B15, Q3

RUSH

Q82 Belmont Park – Jamaica

PROPOSED ROUTE SUMMARY

The new Q82 will connect Belmont Park to Jamaica, replacing Q110 service on Hempstead Av and Q36 service on 212 St/212 Pl. The route will have limited-stop Rush service on Hillside Av, where the Q1, Q3, and Q76` will serve local stops.

What's changed since the Proposed Final Plan?

Minor stop balancing

EXISTING ROUTES

Q36, Q110

Ø

PROPOSED CONNECTIONS

Q1, Q2, Q3, Q6, Q8, Q9, Q17, Q27, Q30, Q31, Q36, Q41, Q43, Q54, Q56, Q75, Q76, Q77, Q110

AVERAGE STOP SPACING

Existing: N/A

Proposed: 1,314 ft

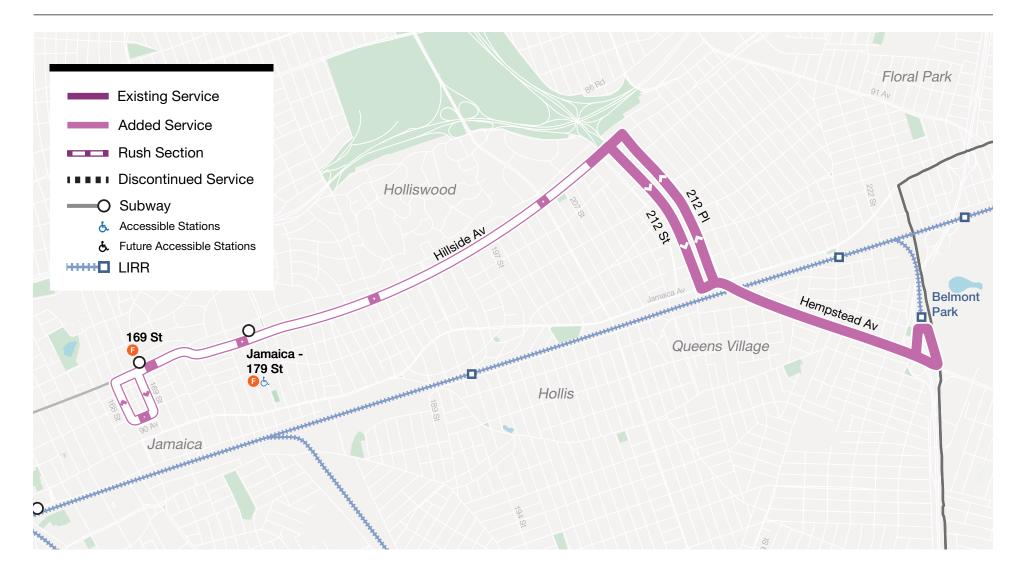
PROPOSED FREQUENCIES* AND HOURS OF OPERATION

	Service Span	Overnight	Early Morning	AM Peak	Midday	PM Peak	Evening	Late Evening
WEEKDAY		12 am - 4 am	4 am - 6 am	6 am - 9 am	9 am - 3 pm	3 pm - 7 pm	7 pm - 9 pm	9 pm - 12 am
Existing	-	-	-	-	-	-	-	-
Proposed	4:00 AM - 12:50 AM	-	24	15	20	16	15	23
SATURDAY								
Existing	-	-	-	-	-	-	-	-
Proposed	5:20 AM - 12:50 AM	-	30	20	20	20	20	23
SUNDAY								
Existing	-	-	-	-	-	-	-	-
Proposed	5:10 AM - 12:50 AM	-	30	26	20	20	20	30

*Frequencies indicate how often the bus arrives on average in the peak direction in minutes.

no change added service reduced service

Q82 Belmont Park – Jamaica



Q82 Belmont Park – Jamaica

EASTBOUND to Belmont Park

On	Street/At Street	Proposal Note	Connections
1	168 St/Terminal N	New stop location	Q6, Q8, Q9, Q17, Q30, Q31, Q41, Q75, Q110
2	Hillside Av/168 Pl	Added at existing bus stop	[], Q2, Q3, Q30, Q31, Q43, Q75, Q76, Q77, QM68
3	Hillside Av/180 St	Added at existing bus stop	[], Q1, Q2, Q3, Q17, Q43, Q76, Q77, QM68
4	Hillside Av/187 Pl	Added at existing bus stop	Q1, Q2, Q3, Q17, Q36, Q43, Q76, QM68
5	Hillside Av/Francis Lewis Blvd	Added at existing bus stop	Q1,Q36,Q76
6	Hillside Av/210 St	Added at existing bus stop	Q1, Q36, Q43
7	Hillside Av/212 St	Added at existing bus stop	
8	212 PI/90 Av	Added at existing bus stop	
9	212 PI/93 Av	Added at existing bus stop	
10	Hempstead Av/213 St	Added at existing bus stop	Q110
11	Hempstead Av/99 Av	Added at existing bus stop	
12	Hempstead Av/217 Ln	Added at existing bus stop	
13	Hempstead Av/Springfield Blvd	Added at existing bus stop	Q2,Q27
14	Hempstead Av/221St	Newstoplocation	
15	Hempstead Av/225 St	Added at existing bus stop	
16	Belmont Park Racetrack/UBS Arena	Newstoplocation	

WESTBOUND to Jamaica

1	Belmont Park Racetrack/UBS Arena	New stop location	Q2
2	Hempstead Av/225 St	Added at existing bus stop	
3	Hempstead Av/221St	Added at existing bus stop	Q27
4	Hempstead Av/Springfield Blvd	Added at existing bus stop	Q2,Q27
5	Hempstead Av/217 St	Added at existing bus stop	Q110
6	Jamaica Av/212 Pl	Added at existing bus stop	
7	212 St/93 Av	Added at existing bus stop	
8	212 St/90 Av	Added at existing bus stop	
9	Hillside Av/211St	Added at existing bus stop	Q1,Q36,Q43
10	Hillside Av/Francis Lewis Blvd	Added at existing bus stop	Q43, Q76, QM68
11	Hillside Av/188 St	Added at existing bus stop	Q2, Q3, Q17, QM68
12	Hillside Av/Midland Pkwy	Added at existing bus stop	() , Q1, Q2, Q3, Q17, Q43
13	169 St/Hillside Av	Added at existing bus stop	₽ 01, Q17, Q30, Q31, Q43, Q75
14	169 St/Terminal N	Newstoplocation	Q6, Q8, Q9, Q17, Q30, Q31, Q41, Q54, Q56, Q75, Q110

LOCAL

Q83 Liberty/Murdock Avenues Service between Cambria Heights and Jamaica

PROPOSED ROUTE SUMMARY

The Q83 will maintain its existing daytime routing between Cambria Heights and Jamaica. Overnight, the route will no longer travel to the Queens Village LIRR station and will instead provide new 24/7 service for riders on 113 Dr/114 Av.

What's changed since the Proposed Final Plan?



Revised stops along Liberty and Archer Avs in response to public feedback

Changed route type from Rush to Local

EXISTING ROUTES

Q83

PROPOSED CONNECTIONS

BDDD

Q1, Q3, Q4, Q5, Q6, Q8, Q9, Q20, Q24, Q25, Q27, Q30, Q31, Q41, Q42, Q43, Q44-SBS, Q54, Q56, Q65, Q75, Q77, Q84, Q85, Q86, Q87, Q89, Q110, Q111, Q112, Q113, Q114, Q115

AVERAGE STOP SPACING

Existing: 729 ft

Proposed: 1,092 ft

PROPOSED FREQUENCIES* AND HOURS OF OPERATION

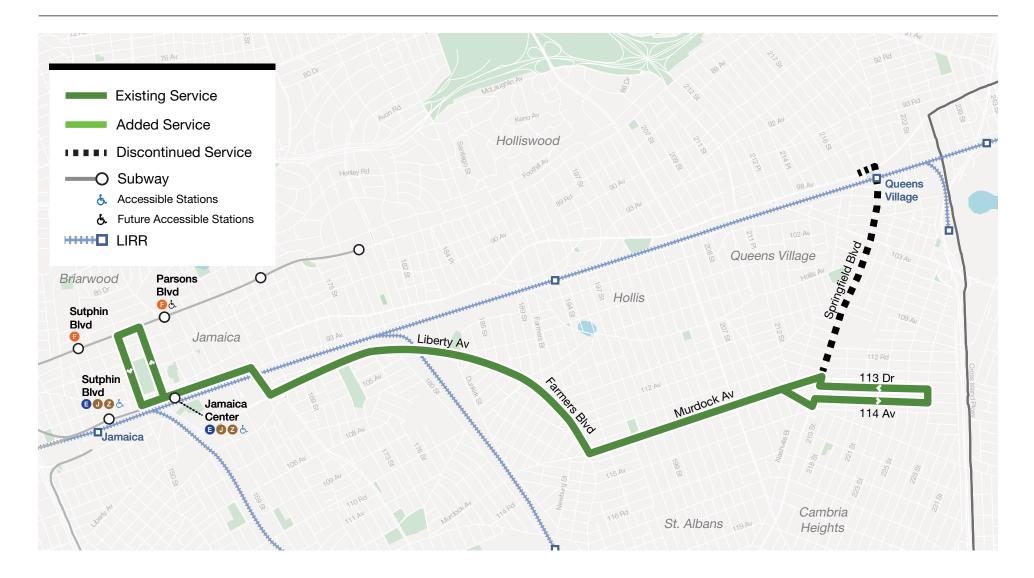
	Service Span	Overnight	Early Morning	AM Peak	Midday	PM Peak	Evening	Late Evening
WEEKDAY		12 am - 4 am	4 am - 6 am	6 am - 9 am	9 am - 3 pm	3 pm - 7 pm	7 pm - 9 pm	9 pm - 12 am
Existing	24 hours	34	9	4	9	5	6	12
Proposed	24 hours	30	9	4	9	5	6	12
SATURDAY								
Existing	24 hours	34	20	10	10	10	12	16
Proposed	24 hours	34	17	11	10	10	12	16
SUNDAY								
Existing	24 hours	40	24	14	14	12	13	16
Proposed	24 hours	40	24	14	14	12	13	16

*Frequencies indicate how often the bus arrives on average in the peak direction in minutes.

no change added service reduced service



Q83 Liberty/Murdock Avenues Service between Cambria Heights and Jamaica



Q83 Liberty/Murdock Avenues

EASTBOUND to Cambria Heights

On	Street/At Street	Proposal Note	Connections
1	153 St/Hillside Av	Кеер	[], Q1, Q24, Q25, Q43, Q65, Q110, Q111, Q112, Q113, Q114, Q115
2	150 St/Jamaica Av	Кеер	Q6, Q8, Q9, Q20, Q24, Q25, Q30, Q31, Q41, Q42, Q44-SBS, Q54, Q56, Q65, Q75, Q84, Q112, Q115
3	Jamaica Center/Bay D	Кеер	 Q20, Q4, Q5, Q6, Q8, Q9, Q20, Q24, Q30, Q31, Q42, Q44-SBS, Q75, Q84, Q85, Q86, Q87, Q89, Q111, Q112, Q113, Q114, Q115
4	Archer Av/165 St	Кеер	Q4, Q5, Q6, Q8, Q20, Q30, Q31, Q41, Q44-SBS, Q54, Q56, Q75, Q84, Q85, Q86, Q87, Q89, Q110, Q112, Q115
5	Liberty Av/168 Pl	Кеер	Q5
6	Liberty Av/170 St	Кеер	Q5, QM64
7	Liberty Av/173 St	Кеер	QM64
8	Liberty Av/177 St	Кеер	
9	Liberty Av/180 St	Кеер	Q42
10	Liberty Av/183 St	Кеер	
11	Liberty Av/Arcade Av	Кеер	
12	Liberty Av/Camden Av	Кеер	QM64
	Liberty Av/Elmira Av	Removed to improve speed & reliability	
13	Liberty Av/Hilburn Av	Кеер	Q3
14	Farmers Blvd/Jordan Av	Кеер	QM64
	Farmers Blvd/Keeseville Av	Removed to improve speed & reliability	
15	Farmers Blvd/113 Av	Кеер	
	Murdock Av/Farmers Blvd	Removed to improve speed & reliability	
16	Murdock Av/194 St	Кеер	Q3, QM64
17	Murdock Av/196 St	Кеер	
	Murdock Av/198 St	Removed to improve speed & reliability	
18	Murdock Av/200 St	Кеер	
19	Murdock Av/202 St	Кеер	
	Murdock Av/204 St	Removed to improve speed & reliability	
20	Murdock Av/Francis Lewis Blvd	Кеер	Q77
	Murdock Av/208 St	Removed to improve speed & reliability	
21	Murdock Av/210 St	Кеер	
	Colfax St/212 St	Removed to improve speed & reliability	

EASTBOUND to Cambria Heights

On	Street/At Street	Proposal Note	Connections
22	Colfax St/Springfield Blvd	Кеер	Q27
23	114 Av/219 St	Keep	Q27
	114 Av/221 St	Removed to improve speed & reliability	
24	114 Av/223 St	Кеер	
	114 Av/225 St	Removed to improve speed & reliability	
	114 Av/227 St	Removed to improve speed & reliability	
25	227 St/113 Dr	Кеер	

WESTBOUND to Jamaica

1	227 St/113 Dr	Кеер	
	113 Dr/225 St	Removed to improve speed & reliability	
2	113 Dr/223 St	Кеер	
	113 Dr/221 St	Removed to improve speed & reliability	
3	113 Dr/219 St	Кеер	Q27
4	Murdock Av/Springfield Blvd	Кеер	Q27
	Murdock Av/212 St	Removed to improve speed & reliability	
5	Murdock Av/210 St	Кеер	
	Murdock Av/208 St	Removed to improve speed & reliability	
6	Murdock Av/Francis Lewis Blvd	Кеер	Q77
7	Murdock Av/204 St	Кеер	
	Murdock Av/202 St	Removed to improve speed & reliability	
8	Murdock Av/200 St	Кеер	
	Murdock Av/198 St	Removed to improve speed & reliability	
9	Murdock Av/196 St	Кеер	
10	Murdock Av/194 St	Кеер	Q3,QM64
	Murdock Av/Farmers Blvd	Removed to improve speed & reliability	
11	Farmers Blvd/113 Rd	Кеер	
	Farmers Blvd/112 Av	Removed to improve speed & reliability	
12	Farmers Blvd/111 Av	Кеер	QM64
13	Brinkerhoff Av/189 St	Кеер	Q3
14	Liberty Av/187 St	Кеер	QM64
15	Liberty Av/184 St	Кеер	
	Liberty Av/183 St	Removed to improve speed & reliability	
16	Liberty Av/182 St	Кеер	
	Liberty Av/180 St	Removed to improve speed & reliability	
17	Liberty Av/177 St	Кеер	Q42
18	Liberty Av/172 St	Кеер	
19	Liberty Av/170 St	Кеер	QM64
20	Liberty Av/Merrick Blvd	Кеер	Q5,Q42

WESTBOUND to Jamaica

On	Street/At Street	Proposal Note	Connections
21	Archer Av/165 St	Кеер	Q4, Q5, Q6, Q8, Q20, Q30, Q31, Q41, Q44-SBS, Q54, Q56, Q75, Q84, Q85, Q86, Q87, Q89, Q110, Q112, Q115
	Archer Av/Parsons Blvd	Removed to improve speed & reliability	
22	Archer Av/153 St	Кеер	 Q, Q4, Q5, Q6, Q8, Q9, Q20, Q30, Q31, Q41, Q44-SBS, Q56, Q75, Q85, Q86, Q87, Q89, Q111, Q112, Q113, Q114, Q115
	153 St/Jamaica Av	Removed to provide nonstop "Rush" service	
	153 St/89 Av	Removed to provide nonstop "Rush" service	
23	153 St/Hillside Av	Кеер	Q1, Q24, Q25, Q43, Q65, Q110, Q111, Q112, Q113, Q114, Q115

RUSH

Q84 120th Avenue Service between Laurelton and Jamaica

PROPOSED ROUTE SUMMARY

The Q84 will maintain its existing routing between Laurelton and Jamaica. The route will have limited-stop Rush service along Merrick Blvd, where the Q5 will serve local stops.

What's changed since the Proposed Final Plan?



Minor stop changes in response to public feedback

Restored existing routing approaching Jamaica

EXISTING ROUTES

Q84

PROPOSED CONNECTIONS

Q3, Q4, Q5, Q6, Q8, Q9, Q17, Q20, Q24, Q25, Q27, Q30, Q31, Q41, Q42, Q44-SBS, Q51, Q54, Q56, Q65, Q75, Q77, Q83, Q85, Q86, Q87, Q89, Q110, Q111, Q112, Q113, Q114, Q115

AVERAGE STOP SPACING

Existing:725ft

Proposed: 831ft

PROPOSED FREQUENCIES* AND HOURS OF OPERATION

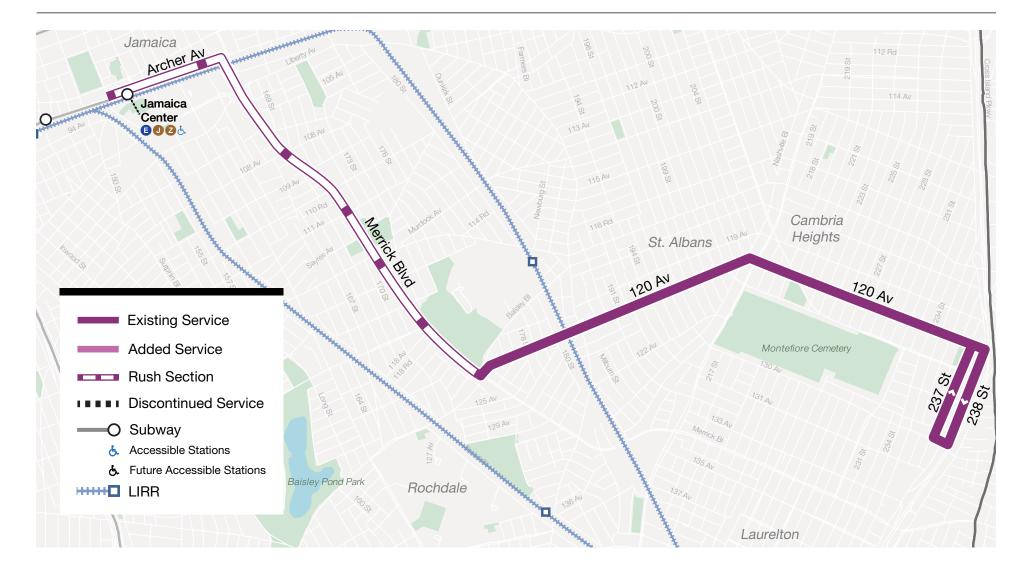
	Service Span	Overnight	Early Morning	AM Peak	Midday	PM Peak	Evening	Late Evening
WEEKDAY		12 am - 4 am	4 am - 6 am	6 am - 9 am	9 am - 3 pm	3 pm - 7 pm	7 pm - 9 pm	9 pm - 12 am
Existing	5:00 AM - 1:30 AM	-	20	6	14	11	12	20
Proposed	4:35 AM - 1:30 AM	-	15	8	15	11	13	20
SATURDAY	SATURDAY							
Existing	5:55 AM - 1:05 AM	-	60	16	20	20	20	26
Proposed	5:55 AM - 1:05 AM	-	60	16	20	20	20	26
SUNDAY								
Existing	6:00 AM - 1:15 AM	-	-	23	20	20	20	26
Proposed	6:00 AM - 1:15 AM	-	-	23	20	20	20	26

*Frequencies indicate how often the bus arrives on average in the peak direction in minutes.

no change added service reduced service



Q84 120th Avenue Service between Laurelton and Jamaica



Q84 120th Avenue

EASTBOUND to Laurelton

On	Street/At Street	Proposal Note	Connections
	Archer Av/153 St	Removed due to new routing	
1	Jamaica Center/Bay E	Кеер	E 1 2, Q4, Q6, Q8, Q9, Q20, Q24, Q25, Q30, Q31, Q41, Q44- SBS, Q56, Q65, Q75, Q83, Q85, Q89, Q112, Q115
	Archer Av/165 St	Removed to improve speed & reliability	
2	Archer Av/165 St	Added at existing bus stop	Q5, Q6, Q8, Q20, Q30, Q31, Q41, Q42, Q44-SBS, Q54, Q56, Q75, Q83, Q110
	Merrick Blvd/104 Av	Removed to provide nonstop "Rush" service	
	Merrick Blvd/107 Av	Removed to improve speed & reliability	
	Merrick Blvd/108 Av	Removed to provide nonstop "Rush" service	
3	Merrick Blvd/169 Pl	Added at existing bus stop	
	Merrick Blvd/109 Av	Removed to provide nonstop "Rush" service	
	Merrick Blvd/110 Av	Removed to provide nonstop "Rush" service	
4	Merrick Blvd/111 Av	Кеер	
5	Merrick Blvd/Linden Blvd	Кеер	Q4,Q51
	Merrick Blvd/115 Av	Removed to provide nonstop "Rush" service	
	Merrick Blvd/116 Av	Removed to provide nonstop "Rush" service	
6	Merrick Blvd/Foch Blvd	Кеер	Q5
	Merrick Blvd/119 Av	Removed to provide nonstop "Rush" service	
7	120 Av/Irwin Pl	Кеер	Q5, Q85, Q86, Q87, Q89, QM63
	120 Av/Sunbury Rd	Removed to improve speed & reliability	
8	120 Av/178 Pl	Кеер	
	120 Av/180 St	Removed to improve speed & reliability	
9	120 Av/Farmers Blvd	Кеер	Q3
10	120 Av/Lucas St	Кеер	
11	120 Av/192 St	Кеер	
	120 Av/194 St	Removed to improve speed & reliability	
12	120 Av/196 St	Кеер	
13	120 Av/198 St	Кеер	
	120 Av/200 St	Removed to improve speed & reliability	
14	120 Av/Nashville Blvd	Кеер	Q27,Q77

EASTBOUND to Laurelton

On	Street/At Street	Proposal Note	Connections
15	120 Av/Springfield Blvd	Кеер	Q27,Q77
	120 Av/218 St	Removed to improve speed & reliability	
16	120 Av/Francis Lewis Blvd	Кеер	Q27
	120 Av/222 St	Removed to improve speed & reliability	
17	120 Av/224 St	Кеер	
18	120 Av/226 St	Кеер	
19	120 Av/230 St	Кеер	
20	120 Av/232 St	Кеер	
	120 Av/234 St	Removed to improve speed & reliability	
21	120 Av/237 St	Кеер	
22	238 St/121 Av	Кеер	
23	238 St/128 Av	Кеер	
24	Laurelton Pkwy/129 Av	Кеер	

WESTBOUND to Jamaica

1	237 St/129 Av	Кеер	
2	237 St/128 Av	Кеер	
3	237 St/121 Av	Кеер	
4	120 Av/237 St	Кеер	
5	120 Av/234 St	Кеер	
6	120 Av/231 St	Кеер	
7	120 Av/227 St	Кеер	
8	120 Av/224 St	Кеер	
9	120 Av/222 St	Кеер	Q27
10	120 Av/Francis Lewis Blvd	Keep	Q27
	120 Av/217 St	Removed to improve speed & reliability	
11	120 Av/Springfield Blvd	Кеер	Q27,Q77
12	120 Av/202 St	Кеер	Q27,Q77
	120 Av/200 St	Removed to improve speed & reliability	
13	120 Av/199 St	Кеер	
	120 Av/197 St	Removed to improve speed & reliability	
14	120 Av/195 St	Кеер	
15	120 Av/193 St	Кеер	
16	120 Av/190 St	Кеер	Q3
17	120 Av/Farmers Blvd	Кеер	Q3
	120 Av/180 St	Removed to improve speed & reliability	
18	120 Av/178 St	Кеер	
19	120 Av/177 St	Кеер	Q5, Q85, Q86, Q87, Q89, QM63
20	Merrick Blvd/Baisley Blvd	Кеер	

On	Street/At Street	Proposal Note	Connections
	Merrick Blvd/Victoria Rd	Removed to provide nonstop "Rush" service	
21	Merrick Blvd/Foch Blvd	Кеер	
	Merrick Blvd/116 Av	Removed to provide nonstop "Rush" service	
	Merrick Blvd/115 Av	Removed to provide nonstop "Rush" service	
22	Merrick Blvd/Linden Blvd	Кеер	Q4, Q51, QM63
23	Merrick Blvd/111 Av	Кеер	
	Merrick Blvd/110 Av	Removed to provide nonstop "Rush" service	
	Merrick Blvd/109 Av	Removed to provide nonstop "Rush" service	
24	Merrick Blvd/108 Av	Кеер	
	Merrick Blvd/105 Av	Removed to provide nonstop "Rush" service	
	Merrick Blvd/Liberty Av	Removed to provide nonstop "Rush" service	
25	Liberty Av/Merrick Blvd	Added at existing bus stop	Q5,Q42
	168 St/Douglas Av	Removed to provide nonstop "Rush" service	
26	Archer Av/165 St	Added at existing bus stop	Q6, Q8, Q17, Q20, Q30, Q31, Q41, Q42, Q44-SBS, Q54, Q56, Q75, Q83, Q110, Q112, Q115
	Archer Av/Parsons Blvd	Removed to provide nonstop "Rush" service	
27	Archer Av/153 St	Кеер	Control Con

Q85 Rosedale – Rochdale – Jamaica

PROPOSED ROUTE SUMMARY

The Q85 will maintain its existing Rosedale routing on 243 St. The new Q89 will replace service on the existing Green Acres branch. The Q85 will have limited-stop Rush service along Merrick Blvd, where the Q5 will serve local stops.

What's changed since the Proposed Final Plan?



Minor stop changes in response to public feedback

Restored existing Jamaica and Rosedale routings; added new Q89

EXISTING ROUTES

Q85

PROPOSED CONNECTIONS

LIRR

Q3, Q4, Q5, Q6, Q8, Q9, Q17, Q20, Q24, Q25, Q30, Q31, Q41, Q42, Q44-SBS, Q51, Q54, Q56, Q65, Q75, Q77, Q83, Q84, Q86, Q87, Q89, Q110, Q111, Q112, Q113, Q114, Q115

AVERAGE STOP SPACING

Existing: 913 ft

Proposed: 1,196 ft

PROPOSED FREQUENCIES* AND HOURS OF OPERATION

	Service Span	Overnight	Early Morning	AM Peak	Midday	PM Peak	Evening	Late Evening
WEEKDAY		12 am - 4 am	4 am - 6 am	6 am - 9 am	9 am - 3 pm	3 pm - 7 pm	7 pm - 9 pm	9 pm - 12 am
Existing	24 hours	27	9	3	12	5	6	15
Proposed	24 hours	27	12	4	9	6	8	15
SATURDAY								
Existing	24 hours	27	24	9	17	10	20	26
Proposed	24 hours	34	13	11	18	20	20	26
SUNDAY								
Existing	24 hours	27	30	14	20	24	30	23
Proposed	24 hours	30	20	14	21	22	30	30

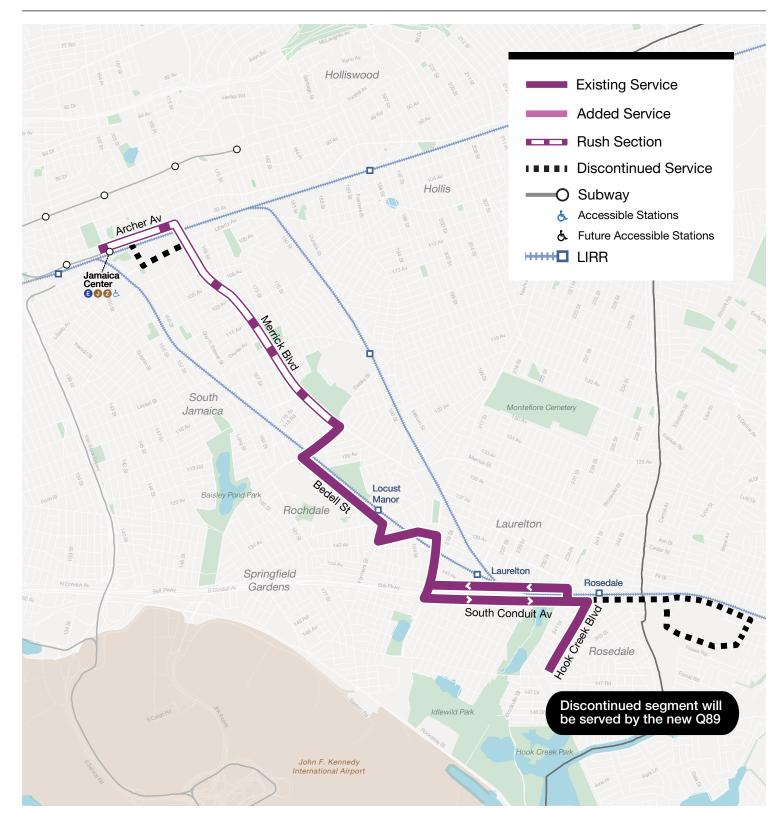
 $\ensuremath{^*\text{Frequencies}}$ indicate how often the bus arrives on average in the peak direction in minutes.

no change added service reduced service

Existing Q85 frequencies reflect Q85 trips terminating in Rochdale or Rosedale.

Queens Bus Network Redesign

Q85 Rosedale – Rochdale – Jamaica



Q85 Rosedale – Rochdale – Jamaica

EASTBOUND to Rosedale

On	Street/At Street	Proposal Note	Connections
1	Jamaica Center/Bay B	Кеер	 Q2, Q4, Q5, Q6, Q8, Q9, Q20, Q24, Q25, Q30, Q31, Q42, Q44-SBS, Q65, Q75, Q83, Q84, Q86, Q87, Q111, Q112, Q113, Q114, Q115
2	Archer Av/165 St	Кеер	Q5, Q6, Q8, Q20, Q30, Q31, Q41, Q42, Q44-SBS, Q54, Q56, Q75, Q83, Q110
	Merrick Blvd/104 Av	Removed to provide nonstop "Rush" service	
	Merrick Blvd/108 Av	Removed to provide nonstop "Rush" service	
3	Merrick Blvd/169 Pl	Added at existing bus stop	
	Merrick Blvd/109 Av	Removed to provide nonstop "Rush" service	
	Merrick Blvd/110 Av	Removed to provide nonstop "Rush" service	
4	Merrick Blvd/111 Av	Кеер	
5	Merrick Blvd/Linden Blvd	Кеер	Q4,Q51
	Merrick Blvd/115 Av	Removed to provide nonstop "Rush" service	
	Merrick Blvd/116 Av	Removed to provide nonstop "Rush" service	
6	Merrick Blvd/Foch Blvd	Кеер	Q5
	Merrick Blvd/119 Av	Removed to provide nonstop "Rush" service	
7	Merrick Blvd/Baisley Blvd	Кеер	Q84
	Baisley Blvd/Merrill St	Removed to improve speed & reliability	
	Baisley Blvd/172 St	Removed to improve speed & reliability	
8	Bedell St/Baisley Blvd	Кеер	QM21
9	Bedell St/127 Av	Кеер	
10	Bedell St/130 Av	Кеер	
11	Bedell St/133 Av	Кеер	
12	Bedell St/134 Rd	Кеер	LIRR, Q3, QM65
13	Bedell St/Farmers Blvd	Кеер	LIRR, Q3, QM21, QM65
	Farmers Blvd/138 Av	Removed to improve speed & reliability	
14	140 Av/180 St	Кеер	Q3
	140 Av/183 St	Removed to improve speed & reliability	
15	140 Av/Thurston St	Кеер	
16	Springfield Blvd/141 Av	Кеер	
17	Springfield Blvd/143 Av	Кеер	

EASTBOUND to Rosedale

On	Street/At Street	Proposal Note	Connections
18	South Conduit Av/221St	Кеер	Q77
	South Conduit Av/223 St	Removed to improve speed & reliability	
19	South Conduit Av/225 St	Кеер	
	South Conduit Av/Lansing Av	Removed to improve speed & reliability	
20	South Conduit Av/231St	Кеер	
21	South Conduit Av/Brookville Blvd	Кеер	
	South Conduit Av/140 Av	Removed to improve speed & reliability	
22	243 St/South Conduit Av	Кеер	LIRR, Q5, Q89
23	243 St/Memphis Av	Кеер	Q89
	243 St/142 Av	Removed to improve speed & reliability	
24	243 St/Weller Av	Кеер	
25	243 St/145 Av	Кеер	
26	243 St/Huxley St	Кеер	Q111
	243 St/147 Av	Removed due to new routing	
	South Conduit Av/Francis Lewis Blvd	Removed due to new routing	
	South Conduit Av/Hook Creek Blvd	Removed due to new routing	
	Green Acres Rd/Sidney Pl	Removed due to new routing	
	Green Acres Rd/Mayfield Ln	Removed due to new routing	
	Green Acres Rd/Green Acres Mall	Removed due to new routing	

	Green Acres Rd/Green Acres Mall	Removed due to new routing	
	Green Acres Rd/Sunrise Hwy	Removed due to new routing	
	Sunrise Hwy/Hook Creek Blvd	Removed due to new routing	
1	243 St/147 Av	Кеер	Q111
2	243 St/144 Av	Кеер	
	243 St/Weller Av	Removed to improve speed & reliability	
	243 St/142 Av	Removed to improve speed & reliability	
3	243 St/Memphis Av	Кеер	Q5,Q89
	Francis Lewis Blvd/245 St	Removed to improve speed & reliability	
4	Sunrise Hwy/Francis Lewis Blvd	Кеер	LIRR, Q5, Q86
	Sunrise Hwy/Brookville Blvd	Removed to improve speed & reliability	
5	North Conduit Av/230 Pl	Кеер	
6	North Conduit Av/225 St	Кеер	LIRR
	North Conduit Av/222 St	Removed to improve speed & reliability	
7	Springfield Blvd/144 Av	Кеер	
8	Springfield Blvd/143 Av	Кеер	
9	Springfield Blvd/141 Av	Кеер	
10	140 Av/Southgate St	Кеер	
	140 Av/Bedell St	Removed to improve speed & reliability	
11	140 Av/Farmers Blvd	Кеер	Q3

On	Street/At Street	Proposal Note	Connections
	Farmers Blvd/182 St	Removed to improve speed & reliability	
12	Bedell St/Farmers Blvd	Кеер	LIRR, Q3, QM21, QM65
13	Bedell St/134 Rd	Кеер	LIRR, Q3, QM21, QM65
14	Bedell St/133 Av	Кеер	QM21
15	Bedell St/130 Av	Кеер	QM21
16	Bedell St/127 Av	Кеер	QM21
17	Bedell St/Baisley Blvd	Кеер	QM21
	Baisley Blvd/172 St	Removed to improve speed & reliability	
	Baisley Blvd/Merrill St	Removed to improve speed & reliability	
18	Merrick Blvd/Baisley Blvd	Кеер	
	Merrick Blvd/Victoria Rd	Removed to provide nonstop "Rush" service	
19	Merrick Blvd/Foch Blvd	Кеер	
	Merrick Blvd/116 Av	Removed to provide nonstop "Rush" service	
	Merrick Blvd/115 Av	Removed to provide nonstop "Rush" service	
20	Merrick Blvd/Linden Blvd	Кеер	Q4, Q51, QM63
21	Merrick Blvd/111 Av	Кеер	
	Merrick Blvd/110 Av	Removed to provide nonstop "Rush" service	
	Merrick Blvd/109 Av	Removed to provide nonstop "Rush" service	
22	Merrick Blvd/108 Av	Кеер	
	Merrick Blvd/107 Av	Removed to provide nonstop "Rush" service	
	Merrick Blvd/105 Av	Removed to provide nonstop "Rush" service	
23	Liberty Av/Merrick Blvd	Кеер	Q5,Q42
	Merrick Blvd/Liberty Av	Removed to provide nonstop "Rush" service	
	168 St/Douglas Av	Removed to provide nonstop "Rush" service	
23	Archer Av/165 St	Added at existing bus stop	Q6, Q8, Q17, Q20, Q30, Q31, Q41, Q42, Q44-SBS, Q54, Q56, Q75, Q83, Q110, Q112, Q115
24	Archer Av/160 St	Кеер	 Q24, Q4, Q5, Q6, Q8, Q9, Q24, Q30, Q31, Q41, Q42, Q56, Q75, Q83, Q84, Q86, Q87, Q110

Q86 Rosedale – Laurelton – Jamaica

PROPOSED ROUTE SUMMARY

The new Q86 will combine the existing Q5 and Q85 Rosedale branches, creating new connections between Rosedale and Laurelton and bringing service further south. The route will have limited-stop Rush service along Merrick Blvd between Archer Av and Springfield Blvd, where the Q5 will serve local stops.

What's changed since the Proposed Final Plan?

Minor stop changes in response to public feedback

Revised routing approaching Jamaica; revised routing in Rosedale

from Huxley St to Brookville Blvd in response to public feedback

EXISTING ROUTES

Q5, Q85

PROPOSED CONNECTIONS

LIRR

Q3, Q4, Q5, Q6, Q8, Q9, Q17, Q20, Q24, Q25, Q30, Q31, Q41, Q42, Q44-SBS, Q51, Q54, Q56, Q65, Q75, Q77, Q83, Q84, Q85, Q89, Q110, Q111, Q112, Q113, Q114, Q115

AVERAGE STOP SPACING

Existing: N/A

Proposed: 1,213 ft

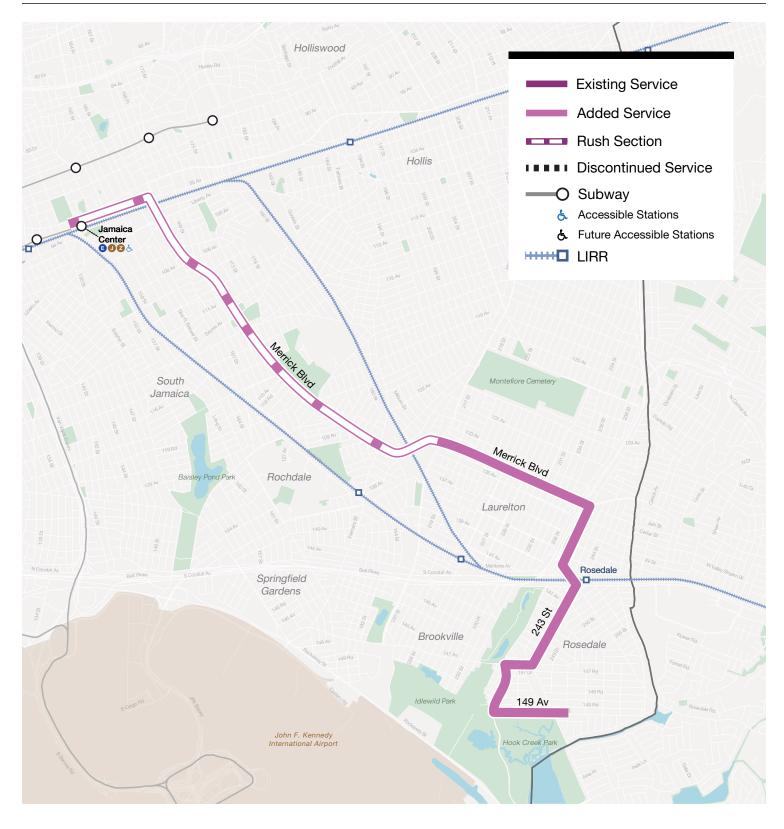
PROPOSED FREQUENCIES* AND HOURS OF OPERATION

	Service Span	Overnight	Early Morning	AM Peak	Midday	PM Peak	Evening	Late Evening
WEEKDAY		12 am - 4 am	4 am - 6 am	6 am - 9 am	9 am - 3 pm	3 pm - 7 pm	7 pm - 9 pm	9 pm - 12 am
Existing	-	-	-	-	-	-	-	-
Proposed	24 hours	27	17	15	17	15	20	30
SATURDAY								
Existing	-	-	-	-	-	-	-	-
Proposed	6:00 AM - 12:30 AM	-	-	30	30	30	30	30
SUNDAY								
Existing	-	-	-	-	-	-	-	-
Proposed	6:00 AM - 12:30 AM	-	-	30	30	30	30	30

*Frequencies indicate how often the bus arrives on average in the peak direction in minutes.

no change added service reduced service

Q86 Rosedale – Laurelton – Jamaica



Q86 Rosedale – Laurelton – Jamaica

EASTBOUND to Rosedale

On	Street/At Street	Proposal Note	Connections
1	Jamaica Center/Bay A	Added at existing bus stop	 Q. Q4, Q6, Q8, Q9, Q20, Q24, Q25, Q30, Q31, Q42, Q44-SBS, Q65, Q75, Q83, Q84, Q85, Q89, Q111, Q112, Q113, Q114, Q115
2	Archer Av/165 St	Added at existing bus stop	Q5, Q6, Q8, Q20, Q30, Q31, Q41, Q42, Q44-SBS, Q54, Q56, Q75, Q83, Q110
3	Merrick Blvd/169 Pl	Added at existing bus stop	
4	Merrick Blvd/111 Av	Added at existing bus stop	
5	Merrick Blvd/Linden Blvd	Added at existing bus stop	Q4,Q51
6	Merrick Blvd/Foch Blvd	Added at existing bus stop	Q5
7	Merrick Blvd/Baisley Blvd	Added at existing bus stop	Q84
8	Merrick Blvd/130 Rd	Added at existing bus stop	Q3, QM65
9	Merrick Blvd/Springfield Blvd	Added at existing bus stop	Q77
10	Merrick Blvd/218 St	Added at existing bus stop	Q77, QM63, QM65
11	Merrick Blvd/221St	New stop location	QM63, QM65
12	Merrick Blvd/224 St	Added at existing bus stop	
13	Merrick Blvd/228 St	Added at existing bus stop	
14	Merrick Blvd/233 St	Added at existing bus stop	
15	Brookville Blvd/135 Av	Newstoplocation	Q5
16	Brookville Blvd/137 Av	New stop location	Q5
17	Brookville Blvd/Francis Lewis Blvd	New stop location	Q5
18	243 St/S Conduit Av	Added at existing bus stop	LIRR, Q5, Q89
19	243 St/Memphis Av	Added at existing bus stop	Q89
20	243 St/Weller Av	Added at existing bus stop	
21	243 St/145 Av	Added at existing bus stop	
22	243 St/Huxley St	Added at existing bus stop	Q111
23	Brookville Blvd/147 Rd	New stop location	Q111
24	149 Av/242 St	New stop location	
25	253 St/149 Av	Added at existing bus stop	QM63

1	253 St/149 Av	Added at existing bus stop	
2	149 Av/241 St	Newstoplocation	
3	Brookville Blvd/148 Av	Newstoplocation	
4	243 St/147 Av	Added at existing bus stop	Q111
5	243 St/144 Av	Added at existing bus stop	
6	243 St/Memphis Av	Added at existing bus stop	Q5, Q89

On	Street/At Street	Proposal Note	Connections
7	Francis Lewis Blvd/Sunrise Hwy	Added at existing bus stop	LIRR, Q85, Q89
8	Francis Lewis Blvd/Brookville Blvd	Added at existing bus stop	LIRR, Q85, Q89
9	Brookville Blvd/137 Av	Added at existing bus stop	
10	Brookville Blvd/135 Av	Newstoplocation	
11	Merrick Blvd/233 St	Added at existing bus stop	
12	Merrick Blvd/231St	Added at existing bus stop	QM63, QM65
13	Merrick Blvd/228 St	Added at existing bus stop	
14	Merrick Blvd/224 St	Added at existing bus stop	
15	Merrick Blvd/220 St	Added at existing bus stop	
16	Merrick Blvd/Springfield Blvd	Added at existing bus stop	Q77, QM63, QM65
17	Merrick Blvd/Farmers Blvd	Added at existing bus stop	Q3, QM65
18	Merrick Blvd/Baisley Blvd	Added at existing bus stop	
19	Merrick Blvd/Foch Blvd	Added at existing bus stop	
20	Merrick Blvd/Linden Blvd	Added at existing bus stop	Q4, Q51, QM63
21	Merrick Blvd/111 Av	Added at existing bus stop	
22	Merrick Blvd/108 Av	Added at existing bus stop	
23	Archer Av/165 St	Added at existing bus stop	Q6, Q8, Q17, Q20, Q30, Q31, Q41, Q42, Q44-SBS, Q54, Q56, Q75, Q83, Q110, Q112, Q115
24	Archer Av/Parsons Blvd	Added at existing bus stop	 Q. Q6, Q8, Q9, Q20, Q24, Q30, Q31, Q41, Q42, Q44- SBS, Q75, Q83, Q84, Q85, Q89, Q110, Q111, Q112, Q113, Q114, Q115

Q87 Green Acres – Laurelton – Jamaica

PROPOSED ROUTE SUMMARY

The new Q87 will replace the existing Q5 Green Acres branch. The route will have limited-stop Rush service along Merrick Blvd between Archer Av and Springfield Blvd, where the Q5 will serve local stops.

What's changed since the Proposed Final Plan?

B Minor stop changes in response to public feedback

Revised routing approaching Jamaica

- _
- (+)
- Weekend service to Green Acres Mall will instead be provided by the Q5

EXISTING ROUTES

Q5

PROPOSED CONNECTIONS

Q3, Q4, Q5, Q6, Q8, Q9, Q17, Q20, Q24, Q25, Q30, Q31, Q41, Q42, Q44-SBS, Q51, Q54, Q56, Q65, Q75, Q77, Q83, Q84, Q85, Q89, Q110, Q111, Q112, Q113, Q114, Q115

AVERAGE STOP SPACING

Existing: N/A

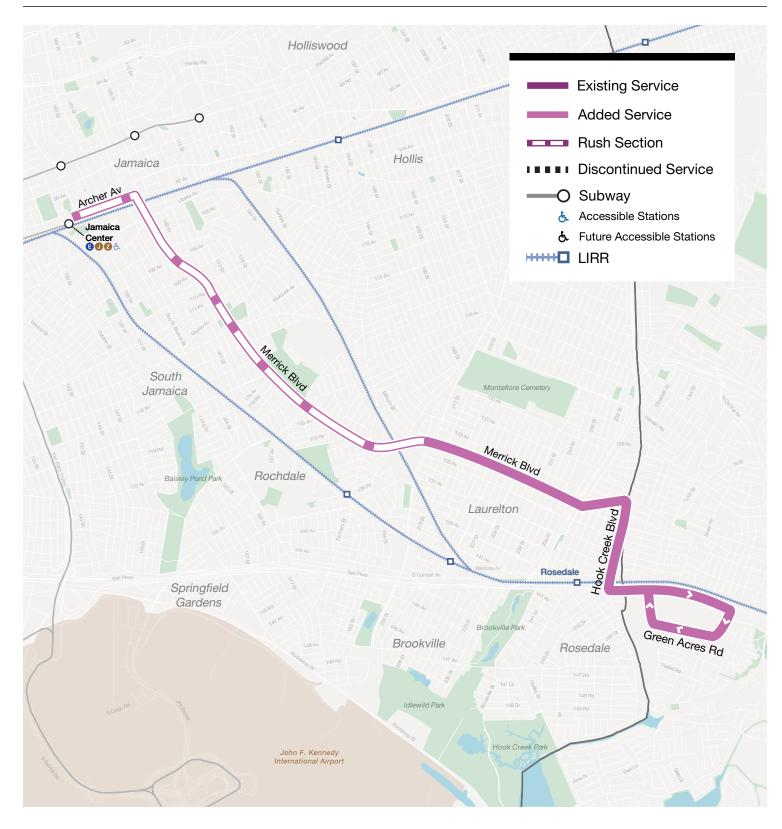
Proposed: 1,304 ft

PROPOSED FREQUENCIES* AND HOURS OF OPERATION

	Service Span	Overnight	Early Morning	AM Peak	Midday	PM Peak	Evening	Late Evening
WEEKDAY		12 am - 4 am	4 am - 6 am	6 am - 9 am	9 am - 3 pm	3 pm - 7 pm	7 pm - 9 pm	9 pm - 12 am
Existing	5:30 AM - 12:10 AM	-	-	23	15	18	24	30
Proposed	5:30 AM - 12:15 AM	-	-	16	19	15	17	30
SATURDAY								
Existing	-	-	-	-	-	-	-	-
Proposed	-	-	-	-	-	-	-	-
SUNDAY								
Existing	-	-	-	-	-	-	-	-
Proposed	-	-	-	-	-	-	-	-
*Frequencies indicate how often the bus arrives on average in the peak direction in minutes.								

Existing Q87 frequencies reflect weekday Q5 trips terminating at Green Acres Mall.

Q87 Green Acres – Laurelton – Jamaica



Q87 Green Acres – Laurelton – Jamaica

EASTBOUND to Green Acres

On	Street/At Street	Proposal Note	Connections
1	Jamaica Center/Bay A	Added at existing bus stop	 Q.Q4, Q6, Q8, Q9, Q20, Q24, Q25, Q30, Q31, Q42, Q44-SBS, Q65, Q75, Q83, Q84, Q85, Q89, Q111, Q112, Q113, Q114, Q115
2	Archer Av/165 St	Added at existing bus stop	Q5, Q6, Q8, Q20, Q30, Q31, Q41, Q42, Q44-SBS, Q54, Q56, Q75, Q83, Q110
3	Merrick Blvd/169 Pl	Added at existing bus stop	
4	Merrick Blvd/111 Av	Added at existing bus stop	
5	Merrick Blvd/Linden Blvd	Added at existing bus stop	Q4,Q51
6	Merrick Blvd/Foch Blvd	Added at existing bus stop	Q5
7	Merrick Blvd/Baisley Blvd	Added at existing bus stop	Q84
8	Merrick Blvd/130 Rd	Added at existing bus stop	Q3, QM65
9	Merrick Blvd/Springfield Blvd	Added at existing bus stop	Q77
10	Merrick Blvd/218St	Added at existing bus stop	Q77, QM63, QM65
11	Merrick Blvd/221St	New stop location	QM63, QM65
12	Merrick Blvd/224 St	Added at existing bus stop	
13	Merrick Blvd/228 St	Added at existing bus stop	
14	Merrick Blvd/233 St	Added at existing bus stop	
15	Merrick Blvd/243 St	Added at existing bus stop	
16	Merrick Blvd/Hook Creek Blvd	Added at existing bus stop	
17	Hook Creek Blvd/133 Dr	Added at existing bus stop	QM63
18	Hook Creek Blvd/136 Av	Added at existing bus stop	
19	South Conduit Av/Hook Creek Blvd	Added at existing bus stop	QM63
20	Green Acres Rd/Sidney Pl	Added at existing bus stop	
21	Green Acres Rd/Mayfield Ln	Added at existing bus stop	
22	Green Acres Rd/Green Acres Mall	Added at existing bus stop	

1	Green Acres Rd/Green Acres Mall	Added at existing bus stop	
2	Green Acres Rd/Sunrise Hwy	Added at existing bus stop	
3	Hook Creek Blvd/North Conduit Av	Added at existing bus stop	Q89
4	Hook Creek Blvd/136 Av	Added at existing bus stop	
5	Hook Creek Blvd/134 Rd	Added at existing bus stop	QM63
6	Merrick Blvd/Hook Creek Blvd	Added at existing bus stop	
7	Merrick Blvd/242 St	Added at existing bus stop	
8	Merrick Blvd/233 St	Added at existing bus stop	
9	Merrick Blvd/231St	Added at existing bus stop	QM63, QM65

On	Street/At Street	Proposal Note	Connections
10	Merrick Blvd/228 St	Added at existing bus stop	
11	Merrick Blvd/224 St	Added at existing bus stop	
12	Merrick Blvd/220 St	Added at existing bus stop	
13	Merrick Blvd/Springfield Blvd	Added at existing bus stop	Q77, QM63, QM65
14	Merrick Blvd/Farmers Blvd	Added at existing bus stop	Q3, QM65
15	Merrick Blvd/Baisley Blvd	Added at existing bus stop	
16	Merrick Blvd/Foch Blvd	Added at existing bus stop	
17	Merrick Blvd/Linden Blvd	Added at existing bus stop	Q4, Q51, QM63
18	Merrick Blvd/111 Av	Added at existing bus stop	
19	Merrick Blvd/108 Av	Added at existing bus stop	
20	Archer Av/165 St	Added at existing bus stop	Q6, Q8, Q17, Q20, Q30, Q31, Q41, Q42, Q44-SBS, Q54, Q56, Q75, Q83, Q110, Q112, Q115
21	Archer Av/Parsons Blvd	Added at existing bus stop	 Q. Q6, Q8, Q9, Q20, Q24, Q30, Q31, Q41, Q42, Q44- SBS, Q75, Q83, Q84, Q85, Q89, Q110, Q111, Q112, Q113, Q114, Q115

LIMITED

Q88 Queens Village – Elmhurst

PROPOSED ROUTE SUMMARY

The Q88 will maintain its existing routing except for a minor western turnaround change in Elmhurst, where the route will now use Junction Blvd instead of 94 St to improve operations. The new Q74 will also provide new connections from Fresh Meadows to Jewel Av and Forest Hills.

What's changed since the Proposed Final Plan?



Minor stop changes in response to public feedback

Revised turnaround in Elmhurst to improve operations

EXISTING ROUTES

Q88

PROPOSED CONNECTIONS

LIRR

Q1, Q11, Q14, Q17, Q20, Q23, Q25, Q27, Q29, Q30, Q31, Q36, Q38, Q43, Q44-SBS, Q45, Q46, Q48, Q52-SBS, Q53-SBS, Q58, Q59, Q60, Q65, Q72, Q74, Q75, Q76, Q98, Q110

AVERAGE STOP SPACING

Existing:777 ft

Proposed: 1,253 ft

PROPOSED FREQUENCIES* AND HOURS OF OPERATION

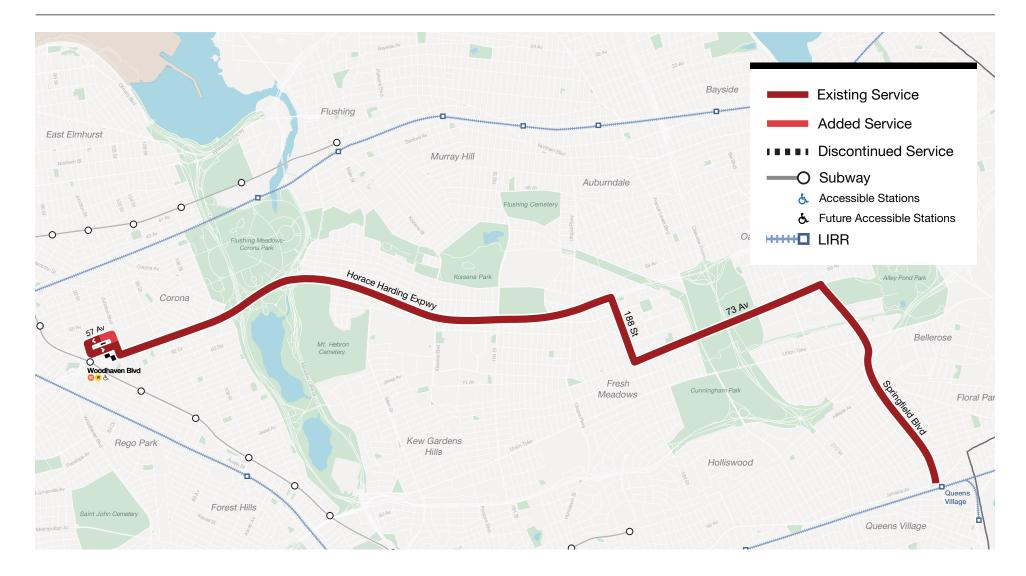
	Service Span	Overnight	Early Morning	AM Peak	Midday	PM Peak	Evening	Late Evening
WEEKDAY		12 am - 4 am	4 am - 6 am	6 am - 9 am	9 am - 3 pm	3 pm - 7 pm	7 pm - 9 pm	9 pm - 12 am
Existing	5:35 AM - 12:15 AM	-	30	5	6	6	12	20
Proposed	5:35 AM - 12:15 AM	-	30	5	7	6	12	20
SATURDAY								
Existing	6:15 AM - 11:15 PM	-	-	14	10	11	15	23
Proposed	6:15 AM - 11:15 PM	-	-	14	10	11	15	23
SUNDAY								
Existing	8:00 AM - 10:45 PM	-	-	20	14	12	15	24
Proposed	8:00 AM - 10:45 PM	-	-	20	14	12	15	24

*Frequencies indicate how often the bus arrives on average in the peak direction in minutes.

no change added service reduced service



Q88 Queens Village – Elmhurst



Q88 Queens Village – Elmhurst

EASTBOUND to Queens Village

On	Street/At Street	Proposal Note	Connections
1	92 St/59 Av	Кеер	M R, Q11, Q14, Q29, Q52-SBS, Q53-SBS, Q59, Q60, Q98, QM10, QM11, QM40, QM63
2	Junction Blvd/59 Av	Кеер	Q14, Q59, QM10, QM40
	Horace Harding Expwy/Junction Blvd	Removed to improve speed & reliability	
3	Horace Harding Expwy/97 St	Кеер	Q38, Q59, Q72
	Horace Harding Expwy/98 St	Removed to improve speed & reliability	
4	Horace Harding Expwy/99 St	Кеер	Q38, QM10, QM40
	Horace Harding Expwy/102 St	Removed to improve speed & reliability	
	Horace Harding Expwy/Yellowstone Blvd	Removed to improve speed & reliability	
5	Horace Harding Expwy/108 St	Кеер	Q23, Q38, Q58, QM10, QM11, QM12, QM40, QM42
	Horace Harding Expwy/ College Pt Blvd	Removed to improve speed & reliability	
	Horace Harding Expwy/134 St	Removed to improve speed & reliability	
6	Horace Harding Expwy/136 St	Кеер	
7	Horace Harding Expwy/Main St	Кеер	Q20,Q44-SBS
	Horace Harding Expwy/146 St	Removed to improve speed & reliability	
8	Horace Harding Expwy/148 St	Кеер	
	Horace Harding Expwy/150 St	Removed to improve speed & reliability	
9	Horace Harding Expwy/153 St	Кеер	Q17, Q25
	Horace Harding Expwy/Reeves Av	Removed to improve speed & reliability	
10	Horace Harding Expwy/Kissena Blvd	Кеер	Q25
	Horace Harding Expwy/156 St	Removed to improve speed & reliability	
11	Horace Harding Expwy/Parsons Blvd	Кеер	
	Horace Harding Expwy/160 St	Removed to improve speed & reliability	
	Horace Harding Expwy/162 St	Removed to improve speed & reliability	
12	Horace Harding Expwy/164 St	Кеер	Q65, Q74, QM4, QM44
	Horace Harding Expwy/166 St	Removed to improve speed & reliability	
13	Horace Harding Expwy/168 St	Кеер	
	Horace Harding Expwy/170 St	Removed to improve speed & reliability	
14	Horace Harding Expwy/172 St	Кеер	
	Horace Harding Expwy/64 Av	Removed to improve speed & reliability	
15	Horace Harding Expwy/Utopia Pkwy	Кеер	Q30, Q31, Q75
	Horace Harding Expwy/183 St	Removed to improve speed & reliability	
	Horace Harding Expwy/186 St	Removed to improve speed & reliability	
16	188 St/Horace Harding Expwy	Кеер	Q30, Q45, Q74, Q75, QM1, QM5, QM7, QM31

EASTBOUND to Queens Village

On	Street/At Street	Proposal Note	Connections
17	188 St/64 Av	Кеер	Q30, Q74, Q75, QM1, QM31
18	188 St/186 Ln #1	Кеер	
	188 St/186 Ln #2	Removed to improve speed & reliability	
19	73 Av/189 St	Кеер	Q17, Q45, QM1, QM5, QM7, QM8, QM31, QM35
	73 Av/192 St	Removed to improve speed & reliability	
	73 Av/194 St	Removed to improve speed & reliability	
20	73 Av/196 St	Кеер	QM5, QM8, QM35
	73 Av/197 St	Removed to improve speed & reliability	
	73 Av/199 St	Removed to improve speed & reliability	
21	73 Av/Francis Lewis Blvd	Кеер	Q76, QM5, QM8, QM35
22	73 Av/Hollis Hills Terr	Кеер	
23	73 Av/210 St	Кеер	
	73 Av/213 St	Removed to improve speed & reliability	
24	73 Av/Bell Blvd	Кеер	
25	73 Av/Springfield Blvd	Кеер	Q27, QM5, QM8, QM35
26	Springfield Blvd/75 Av	Кеер	
	Springfield Blvd/76 Av	Removed to improve speed & reliability	
27	Springfield Blvd/77 Av	Кеер	
	Springfield Blvd/Kingsbury Av	Removed to improve speed & reliability	
28	Springfield Blvd/Union Tpke	Кеер	Q46, Q48, QM6, QM36
	Springfield Blvd/223 St	Removed to improve speed & reliability	
	Springfield Blvd/Sawyer Av	Removed to improve speed & reliability	
29	Springfield Blvd/Hillside Av	Кеер	Q1, Q36, Q43, QM68
30	Springfield Blvd/89 Av	Кеер	Q1, Q36, Q43, QM68
31	Springfield Blvd/90 Av	Кеер	
	Springfield Blvd/91 Av	Removed to improve speed & reliability	
32	Springfield Blvd/92 Av	Кеер	
33	Springfield Blvd/93 Av	Кеер	
	Springfield Blvd/94 Av	Removed to improve speed & reliability	
	Springfield Blvd/94 Dr	Removed to improve speed & reliability	
34	Springfield Blvd/Jamaica Av	Кеер	LIRR, Q36, Q110
	Amboy Ln/Jamaica Av	Removed to improve speed & reliability	

WESTBOUND to Elmhurst

1	Amboy Ln/Springfield Blvd	Added at existing bus stop	LIRR, Q27, Q36, Q110
	Springfield Blvd/Jamaica Av	Removed to improve speed & reliability	
	Springfield Blvd/94 Dr	Removed to improve speed & reliability	
	Springfield Blvd/94 Av	Removed to improve speed & reliability	
2	Springfield Blvd/93 Av	Кеер	
3	Springfield Blvd/92 Av	Кеер	

WESTBOUND to Elmhurst

On	Street/At Street	Proposal Note	Connections
	Springfield Blvd/91 Av	Removed to improve speed & reliability	
4	Springfield Blvd/90 Av	Кеер	
5	Springfield Blvd/89 Av	Кеер	Q1, Q36, Q43, QM68
6	Springfield Blvd/Hillside Av	Кеер	Q1, Q36, Q43, QM68
	Springfield Blvd/Sawyer Av	Removed to improve speed & reliability	
	Springfield Blvd/223 St	Removed to improve speed & reliability	
7	Springfield Blvd/Union Tpke	Кеер	Q46, Q48, QM6, QM36
	Springfield Blvd/Kingsbury Av	Removed to improve speed & reliability	
8	Springfield Blvd/76 Av	Кеер	
9	73 Av/Springfield Blvd	Кеер	Q27, QM5, QM8, QM35
	73 Av/218 St	Removed to improve speed & reliability	
10	73 Av/Bell Blvd	Кеер	
	73 Av/213 St	Removed to improve speed & reliability	
11	73 Av/210 St	Кеер	
12	73 Av/Clearview Expwy	Кеер	
13	73 Av/Francis Lewis Blvd	Кеер	Q76, QM5, QM8, QM35
	73 Av/198 St	Кеер	Q76,Q88
14	73 Av/195 St	Кеер	QM5, QM8, QM35
	73 Av/193 St	Removed to improve speed & reliability	
15	73 Av/190 St	Кеер	Q17, Q45, QM1, QM5, QM7, QM8, QM31, QM35
16	188 St/69 Av	Кеер	
17	188 St/64 Av	Кеер	
18	188 St/Horace Harding Expwy	Кеер	Q30, Q45, Q74, Q75, QM1, QM5, QM7, QM31
19	Horace Harding Expwy/188 St	Кеер	QM1, QM31
	Horace Harding Expwy/185 St	Removed to improve speed & reliability	
	Horace Harding Expwy/183 St	Removed to improve speed & reliability	
20	Horace Harding Expwy/175 Pl	Кеер	Q30, Q31, Q75
21	Horace Harding Expwy/Fresh Meadow Ln	Кеер	
	Horace Harding Expwy/170 St	Removed to improve speed & reliability	
22	Horace Harding Expwy/168 St	Кеер	
23	Horace Harding Expwy/164 St	Кеер	Q65, Q74, QM4, QM44
	Horace Harding Expwy/162 St	Removed to improve speed & reliability	
24	Horace Harding Expwy/160 St	Кеер	
	Horace Harding Expwy/Parsons Blvd	Removed to improve speed & reliability	
25	Horace Harding Expwy/156 St	Кеер	Q25
26	Horace Harding Expwy/Kissena Blvd	Кеер	Q17,Q25
	Horace Harding Expwy/150 St	Removed to improve speed & reliability	
27	Horace Harding Expwy/148 St	Кеер	

WESTBOUND to Elmhurst

On	Street/At Street	Proposal Note	Connections
	Horace Harding Expwy/146 St	Removed to improve speed & reliability	
28	Horace Harding Expwy/Main St	Кеер	Q20, Q44-SBS
29	Horace Harding Expwy/136 St	Кеер	
	Horace Harding Expwy/Lawrence St	Removed to improve speed & reliability	
	Horace Harding Expwy/Waldron St	Removed to improve speed & reliability	
30	Horace Harding Expwy/108 St	Кеер	Q23, Q58, QM10, QM11, QM40
	Horace Harding Expwy/Westside Av	Removed to improve speed & reliability	
31	Horace Harding Expwy/Otis Av	Кеер	QM10, QM11, QM12, QM40, QM42
32	Horace Harding Expwy/99 St	Кеер	Q98, QM10, QM11, QM12, QM40, QM42
	Horace Harding Expwy/97 Pl	Removed to improve speed & reliability	
33	Horace Harding Expwy/Junction Blvd	Кеер	Q59, Q72, QM11, QM12, QM42
34	57 Av/Junction Blvd	Added at existing bus stop	Q72
	94 St/58 Av	Removed to improve speed & reliability	
35	92 St/59 Av	Кеер	 R, Q11, Q14, Q29, Q52-SBS, Q53-SBS, Q59, Q60, Q98, QM10, QM11, QM40, QM63

Q89 Green Acres – Rochdale – Jamaica

PROPOSED ROUTE SUMMARY

The new Q89 will replace the existing Q85 Green Acres branch. The route will have limited-stop Rush service along Merrick Blvd, where the Q5 will serve local stops.

What's changed since the Proposed Final Plan?

Added Q89 to replace Q85 Green Acres branch

EXISTING ROUTES

Q85

PROPOSED CONNECTIONS

LIRR

Q3, Q4, Q5, Q6, Q8, Q9, Q17, Q20, Q24, Q25, Q30, Q31, Q41, Q42, Q44-SBS, Q51, Q54, Q56, Q65, Q75, Q77, Q83, Q84, Q85, Q86, Q87, Q110, Q111, Q112, Q113, Q114, Q115

AVERAGE STOP SPACING

Existing: N/A

Proposed: 1,384 ft

PROPOSED FREQUENCIES* AND HOURS OF OPERATION

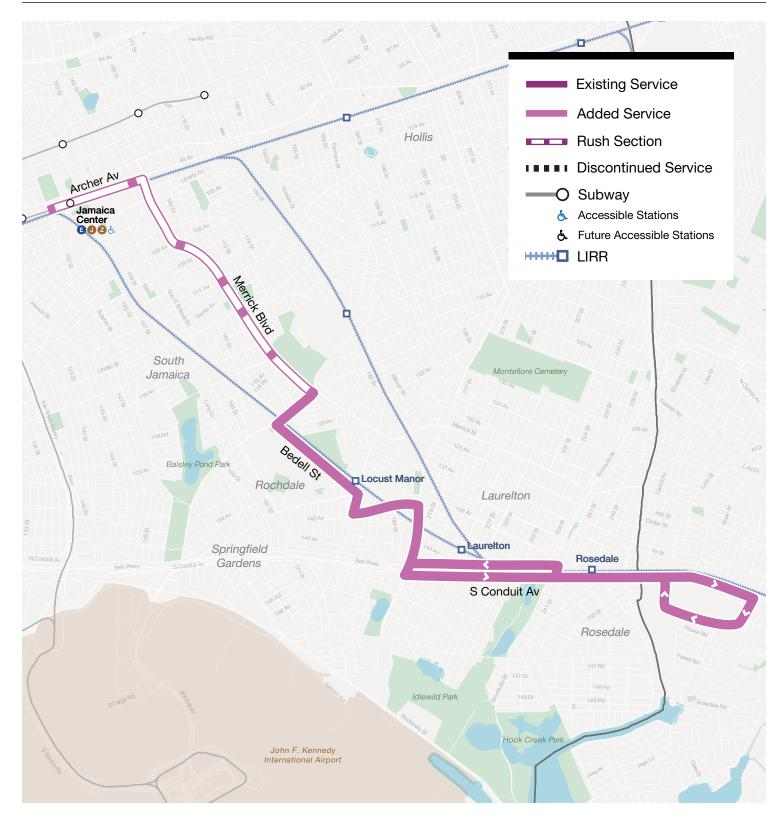
	Service Span	Overnight	Early Morning	AM Peak	Midday	PM Peak	Evening	Late Evening
WEEKDAY		12 am - 4 am	4 am - 6 am	6 am - 9 am	9 am - 3 pm	3 pm - 7 pm	7 pm - 9 pm	9 pm - 12 am
Existing	7:30 AM - 12:10 AM	-	-	20	16	16	17	20
Proposed	7:05 AM - 12:10 AM	-	-	20	16	15	20	20
SATURDAY								
Existing	9:00 AM - 12:10 AM	-	-	-	21	18	20	26
Proposed	8:00 AM - 11:45 PM	-	-	30	14	15	20	26
SUNDAY								-
Existing	8:40 AM - 10:00 PM	-	-	-	24	18	24	20
Proposed	8:30 AM - 10:15 AM	-	-	-	20	18	20	40

*Frequencies indicate how often the bus arrives on average in the peak direction in minutes.

no change added service reduced service

Existing Q89 frequencies reflect Q85 trips terminating at Green Acres Mall.

Q89 Green Acres – Rochdale – Jamaica



Q89 Green Acres – Rochdale – Jamaica

EASTBOUND to Green Acres

On	Street/At Street	Proposal Note	Connections
1	Jamaica Center/Bay B	Added at existing bus stop	 Q, Q4, Q5, Q6, Q8, Q9, Q20, Q24, Q25, Q30, Q31, Q42, Q44-SBS, Q65, Q75, Q83, Q84, Q86, Q87, Q111, Q112, Q113, Q114, Q115
2	Archer Av/165 St	Added at existing bus stop	Q5, Q6, Q8, Q20, Q30, Q31, Q41, Q42, Q44-SBS, Q54, Q56, Q75, Q83, Q110
3	Merrick Blvd/169 Pl	Added at existing bus stop	
4	Merrick Blvd/111 Av	Added at existing bus stop	
5	Merrick Blvd/Linden Blvd	Added at existing bus stop	Q4,Q51
6	Merrick Blvd/Foch Blvd	Added at existing bus stop	Q5
7	Merrick Blvd/Baisley Blvd	Added at existing bus stop	Q84
8	Bedell St/Baisley Blvd	Added at existing bus stop	QM21
9	Bedell St/127 Av	Added at existing bus stop	
10	Bedell St/130 Av	Added at existing bus stop	
11	Bedell St/133 Av	Added at existing bus stop	
12	Bedell St/134 Rd	Added at existing bus stop	LIRR, Q3, QM65
13	Bedell St/Farmers Blvd	Added at existing bus stop	LIRR, Q3, QM21, QM65
14	140 Av/180 St	Added at existing bus stop	Q3
15	140 Av/Thurston St	Added at existing bus stop	
16	Springfield Blvd/141 Av	Added at existing bus stop	
17	Springfield Blvd/143 Av	Added at existing bus stop	
18	South Conduit Av/221St	Added at existing bus stop	Q77
19	South Conduit Av/225 St	Added at existing bus stop	
20	South Conduit Av/231St	Added at existing bus stop	
21	South Conduit Av/Brookville Blvd	Added at existing bus stop	
22	South Conduit Av/Francis Lewis Blvd	Added at existing bus stop	LIRR, Q5, Q85, Q86
23	South Conduit Av/Hook Creek Blvd	Added at existing bus stop	QM63
24	Green Acres Rd/Sidney Pl	Added at existing bus stop	
25	Green Acres Rd/Mayfield Ln	Added at existing bus stop	
26	Green Acres Rd/Green Acres Mall	Added at existing bus stop	

1	Green Acres Rd/Green Acres Mall	Added at existing bus stop	
2	Green Acres Rd/Sunrise Hwy	Added at existing bus stop	
3	Sunrise Hwy/Hook Creek Blvd	Added at existing bus stop	Q87, QM63
4	Sunrise Hwy/Francis Lewis Blvd	Added at existing bus stop	LIRR, Q5, Q86
5	North Conduit Av/230 Pl	Added at existing bus stop	

On	Street/At Street	Proposal Note	Connections
6	North Conduit Av/225 St	Added at existing bus stop	LIRR
7	Springfield Blvd/144 Av	Added at existing bus stop	
8	Springfield Blvd/143 Av	Added at existing bus stop	
9	Springfield Blvd/141 Av	Added at existing bus stop	
10	140 Av/Southgate St	Added at existing bus stop	
11	140 Av/Farmers Blvd	Added at existing bus stop	Q3
12	Bedell St/Farmers Blvd	Added at existing bus stop	LIRR, Q3, QM21, QM65
13	Bedell St/134 Rd	Added at existing bus stop	LIRR, Q3, QM21, QM65
14	Bedell St/133 Av	Added at existing bus stop	QM21
15	Bedell St/130 Av	Added at existing bus stop	QM21
16	Bedell St/127 Av	Added at existing bus stop	QM21
17	Bedell St/Baisley Blvd	Added at existing bus stop	QM21
18	Merrick Blvd/Baisley Blvd	Added at existing bus stop	
19	Merrick Blvd/Foch Blvd	Added at existing bus stop	
20	Merrick Blvd/Linden Blvd	Added at existing bus stop	Q4, Q51, QM63
21	Merrick Blvd/111 Av	Added at existing bus stop	
22	Merrick Blvd/108 Av	Added at existing bus stop	
23	Archer Av/165 St	Added at existing bus stop	Q6, Q8, Q17, Q20, Q30, Q31, Q41, Q42, Q44-SBS, Q54, Q56, Q75, Q83, Q110, Q112, Q115
24	Archer Av/160 St	Added at existing bus stop	 Q. Q4, Q5, Q6, Q8, Q9, Q24, Q30, Q31, Q41, Q42, Q56, Q75, Q83, Q84, Q86, Q87, Q110



Q90 Flushing – LGA Airport

PROPOSED ROUTE SUMMARY

The new Q90 will replace existing Q48 service between Flushing and LaGuardia Airport with a faster, more direct service through Willets Point to avoid congestion in Corona. Q48 service on 108 St will be replaced by the Q23. Stops on Seaver Way are subject to change due to new development.

What's changed since the Proposed Final Plan?

+

New route proposal due to withdrawn Q50 extension

EXISTING ROUTES

Q48

PROPOSED CONNECTIONS

7

LIRR

Q12, Q17, Q19, Q20, Q23, Q25, Q26, Q27, Q44-SBS, Q50, Q61, Q63, Q65, Q66, Q70-SBS

AVERAGE STOP SPACING

Existing: N/A Proposed: 2,656 ft

PROPOSED FREQUENCIES* AND HOURS OF OPERATION

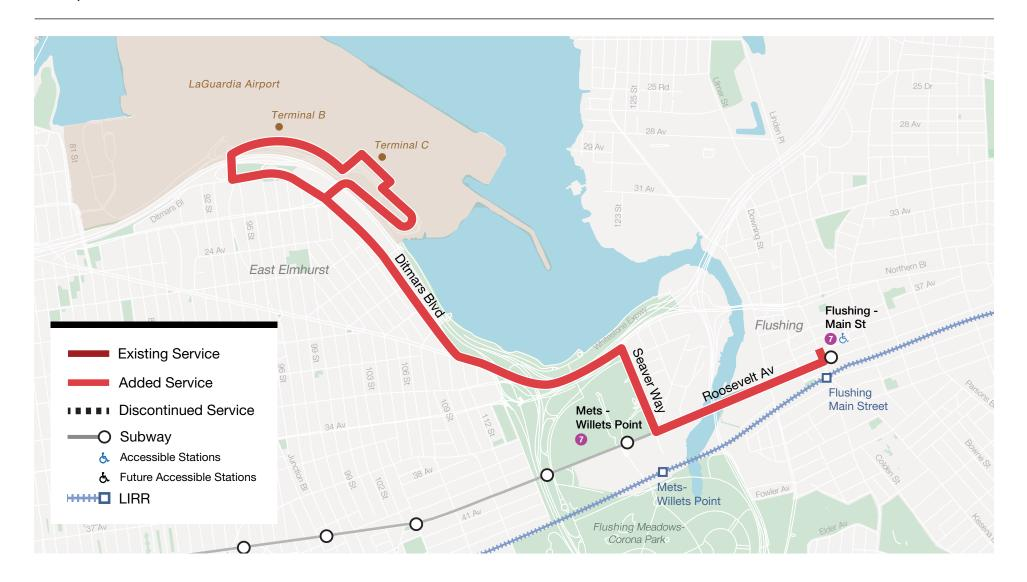
	Service Span	Overnight	Early Morning	AM Peak	Midday	PM Peak	Evening	Late Evening
WEEKDAY		12 am - 4 am	4 am - 6 am	6 am - 9 am	9 am - 3 pm	3 pm - 7 pm	7 pm - 9 pm	9 pm - 12 am
Existing	-	-	-	-	-	-	-	-
Proposed	4:30 AM - 1:40 AM	-	12	18	20	20	17	23
SATURDAY								
Existing	-	-	-	-	-	-	-	-
Proposed	4:30 AM - 1:45 AM	-	24	15	20	20	20	26
SUNDAY								
Existing	-	-	-	-	-	-	-	-
Proposed	4:30 AM - 12:35 AM	-	30	10	23	20	24	20
					_			

*Frequencies indicate how often the bus arrives on average in the peak direction in minutes.

no change added service reduced service

LIMITED

Q90 Flushing – LGA Airport



Q90 Flushing – LGA Airport

EASTBOUND to Flushing

On	Street/At Street	Proposal Note	Connections
1	LaGuardia Airport/Terminal B	Added at existing bus stop	Q70-SBS
2	Ditmars Blvd/102 St	Added at existing bus stop	
3	Ditmars Blvd/27 Av	Added at existing bus stop	
4	Ditmars Blvd/31Dr	Newstoplocation	Q19, Q23
5	Seaver Way/35 Av*	New stop location	
6	Seaver Way/Roosevelt Av*	New stop location	0
7	Roosevelt Av/College Pt Blvd	Added at existing bus stop	LIRR
8	Roosevelt Av/Main St	Added at existing bus stop	 LIRR, Q12, Q17, Q20, Q25, Q26, Q27, Q44-SBS, Q50, Q61, Q65, Q90

WESTBOUND to LGA Airport

1	Roosevelt Av/Main St	Added at existing bus stop	 LIRR, Q12, Q17, Q19, Q20, Q25, Q26, Q27, Q44-SBS, Q50, Q61, Q63, Q65, Q66
2	Roosevelt Av/College Pt Blvd	New stop location	
3	Seaver Way/Roosevelt Av*	New stop location	
4	Seaver Way/35 Av*	New stop location	Q19,Q66
5	Ditmars Blvd/31Av	New stop location	Q19, Q23
6	Ditmars Blvd/27 Av	Added at existing bus stop	
7	Ditmars Blvd/102 St	Added at existing bus stop	
8	LaGuardia Airport/Terminal C	Added at existing bus stop	Q70-SBS
9	LaGuardia Airport/Terminal B	Added at existing bus stop	Q70-SBS

*Proposed stops on Seaver Way are subject to change in collaboration with NYC EDC and NYC DOT on the Willets Point redevelopment.

LIMITED

Q98 Flushing – Rego Park – Ridgewood

PROPOSED ROUTE SUMMARY

The new Q98 will provide a more direct alternative to the Q58, connecting Flushing to Ridgewood via Horace Harding Expwy and Queens Blvd.

What's changed since the Proposed Final Plan?

- Changed route type from SBS/Crosstown to Limited
 - Moved some off-peak weekday and weekend trips back to the Q58 in response to public feedback

EXISTING ROUTES

Q58

PROPOSED CONNECTIONS

C 🚺 R

LIRR

B13, B20, B26, B38, B52, B54, B57, Q11, Q14, Q17, Q18, Q20, Q23, Q25, Q26, Q27, Q29, Q38, Q39, Q44-SBS, Q47, Q52-SBS, Q53-SBS, Q54, Q55, Q58, Q59, Q60, Q65, Q67, Q88

AVERAGE STOP SPACING

Existing: N/A

Proposed: 2,494 ft

PROPOSED FREQUENCIES* AND HOURS OF OPERATION

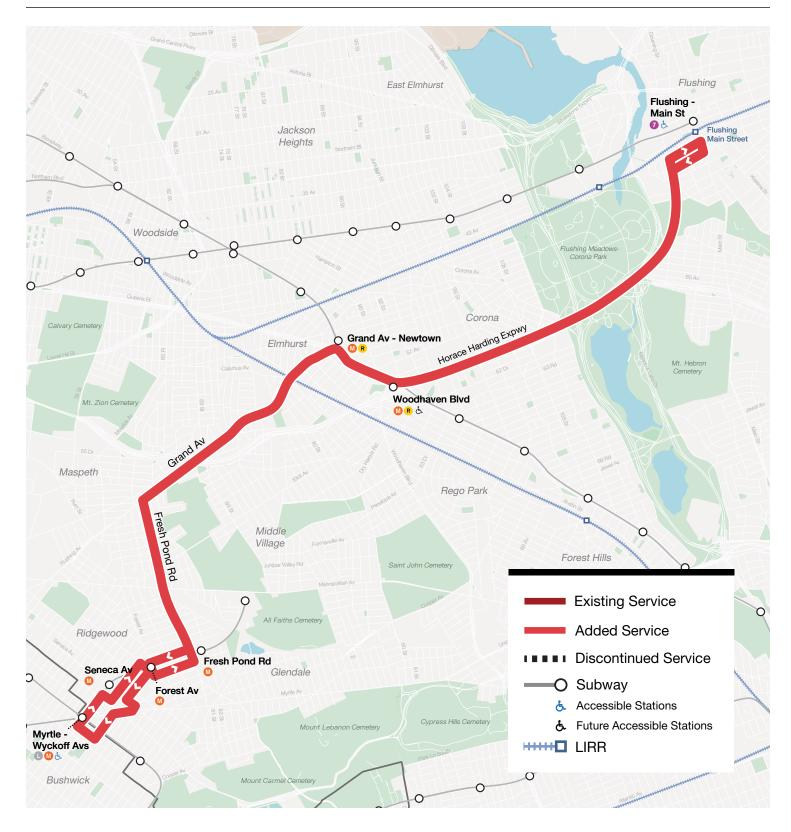
	Service Span	Overnight	Early Morning	AM Peak	Midday	PM Peak	Evening	Late Evening
WEEKDAY		12 am - 4 am	4 am - 6 am	6 am - 9 am	9 am - 3 pm	3 pm - 7 pm	7 pm - 9 pm	9 pm - 12 am
Existing	-	-	-	-	-	-	-	-
Proposed	4:30 AM - 12:30 AM	-	17	9	13	10	15	26
SATURDAY								
Existing	-	-	-	-	-	-	-	-
Proposed	5:50 AM - 12:40 AM	-	60	12	12	12	13	23
SUNDAY						-		-
Existing	-	-	-	-	-	-	-	-
Proposed	5:50 AM - 12:40 AM	-	60	18	15	15	15	30

*Frequencies indicate how often the bus arrives on average in the peak direction in minutes.

no change added service reduced service

LIMITED

Q98 Flushing – Rego Park – Ridgewood



Q98 Flushing – Rego Park – Ridgewood

EASTBOUND to Flushing

On	Street/At Street	Proposal Note	Connections
1	Palmetto St/Wyckoff Av	Added at existing bus stop	🕒 🚺, B13, B52, B54, Q55
2	Madison St/Cypress Av	Added at existing bus stop	M, B38, Q55
3	Fairview Av/Putnam Av	New stop location	🚺, B13, B20, Q14, Q39
4	Fresh Pond Rd/Putnam Av	Added at existing bus stop	M, B13, B20
5	Fresh Pond Rd/Bleecker St	Added at existing bus stop	Q38, Q54, Q67
6	Fresh Pond Rd/Flushing Av	Added at existing bus stop	B57, Q39, Q59
7	Grand Av/66 St	Added at existing bus stop	Q18, Q67
8	Grand Av/69 Pl	Added at existing bus stop	Q18, Q67
9	Grand Av/74 St	Added at existing bus stop	Q47
10	Grand Av/84 St	Added at existing bus stop	
11	Grand Av/Queens Blvd	Added at existing bus stop	🚺 R, Q53-SBS, Q60
12	Queens Blvd/Woodhaven Blvd	Added at existing bus stop	 R, Q11, Q14, Q29, Q52-SBS, Q53-SBS, Q88, QM10, QM11, QM12, QM40, QM42
13	Horace Harding Expwy/99 St	Added at existing bus stop	Q38, QM10, QM40
14	Horace Harding Expwy/108 St	Added at existing bus stop	Q23, Q38, Q58, QM10, QM11, QM12, QM40, QM42
15	College Pt Blvd/58 Rd	Added at existing bus stop	
16	College Pt Blvd/Maple Av	Added at existing bus stop	Q58
17	41 Rd/Main St	Added at existing bus stop	LIRR, Q17, Q20, Q25, Q26, Q27, Q44-SBS, Q65

WESTBOUND to Ridgewood

1	Sanford Av/Main St	Added at existing bus stop	Q17, Q20, Q25, Q26, Q27, Q44- SBS, Q65
2	College Pt Blvd/Sanford Av	Added at existing bus stop	
3	College Pt Blvd/58 Av	Added at existing bus stop	
4	Horace Harding Expwy/108 St	Added at existing bus stop	Q23, Q58, QM10, QM11, QM40
5	Horace Harding Expwy/Otis Av	Added at existing bus stop	QM10, QM11, QM12, QM40, QM42
6	Queens Blvd/59 Av	Added at existing bus stop	M R, Q11, Q14, Q29, Q52-SBS, Q53-SBS, Q88, QM10, QM11, QM12, QM40, QM42, QM63
7	Grand Av/Queens Blvd	Added at existing bus stop	🔘 R, Q53-SBS, Q60
8	Grand Av/Calamus Av	Added at existing bus stop	
9	Grand Av/74 St	Added at existing bus stop	
10	Grand Av/69 Pl	Added at existing bus stop	Q18, Q67
11	Grand Av/Hamilton Pl	Added at existing bus stop	Q18, Q67
12	Fresh Pond Rd/Flushing Av	Added at existing bus stop	B57, Q39, Q59
13	Fresh Pond Rd/Metropolitan Av	Added at existing bus stop	Q38, Q54, Q67

WESTBOUND to Ridgewood

On	Street/At Street	Proposal Note	Connections
14	Putnam Av/Fresh Pond Rd	Added at existing bus stop	🔞, QM24, QM25, QM34
15	Putnam Av/Forest Av	Added at existing bus stop	<mark>,</mark> Q14,Q39
16	Putnam Av/Myrtle Av	Added at existing bus stop	B26, Q55
17	Palmetto St/Wyckoff Av	Added at existing bus stop	🕒 🚺, B13, B26, B54, Q55

LIMITED

Q100

Rikers Island – Long Island City

PROPOSED ROUTE SUMMARY

The Q100 will maintain its existing routing between Rikers Island and Long Island City.

What's changed since the Proposed Final Plan?

Restored route due to public feedback

EXISTING ROUTES

Q100

PROPOSED CONNECTIONS

B62, Q18, Q19, Q32, Q39, Q60, Q63, Q66, Q69, Q101, Q102, Q104

AVERAGE STOP SPACING

Existing: 2,980 ft

Proposed: 1,579 ft

PROPOSED FREQUENCIES* AND HOURS OF OPERATION

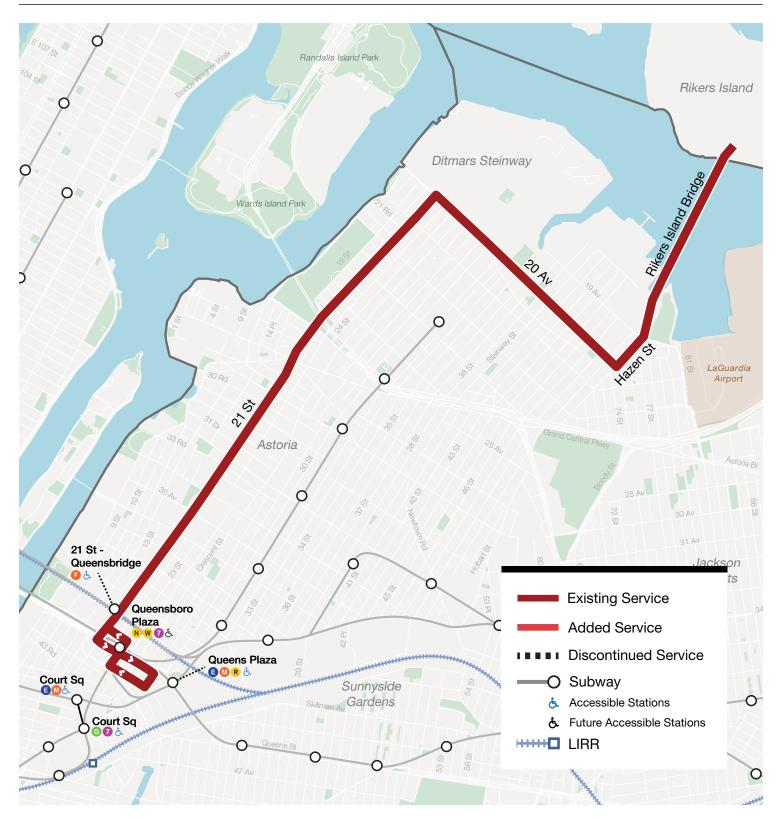
Service Span	Overnight	Early Morning	AM Peak	Midday	PM Peak	Evening	Late Evening
	12 am - 4 am	4 am - 6 am	6 am - 9 am	9 am - 3 pm	3 pm - 7 pm	7 pm - 9 pm	9 pm - 12 am
24 hours	60	40	12	12	13	17	20
24 hours	60	40	13	14	15	17	23
24 hours	60	40	14	10	13	40	60
24 hours	60	20	14	10	14	40	60
24 hours	60	40	14	8	11	40	60
24 hours	60	20	14	8	12	40	60
	24 hours 24 hours 24 hours 24 hours 24 hours	24 hours 60 24 hours 60	24 hours 60 40 24 hours 60 40 24 hours 60 40 24 hours 60 20 24 hours 60 20 24 hours 60 40 24 hours 60 40 24 hours 60 40 24 hours 60 40	24 hours 60 40 12 24 hours 60 40 13 24 hours 60 40 14 24 hours 60 20 14 24 hours 60 40 14 24 hours 60 20 14	24 hours 60 40 12 12 24 hours 60 40 13 14 24 hours 60 40 14 10 24 hours 60 20 14 10 24 hours 60 20 14 8	24 hours 60 40 12 12 13 24 hours 60 40 13 14 15 24 hours 60 40 14 10 13 24 hours 60 20 14 10 14 24 hours 60 20 14 10 14 24 hours 60 40 14 8 11	24 hours 60 40 12 12 13 17 24 hours 60 40 13 14 15 17 24 hours 60 40 14 10 13 40 24 hours 60 20 14 10 13 40 24 hours 60 20 14 10 14 40 24 hours 60 20 14 10 14 40 24 hours 60 40 14 8 11 40

*Frequencies indicate how often the bus arrives on average in the peak direction in minutes.

no change added service reduced service

LIMITED

Q100 Rikers Island – Long Island City



Q100 Rikers Island – Long Island City

NORTHBOUND to Rikers Island

On	Street/At Street	Proposal Note	Connections
1	Jackson Av/42 Rd	Кеер	E 🕼 R, Q32, Q39, Q60, Q63, Q66, Q69, Q101, Q102
2	21St/41Av	Keep	6
3	21St/Broadway	Кеер	Q104
4	21St/30 Av	Кеер	B62,Q18
5	21St/Astoria Blvd	Кеер	Q19
6	21St/24 Av	Кеер	
7	21St/21Av	Кеер	
8	20 Av/31St	Кеер	
9	20 Av/Steinway St	New stop location	Q101
10	20 Av/47 St	Added at existing bus stop	
11	Hazen St/77 St	Кеер	
12	Rikers Island/Bridge	Кеер	

SOUTHBOUND to Long Island City

1	Rikers Island/Bridge	Кеер	
2	Hazen St/19 Av	Кеер	
3	20 Av/47 St	Added at existing bus stop	
4	20 Av/Steinway St	Added at existing bus stop	Q101
5	20 Av/31St	Кеер	
6	21St/21Av	Кеер	
7	21St/24Av	Кеер	
8	21St/Astoria Blvd	Кеер	Q19
9	21St/30 Av	Кеер	Q18
10	21St/Broadway	Кеер	Q104
11	21St/41Av	Кеер	6
12	Queens Plaza S/27 St	Кеер	N W 7 E 0 R , Q32, Q39, Q60, Q63, Q101, Q102

LOCAL

Q101

Steinway Street

Service between Astoria and Hunters Point

PROPOSED ROUTE SUMMARY

The Q101 will continue to serve Steinway St but will be rerouted on both ends. At its northern end, the route will be shortened to 37 St. The Q100 will provide alternative service to riders along the existing 20 Av segment. At its southern end, the Q101 will be rerouted from Manhattan to Hunters Point via Jackson Av to avoid congestion on the Queensboro Bridge and improve reliability. Service to Manhattan will still be provided via a transfer to the subway, Q32, or Q60.

What's changed since the Proposed Final Plan?

- Minor stop changes to improve connections
- Southern turnaround adjusted due to street infrastructure changes

PROPOSED FREQUENCIES* AND HOURS OF OPERATION

EXISTING ROUTES

Q101, B62

PROPOSED CONNECTIONS

7 **G N R W**

LIRR

B32, B62, M60-SBS, Q18, Q19, Q32, Q39, Q60, Q63, Q66, Q67, Q69, Q100, Q102, Q103, Q104

AVERAGE STOP SPACING

Existing: 845 ft

Proposed: 1,075 ft

		1						
	Service Span	Overnight	Early Morning	AM Peak	Midday	PM Peak	Evening	Late Evening
WEEKDAY		12 am - 4 am	4 am - 6 am	6 am - 9 am	9 am - 3 pm	3 pm - 7 pm	7 pm - 9 pm	9 pm - 12 am
Existing	24 hours	48	20	13	19	13	24	30
Proposed	24 hours	48	24	11	19	13	20	30
SATURDAY								
Existing	24 hours	48	40	30	21	20	30	30
Proposed	24 hours	48	30	30	21	20	24	30
SUNDAY								
Existing	24 hours	48	30	30	30	30	30	30
Proposed	24 hours	48	30	30	30	30	30	30

*Frequencies indicate how often the bus arrives on average in the peak direction in minutes.

no change added service reduced service

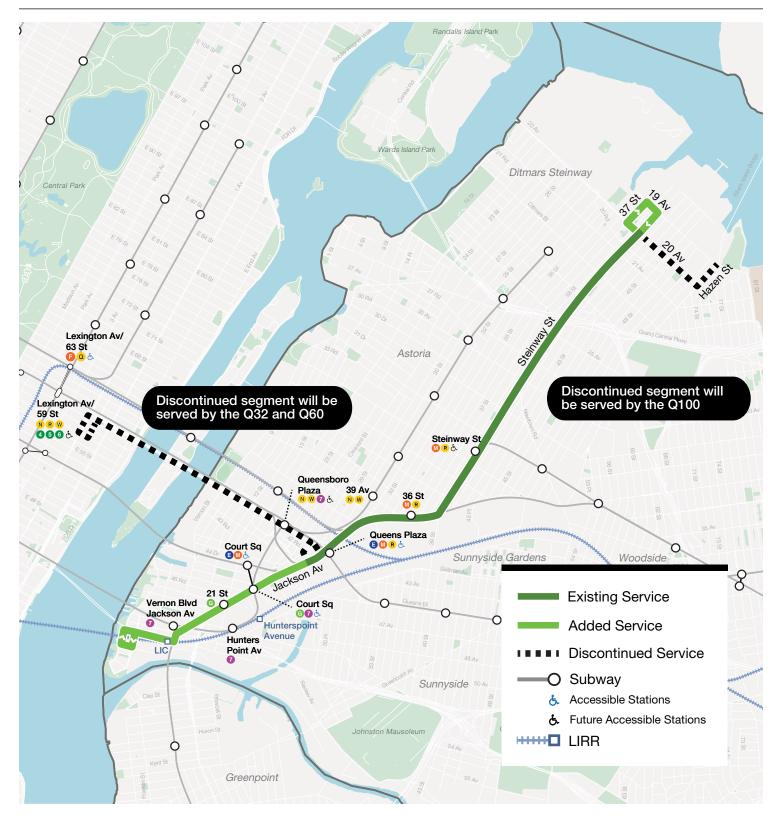
Queens Bus Network Redesign

LOCAL

Q101 s

Steinway Street

Service between Astoria and Hunters Point



Q101 Steinway Street

NORTHBOUND to Astoria

On	Street/At Street	Proposal Note	Connections
1	Borden Av/Center Blvd	New stop location	
2	Borden Av/5 St	Newstoplocation	LIRR
3	Jackson Av/50 Av	Newstoplocation	7, B32, Q103
4	Jackson Av/11 St	Added at existing bus stop	7 G, B32, Q67, Q101
5	Jackson Av/47 Rd	New stop location	7 G, B32, B62, Q67
6	Jackson Av/Davis St	Added at existing bus stop	7 G, Q63, Q102
7	Jackson Av/44 Dr	New stop location	G , Q39, Q63, Q67, Q102
8	Jackson Av/Orchard St	Added at existing bus stop	E M R , Q32, Q39, Q60, Q66, Q69, Q100
	Queensboro Bridge Exit/E 61 St	Removed due to new routing	
	2Av/E61St	Removed due to new routing	
	Queens Plaza S/27 St	Removed due to new routing	
9	Northern Blvd/41 Av	Кеер	(E) (M) (R), Q32, Q60
10	Northern Blvd/Honeywell St	Кеер	(M) (R) (N) , Q102
	Northern Blvd/34 St	Removed to improve speed & reliability	
11	Northern Blvd/Standard Ln	Кеер	
12	Steinway St/Northern Blvd	Кеер	
13	Steinway St/35 Av	Кеер	Q66
14	Steinway St/34 Av	Кеер	
15	Steinway St/Broadway	Кеер	Q104
16	SteinwaySt/31Av	Кеер	
17	Steinway St/30 Av	Кеер	Q18
18	Steinway St/28 Av	Кеер	
19	Steinway St/25 Av	Кеер	M60-SBS, Q19
20	Steinway St/Astoria Blvd N	Кеер	M60-SBS, Q19
21	Steinway St/23 Av	Кеер	Q69
22	Steinway St/Ditmars Blvd	Кеер	Q69
23	SteinwaySt/21Av	Кеер	Q100
	Steinway St/20 Av	Removed to improve speed & reliability	
24	20 Av/37 St	New stop location	
	20 Av/42 St	Removed due to new routing	
	20 Av/45 St	Removed due to new routing	
	20 Av/47 St	Removed due to new routing	
	49St/20Av	Removed due to new routing	
	19 Av/49 St	Removed due to new routing	

SOUTHBOUND to Hunters Point

On	Street/At Street	Proposal Note	Connections
	Hazen St/19 Av	Removed due to new routing	
	20 Av/49 St	Removed due to new routing	
	20 Av/47 St	Removed due to new routing	
	20 Av/45 St	Removed due to new routing	
	20 Av/Steinway St	Removed due to new routing	
1	37 St/20 Av	Newstoplocation	
2	Steinway St/20 Av	New stop location	
	Steinway St/20 Rd	Removed to improve speed & reliability	
3	SteinwaySt/21Av	Кеер	Q100
4	Steinway St/Ditmars Blvd	Кеер	Q69
5	Steinway St/23 Av	Кеер	M60-SBS, Q19
6	Steinway St/Astoria Blvd	Кеер	M60-SBS, Q19
7	Steinway St/25 Av	Кеер	M60-SBS, Q19
8	Steinway St/28 Av	Кеер	Q18
9	Steinway St/30 Av	Кеер	Q18
10	SteinwaySt/31Av	Кеер	
11	Steinway St/Broadway	Кеер	Q104
12	Steinway St/34 Av	Кеер	M R , Q66
13	Steinway St/35 Av	Кеер	Q66
14	Steinway St/Northern Blvd	Кеер	Q63
15	Northern Blvd/37 St	Кеер	
	Northern Blvd/34 St	Removed to improve speed & reliability	
16	Northern Blvd/39 Av	Кеер	N W, Q102
	41 Av/Queens Plaza N	Removed due to new routing	
	Queens Plz N/29 St	Removed due to new routing	
	Queens Plz N/27 St	Removed due to new routing	
	E60St/2Av	Removed due to new routing	
17	Jackson Av/Queens Plz S	Added at existing bus stop	E (1) R , Q32, Q39, Q60, Q66, Q69, Q100
18	Jackson Av/43 Av	Added at existing bus stop	Q39, Q63, Q67, Q100
19	Jackson Av/23 St	Added at existing bus stop	7 🗈 🚺 G, B32, Q63, Q102
20	Jackson Av/47 Av	Added at existing bus stop	G , B32, Q67
21	Jackson Av/50 Av	New stop location	7, B32, Q103
22	Borden Av/5 St	New stop location	LIRR
23	54 Av/Center Blvd	New stop location	

Q102

36th Avenue / Roosevelt Island

Service between Roosevelt Island and LIC

PROPOSED ROUTE SUMMARY

The Q102 will now connect Long Island City and Roosevelt Island with a new, more direct routing. In Queens, the route will start at Court Square, traveling to Roosevelt Island via Jackson Av, 31 St, and 36 Av. On Roosevelt Island, the route will be shortened to terminate at the Roosevelt Island Tramway. The N/W trains will provide service along 31 St, and the Q18 will still serve 30 Av. Service through Queensbridge will still be provided by the Q103.

What's changed since the Proposed Final Plan?

Q102 restored with new routing due to public feedback

EXISTING ROUTES

Q102

PROPOSED CONNECTIONS

B62, Q32, Q39, Q60, Q63, Q66, Q67, Q69, Q100, Q101, Q103

AVERAGE STOP SPACING

Existing: 870 ft

Proposed: 1,228 ft

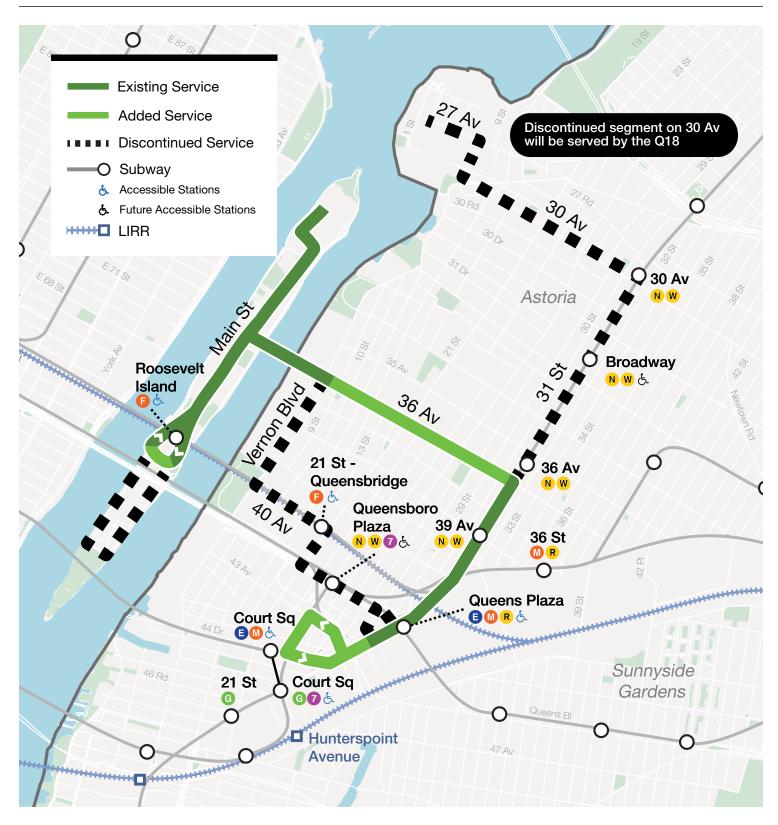
PROPOSED FREQUENCIES* AND HOURS OF OPERATION

	Service Span	Overnight	Early Morning	AM Peak	Midday	PM Peak	Evening	Late Evening
WEEKDAY		12 am - 4 am	4 am - 6 am	6 am - 9 am	9 am - 3 pm	3 pm - 7 pm	7 pm - 9 pm	9 pm - 12 am
Existing	5:05 AM - 1:00 AM	-	60	15	24	24	30	30
Proposed	5:05 AM - 1:00 AM		60	15	24	24	30	30
SATURDAY	0.00 AM - 1.00 AM		00	10	24	24	00	
SAIUNDAI								
Existing	5:00 AM - 1:00 AM	-	30	30	30	30	30	30
Proposed	5:00 AM - 1:00 AM	-	30	30	30	30	30	30
SUNDAY								
Existing	5:00 AM - 1:00 AM	-	30	30	30	30	30	30
Proposed	5:00 AM - 1:00 AM	-	30	30	30	30	30	30

*Frequencies indicate how often the bus arrives on average in the peak direction in minutes.

no change added service reduced service

Q102 36th Avenue / Roosevelt Island Service between Boosevelt Island



Q102 36th Avenue / Roosevelt Island

NORTHBOUND to Roosevelt Island

On	Street/At Street	Proposal Note	Connections
1	44 Dr/Jackson Av	Added at existing bus stop	7 G, Q39, Q63, Q67, Q101
2	Jackson Av/Orchard St	Кеер	E O R , Q32, Q39, Q60, Q66, Q69, Q100
3	Northern Blvd/41 Av	Кеер	🕒 🚺 R, Q32, Q60
4	31St/39Av	Кеер	N W, Q101
	31St/38 Av	Removed to improve speed & reliability	
5	31St/37Av	Кеер	
6	31St/36 Av	Кеер	№ ₩ ,Q66
	31St/35Av	Removed due to new routing	
	31St/34Av	Removed due to new routing	
	31St/Broadway	Removed due to new routing	
	31St/31Av	Removed due to new routing	
	31St/30 Dr	Removed due to new routing	
	30 Av/31St	Removed due to new routing	
	30 Av/29 St	Removed due to new routing	
	30 Av/Crescent St	Removed due to new routing	
	30 Av/21St	Removed due to new routing	
	30 Av/14 St	Removed due to new routing	
	30 Av/12 St	Removed due to new routing	
	8 St/Astoria Blvd	Removed due to new routing	
	8 St/27 Av	Removed due to new routing	
	27 Av/4 St	Removed due to new routing	
	27 Av/2 St	Removed due to new routing	
7	36 Av/Crescent St	New stop location	Q66
8	36 Av/21St	New stop location	B62,Q66,Q69
9	36 Av/11 St	New stop location	
10	36 Av/Vernon Blvd	New stop location	Q103
	41 Av/Queens Plaza N	Removed due to new routing	
	Queens Plaza N/29 St	Removed due to new routing	
	Queens Plaza N/24 St	Removed due to new routing	
	21St/Queens Plaza N	Removed due to new routing	
	21St/41Av	Removed due to new routing	
	40 Av/12 St	Removed due to new routing	
	40 Av/Vernon Blvd	Removed due to new routing	
	Vernon Blvd/38 Av	Removed due to new routing	
	Vernon Blvd/37 Av	Removed due to new routing	
11	Main St/Post Office	Кеер	
	Main St/40 River Rd	Removed to improve speed & reliability	

NORTHBOUND to Roosevelt Island

On	Street/At Street	Proposal Note	Connections	
12	Main St/The Octagon	Кеер		
13	West Rd/Hospital	Кеер		
14	Main St/The Octagon	Кеер		
	Main St/40 River Rd	Removed to improve speed & reliability		
15	Main St/River Rd	Кеер		
16	Main St/Chapel	Кеер		
17	Main St/Subway	Кеер	6	
18	Main St/Tram	New stop location	6	
	E Main St/Tram	Removed due to new routing		
	E Loop Rd/N Loop Rd	Removed due to new routing		
	SLoop Rd/WLoop Rd	Removed due to new routing		

SOUTHBOUND to Long Island City

	W Loop Rd/N Loop Rd	Removed to improve speed & reliability	
	W Loop Rd/N Loop Rd	Removed due to new routing	
	West Rd/Tram	Removed due to new routing	
1	West Rd/Subway	Кеер	6
	Main St/Library	Removed to improve speed & reliability	
2	Maint St/Chapel	Кеер	
3	Main St/School	Кеер	
	Vernon Blvd/36 Av	Removed due to new routing	
	Vernon Blvd/38 Av	Removed due to new routing	
	41 Av/Vernon Blvd	Removed due to new routing	
	41 Av/10 St	Removed due to new routing	
	41 Av/12 St	Removed due to new routing	
	41Av/21St	Removed due to new routing	
	Queens Plaza S/22 St	Removed due to new routing	
	Queens Plaza S/27 St	Removed due to new routing	
4	36 Av/Vernon Blvd	New stop location	Q103
5	36 Av/12 St	New stop location	Q66, Q69
6	36 Av/21 St	New stop location	B62, Q66, Q69
7	36 Av/24 St	New stop location	Q66
8	36 Av/30 St	New stop location	<mark>ℕ ₩</mark> ,Q66
	27 Av/2 St	Removed due to new routing	
	27 Av/4 St	Removed due to new routing	
	8 St/27 Av	Removed due to new routing	
	8 St/Astoria Blvd	Removed due to new routing	
	30 Av/14 St	Removed due to new routing	
	30 Av/21 St	Removed due to new routing	
	30 Av/27 St	Removed due to new routing	

SOUTHBOUND to Long Island City

On	Street/At Street	Proposal Note	Connections
	30 Av/29 St	Removed due to new routing	
	30 Av/30 St	Removed due to new routing	
	31St/30Dr	Removed due to new routing	
	31St/31Av	Removed due to new routing	
	31St/Broadway	Removed due to new routing	
	31St/34Av	Removed due to new routing	
	31St/35Av	Removed due to new routing	
	31St/36Av	Removed due to new routing	
9	31St/37Av	Кеер	NW
	31St/38Av	Removed to improve speed & reliability	
10	31St/39Av	Кеер	N W, Q101
	31St/Northern Blvd	Removed to improve speed & reliability	
11	Jackson Av/Queens Plaza S	Added at existing bus stop	E () R , Q32, Q39, Q60, Q66, Q69, Q100
12	Jackson Av/43 Av	Added at existing bus stop	Q39, Q63, Q67, Q100
13	44 Dr/23 St	Added at existing bus stop	7 E G, B62, Q39, Q63, Q67, Q101, Q103

Q103

Vernon Boulevard

Service between Astoria and Hunters Point

PROPOSED ROUTE SUMMARY

The Q103 will be rerouted south of Queensbridge to better connect with the Court Square subway station. The route will also be extended west to the waterfront to provide better transit access for Hunters Point riders.

What's changed since the Proposed Final Plan?

Minor stop balancing

EXISTING ROUTES

Q103

PROPOSED CONNECTIONS

7 8 9 10

LIRR

B32, B62, Q19, Q66, Q69, Q100, Q101, Q102, Q104

AVERAGE STOP SPACING

Existing: 730 ft

Proposed: 1,094 ft

PROPOSED FREQUENCIES* AND HOURS OF OPERATION

	Service Span	Overnight	Early Morning	AM Peak	Midday	PM Peak	Evening	Late Evening
WEEKDAY		12 am - 4 am	4 am - 6 am	6 am - 9 am	9 am - 3 pm	3 pm - 7 pm	7 pm - 9 pm	9 pm - 12 am
Existing	5:40 AM - 9:30 PM	-	60	16	28	22	30	30
Proposed	5:40 AM - 9:30 PM	-	60	16	26	20	30	30
SATURDAY								
Existing	7:30 AM - 8:00 PM	-	-	40	30	30	40	-
Proposed	7:30 AM - 8:00 PM	-	-	40	28	27	40	-
SUNDAY								
Existing	7:30 AM - 8:00 PM	-	-	40	30	30	40	-
Proposed	7:30 AM - 8:00 PM	-	-	40	30	30	40	-

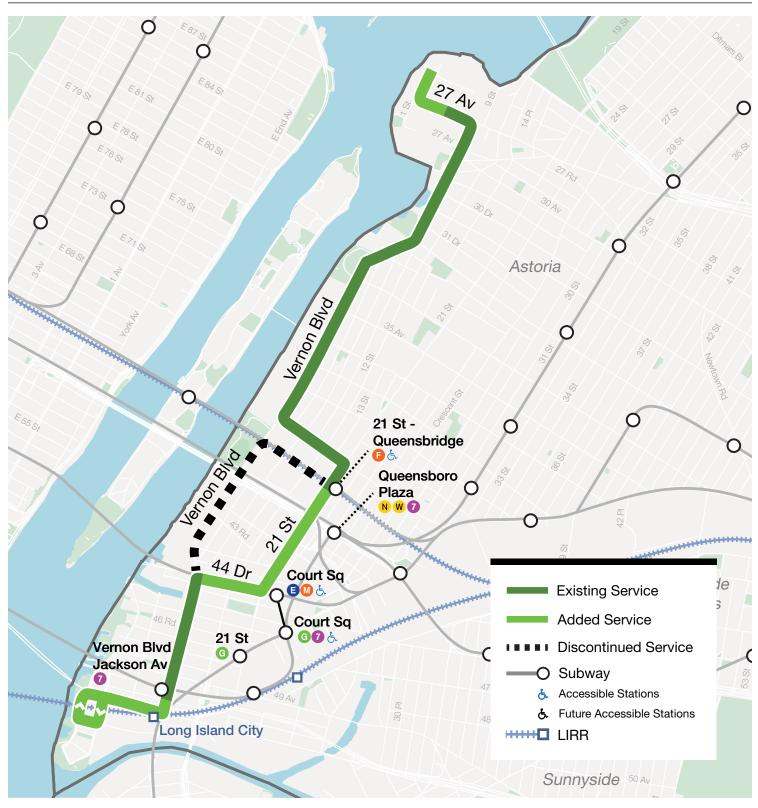
*Frequencies indicate how often the bus arrives on average in the peak direction in minutes.

no change added service reduced service

Q103

Vernon Boulevard

Service between Astoria and Hunters Point



Queens Bus Network Redesign

Q103 Vernon Boulevard

NORTHBOUND to Astoria

On	Street/At Street	Proposal Note	Connections
1	Borden Av/Center Blvd	New stop location	
2	Borden Av/5 St	Newstoplocation	LIRR
	Vernon Blvd/Borden Av	Removed to improve speed & reliability	
	Vernon Blvd/50 Av (southeast corner)	Removed to improve speed & reliability	
3	Vernon Blvd/50 Av (northeast corner)	Newstoplocation	7, B32, Q101
	Vernon Blvd/49 Av	Removed to improve speed & reliability	
	Vernon Blvd/47 Rd	Removed to improve speed & reliability	
4	Vernon Blvd/46 Rd	New stop location	B32
	Vernon Blvd/46 Av	Removed to improve speed & reliability	
5	Vernon Blvd/44 Dr (southeast corner)	New stop location	
	Vernon Blvd/44 Dr (northeast corner)	Removed due to new routing	
	Vernon Blvd/44 Av	Removed due to new routing	
	Vernon Blvd/43 Rd	Removed due to new routing	
	41 Av/Vernon Blvd	Removed due to new routing	
	41 Av/10 St	Removed due to new routing	
	41 Av/12 St	Removed due to new routing	
6	21St/44Dr	New stop location	7 E M, B32, Q102
7	21St/QueensPlazaS	Added at existing bus stop	Q66, Q69
8	21St/41Av	Кеер	6
9	40 Av/12 St	Кеер	(B, B62, Q66, Q69, Q100
10	40 Av/Vernon Blvd	Кеер	
11	Vernon Blvd/38 Av	Кеер	
	Vernon Blvd/37 Av	Removed to improve speed & reliability	
12	Vernon Blvd/36 Av	Кеер	Q102
13	Vernon Blvd/35 Av	Кеер	Q104
14	Vernon Blvd/34 Av	Кеер	Q104
	Vernon Blvd/33 Rd	Removed to improve speed & reliability	
15	Vernon Blvd/10 St	Кеер	Q104
16	Vernon Blvd/31Av	Кеер	
	Vernon Blvd/30 Rd	Removed to improve speed & reliability	
17	8 St/Astoria Blvd	Кеер	Q19
	8 St/27 Av	Removed to improve speed & reliability	
	27 Av/4 St	Removed to improve speed & reliability	
18	27 Av/3 St	New stop location	
	27 Av/2 St	Removed to improve speed & reliability	
19	1St/26 Av	New stop location	

SOUTHBOUND to Hunters Point

On	Street/At Street	Proposal Note	Connections
1	27 Av/2 St	Кеер	
2	27 Av/4 St	Кеер	B62
	8St/27Av	Removed to improve speed & reliability	
3	8 St/Astoria Blvd	Кеер	
	Vernon Blvd/30 Rd	Removed to improve speed & reliability	
4	Vernon Blvd/31 Av	Кеер	
5	Vernon Blvd/Broadway	Кеер	
	Vernon Blvd/33 Rd	Removed to improve speed & reliability	
6	Vernon Blvd/34 Av	Кеер	Q104
7	Vernon Blvd/35 Av	Кеер	Q102
8	Vernon Blvd/36 Av	Кеер	Q102
9	Vernon Blvd/38 Av	Кеер	
10	40 Av/Vernon Blvd	Кеер	
	40 Av/10 St	Removed to improve speed & reliability	
11	40 Av/12 St	Кеер	(B, B62, Q66, Q69, Q100
12	21St/41Av	Кеер	6
	41 Av/12 St	Removed due to new routing	
	41 Av/10 St	Removed due to new routing	
	41 Av/Vernon Blvd	Removed due to new routing	
	Vernon Blvd/43 Rd	Removed due to new routing	
13	21St/QueensPlazaS	Newstoplocation	Q66,Q69
14	21St/44Dr	New stop location	7 🕒 🕖, B32, B62
15	Vernon Blvd/44 Dr	Кеер	
16	Vernon Blvd/46 Rd	Кеер	
17	Vernon Blvd/49 Av	Кеер	7 , B32, Q101
	Vernon Blvd/Borden Av	Removed to improve speed & reliability	
18	Borden Av/5 St	New stop location	LIRR
19	54 Av/Center Blvd	New stop location	

Q104

Broadway

Service between Sunnyside and Astoria

PROPOSED ROUTE SUMMARY

The Q104 will maintain its existing routing between Sunnyside and Astoria.

What's changed since the Proposed Final Plan?

Restored existing routing

EXISTING ROUTES

Q104

PROPOSED CONNECTIONS

B24, B62, Q32, Q60, Q63, Q66, Q69, Q100, Q101, Q103

AVERAGE STOP SPACING

Existing: 670 ft

Proposed: 1,065 ft

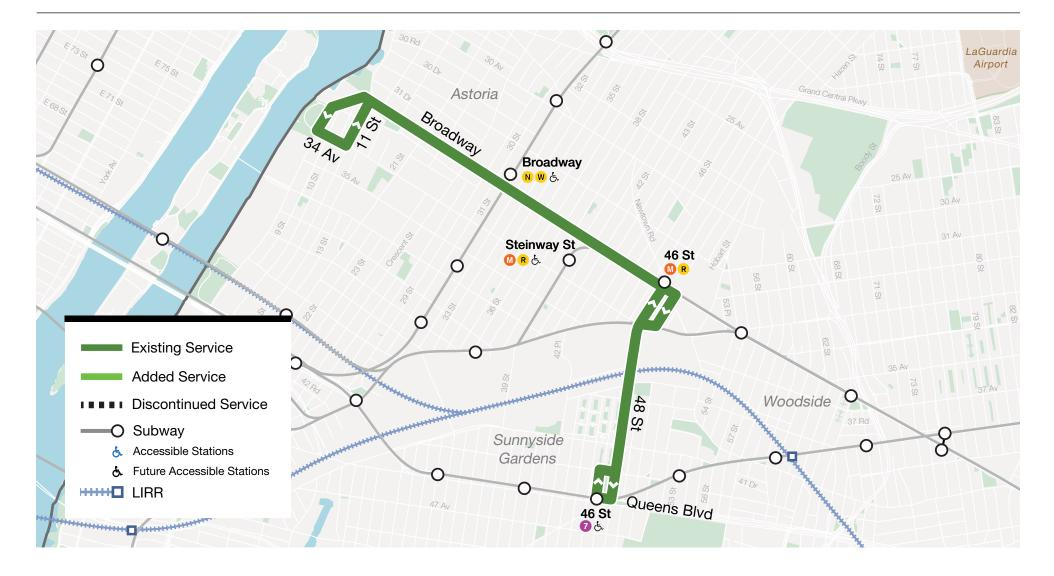
PROPOSED FREQUENCIES* AND HOURS OF OPERATION

	Service Span	Overnight	Early Morning	AM Peak	Midday	PM Peak	Evening	Late Evening
WEEKDAY		12 am - 4 am	4 am - 6 am	6 am - 9 am	9 am - 3 pm	3 pm - 7 pm	7 pm - 9 pm	9 pm - 12 am
Existing	6:00 AM - 11:30 PM	-	-	18	26	22	30	45
Proposed	6:00 AM - 11:30 PM	-	-	18	26	22	30	45
SATURDAY								
Existing	6:00 AM - 11:30 PM	-	-	60	33	30	40	60
Proposed	6:00 AM - 11:35 PM	-	-	60	30	30	40	60
SUNDAY								
Existing	6:00 AM - 11:30 PM	-	-	60	33	30	40	60
Proposed	6:00 AM - 11:35 PM	-	-	60	30	30	40	60

*Frequencies indicate how often the bus arrives on average in the peak direction in minutes.

no change added service reduced service

Q104 Broadway Service between Sunnyside and Astoria



Q104 Broadway

EASTBOUND to Astoria

On Street/At Street		Proposal Note	Connections
1	11 St/34 Av	Кеер	
2	Broadway/11St	Кеер	Q103
3	Broadway/14St	Кеер	B62, Q69, Q100
4	Broadway/21St	Кеер	B62, Q69, Q100
	Broadway/23St	Removed to improve speed & reliability	
5	Broadway/CrescentSt	Кеер	
	Broadway/29St	Removed to improve speed & reliability	
6	Broadway/31St	Кеер	
	Broadway/33 St	Removed to improve speed & reliability	
7	Broadway/35St	Кеер	
	Broadway/37St	Removed to improve speed & reliability	
8	Broadway/SteinwaySt	Keep	Q101
	Broadway/42St	Removed to improve speed & reliability	
9	Broadway/44St	Keep	
	Broadway/46St	Removed to improve speed & reliability	
10	Broadway/48St	Кеер	
11	49 St/Northern Blvd	Кеер	Q63,Q66
12	48 St/Northern Blvd	Кеер	Q63,Q66
13	48 St/39 Av	Кеер	
14	48 St/Skillman Av	Кеер	
15	48 St/Queens Blvd	Кеер	7 , B24, Q32, Q60

WESTBOUND to Sunnyside

	48 St/Queens Blvd	Removed to improve speed & reliability	
1	47 St/Queens Blvd	Кеер	7, B24, Q32, Q60
	48 St/43 Av	Removed to improve speed & reliability	
2	48 St/Skillman Av	Кеер	
3	48 St/39 Av	Кеер	
	48 St/Barnett Av	Removed to improve speed & reliability	
4	48 St/Northern Blvd	Кеер	Q63, Q66
5	Broadway/48St	Keep	
	Broadway/46St	Removed to improve speed & reliability	
6	Broadway/44St	Кеер	
	Broadway/42St	Removed to improve speed & reliability	
7	Broadway/SteinwaySt	Кеер	Q101
	Broadway/37 St	Removed to improve speed & reliability	
8	Broadway/35St	Кеер	
	Broadway/33St	Removed to improve speed & reliability	

WESTBOUND to Sunnyside

On	Street/At Street	Proposal Note	Connections
9	Broadway/31St	Кеер	NW
	Broadway/29St	Removed to improve speed & reliability	
10	Broadway/Crescent St	Кеер	
	Broadway/23St	Removed to improve speed & reliability	
11	Broadway/21St	Кеер	B62, Q69, Q100
12	Broadway/14 St	Кеер	
13	Vernon Blvd/Broadway	Кеер	
	Vernon Blvd/33 Rd	Removed to improve speed & reliability	
	34 Av/Vernon Blvd	Removed to improve speed & reliability	
14	34 Av/9 St	New stop location	Q103

Q110

Jamaica Avenue East

Service between Floral Park and Jamaica

PROPOSED ROUTE SUMMARY

The Q110 will be rerouted and extended along Jamaica Av/Jericho Tpke to the existing Q36 terminal in Queens. Q110 service along Hempstead Av will be discontinued and replaced by the new Q82.

What's changed since the Proposed Final Plan?



Minor stop balancing

Revised eastern turnaround

EXISTING ROUTES

Q36, Q110

PROPOSED CONNECTIONS

LIRR

Q1, Q2, Q3, Q4, Q5, Q6, Q8, Q9, Q17, Q20, Q24, Q25, Q27, Q30, Q31, Q36, Q41, Q42, Q43, Q44-SBS, Q54, Q56, Q65, Q75, Q76, Q77, Q82, Q83, Q84, Q85, Q86, Q87, Q88, Q89, Q111, Q112, Q113, Q114, Q115

AVERAGE STOP SPACING

Existing: 752 ft

Proposed: 1,392 ft

PROPOSED FREQUENCIES* AND HOURS OF OPERATION

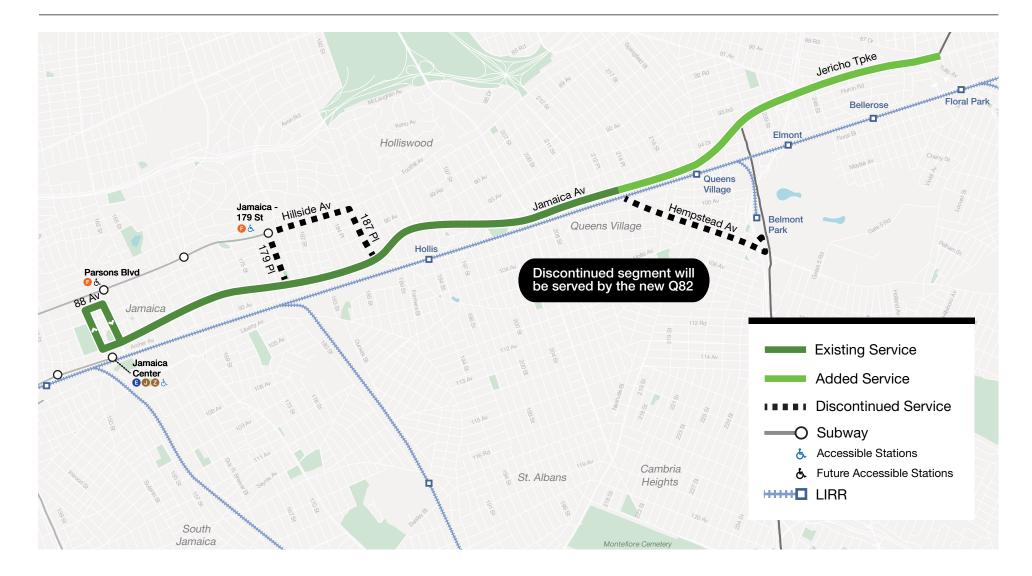
	Service Span	Overnight	Early Morning	AM Peak	Midday	PM Peak	Evening	Late Evening
WEEKDAY		12 am - 4 am	4 am - 6 am	6 am - 9 am	9 am - 3 pm	3 pm - 7 pm	7 pm - 9 pm	9 pm - 12 am
Existing	24 hours	30	20	5	10	7	12	20
Proposed	24 hours	34	17	7	10	8	13	20
SATURDAY								
Existing	24 hours	34	30	15	10	11	15	30
Proposed	24 hours	34	30	15	10	11	15	30
SUNDAY								
Existing	24 hours	34	30	30	16	16	20	30
Proposed	24 hours	34	30	30	16	16	20	30

*Frequencies indicate how often the bus arrives on average in the peak direction in minutes.

no change added service reduced service



Q110 Jamaica Avenue East Service between Floral Park and Jamaica



Q110 Jamaica Avenue East

EASTBOUND to Floral Park

On	Street/At Street	Proposal Note	Connections		
1	88 Av/Parsons Blvd	Кеер	[], Q1, Q25, Q43, Q65, Q83, Q111, Q112, Q113, Q114, Q115		
2	Jamaica Av/160 St	Кеер	 Q2, Q4, Q5, Q6, Q8, Q9, Q20, Q25, Q30, Q31, Q41, Q42, Q54, Q56, Q65, Q75, Q85, Q86, Q87, Q89, Q111, Q113, Q114, Q115 		
3	Jamaica Av/Guy R Brewer Blvd	Кеер	Q6, Q8, Q9, Q20, Q30, Q31, Q41, Q75, Q112, Q115		
4	Jamaica Av/165 St	Кеер	Q4, Q5, Q6, Q8, Q17, Q20, Q30, Q31, Q41, Q42, Q44-SBS, Q75, Q83, Q84, Q85, Q86, Q87, Q89		
5	Jamaica Av/168 St	Кеер	Q2, Q3, Q6, Q8, Q9, Q17, Q20, Q30, Q31, Q36, Q41, Q44-SBS, Q54, Q56, Q75, Q76, Q77, Q82		
	Jamaica Av/170 St	Removed to improve speed & reliability			
6	Jamaica Av/172 St	Кеер	Q54,Q56		
	Jamaica Av/175 St	Removed to improve speed & reliability			
7	Jamaica Av/178 St	Кеер			
	Jamaica Av/179 Pl	Removed to improve speed & reliability			
	Jamaica Av/181 St	Removed to improve speed & reliability			
8	Jamaica Av/183 St	Кеер			
	Jamaica Av/184 Pl	Removed to improve speed & reliability			
	Jamaica Av/186 St	Removed to improve speed & reliability			
	179 Pl/Hillside Av	Removed due to new routing			
9	Jamaica Av/188 St	Кеер	Q2,Q3		
	Jamaica Av/190 St	Removed to improve speed & reliability			
10	Jamaica Av/193 St	Кеер			
	Jamaica Av/195 Pl	Removed to improve speed & reliability			
	Jamaica Av/Woodhull Av	Removed to improve speed & reliability			
11	Jamaica Av/Carpenter Av	Кеер			
	Jamaica Av/202 St	Removed to improve speed & reliability			
	Jamaica Av/204 St	Removed to improve speed & reliability			
12	Jamaica Av/Francis Lewis Blvd	Кеер	Q77		
	Jamaica Av/208 St	Removed to improve speed & reliability			
	Jamaica Av/210 St	Removed to improve speed & reliability			
13	Jamaica Av/211St	Кеер			
	Jamaica Av/212 St	Removed to improve speed & reliability			
14	Jamaica Av/Hempstead Av	Added at existing bus stop	Q82		
15	Jamaica Av/215 St	Added at existing bus stop	Q82		

EASTBOUND to Floral Park

On	Street/At Street	Proposal Note	Connections
16	Jamaica Av/Springfield Blvd	Added at existing bus stop	LIRR, Q27, Q36, Q88
17	Jamaica Av/222 St	Added at existing bus stop	
18	Jamaica Av/240 St	Added at existing bus stop	
19	Jericho Tpke/246 St	Added at existing bus stop	Q1
20	Jericho Tpke/Commonwealth Blvd	Added at existing bus stop	
21	Jericho Tpke/Pennsylvania Blvd	Added at existing bus stop	
22	Jericho Tpke/Tulip Av	Added at existing bus stop	Q36
	Hempstead Av/213 St	Removed due to new routing	
	Hempstead Av/99 Av	Removed due to new routing	
	Hempstead Av/217 La	Removed due to new routing	
	Hempstead Av/Springfield Blvd	Removed due to new routing	
	Hempstead Av/220 St	Removed due to new routing	
	Hempstead Av/223 St	Removed due to new routing	
	Hempstead Av/225 St	Removed due to new routing	
	Belmont Park Racetrack/Ubs Arena	Removed due to new routing	

WESTBOUND to Jamaica

	Belmont Park Racetrack/Ubs Arena	Removed due to new routing	
	Hempstead Av/225 St	Removed due to new routing	
	Hempstead Av/224 St	Removed due to new routing	
	Hempstead Av/221St	Removed due to new routing	
	Hempstead Av/Springfield Blvd	Removed due to new routing	
	Hempstead Av/217 La	Removed due to new routing	
1	257 St/Jericho Tpke	Added at existing bus stop	Q36
2	Jericho Tpke/Little Neck Pkwy	Added at existing bus stop	
3	Jericho Tpke/250 St	Added at existing bus stop	
4	Jericho Tpke/Commonwealth Blvd	Added at existing bus stop	
5	Jericho Tpke/Braddock Av	Added at existing bus stop	Q1
6	Jamaica Av/239 St	Added at existing bus stop	
7	Jamaica Av/224 St	Added at existing bus stop	
8	Jamaica Av/Springfield Blvd	Added at existing bus stop	LIRR, Q27, Q88
9	Jamaica Av/215 St	Added at existing bus stop	Q82
10	Jamaica Av/212 Pl	Кеер	
11	Jamaica Av/Hollis Ct Blvd	Кеер	
	Jamaica Av/210 St	Removed to improve speed & reliability	
	Jamaica Av/208 St	Removed to improve speed & reliability	
12	Jamaica Av/Francis Lewis Blvd	Кеер	Q77
	Jamaica Av/204 St	Removed to improve speed & reliability	
	Jamaica Av/201St	Removed to improve speed & reliability	
13	Jamaica Av/198 St	Кеер	
	Jamaica Av/197 St	Removed to improve speed & reliability	
		I nemoved to improve speed a reliability	

WESTBOUND to Jamaica

On	Street/At Street	Proposal Note	Connections
	Jamaica Av/195 Pl	Removed to improve speed & reliability	
14	Jamaica Av/193 St	Кеер	
	Jamaica Av/191St	Removed to improve speed & reliability	
15	Jamaica Av/188 St	Кеер	Q2,Q3
	Jamaica Av/186 St	Removed to improve speed & reliability	
	Jamaica Av/184 Pl	Removed to improve speed & reliability	
16	Jamaica Av/183 St	Кеер	
	Jamaica Av/181 St	Removed to improve speed & reliability	
	179 Pl/Hillside Av	Removed due to new routing	
17	Jamaica Av/179 St	Кеер	
	Jamaica Av/176 St	Removed to improve speed & reliability	
18	Jamaica Av/173 St	Кеер	Q54,Q56
	Jamaica Av/171St	Removed to improve speed & reliability	
19	Jamaica Av/168 Pl	Кеер	Q2, Q3, Q6, Q8, Q9, Q17, Q30, Q31, Q36, Q41, Q54, Q56, Q75, Q76, Q77, Q82
20	Jamaica Av/165 St	Added at existing bus stop	Q4, Q5, Q6, Q8, Q17, Q20, Q30, Q31, Q41, Q42, Q44-SBS, Q75, Q83, Q84, Q85, Q86, Q87, Q89
	Jamaica Av/164 St	Removed to improve speed & reliability	
21	Jamaica Av/161St	Кеер	Q4, Q5, Q6, Q8, Q9, Q20, Q25, Q30, Q31, Q41, Q42, Q54, Q65, Q75, Q85, Q86, Q87, Q89, Q111, Q112, Q113, Q114, Q115
22	Jamaica Av/Parsons Blvd	Кеер	 Q2, Q4, Q5, Q6, Q8, Q9, Q20, Q24, Q25, Q30, Q31, Q42, Q44-SBS, Q54, Q56, Q65, Q75, Q83, Q84, Q85, Q86, Q87, Q89, Q111, Q112, Q113, Q114, Q115, Q110
	153 St/Jamaica Av	Removed to improve speed & reliability	
	153 St/89 Av	Removed to improve speed & reliability	
23	88 Av/Parsons Blvd	Кеер	6, Q1, Q25, Q43, Q65, Q83, Q111, Q113, Q114, Q115

RUSH

Q111 Jamaica – Rosedale

PROPOSED ROUTE SUMMARY

The Q111 will maintain its existing routing between Jamaica and Rosedale. The Q111 will have limited-stop Rush service on Guy R. Brewer Blvd. The new Q115 will make local stops along Guy R. Brewer Blvd. Current Q111 short trips between Jamaica and Farmers Blvd will be served by the Q115. Between the Q111, Q113, Q114, and Q115, the Guy R. Brewer Blvd corridor will have more service compared to today. Existing Peninsula Blvd trips will be maintained.

What's changed since the Proposed Final Plan?

No changes

EXISTING ROUTES

Q111

PROPOSED CONNECTIONS

Q1, Q3, Q4, Q5, Q6, Q8, Q9, Q24, Q25, Q30, Q31, Q41, Q42, Q43, Q51, Q56, Q65, Q75, Q77, Q83, Q84, Q85, Q86, Q87, Q89, Q110, Q112, Q113, Q114, Q115

AVERAGE STOP SPACING

Existing: 762 ft

Proposed: 1,112 ft

	Service Span	Overnight	Early Morning	AM Peak	Midday	PM Peak	Evening	Late Evening
WEEKDAY		12 am - 4 am	4 am - 6 am	6 am - 9 am	9 am - 3 pm	3 pm - 7 pm	7 pm - 9 pm	9 pm - 12 am
Existing	24 hours	30	12	4	6	4	8	13
Proposed	24 hours	30	15	6	12	7	12	20
SATURDAY								
Existing	24 hours	30	20	7	6	6	15	23
Proposed	24 hours	40	24	14	12	12	17	23
SUNDAY						-		
Existing	24 hours	30	24	14	6	6	13	20
Proposed	24 hours	48	30	15	12	13	15	23

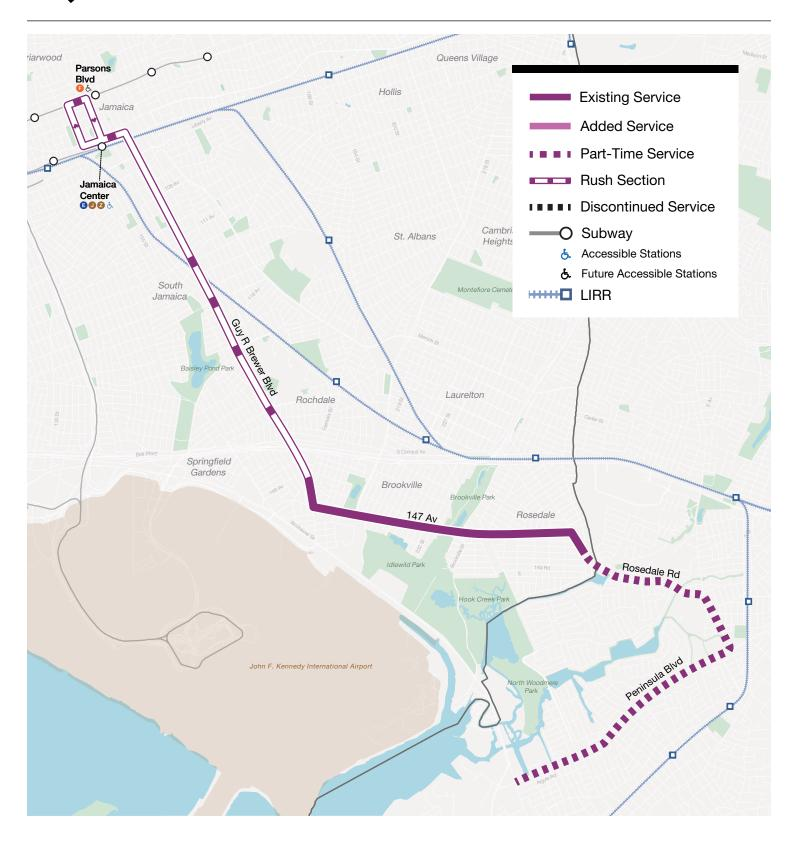
PROPOSED FREQUENCIES* AND HOURS OF OPERATION

*Frequencies indicate how often the bus arrives on average in the peak direction in minutes.

no change added service reduced service

RUSH

Q111 Jamaica – Rosedale



Q111 Jamaica – Rosedale

NORTHBOUND to Jamaica

On	Street/At Street	Proposal Note	Connections
1	Peninsula Blvd/Rockaway Tpke	Stop only served on one trip in the AM and one trip in the PM	Q114
2	Peninsula Blvd/Arlington Rd	Stop only served on one trip in the AM and one trip in the PM	
	Peninsula Blvd/Cedarhurst Av	Removed to improve speed & reliability	
3	Peninsula Blvd/Church Av	Stop only served on one trip in the AM and one trip in the PM	
4	Peninsula Blvd/Howard Av	Stop only served on one trip in the AM and one trip in the PM	
5	Peninsula Blvd/Longacre Av	Stop only served on one trip in the AM and one trip in the PM	
6	Peninsula Blvd/Woodmere Blvd	Stop only served on one trip in the AM and one trip in the PM	
7	Peninsula Blvd/Lafayette Dr	Stop only served on one trip in the AM and one trip in the PM	
8	Mill Rd/Peninsula Blvd	Stop only served on one trip in the AM and one trip in the PM	
9	Brookfield Rd/Fraser Pl	Stop only served on one trip in the AM and one trip in the PM	
10	Rosedale Rd/Hungry Harbor Rd	Stop only served on one trip in the AM and one trip in the PM	
11	Rosedale Rd/Longview Av	Stop only served on one trip in the AM and one trip in the PM	
12	Rosedale Rd/Park Ln	Stop only served on one trip in the AM and one trip in the PM	
13	Francis Lewis Blvd/147 Dr	Кеер	
14	147 Av/Francis Lewis Blvd	Кеер	QM63
	147 Av/258 St	Removed to improve speed & reliability	
15	147 Av/256 St	Кеер	
16	147 Av/253 St	Кеер	
17	147 Av/249 St	Кеер	Q85, Q86
18	147 Av/Huxley St	Кеер	Q85, Q86
	147 Av/Edgewood Av	Removed to improve speed & reliability	
19	147 Av/Brookville Blvd	Кеер	Q86
	147 Av/232 St	Removed to improve speed & reliability	
20	147 Av/230 Pl	Кеер	
	147 Av/228 St	Removed to improve speed & reliability	
21	147 Av/225 St	Кеер	
22	147 Av/Springfield Ln	Кеер	Q77
23	147 Av/184 St	Кеер	

NORTHBOUND to Jamaica

On	Street/At Street	Proposal Note	Connections
	147 Av/182 St	Removed to improve speed & reliability	
24	147 Av/Guy R Brewer Blvd	Кеер	Q113,Q114
	Guy R Brewer Blvd/146 Dr	Removed to provide nonstop "Rush" service	
25	Guy R Brewer Blvd/Farmers Blvd	Кеер	Q3, Q115
	Farmers Blvd/145 Dr	Removed due to new routing	
	Guy R Brewer Blvd/145 Rd	Removed to provide nonstop "Rush" service	
	Guy R Brewer Blvd/144 Av	Removed to provide nonstop "Rush" service	
	Guy R Brewer Blvd/140 Av	Removed to provide nonstop "Rush" service	
26	Guy R Brewer Blvd/137 Av	Кеер	
	Guy R Brewer Blvd/134 Av	Removed to provide nonstop "Rush" service	
	Guy R Brewer Blvd/132 Av	Removed to provide nonstop "Rush" service	
	Guy R Brewer Blvd/130 Av	Removed to provide nonstop "Rush" service	
27	Guy R Brewer Blvd/Baisley Blvd	Кеер	
	Guy R Brewer Blvd/120 Av	Removed to provide nonstop "Rush" service	
	Guy R Brewer Blvd/119 Av	Removed to provide nonstop "Rush" service	
28	Guy R Brewer Blvd/Foch Blvd	Кеер	
	Guy R Brewer Blvd/116 Av	Removed to provide nonstop "Rush" service	
	Guy R Brewer Blvd/115 Av	Removed to provide nonstop "Rush" service	
29	Guy R Brewer Blvd/Sayres Av	Кеер	Q51,QM63
	Guy R Brewer Blvd/Mathias Av	Removed to provide nonstop "Rush" service	
	Guy R Brewer Blvd/110 Rd	Removed to provide nonstop "Rush" service	
	Guy R Brewer Blvd/Brinkerhoff Av	Removed to provide nonstop "Rush" service	
	Guy R Brewer Blvd/109 Av	Removed to provide nonstop "Rush" service	
	Guy R Brewer Blvd/108 Av	Removed to provide nonstop "Rush" service	
	Guy R Brewer Blvd/107 Av	Removed to provide nonstop "Rush" service	
	Guy R Brewer Blvd/Tuskegee Airmen Way	Removed to provide nonstop "Rush" service	

NORTHBOUND to Jamaica

On	Street/At Street	Proposal Note	Connections
	Guy R Brewer Blvd/Liberty Av	Removed to provide nonstop "Rush" service	
	Guy R Brewer Blvd/Archer Av	Removed to provide nonstop "Rush" service	
30	Archer Av/160 St	Кеер	 Q, Q4, Q5, Q6, Q8, Q9, Q24, Q30, Q31, Q41, Q42, Q56, Q75, Q83, Q84, Q86, Q87, Q110
	153 St/Jamaica Av	Removed to provide nonstop "Rush" service	
	153 St/89 Av	Removed to provide nonstop "Rush" service	
	153 St/Hillside Av	Removed to provide nonstop "Rush" service	
31	Hillside Av/Parsons Blvd	Кеер	6, Q24, Q25, Q43, Q65, Q83, Q110, Q112

SOUTHBOUND to Rosedale

1	Parsons Blvd/88 Av	Кеер	 Q1, Q24, Q25, Q43, Q65, Q83, Q110, Q112, Q113, Q114, Q115
2	Archer Av/Parsons Blvd	Кеер	Contemporary Co
	Guy R Brewer Blvd/Archer Av	Removed to provide nonstop "Rush" service	
	Guy R Brewer Blvd/Tuskegee Airmen Wy	Removed to provide nonstop "Rush" service	
	Guy R Brewer Blvd/107 Av	Removed to provide nonstop "Rush" service	
	Guy R Brewer Blvd/108 Av	Removed to provide nonstop "Rush" service	
	Guy R Brewer Blvd/109 Av	Removed to provide nonstop "Rush" service	
	Guy R Brewer Blvd/Brinkerhoff Av	Removed to provide nonstop "Rush" service	
	Guy R Brewer Blvd/Claude Av	Removed to provide nonstop "Rush" service	
3	Guy R Brewer Blvd/Linden Blvd	Кеер	Q51, QM63
	Guy R Brewer Blvd/115 Av	Removed to provide nonstop "Rush" service	
	Guy R Brewer Blvd/116 Av	Removed to provide nonstop "Rush" service	
4	Guy R Brewer Blvd/Foch Blvd	Кеер	

Queens Bus Network Redesign

SOUTHBOUND to Rosedale

On	Street/At Street	Proposal Note	Connections
	Guy R Brewer Blvd/119 Av	Removed to provide nonstop "Rush" service	
	Guy R Brewer Blvd/120 Av	Removed to provide nonstop "Rush" service	
5	Guy R Brewer Blvd/Baisley Blvd	Кеер	QM21, QM65
	Guy R Brewer Blvd/130 Av	Removed to provide nonstop "Rush" service	
	Guy R Brewer Blvd/132 Av	Removed to provide nonstop "Rush" service	
	Guy R Brewer Blvd/134 Av	Removed to provide nonstop "Rush" service	
6	Guy R Brewer Blvd/137 Av	Кеер	QM21, QM65
	Guy R Brewer Blvd/140 Av	Removed to provide nonstop "Rush" service	
	Guy R Brewer Blvd/144 Av	Removed to provide nonstop "Rush" service	
	Guy R Brewer Blvd/145 Av	Removed to provide nonstop "Rush" service	
7	Guy R Brewer Blvd/Farmers Blvd	Кеер	Q3,Q115
	Guy R Brewer Blvd/146 Dr	Removed to provide nonstop "Rush" service	
8	147 Av/Guy R Brewer Blvd	Кеер	Q113, Q114
	147 Av/182 St	Removed to improve speed & reliability	
9	147 Av/184 St	New stop location	
10	147 Av/Springfield Ln	Кеер	Q77
11	147 Av/225 St	Кеер	
	147 Av/228 St	Removed to improve speed & reliability	
12	147 Av/230 St	Кеер	
	147 Av/231 St	Removed to improve speed & reliability	
	147 Av/235 St	Removed to improve speed & reliability	
13	147 Av/Brookville Blvd	Кеер	Q86
	147 Av/Edgewood St	Removed to improve speed & reliability	
14	147 Av/HuxleySt	Кеер	Q85, Q86
15	147 Av/249 St	Кеер	
16	147 Av/253 St	Кеер	
17	147 Av/256 St	Кеер	
	147 Av/258 St	Removed to improve speed & reliability	
18	147 Av/Francis Lewis Blvd	Кеер	
19	Francis Lewis Blvd/148 Av	Кеер	
20	Rosedale Rd/Park Ln	Stop only served on one trip in the AM and one trip in the PM	
21	Rosedale Rd/Longview Av	Stop only served on one trip in the AM and one trip in the PM	

SOUTHBOUND to Rosedale

On	Street/At Street	Proposal Note	Connections
22	Rosedale Rd/Hungry Harbor Rd	Stop only served on one trip in the AM and one trip in the PM	
23	Brookfield Rd/Holiday Ct	Stop only served on one trip in the AM and one trip in the PM	
24	Mill Rd/Peninsula Blvd	Stop only served on one trip in the AM and one trip in the PM	
25	Peninsula Blvd/Lafayette Dr	Stop only served on one trip in the AM and one trip in the PM	
26	Peninsula Blvd/Woodmere Blvd	Stop only served on one trip in the AM and one trip in the PM	
27	Peninsula Blvd/Longacre Av	Stop only served on one trip in the AM and one trip in the PM	
28	Peninsula Blvd/Howard Av	Stop only served on one trip in the AM and one trip in the PM	
29	Peninsula Blvd/Church Av	Stop only served on one trip in the AM and one trip in the PM	
	Peninsula Blvd/Cedarhurst Av	Removed to improve speed & reliability	
30	Peninsula Blvd/Arlington Pl	Stop only served on one trip in the AM and one trip in the PM	
31	Peninsula Blvd/Rockaway Tpke	Stop only served on one trip in the AM and one trip in the PM	Q114

Q112 Liberty Avenue Service between Jamaica and East New York

PROPOSED ROUTE SUMMARY

The Q112 will be extended west into East New York along Sutter and Pitkin Avs via the existing Q7 routing.

What's changed since the Proposed Final Plan?

Minor stop changes in response to public feedback



Revised routing approaching Jamaica

EXISTING ROUTES

Q7,Q112

PROPOSED CONNECTIONS

B13, Q1, Q4, Q5, Q6, Q7, Q8, Q9, Q10, Q11, Q20, Q24, Q25, Q30, Q31, Q37, Q40, Q41, Q42, Q43, Q44-SBS, Q51, Q52-SBS, Q53-SBS, Q54, Q56, Q60, Q65, Q75, Q80, Q83, Q84, Q85, Q86, Q87, Q89, Q110, Q111, Q113, Q114, Q115

AVERAGE STOP SPACING

Existing: 662 ft

Proposed: 1,165 ft

PROPOSED FREQUENCIES* AND HOURS OF OPERATION

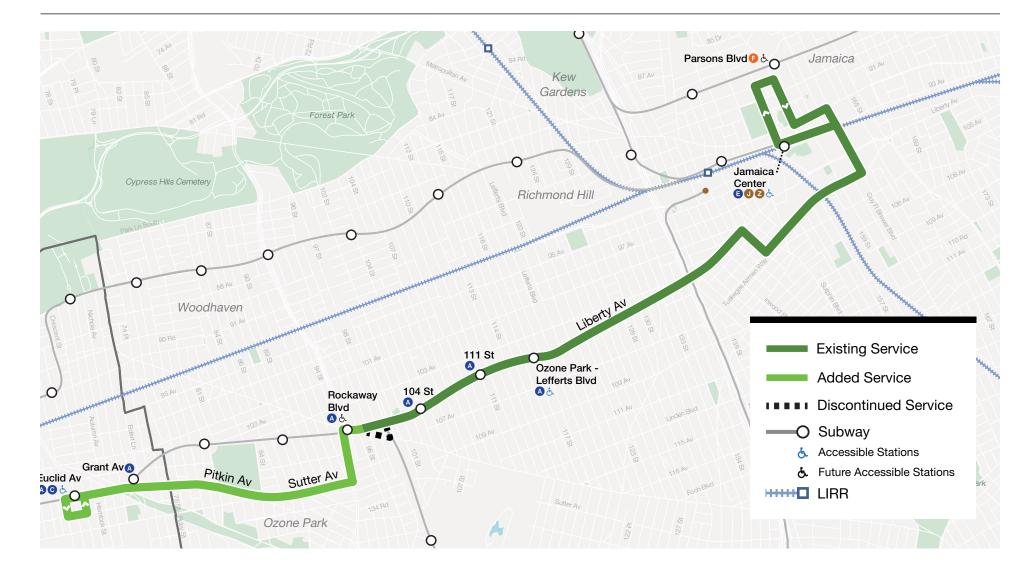
Service Span	Overnight	Early Morning	AM Peak	Midday	PM Peak	Evening	Late Evening
	12 am - 4 am	4 am - 6 am	6 am - 9 am	9 am - 3 pm	3 pm - 7 pm	7 pm - 9 pm	9 pm - 12 am
5:20 AM - 12:00 AM	-	30	8	14	10	24	30
5:20 AM - 12:00 AM	-	30	8	14	9	24	30
-							
5:20 AM - 12:00 AM	-	30	23	15	15	20	30
5:20 AM - 12:00 AM	-	30	23	15	15	20	30
7:00 AM - 10:30 PM	-	-	20	20	22	30	30
7:00 AM - 10:30 PM	-	-	20	20	22	30	30
	5:20 AM - 12:00 AM 5:20 AM - 12:00 AM 5:20 AM - 12:00 AM 5:20 AM - 12:00 AM 5:20 AM - 10:30 PM	12 am - 4 am 5:20 AM - 12:00 AM 7:00 AM - 10:30 PM	12 am - 4 am 4 am - 6 am 5:20 AM - 12:00 AM - 30 5:20 AM - 12:00 AM - -	12 am - 4 am 4 am - 6 am 6 am - 9 am 5:20 AM - 12:00 AM - 30 8 5:20 AM - 12:00 AM - 30 8 5:20 AM - 12:00 AM - 30 23 5:20 AM - 12:00 AM - 30 23 5:20 AM - 12:00 AM - 30 23 7:00 AM - 10:30 PM - - 20	12 am - 4 am 4 am - 6 am 6 am - 9 am 9 am - 3 pm 5:20 AM - 12:00 AM - 30 8 14 5:20 AM - 12:00 AM - 30 8 14 5:20 AM - 12:00 AM - 30 23 15 5:20 AM - 12:00 AM - 30 23 15 5:20 AM - 12:00 AM - 30 23 15 7:00 AM - 10:30 PM - - 20 20	12 am - 4 am 4 am - 6 am 6 am - 9 am 9 am - 3 pm 3 pm - 7 pm 5:20 AM - 12:00 AM - 30 8 14 10 5:20 AM - 12:00 AM - 30 8 14 9 5:20 AM - 12:00 AM - 30 23 15 15 5:20 AM - 12:00 AM - 30 23 15 15 5:20 AM - 12:00 AM - 30 23 15 15 7:00 AM - 10:30 PM - - 20 20 22	12 am - 4 am 4 am - 6 am 6 am - 9 am 9 am - 3 pm 3 pm - 7 pm 7 pm - 9 pm 5:20 AM - 12:00 AM - 30 8 14 10 24 5:20 AM - 12:00 AM - 30 8 14 9 24 5:20 AM - 12:00 AM - 30 23 15 15 20 5:20 AM - 12:00 AM - 30 23 15 15 20 5:20 AM - 12:00 AM - 30 23 15 15 20 5:20 AM - 12:00 AM - 30 23 15 15 20 7:00 AM - 10:30 PM - - 20 20 22 30

*Frequencies indicate how often the bus arrives on average in the peak direction in minutes.

no change added service reduced service



Q112 Liberty Avenue Service between Jamaica and East New York



Q112 Liberty Avenue

EASTBOUND to Jamaica

On	Street/At Street	Proposal Note	Connections
1	Pitkin Av/Euclid Av	Added at existing bus stop	A C , B13
2	Pitkin Av/Autumn Av	Added at existing bus stop	B13
3	Pitkin Av/Eldert Ln	Added at existing bus stop	٨
4	Pitkin Av/78 St	Added at existing bus stop	
5	Pitkin Av/83 St	Added at existing bus stop	
6	Sutter Av/85 St	Added at existing bus stop	
7	Sutter Av/89 St	Added at existing bus stop	
8	Sutter Av/Cross Bay Blvd	Added at existing bus stop	Q11, Q41
9	Liberty Av/95 St	Added at existing bus stop	(A), Q7, Q11, Q51, Q52-SBS, Q53-SBS, QM15
	Rockaway Blvd/Liberty Av	Removed due to new routing	
10	Liberty Av/102 St	Кеер	(A), Q7, Q41
	Liberty Av/104 St	Removed to improve speed and reliability	
11	Liberty Av/106 St	Кеер	
	Liberty Av/108 St	Removed to improve speed & reliability	
	Liberty Av/110 St	Removed due to new routing	
12	Liberty Av/111St	Кеер	(A),Q37
	Liberty Av/113 St	Removed to improve speed & reliability	
13	Liberty Av/115 St	New stop location	
	Liberty Av/116 St	Removed to improve speed & reliability	
14	Liberty Av/Lefferts Blvd	Кеер	(A), Q10, Q80, QM18
	Liberty Av/121 St	Removed to improve speed & reliability	
15	Liberty Av/123 St	Кеер	
	Liberty Av/126 St	Removed to improve speed & reliability	
16	Liberty Av/128 St	Кеер	
	Liberty Av/130 St	Removed to improve speed & reliability	
17	Liberty Av/132 St	Кеер	
	Liberty Av/134 St	Removed to improve speed & reliability	
18	Liberty Av/Van Wyck Expwy	Кеер	QM64
19	Liberty Av/Remington St	Кеер	Q9
	Liberty Av/Inwood St	Removed to improve speed & reliability	
20	Liberty Av/Liverpool St	Кеер	Q6, Q8, Q9, Q40, Q41, Q60
	Waltham St/105 Av	Removed to improve speed & reliability	
	Waltham St/Tuskegee Airmen Way	Removed to improve speed & reliability	
21	Tuskegee Airmen Way/Sutphin Blvd	Кеер	Q6, Q41, Q60
	Tuskegee Airmen Way/153 St	Removed to improve speed & reliability	
22	Tuskegee Airmen Way/155 St	Кеер	
	Tuskegee Airmen Way/157 St	Removed to improve speed & reliability	

EASTBOUND to Jamaica

On	Street/At Street	Proposal Note	Connections
23	Tuskegee Airmen Way/160 St	Кеер	Q115
	Guy R Brewer Blvd/Tuskegee Airmen Way	Removed to improve speed & reliability	
24	Guy R Brewer Blvd/Liberty Av	Кеер	
25	Guy R Brewer Blvd/Archer Av	Кеер	Q4, Q5, Q6, Q8, Q9, Q20, Q30, Q31, Q42, Q56, Q75, Q83, Q84, Q85, Q86, Q87, Q89, Q110
26	Archer Av/160 St	Кеер	 Q, Q4, Q5, Q6, Q8, Q9, Q24, Q30, Q31, Q41, Q42, Q56, Q75, Q83, Q84, Q86, Q87, Q110
27	153 St/Jamaica Av	Кеер	 Q, Q5, Q6, Q8, Q9, Q20, Q25, Q30, Q31, Q41, Q42, Q44- SBS, Q54, Q56, Q65, Q75, Q83, Q84, Q85, Q86, Q87, Q89, Q110
	153 St/89 Av	Removed to improve speed & reliability	
28	88 Av/Parsons Blvd	Кеер	[3, Q1, Q25, Q43, Q65, Q83, Q111, Q113, Q114, Q115

WESTBOUND to East New York

1	Parsons Blvd/89 Av	Кеер	Q1, Q24, Q25, Q43, Q65, Q83, Q110, Q111, Q113, Q114, Q115
2	Jamaica Av/160 St	Кеер	 Q, Q4, Q5, Q6, Q8, Q9, Q20, Q25, Q30, Q31, Q41, Q42, Q54, Q56, Q65, Q75, Q85, Q86, Q87, Q89, Q111, Q113, Q114, Q115
3	Guy R Brewer Blvd/Archer Av	Кеер	Q6, Q8, Q9, Q20, Q30, Q31, Q42, Q56, Q75, Q83, Q110, Q113, Q114
	Guy R Brewer Blvd/Liberty Av	Removed to improve speed & reliability	
4	Tuskegee Airmen Way/Guy R Brewer Blvd	Кеер	Q115
5	Tuskegee Airmen Way/159 St	Кеер	
	Tuskegee Airmen Way/156 St	Removed to improve speed & reliability	
6	Tuskegee Airmen Way/154 St	Кеер	
	Tuskegee Airmen Way/150 St	Removed to improve speed & reliability	
7	Tuskegee Airmen Way/Sutphin Blvd	Кеер	Q6, Q40, Q41, Q60
	Waltham St/106 Av	Removed to improve speed & reliability	
8	Waltham St/Liberty Av	Кеер	Q6, Q8, Q9, Q40, Q41, Q60
	Liberty Av/Allendale St	Removed to improve speed & reliability	
9	Liberty Av/Remington St	Кеер	Q9
10	Liberty Av/134 St	Кеер	Q9

WESTBOUND to East New York

On	Street/At Street	Proposal Note	Connections
	Liberty Av/132 St	Removed to improve speed & reliability	
11	Liberty Av/130 St	Кеер	
12	Liberty Av/127 St	Кеер	
	Liberty Av/125 St	Removed to improve speed & reliability	
13	Liberty Av/124 St	Кеер	
	Liberty Av/121St	Removed to improve speed & reliability	
14	Liberty Av/118 St	Кеер	(A), Q10, Q80, QM18
	Liberty Av/117 St	Removed to improve speed & reliability	
15	Liberty Av/115 St	Кеер	
	Liberty Av/113 St	Removed to improve speed & reliability	
16	Liberty Av/111St	Кеер	(A), Q37
	Liberty Av/109 St	Removed to improve speed & reliability	
17	Liberty Av/107 St	Кеер	
	Liberty Av/105 St	Removed to improve speed & reliability	
18	Liberty Av/103 St	Кеер	(A), Q7, Q41
	Liberty Av/101St	Removed to improve speed & reliability	
19	Liberty Av/98St	Newstoplocation	(A), Q7, Q41, Q51
	Rockaway Blvd/Liberty Av	Removed due to new routing	
20	Cross Bay Blvd/Liberty Av	Added at existing bus stop	(A), Q7, Q11, Q51, Q52-SBS, Q53-SBS, QM15
21	Sutter Av/93 St	Added at existing bus stop	Q11,Q41
22	Sutter Av/88 St	Added at existing bus stop	
23	Pitkin Av/84 St	Added at existing bus stop	
24	Pitkin Av/79St	Added at existing bus stop	
25	Pitkin Av/76 St	Added at existing bus stop	
26	Pitkin Av/Grant Av	Added at existing bus stop	(A),Q8
27	Pitkin Av/Autumn Av	Added at existing bus stop	B13
28	Pitkin Av/Euclid Av	Added at existing bus stop	A C , B13, Q8

LIMITED

Q113 Jamaica – Far Rockaway

PROPOSED ROUTE SUMMARY

The Q113 will maintain its existing routing except for a minor change near Jamaica to reduce turns.

What's changed since the Proposed Final Plan?



Route restored with adjusted Jamaica routing

EXISTING ROUTES

Q113

PROPOSED CONNECTIONS

Q1, Q3, Q4, Q5, Q6, Q8, Q9, Q20, Q22, Q24, Q25, Q30, Q31, Q41, Q42, Q43, Q51, Q54, Q56, Q65, Q75, Q77, Q83, Q84, Q85, Q86, Q87, Q89, Q110, Q111, Q112, Q114, Q115

AVERAGE STOP SPACING

Existing: 2,023 ft

Proposed: 2,180 ft

PROPOSED FREQUENCIES* AND HOURS OF OPERATION

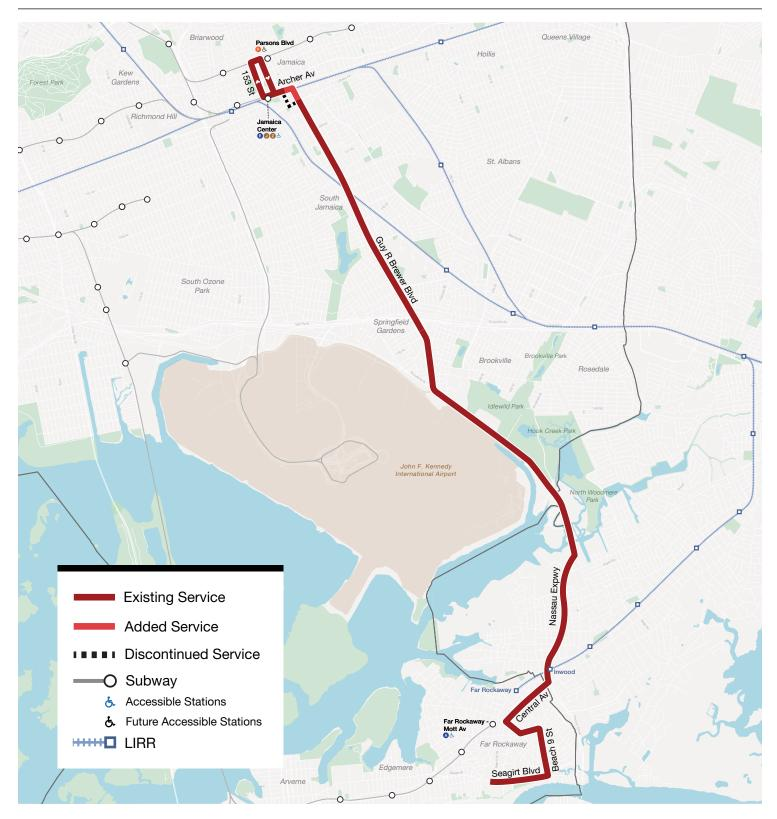
	Service Span	Overnight	Early Morning	AM Peak	Midday	PM Peak	Evening	Late Evening
WEEKDAY		12 am - 4 am	4 am - 6 am	6 am - 9 am	9 am - 3 pm	3 pm - 7 pm	7 pm - 9 pm	9 pm - 12 am
Existing	5:40 AM - 9:25 PM	-	60	18	24	13	24	30
Proposed	5:40 AM - 9:25 PM	-	60	18	24	13	24	30
SATURDAY						-	-	
Existing	6:20 AM - 9:10 PM	-	-	23	20	20	20	60
Proposed	6:20 AM - 9:10 PM	-	-	23	20	20	20	60
SUNDAY								
Existing	9:20 AM - 6:10 PM	-	-	-	24	30	-	-
Proposed	9:20 AM - 6:10 PM	-	-	-	24	30	-	-

*Frequencies indicate how often the bus arrives on average in the peak direction in minutes.

no change added service reduced service

LIMITED

Q113 Jamaica – Far Rockaway



Q113 Jamaica – Far Rockaway

NORTHBOUND to Jamaica

On	Street/At Street	Proposal Note	Connections
1	Seagirt Blvd/Crest Rd	Кеер	
2	Seagirt Blvd/Beach 17 St	Кеер	Q22,QM17
3	Beach9St/SeagirtBlvd	Keep	Q114
4	Cornaga Av/Rose St	Кеер	
5	Cornaga Av/Mott Av	Keep	
6	Mott Av/Central Av	Keep	Q22, QM17
7	Central Av/Virginia St	Keep	
8	Rockaway Tpke/Reyem Dr	Keep	
9	Rockaway Tpke/5 Towns Shopping Center	Кеер	
10	Rockaway Tpke/Brookville Blvd	Keep	
11	Guy R Brewer Blvd/147 Av	Keep	Q77,Q111
12	Guy R Brewer Blvd/Farmers Blvd	Keep	Q3,Q115
13	Guy R Brewer Blvd/137 Av	Keep	
14	Guy R Brewer Blvd/Baisley Blvd	Keep	
15	Guy R Brewer Blvd/Foch Blvd	Кеер	
	Guy R Brewer Blvd/115 Av	Removed to improve speed & reliability	
16	Guy R Brewer Blvd/Sayres Av	Added at existing bus stop	Q51, QM63
17	Guy R Brewer Blvd/109 Av	Keep	
18	Archer Av/160 St	Кеер	 Q24, Q4, Q5, Q6, Q8, Q9, Q24, Q30, Q31, Q41, Q42, Q56, Q75, Q83, Q84, Q86, Q87, Q110
	153 St/89 Av	Removed to improve speed & reliability	
19	Hillside Av/Parsons Blvd	Кеер	(3 , Q24, Q25, Q43, Q65, Q83, Q110, Q112

SOUTHBOUND to Far Rockaway

1	Parsons Blvd/88 Av	Кеер	(2), Q1, Q24, Q25, Q43, Q65, Q83, Q110, Q111, Q112
2	Archer Av/160 St	Кеер	Q4, Q5, Q6, Q8, Q9, Q20, Q25, Q30, Q31, Q41, Q54, Q56, Q65, Q75, Q85, Q86, Q87, Q89, Q110, Q111, Q112, Q115
3	Guy R Brewer Blvd/109 Av	Кеер	
4	Guy R Brewer Blvd/Linden Blvd	Кеер	Q51, QM63
5	Guy R Brewer Blvd/Foch Blvd	Кеер	
6	Guy R Brewer Blvd/Baisley Blvd	Кеер	QM21, QM65
7	Guy R Brewer Blvd/137 Av	Кеер	QM21, QM65
8	Guy R Brewer Blvd/Farmers Blvd	Кеер	Q3, Q115

SOUTHBOUND to Far Rockaway

On	Street/At Street	Proposal Note	Connections
9	Guy R Brewer Blvd/147 Av	Кеер	Q77,Q111
10	Rockaway Blvd/Brookville Blvd	Кеер	
11	Rockaway Tpke/Meyer Av	Кеер	
12	Rockaway Tpke/Reyem Dr	Кеер	
13	Central Av/Virginia St	Кеер	
14	Mott Av/Beach 20 St	Кеер	Q22, QM17
15	Cornaga Av/Mott Av	Кеер	
16	Beach9St/CornagaAv	Кеер	
17	Beach9St/SeagirtBlvd	Кеер	
18	Seagirt Blvd/Beach 17 St	Кеер	Q22, QM17
19	Seagirt Blvd/Beach 20	Кеер	Q22,QM17

RUSH

Q114

Jamaica – Inwood – Far Rockaway

PROPOSED ROUTE SUMMARY

The Q114 will maintain its existing routing except for a minor change near Jamaica to reduce turns.

What's changed since the Proposed Final Plan?



Minor stop changes in response to public feedback

Restored existing frequencies

EXISTING ROUTES

Q114

PROPOSED CONNECTIONS

Q1, Q3, Q4, Q5, Q6, Q8, Q9, Q20, Q22, Q24, Q25, Q30, Q31, Q41, Q42, Q43, Q51, Q54, Q56, Q65, Q75, Q77, Q83, Q84, Q85, Q86, Q87, Q89, Q110, Q111, Q112, Q113, Q115

AVERAGE STOP SPACING

Existing: 1,359 ft

Proposed: 1,355 ft

PROPOSED FREQUENCIES* AND HOURS OF OPERATION

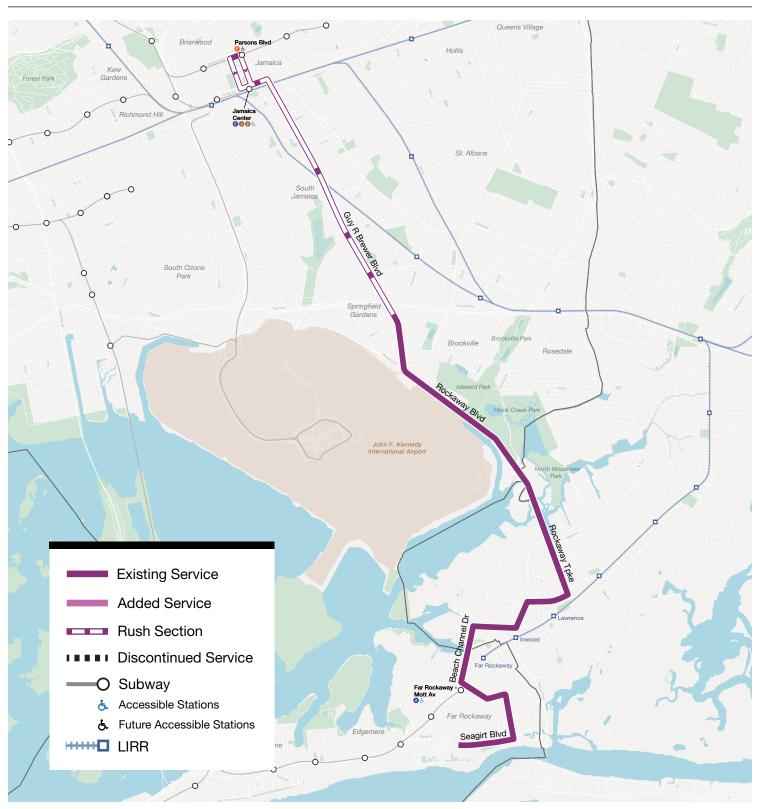
	Service Span	Overnight	Early Morning	AM Peak	Midday	PM Peak	Evening	Late Evening
WEEKDAY		12 am - 4 am	4 am - 6 am	6 am - 9 am	9 am - 3 pm	3 pm - 7 pm	7 pm - 9 pm	9 pm - 12 am
Existing	24 hours	48	24	20	23	13	24	18
Proposed	24 hours	30	20	20	23	13	24	18
SATURDAY								
Existing	24 hours	48	40	20	20	20	20	23
Proposed	24 hours	48	40	20	20	20	20	23
SUNDAY								
Existing	24 hours	48	40	23	23	22	20	23
Proposed	24 hours	48	40	23	23	22	20	23

*Frequencies indicate how often the bus arrives on average in the peak direction in minutes.

RUSH

Q114

Jamaica – Inwood – Far Rockaway



Queens Bus Network Redesign

Q114 Jamaica – Inwood – Far Rockaway

NORTHBOUND to Jamaica

On	Street/At Street	Proposal Note	Connections
1	Seagirt Blvd/Crest Rd	Кеер	
2	Seagirt Blvd/Beach 19 St	Кеер	Q22,Q113,QM17
3	Seagirt Blvd/Beach 17 St	Кеер	Q22,QM17
4	Seagirt Av/Beach9St	Кеер	Q113
	Beach9St/SeagirtBlvd	Removed to improve speed & reliability	
5	Beach9St/JarvisCt	Кеер	Q113
	Beach9St/LanettAv	Removed to improve speed & reliability	
6	Beach9St/HicksvilleRd	New stop location	
	Beach9St/CaffreyAv	Removed to improve speed & reliability	
7	Cornaga Av/Rose St	Кеер	
	Cornaga Av/Neilson St	Removed to improve speed & reliability	
8	Cornaga Av/Mott Av	Кеер	
9	Mott Av/Central Av	Кеер	Q22,QM17
10	Mott Av/Redfern Av	Кеер	(A), Q22, Q113, QM17
11	Beach Channel Dr/Nameoke St	Кеер	Q22
12	Beach Channel Dr/Hassock St	Кеер	Q22
	Sheridan Blvd/Carvel Pl	Removed to improve speed & reliability	
13	Bayview Av/Sheridan Blvd	Кеер	
	Bayview Av/St. George Pl	Removed to improve speed & reliability	
	Bayview Av/Monroe St	Removed to improve speed & reliability	
14	Bayview Av/Doughty Blvd	Кеер	
15	Mott Av/Lawrence Av	Кеер	
	Mott Av/Allen St	Removed to improve speed & reliability	
16	Mott Av/Rockaway Tpke	Кеер	
	Rockaway Tpke/Pacific Av	Removed to improve speed & reliability	
	Rockaway Tpke/Livingston Pl	Removed to improve speed & reliability	
17	Rockaway Tpke/West Broadway	Кеер	
	Rockaway Tpke/Rugby Rd	Removed to improve speed & reliability	
18	Rockaway Tpke/Peninsula Blvd	Кеер	Q111
19	Rockaway Tpke/Reyem Dr	Кеер	
20	Rockaway Blvd/5 Towns Shopping Center	Кеер	
21	Rockaway Blvd/Brookville Blvd	Кеер	
22	Guy R Brewer Blvd/147 Av	Кеер	Q77, Q111
23	Guy R Brewer Blvd/Farmers Blvd	Кеер	Q3,Q115
24	Guy R Brewer Blvd/137 Av	Кеер	
25	Guy R Brewer Blvd/Baisley Blvd	Кеер	

NORTHBOUND to Jamaica

On	Street/At Street	Proposal Note	Connections
	Guy R Brewer Blvd/Foch Blvd	Removed to provide nonstop "Rush" service	
26	Guy R Brewer Blvd/Sayres Av	Added at existing bus stop	Q51, QM63
	Guy R Brewer Blvd/115 Av	Removed to provide nonstop "Rush" service	
	Guy R Brewer Blvd/109 Av	Removed to provide nonstop "Rush" service	
27	Archer Av/160 St	Кеер	 Q, Q4, Q5, Q6, Q8, Q9, Q24, Q30, Q31, Q41, Q42, Q56, Q75, Q83, Q84, Q86, Q87, Q110
28	Hillside Av/Parsons Blvd	Кеер	(;), Q24, Q25, Q43, Q65, Q83, Q110, Q112

SOUTHBOUND to Far Rockaway

1	Parsons Blvd/88 Av	Кеер	(; , Q1, Q24, Q25, Q43, Q65, Q83, Q110, Q111, Q112
2	Archer Av/160 St	Кеер	Q4, Q5, Q6, Q8, Q9, Q20, Q25, Q30, Q31, Q41, Q54, Q56, Q65, Q75, Q85, Q86, Q87, Q89, Q110, Q111, Q112, Q115
	Guy R Brewer Blvd/109 Av	Removed to provide nonstop "Rush" service	
3	Guy R Brewer Blvd/Linden Blvd	Кеер	Q51, QM63
	Guy R Brewer Blvd/Foch Blvd	Removed to provide nonstop "Rush" service	
4	Guy R Brewer Blvd/Baisley Blvd	Кеер	QM21,QM65
5	Guy R Brewer Blvd/137 Av	Кеер	QM21,QM65
6	Guy R Brewer Blvd/Farmers Blvd	Кеер	Q3, Q115
7	Guy R Brewer Blvd/147 Av	Кеер	Q77,Q111
8	Rockaway Blvd/Brookville Blvd	Кеер	
9	Rockaway Blvd/Meyer Av	Кеер	
10	Rockaway Tpke/Reyem Dr	Кеер	
11	Rockaway Tpke/Peninsula Blvd	Кеер	Q111
	Rockaway Tpke/Buena Vista Av	Removed to improve speed & reliability	
12	Rockaway Tpke/Burnside Av	Кеер	
	Rockaway Tpke/Pearl St	Removed to improve speed & reliability	
	Rockaway Tpke/Pacific Av	Removed to improve speed & reliability	
13	Mott Av/Rockaway Tpke	Кеер	
	Mott Av/Bernard St	Removed to improve speed & reliability	
14	Mott Av/Lawrence Av	Кеер	
15	Bayview Av/Doughty Blvd	Кеер	
	Bayview Av/Jeanette Av	Removed to improve speed & reliability	

SOUTHBOUND to Far Rockaway

On	Street/At Street	Proposal Note	Connections
16	Sheridan Blvd/Bayview Av	Кеер	
	Sheridan Blvd/Carvel Pl	Removed to improve speed & reliability	
17	Beach Channel Dr/Horton Av	Кеер	Q22
18	Beach Channel Dr/Nameoke Av	Кеер	
19	Mott Av/Beach 22 St	Кеер	(A), Q113, QM17
20	Mott Av/Beach 20 St	Кеер	Q22,QM17
21	Cornaga Av/Mott Av	Кеер	
22	Beach9St/CornagaAv	Кеер	
23	Beach9St/CaffreyAv	Кеер	Q113
24	Beach9St/MeehanAv	Кеер	Q113
25	Beach9St/SeagirtBlvd	Кеер	
26	Seagirt Blvd/Beach 14 St	Кеер	
27	Seagirt Blvd/Beach 17 St	Кеер	Q22,QM17
28	Seagirt Blvd/Beach 20 St	Кеер	Q22,QM17

LOCAL

Q115

Guy R. Brewer Boulevard

Service between Jamaica and Springfield Gardens

PROPOSED ROUTE SUMMARY

The new Q115 will provide all-day frequent service along the Guy R. Brewer Blvd corridor between Jamaica and Springfield Gardens. The route will replicate existing Q111 Farmers Blvd short trips.

What's changed since the Proposed Final Plan?

Minor stop revisions

Changed route type from Limited to Local due to stop spacing

EXISTING ROUTES

Q111

PROPOSED CONNECTIONS

Q1, Q3, Q4, Q5, Q6, Q8, Q9, Q20, Q24, Q25, Q30, Q31, Q41, Q42, Q43, Q44-SBS, Q51, Q54, Q56, Q65, Q75, Q83, Q84, Q85, Q86, Q87, Q89, Q110, Q111, Q112, Q113, Q114

AVERAGE STOP SPACING

Existing: N/A

Proposed: 1,095 ft

PROPOSED FREQUENCIES* AND HOURS OF OPERATION

	Service Span	Overnight	Early Morning	AM Peak	Midday	PM Peak	Evening	Late Evening
WEEKDAY		12 am - 4 am	4 am - 6 am	6 am - 9 am	9 am - 3 pm	3 pm - 7 pm	7 pm - 9 pm	9 pm - 12 am
Existing	-	-	-	-	-	-	-	-
Proposed	24 hours	60	20	8	10	9	10	26
SATURDAY								
Existing	-	-	-	-	-	-	-	-
Proposed	24 hours	48	24	14	12	12	17	30
SUNDAY								
Existing	-	-	-	-	-	-	-	-
Proposed	24 hours	48	24	16	12	12	17	26

*Frequencies indicate how often the bus arrives on average in the peak direction in minutes.

LOCAL

Q115

Guy R. Brewer Boulevard

Service between Jamaica and Springfield Gardens



Q115 Guy R. Brewer Boulevard

NORTHBOUND to Jamaica

On	Street/At Street	Proposal Note	Connections
1	Farmers Blvd/145 Dr	Added at existing bus stop	Q111, Q113, Q114
2	Guy R Brewer Blvd/Meadow Rd	Added at existing bus stop	
3	Guy R Brewer Blvd/144 Av	Added at existing bus stop	
4	Guy R Brewer Blvd/137 Av	Added at existing bus stop	
5	Guy R Brewer Blvd/132 Av	Added at existing bus stop	QM65
6	Guy R Brewer Blvd/130 Av	Added at existing bus stop	Q111, Q113, Q114
7	Guy R Brewer Blvd/Baisley Blvd	Added at existing bus stop	
8	Guy R Brewer Blvd/120 Av	Added at existing bus stop	
9	Guy R Brewer Blvd/Foch Blvd	Added at existing bus stop	
10	Guy R Brewer Blvd/116 Av	Added at existing bus stop	
11	Guy R Brewer Blvd/Sayres Av	Added at existing bus stop	Q51, QM63
12	Guy R Brewer Blvd/Mathias Av	Added at existing bus stop	Q111, Q113, Q114
13	Guy R Brewer Blvd/Brinkerhoff Av	Added at existing bus stop	Q113
14	Guy R Brewer Blvd/109 Av	Added at existing bus stop	
15	Guy R Brewer Blvd/107 Av	Added at existing bus stop	Q112
16	Guy R Brewer Blvd/Liberty Av	Added at existing bus stop	
17	Guy R Brewer Blvd/Archer Av	Added at existing bus stop	Q4, Q5, Q6, Q8, Q9, Q20, Q30, Q31, Q42, Q56, Q75, Q83, Q84, Q85, Q86, Q87, Q89, Q110
18	Archer Av/160 St	Added at existing bus stop	Control Con
19	153 St/Jamaica Av	Added at existing bus stop	Control Con
20	Hillside Av/Parsons Blvd	Added at existing bus stop	(], Q24, Q25, Q43, Q65, Q83, Q110, Q112

SOUTHBOUND to Springfield Gardens

1	Parsons Blvd/88 Av	Added at existing bus stop	(3 , Q1, Q24, Q25, Q43, Q65, Q83, Q110, Q111, Q112
2	Archer Av/Parsons Blvd	Added at existing bus stop	Contemporary Co
3	Guy R Brewer Blvd/Archer Av	Added at existing bus stop	Q6, Q8, Q9, Q20, Q30, Q31, Q42, Q56, Q75, Q83, Q110, Q113, Q114

SOUTHBOUND to Springfield Gardens

On	Street/At Street	Proposal Note	Connections
4	Guy R Brewer Blvd/Tuskegee Airmen Way	Added at existing bus stop	Q112
5	Guy R Brewer Blvd/107 Av	Added at existing bus stop	
6	Guy R Brewer Blvd/109 Av	Added at existing bus stop	
7	Guy R Brewer Blvd/Brinkerhoff Av	Added at existing bus stop	Q113
8	Guy R Brewer Blvd/Claude Av	Added at existing bus stop	Q111, Q113, Q114
9	Guy R Brewer Blvd/Linden Blvd	Added at existing bus stop	Q51, QM63
10	Guy R Brewer Blvd/116 Av	Added at existing bus stop	Q111, Q113, QM21, QM65
11	Guy R Brewer Blvd/Foch Blvd	Added at existing bus stop	
12	Guy R Brewer Blvd/120 Av	Added at existing bus stop	Q111,Q113,Q114
13	Guy R Brewer Blvd/Baisley Blvd	Added at existing bus stop	QM21, QM65
14	Guy R Brewer Blvd/130 Av	Added at existing bus stop	Q111, Q113, Q114, QM21, QM65
15	Guy R Brewer Blvd/132 Av	Added at existing bus stop	
16	Guy R Brewer Blvd/137 Av	Added at existing bus stop	QM21, QM65
17	Guy R Brewer Blvd/144 Av	Added at existing bus stop	
18	Guy R Brewer Blvd/145 Dr	Added at existing bus stop	Q3, Q111, Q113, Q114



B57 Maspeth – Red Hook

PROPOSED ROUTE SUMMARY

The B57 will maintain its existing routing between Maspeth and Red Hook.

What's changed since the Proposed Final Plan?

- Restored existing routing in Brooklyn and Queens; changed route type to Local to match existing Brooklyn route type
- All B57 changes in Brooklyn and routing changes in Queens will be part of the Brooklyn Bus Network Redesign

EXISTING ROUTES

B57

PROPOSED CONNECTIONS

B15, B25, B26, B38, B41, B43, B44, B44-SBS, B45, B46, B47, B48, B52, B54, B60, B61, B62, B63, B65, B67, B69, B103, Q39, Q54, Q58, Q59, Q98

AVERAGE STOP SPACING

Existing: 807 ft

Proposed: 913 ft

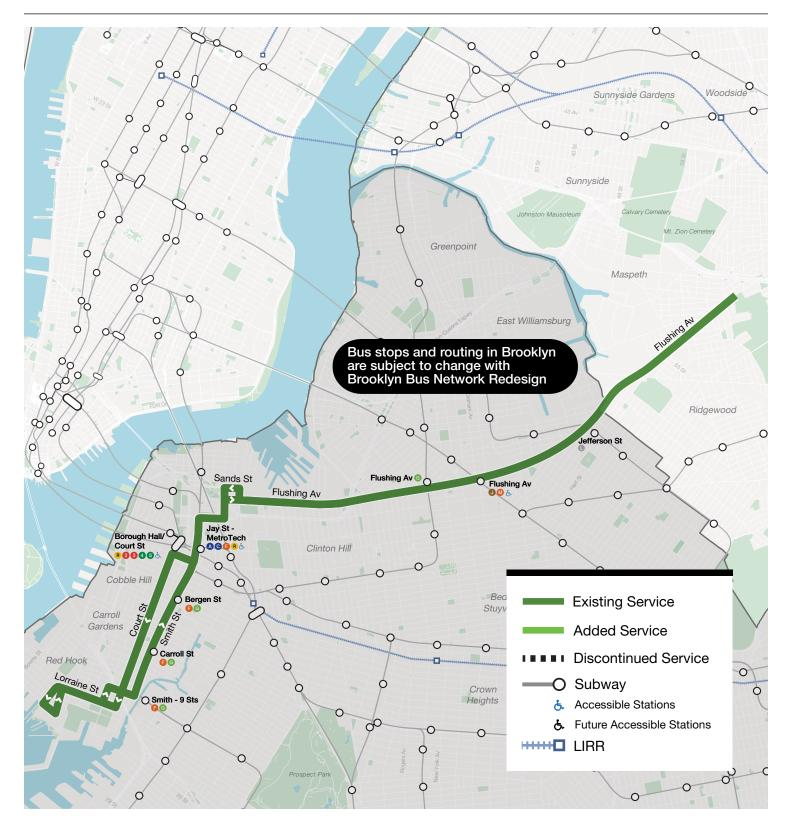
PROPOSED FREQUENCIES* AND HOURS OF OPERATION

	Service Span	Overnight	Early Morning	AM Peak	Midday	PM Peak	Evening	Late Evening
WEEKDAY		12 am - 4 am	4 am - 6 am	6 am - 9 am	9 am - 3 pm	3 pm - 7 pm	7 pm - 9 pm	9 pm - 12 am
Existing	4:00 AM - 1:00 AM	-	17	13	16	16	24	30
Proposed	4:05 AM - 1:00 AM	-	17	13	16	16	24	30
SATURDAY								
Existing	4:30 AM - 1:00 AM	-	30	18	20	16	15	18
Proposed	4:30 AM - 12:50 AM	-	30	18	20	16	15	18
SUNDAY								
Existing	4:30 AM - 1:00 AM	-	40	23	20	20	30	30
Proposed	4:30 AM - 1:00 AM	-	40	23	20	20	30	30

*Frequencies indicate how often the bus arrives on average in the peak direction in minutes.



B57 Maspeth – Red Hook



B57 Maspeth – Red Hook

EASTBOUND to Maspeth

On	Street/At Street	Proposal Note	Connections
1	Beard St/Otsego St	Кеер	
2	OtsegoSt/LorraineSt	Кеер	
3	Lorraine St/Columbia St	Кеер	
4	LorraineSt/HicksSt	Кеер	B61
5	Lorraine St/Henry St	Кеер	
6	Clinton St/Lorraine St	Кеер	B61
7	Mill St/Clinton St	Кеер	B61
8	SmithSt/9St	Кеер	() , B61
9	SmithSt/5St	Кеер	
10	SmithSt/2St	Кеер	B G
11	Smith St/Union St	Кеер	6 G
12	Smith St/Douglass St	Кеер	
13	Smith St/Warren St	Кеер	() , B65
14	Smith St/Bergen St	Кеер	(B) (B), B63
15	Smith St/Atlantic Av	Кеер	B41, B45, B62, B63, B67, B103
16	Jay St/Fulton St	Кеер	A C F R, B25, B26, B38, B41, B45, B52, B54, B61, B65, B67, B103
17	Tillary St/Jay St	Кеер	B26, B52, B67
18	Gold St/Tillary St	Кеер	B69
19	Nassau St/Gold St	Кеер	B62, B67
20	Flushing Av/Navy St	Кеер	B62,B67
21	Flushing Av/North Portland Av	Кеер	B62
22	Flushing Av/Cumberland St	Кеер	B62
23	Flushing Av/Vanderbilt Av	Кеер	B62, B67
24	Flushing Av/Washington Av	Кеер	B62
25	Flushing Av/Ryerson St	Кеер	B62
26	Flushing Av/Steuben St	Кеер	B48,B62
27	Flushing Av/Classon Av	Кеер	B48,B62
28	Flushing Av/Franklin Av	Кеер	B44, B44-SBS, B48
29	Flushing Av/Bedford Av	Кеер	B44, B44-SBS, B48
30	Flushing Av/Nostrand Av	Кеер	B44, B44-SBS, B48
31	Flushing Av/Marcy Av	Кеер	G , B43
32	Flushing Av/Tompkins Av	Кеер	B43
33	Flushing Av/Throop Av	Кеер	0 0 , B15, B46, B47
34	Flushing Av/Broadway	Кеер	1 M, B15, B46, B47
35	Flushing Av/Beaver St	Кеер	1 M, B15, B46, B47
36	Flushing Av/Bushwick Av	Кеер	

EASTBOUND to Maspeth

On	Street/At Street	Proposal Note	Connections
37	Flushing Av/Central Av	Кеер	
38	Flushing Av/Wilson Av	Кеер	B60
39	Flushing Av/Knickerbocker Av	Кеер	
40	Flushing Av/Melrose St	Кеер	
41	Flushing Av/Wyckoff Av	Кеер	0
	Flushing Av/Cypress Av	Removed to improve speed & reliability	
42	Flushing Av/Onderdonk Av	Кеер	
	Flushing Av/Woodward Av	Removed to improve speed & reliability	
	Flushing Av/Troutman St	Removed to improve speed & reliability	
43	Flushing Av/Metropolitan Av	Кеер	B38,Q54
	Flushing Av/54 St	Removed to improve speed & reliability	
44	Flushing Av/60 St	Кеер	Q39, Q59
45	Flushing Av/61St	Кеер	Q39, Q58, Q59, Q98
	61St/Grand Av	Removed to improve speed & reliability	
46	Grand Av/64 St	Кеер	Q58, Q59, Q98

WESTBOUND to Red Hook

1	Flushing Av/61St	Кеер	Q39, Q58, Q59, Q98
2	Flushing Av/58 Dr	Кеер	Q39, Q59
	Flushing Av/54 St	Removed to improve speed & reliability	
3	Flushing Av/Metropolitan Av	Кеер	B38,Q54
	Flushing Av/Woodward Av	Removed to improve speed & reliability	
4	Flushing Av/Onderdonk Av	Keep	
5	Flushing Av/Scott Av	Keep	
6	Flushing Av/Harrison Pl	Кеер	0
7	Flushing Av/Thames St	Keep	
8	Flushing Av/Knickerbocker Av	Keep	
9	Flushing Av/Morgan Av	Кеер	B60
10	Flushing Av/Evergreen Av	Keep	
11	Flushing Av/Bushwick Av	Keep	
12	Flushing Av/Humboldt St	Keep	🕘 🚺, B15, B43, B46, B47
13	Flushing Av/Thornton St	Кеер	B43,B46
14	Flushing Av/Gerry St	Keep	G , B43
15	Flushing Av/Lee Av	Кеер	B44, B44-SBS, B48
16	Flushing Av/Bedford Av	Кеер	B44, B44-SBS, B48
17	Flushing Av/Franklin Av	Кеер	B44, B44-SBS, B48, B62
18	Flushing Av/Classon Av	Кеер	B48,B62
19	Flushing Av/Washington Av	Кеер	B62,B69
20	Flushing Av/Vanderbilt Av	Кеер	B62,B67
21	Flushing Av/Cumberland St	Кеер	B62

WESTBOUND to Red Hook

On	Street/At Street	Proposal Note	Connections
22	Flushing Av/North Elliot Pl	Кеер	B62,B69
23	Sands St/Navy St	Кеер	B62
24	Gold St/Sands St	Кеер	B67,B69
25	Gold St/Tillary St	Кеер	
26	Jay St/Tillary St	Кеер	B52, B54, B103
27	Jay St/Fulton St	Кеер	A C F R, B25, B26, B38, B41, B45, B52, B54, B61, B62, B65, B103
28	Smith St/Livingston St	Кеер	(A) (C), B25, B26, B38, B41, B45, B52, B61, B65, B67, B103
29	Court St/Schermerhorn St	Кеер	4 5 , B26, B38, B41, B45, B52, B61, B63, B103
30	Court St/Atlantic Av	Кеер	B45, B61, B63
31	Court St/Amity St	Кеер	B61, B63
32	Court St/Warren St	Кеер	
33	Court St/Kane St	Кеер	
34	Court St/Sackett St	Кеер	
35	Court St/President St	Кеер	BG
36	Court St/1Pl	Кеер	₽ G
37	Court St/3 Pl	Кеер	
38	Court St/Nelson St	Кеер	B61
39	CourtSt/W9St	Кеер	
40	Court St/Lorraine St	Кеер	
41	Lorraine St/Clinton St	Кеер	
42	Lorraine St/Henry St	Кеер	
43	Lorraine St/Hicks St	Кеер	
44	LorraineSt/ColumbiaSt	Кеер	
45	Lorraine St/Otsego St	Кеер	
46	Dwight St/Dikeman St	Кеер	
47	Dwight St/Van Dyke St	Кеер	
48	Beard St/Otsego St	Кеер	B61

LOCAL

B62 Astoria – Downtown Brooklyn

PROPOSED ROUTE SUMMARY

The B62 will be rerouted and extended along 21 St in Queens, terminating at the Astoria Houses. The Q101 will replace existing service along Jackson Av.

What's changed since the Proposed Final Plan?



Minor stop changes to improve connections

-

M

Changed route type to Local to match existing Brooklyn route type

Changes to the B62 in Brooklyn will be part of the Brooklyn Bus Network Redesign

EXISTING ROUTES

B62

PROPOSED CONNECTIONS

237403500 20R

B24, B25, B26, B32, B38, B39, B41, B43, B44, B44-SBS, B45, B46, B48, B52, B54, B57, B60, B61, B65, B67, B69, B103, Q18, Q19, Q54, Q59, Q66, Q67, Q69, Q100, Q101, Q102, Q103, Q104

AVERAGE STOP SPACING

Existing: 869 ft

Proposed: 1,014 ft

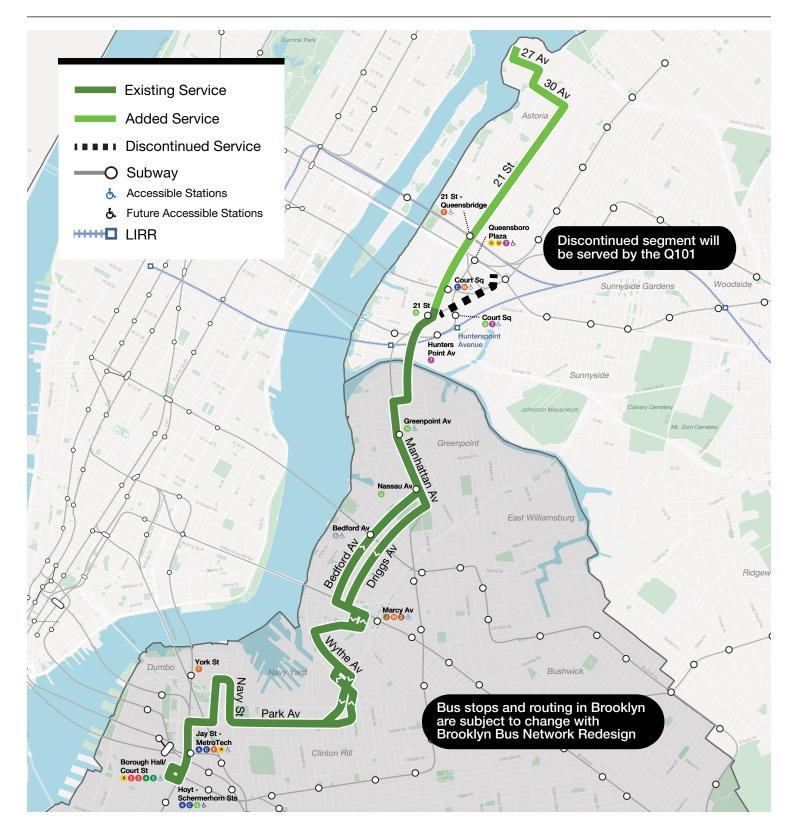
PROPOSED FREQUENCIES* AND HOURS OF OPERATION

	Service Span	Overnight	Early Morning	AM Peak	Midday	PM Peak	Evening	Late Evening
WEEKDAY		12 am - 4 am	4 am - 6 am	6 am - 9 am	9 am - 3 pm	3 pm - 7 pm	7 pm - 9 pm	9 pm - 12 am
Existing	24 hours	30	15	8	15	13	13	20
Proposed	24 hours	30	17	8	14	13	13	20
SATURDAY								
Existing	24 hours	34	30	20	12	11	15	16
Proposed	24 hours	34	30	20	12	11	15	15
SUNDAY								
Existing	24 hours	34	30	26	19	17	17	26
Proposed	24 hours	40	30	26	20	16	15	23

*Frequencies indicate how often the bus arrives on average in the peak direction in minutes.

LOCAL

B62 Astoria – Downtown Brooklyn



B62 Astoria – Downtown Brooklyn

NORTHBOUND to Astoria

On	Street/At Street	Proposal Note	Connections
1	Smith St/Livingston St	Кеер	2 3 A C B , B25, B26, B38, B41, B45, B52, B57, B61, B65, B67, B103
2	Jay St/Fulton St	Кеер	A C P R, B25, B26, B38, B41, B45, B52, B54, B61, B65, B67, B103
3	Tillary St/Jay St	Keep	B26, B52, B67
4	Gold St/Tillary St	Keep	B69
5	Gold St/Sands St	Keep	B57,B69
6	York St/Gold St	Keep	B57, B67, B69
7	Navy St/Sands St	Keep	B57, B67, B69
8	Navy St/Nassau St	Кеер	B57, B67, B69
9	Park Av/Navy St	Кеер	B57,B69
10	Park Av/North Portland Av	Кеер	B57, B69
11	Park Av/Carlton Av	Кеер	B69
12	Park Av/Vanderbilt Av	Кеер	B54, B69
13	Park Av/Washington Av	Кеер	B54, B69
14	Park Av/Ryerson St	Кеер	B54
15	Classon Av/Park Av	Кеер	B57
16	Classon Av/Flushing Av	Кеер	B57
17	Kent Av/Williamsburg St E	Keep	B48, B57
18	Kent Av/Hooper St	Keep	
19	Wythe Av/Keap St	Keep	
20	Wythe Av/Ross St	Keep	B67
21	Wythe Av/Clymer St	Keep	B67
22	Division Av/Berry St	Keep	B67
23	Division Av/Lee Av	Keep	B32, B44, B44-SBS, Q59
24	Havemeyer St/Division Av	Кеер	1 1 2 , B24, B32, B39, B44, B44-SBS, B46, B60, Q54, Q59
25	Broadway/RoeblingSt	Кеер	B24, B39, B44, B44-SBS, B46, B60, Q54
26	Bedford Av/Broadway	Кеер	B32,Q59
27	Bedford Av/S4St	Кеер	
28	Bedford Av/S2St	Кеер	Q59
29	Bedford Av/Grand St	Кеер	Q59
30	Bedford Av/N3St	Кеер	Q59
31	Bedford Av/N5St	Кеер	0
32	Bedford Av/N8St	Кеер	0
33	Bedford Av/N9St	Кеер	0

NORTHBOUND to Astoria

On	Street/At Street	Proposal Note	Connections
34	Bedford Av/N 11 St	Кеер	
35	Nassau Av/Manhattan Av	Кеер	G , B43, B48
36	Manhattan Av/Norman Av	Кеер	G
37	Manhattan Av/Meserole Av	Кеер	
38	Manhattan Av/Calyer St	Кеер	B24
39	Manhattan Av/Greenpoint Av	Кеер	@ ,B24
40	Manhattan Av/India St	Кеер	(0 , B32
41	Green St/Manhattan Av	Кеер	B32, B43
42	McGuinness Blvd/Freeman St	Кеер	
43	Jackson Av/11St	Кеер	7 G, B32, Q67, Q101
	Jackson Av/21St	Removed due to new routing	
	Jackson Av/Davis St	Removed due to new routing	
	Jackson Av/Thomson Av	Removed due to new routing	
	42 Rd/28 St	Removed due to new routing	
	28 St/Queens Plaza S	Removed due to new routing	
44	21St/44Dr	New stop location	🕜 🖪 🚺, B32, Q102
45	21St/QueensPlazaS	Added at existing bus stop	Q66, Q69
46	21St/41Av	Added at existing bus stop	6
47	21St/38 Av	Newstoplocation	
48	21St/35Av	Added at existing bus stop	Q102
49	21St/Broadway	Added at existing bus stop	Q104
50	30 Av/21St	Added at existing bus stop	Q19, Q69, Q100
51	8 St/Astoria Blvd	Added at existing bus stop	Q19
52	27 Av/3 St	New stop location	
53	1St/26 Av	New stop location	

SOUTHBOUND to Downtown Brooklyn

		2	
1	27 Av/2 St	Added at existing bus stop	
2	8 St/Astoria Blvd	Added at existing bus stop	
3	21St/30 Av	Added at existing bus stop	Q18
4	21St/Broadway	Added at existing bus stop	Q104
5	21St/35Av	Added at existing bus stop	Q102
6	21St/38Av	Кеер	
7	21St/41Av	Added at existing bus stop	6
8	21St/QueensPlazaS	New stop location	Q66,Q69
9	21St/44Dr	Added at existing bus stop	🕜 🖪 🕔, B32, Q103
	Jackson Av/Queens Plaza S	Removed due to new routing	
	Jackson Av/43 Av	Removed due to new routing	
	Jackson Av/45 Av	Removed due to new routing	
	Jackson Av/23 St	Removed due to new routing	

SOUTHBOUND to Downtown Brooklyn

On	Street/At Street	Proposal Note	Connections
10	Jackson Av/47 Av	Кеер	() , B32, Q67
	11 St/Jackson Av	Removed due to new routing	
11	Freeman St/McGuinness Blvd	Кеер	B32,B43
12	Manhattan Av/Freeman St	Кеер	B32
13	Manhattan Av/India St	Кеер	G ,B32
14	Manhattan Av/Greenpoint Av	Кеер	G , B24
15	Manhattan Av/Calyer St	Кеер	
16	Manhattan Av/Meserole Av	Кеер	
17	Manhattan Av/Norman Av	Кеер	G , B48
18	Manhattan Av/Nassau Av	Кеер	G , B48
19	Manhattan Av/Driggs Av	Кеер	
20	Driggs Av/Union Av	Кеер	B48
21	Driggs Av/N 11 St	Кеер	
22	Driggs Av/N9St	Кеер	0
23	Driggs Av/N7St	Кеер	0
24	Driggs Av/N 4 St	Кеер	Q59
25	Driggs Av/Grand St	Кеер	Q59
26	Driggs Av/S2St	Кеер	Q59
27	Driggs Av/S4St	Кеер	B32,Q59
28	Driggs Av/Broadway	Кеер	B32,Q59
29	Roebling St/S8St	Кеер	B24, B32, B39, B44, B44-SBS, B46, B60, Q54, Q59
30	Division Av/Driggs Av	Кеер	B44, B44-SBS
31	Division Av/Berry St	Кеер	B67
32	Wythe Av/Clymer St	Кеер	
33	Wythe Av/RossSt	Кеер	
34	Wythe Av/Williamsburg St W	Кеер	B44, B44-SBS
35	Williamsburg St W/Kent Av	Кеер	B48
36	Park Av/Ryerson St	Кеер	B57
37	Park Av/Washington Av	Кеер	B54, B57, B69
38	Park Av/Vanderbilt Av	Кеер	B54, B57, B69
39	Park Av/Carlton Av	Кеер	B57, B69
40	Park Av/North Portland St	Кеер	B57, B69
41	Park Av/Navy St	Кеер	B57, B69
42	Navy St/Sands St	Кеер	B57, B67, B69
43	York St/Navy St	Кеер	B57, B67, B69
44	Gold St/York St	Кеер	B57,B69
45	Gold St/Sands St	Кеер	B67,B69
46	Gold St/Tillary St	Кеер	
47	Jay St/Tillary St	Кеер	B52, B54, B103

SOUTHBOUND to Downtown Brooklyn

On	Street/At Street	Proposal Note	Connections
48	Jay St/Willoughby St	Кеер	A C F R, B25, B38, B41, B45, B52, B54, B57, B61, B65, B67, B103
49	Smith St/Livingston St	Кеер	(A) (C), B25, B26, B38, B41, B45, B52, B61, B65, B67, B103

QN1 Fresh Meadows – Midtown via 6th Avenue

PROPOSED ROUTE SUMMARY

The QM1 will maintain its existing routing between Fresh Meadows and Midtown Manhattan.

What's changed since the Proposed Final Plan?

Minor stop balancing

EXISTING ROUTES

QM1

AVERAGE STOP SPACING Existing: 1,386 ft

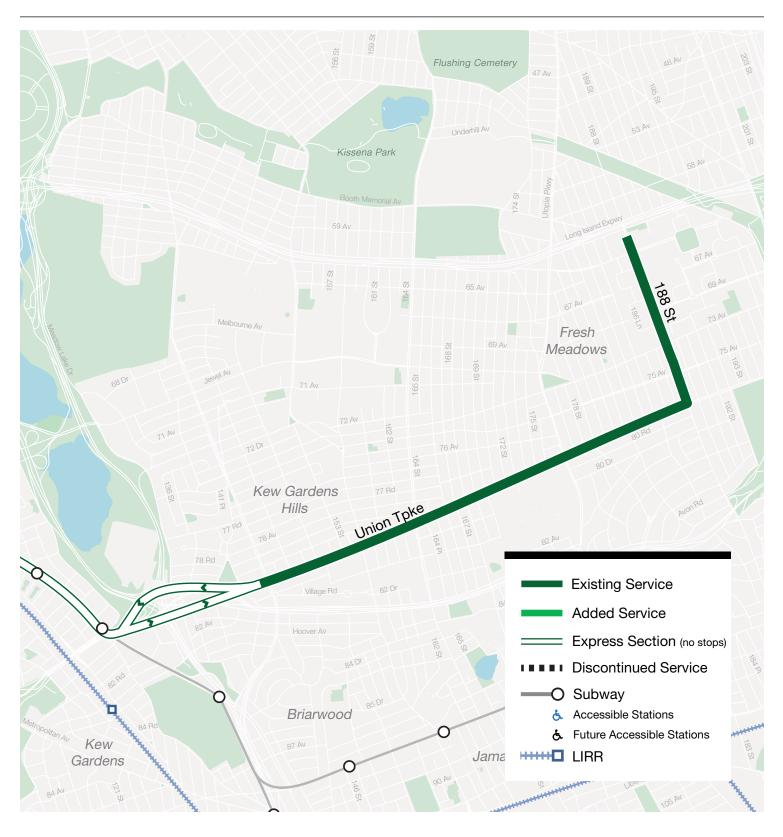
Proposed: 1,580 ft

PROPOSED FREQUENCIES* AND HOURS OF OPERATION

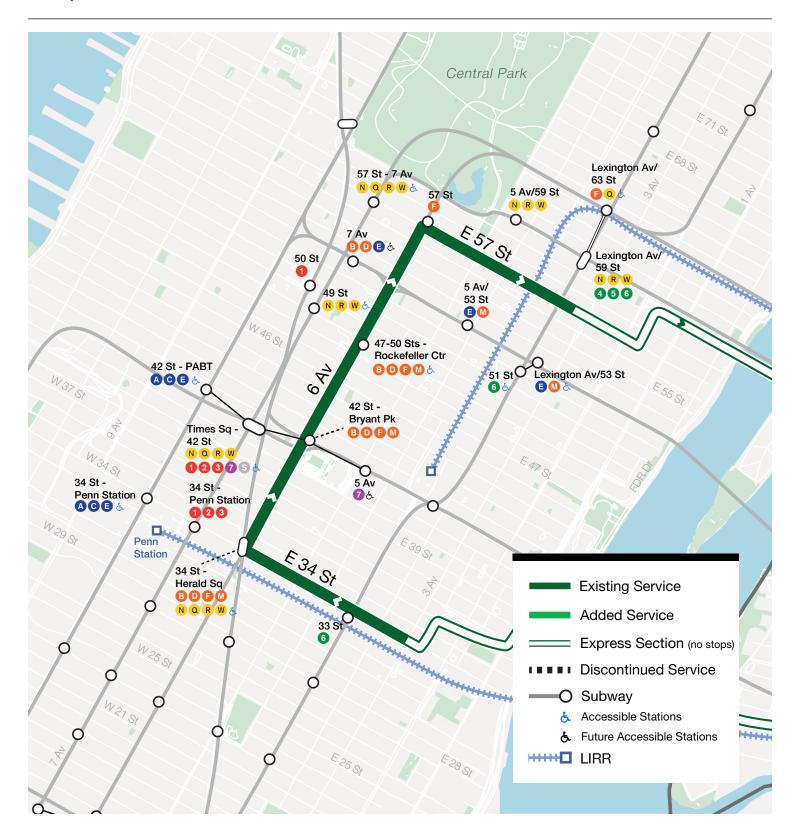
	Servic	e Span	AM Peak	Midday	PM Peak	Evening	Late Evening
WEEKDAY			6 am - 9 am	9 am - 3 pm	3 pm - 7 pm	7 pm - 9 pm	9 pm - 12 pm
Existing	WB: 6:10 AM - 8:40 AM	EB: 4:00 PM - 7:00 PM	20	-	30	60	-
Proposed	WB: 6:10 AM - 8:40 AM	EB: 4:00 PM - 7:00 PM	20	-	30	60	-
SATURDAY							
Existing	-	-	-	-	-	-	-
Proposed	-	-	-	-	-	-	-
SUNDAY							
Existing	-	-	-	-	-	-	-
Proposed	-	-	-	-	-	-	-

*Frequencies indicate how often the bus arrives on average in the peak direction in minutes.

QN1 Fresh Meadows – Midtown via 6th Avenue



QN1 Fresh Meadows – Midtown via 6th Avenue



QM1 Fresh Meadows – Midtown

EASTBOUND to Fresh Meadows

On	Street/At Street	Proposal Note
1	6 Av/W 37 St	Кеер
2	6 Av/W 42 St	Кеер
3	6 Av/W 45 St	Кеер
4	6 Av/W 49 St	Кеер
5	6 Av/W 55 St	Кеер
6	E 57 St/Madison Av	Кеер
7	E 57 St/Lexington Av	Кеер
8	Union Tpke/Main St	Кеер
9	Union Tpke/150 St	Кеер
10	Union Tpke/Parsons Blvd	Кеер
11	Union Tpke/164 St	Кеер
12	Union Tpke/168 St	Кеер
13	Union Tpke/Utopia Pkwy	Кеер
14	Union Tpke/Chevy Chase St	Кеер
	188 St/75 Av	Removed to improve speed & reliability
15	188 St/73 Av	Кеер
16	188 St/69 Av	Кеер
17	188 St/64 Av	Кеер
1	188 St/Horace Harding Expwy	Кеер
2	188 St/186 Ln	Кеер
3	188 St/73 Av	Кеер
	188 St/75 Av	Removed to improve speed & reliability
	Union Tpke/188 St	Removed to improve speed & reliability
4	Union Tpke/187 St	Added at existing bus stop
5	Union Tpke/Utopia Pkwy	Кеер
6	Union Tpke/168St	Кеер
7	Union Tpke/164 St	Кеер
8	Union Tpke/Parsons Blvd	Кеер
9	Union Tpke/153 St	Кеер
10	Union Tpke/Main St	Кеер
11	E34St/3Av	Кеер
12	E34St/ParkAv	Кеер
13	W 34 St/5 Av	Кеер
14	6 Av/W 37 St	Кеер
15	6 Av/W 42 St	Кеер
16	6 Av/W 45 St	Кеер
17	6 Av/W 49 St	Кеер
18	6 Av/W 55 St	Кеер

WESTBOUND to Midtown

On	Street/At Street	Proposal Note
19	E57St/MadisonAv	Кеер
20	E 57 St/Lexington Av	Кеер

QN2 Bay Terrace – Midtown via Cross Island Parkway/6th Avenue

PROPOSED ROUTE SUMMARY

The QM2 will maintain its existing routing between Bay Terrace and Midtown Manhattan. Some frequencies will decrease due to low ridership. Existing weekend trips through Linden Hill will be maintained.

What's changed since the Proposed Final Plan?

Restored existing routing along 59 St in Manhattan

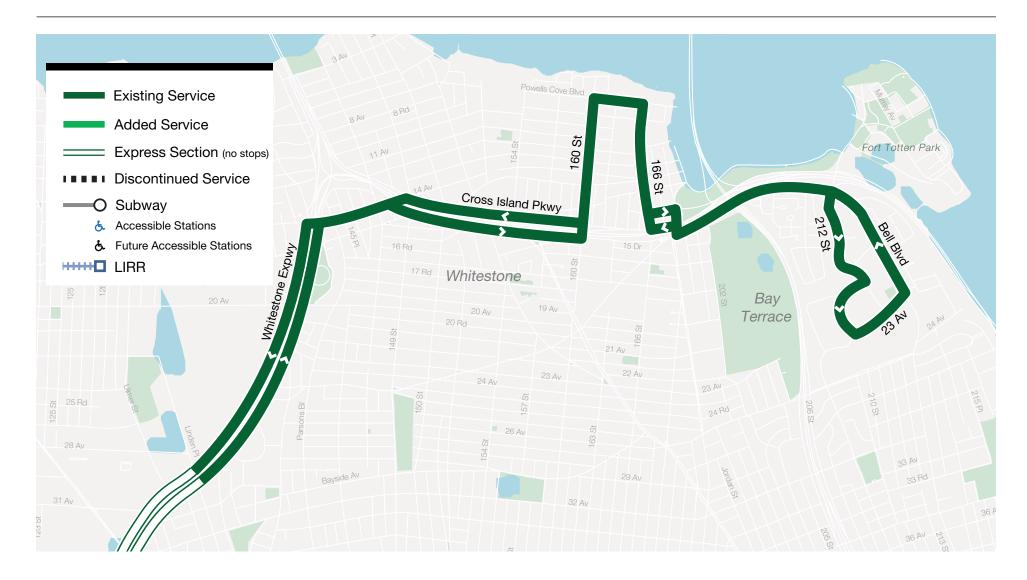
EXISTING ROUTES QM2 AVERAGE STOP SPACING Existing: 1,847 ft Proposed: 1,736 ft

PROPOSED FREQUENCIES* AND HOURS OF OPERATION

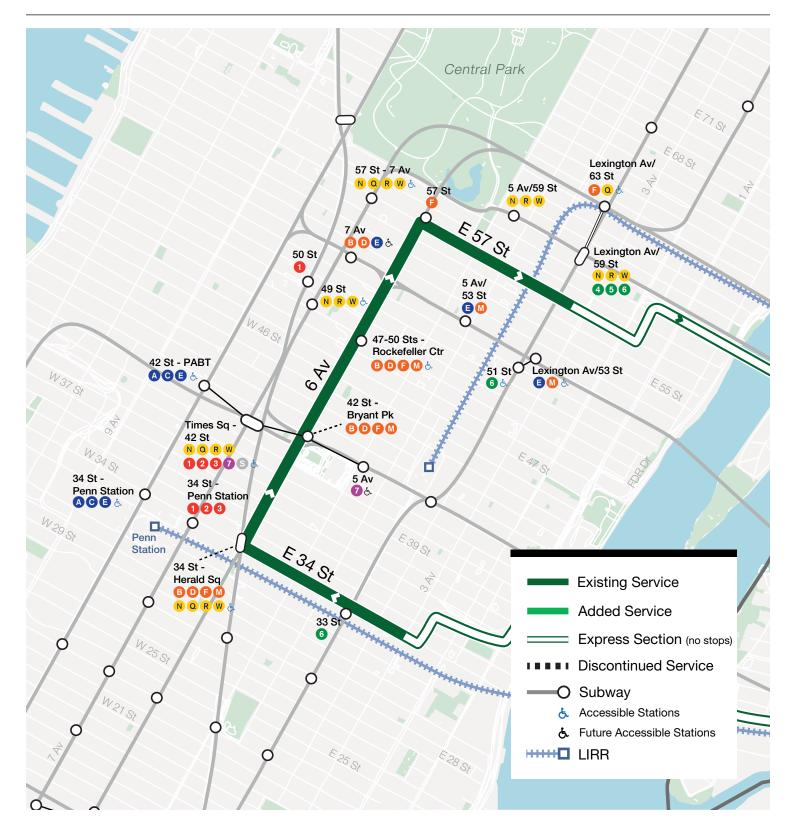
	Servic	e Span	AM Peak	Midday	PM Peak	Evening	Late Evening
WEEKDAY			6 am - 9 am	9 am - 3 pm	3 pm - 7 pm	7 pm - 9 pm	9 pm - 12 pm
Existing	WB: 5:45 AM - 9:00 PM	EB: 8:15 AM - 11:00 PM	12	30	17	24	60
Proposed	WB: 5:45 AM - 9:00 PM	EB: 8:15 AM - 11:00 PM	14	51	18	24	60
SATURDAY							
Existing	WB: 6:40 AM - 9:40PM	EB: 9:10 AM - 12:10 AM	60	60	60	60	60
Proposed	WB 6:40 AM - 9:40PM	EB: 9:10 AM - 12:10 AM	60	60	60	60	60
SUNDAY							
Existing	WB: 7:40 AM - 8:40 PM	EB: 10:10 AM - 11:10 PM	60	60	60	60	60
Proposed	WB: 7:40 AM - 8:40 PM	EB: 10:10 AM - 11:10 PM	60	60	60	60	60

*Frequencies indicate how often the bus arrives on average in the peak direction in minutes.

QN2 Bay Terrace – Midtown via Cross Island Parkway/6th Avenue



QM2 Bay Terrace – Midtown via Cross Island Parkway/6th Avenue



QM2 Bay Terrace – Midtown

EASTBOUND to Bay Terrace

On	Street/At Street	Proposal Note
1	6 Av/W 35 St	Кеер
2	6 Av/W 41 St	Кеер
3	6 Av/W 44 St	Кеер
4	6 Av/W 48 St	Кеер
5	6 Av/W 55 St	Кеер
6	E 59 St/Madison Av	Кеер
7	E 59 St/Lexington Av	Кеер
8	Whitestone Expwy/Linden Pl	Кеер
	31Rd/138St	Stop will continue to be served on the weekend
	28 Av/141 St	Stop will continue to be served on the weekend
	Union St/26 Av	Stop will continue to be served on the weekend
	Parsons Blvd/20 Av	Stop will continue to be served on the weekend
	Parsons Blvd/14 Av	Stop will continue to be served on the weekend
9	Whitestone Expwy/25 Rd	Кеер
10	Whitestone Expwy/20 Av	Кеер
11	Whitestone Expwy/14 Av	Кеер
12	14 Av/146 Pl	Кеер
13	Cross Island Pkwy/Clintonville St	Кеер
14	160 St/Cross Island Pkwy	Кеер
15	Powells Cove Blvd/162 St	Кеер
16	166 St/9 Av	Кеер
17	Cross Island Pkwy/201 St	Кеер
18	Cross Island Pkwy/Estates Ln	Кеер
19	Bell Blvd/212St	Кеер
	Bell Blvd/14 Av	Removed to improve speed & reliability
20	Bell Blvd/16 Av	Кеер
	Bell Blvd/18 Av	Removed to improve speed & reliability
21	Bell Blvd/23 Av	Кеер
	23 Av/211 St	Removed to improve speed & reliability
22	211St/23Av	Кеер
23	211 St/18 Av	Кеер
24	18 Av/212 St	Кеер
25	212 St/15 Av	Кеер

WESTBOUND to Midtown

1	Bell Blvd/23 Av	Кеер
2	211St/23Av	Кеер
3	211 St/18 Av	Кеер

EASTBOUND to Bay Terrace

On Street/At Street		Proposal Note			
4	18 Av/212 St	Кеер			
5	212 St/15 Av	Кеер			
6	Cross Island Pkwy/212 St	Кеер			
7	Cross Island Pkwy/Estates Ln	Кеер			
8	Cross Island Pkwy/Utopia Pkwy	Кеер			
9	166 St/Powells Cove Blvd	Кеер			
10	Powells Cove Blvd/162 St	Кеер			
11	Cross Island Pkwy/160 St	Кеер			
12	Cross Island Pkwy/Clintonville St	Кеер			
13	14 Av/147 St	Кеер			
	Parsons Blvd/14 Av	Stop will continue to be served on the weekend			
	Parsons Blvd/20 Av	Stop will continue to be served on the weekend			
	Union St/26 Av	Stop will continue to be served on the weekend			
	139 St/28 Rd	Stop will continue to be served on the weekend			
	31 Rd/138 St	Stop will continue to be served on the weekend			
14	Whitestone Expwy/14 Av	Кеер			
15	Whitestone Expwy/20 Av	Кеер			
16	Whitestone Expwy/Linden Pl	Кеер			
17	E34St/3Av	Кеер			
18	E 34 St/Park Av	Кеер			
19	W34St/5Av	Кеер			
20	6 Av/W 35 St	Кеер			
21	6 Av/W 41St	Кеер			
22	6 Av/W 44 St	Кеер			
23	6 Av/W 48 St	Кеер			
24	6 Av/W 55 St	Кеер			
25	E 57 St/Madison Av	Кеер			
26	E 57 St/Lexington Av	Кеер			

QN4 Electchester – Midtown via 6th Avenue

PROPOSED ROUTE SUMMARY

The QM4 will maintain its existing routing between Electchester and Midtown Manhattan. Weekday AM peak frequencies will decrease and service spans will be adjusted to match ridership patterns.

What's changed since the Proposed Final Plan?

Minor stop balancing

EXISTING ROUTES

QM4

AVERAGE STOP SPACING

Existing: 1,128 ft

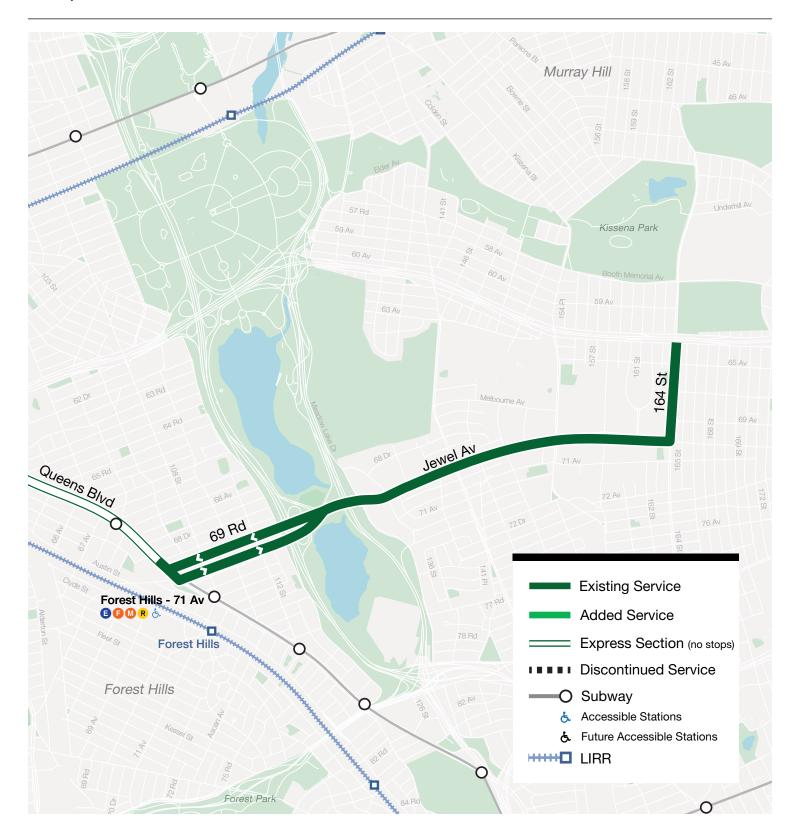
Proposed: 1,458 ft

PROPOSED FREQUENCIES* AND HOURS OF OPERATION

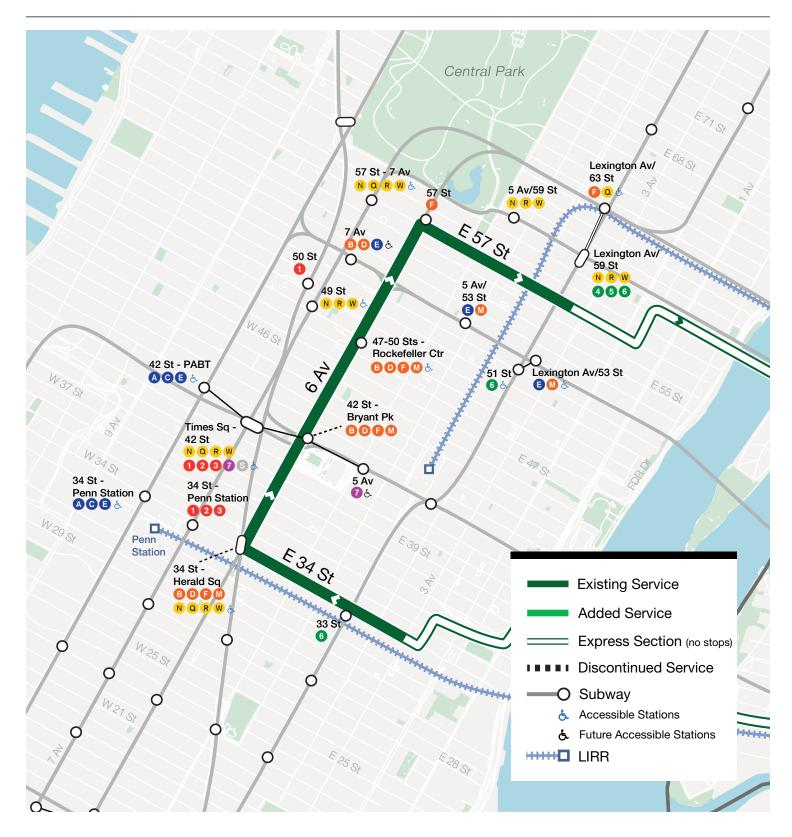
	Service Span		AM Peak	Midday	PM Peak	Evening	Late Evening
WEEKDAY			6 am - 9 am	9 am - 3 pm	3 pm - 7 pm	7 pm - 9 pm	9 pm - 12 pm
Existing	WB: 5:45 AM - 11:00 PM	EB: 9:50 AM - 11:50 PM	23	60	34	60	60
Proposed	WB: 5:45 AM - 11:00 PM	EB: 10:00 AM - 12:00 AM	26	60	34	60	60
SATURDAY							
Existing	WB: 7:10 AM - 10:10 PM	EB: 8:40 AM - 11:40 PM	60	60	60	60	60
Proposed	WB: 7:10 AM - 10:10 PM	EB: 8:40 AM - 11:40 PM	60	60	60	60	60
SUNDAY							
Existing	WB: 8:10 AM - 9:10 PM	EB: 9:40 AM - 10:40 PM	60	60	60	60	60
Proposed	WB: 8:10 AM - 9:10 PM	EB: 9:40 AM - 10:40 PM	60	60	60	60	60

*Frequencies indicate how often the bus arrives on average in the peak direction in minutes.

QM4 Electchester – Midtown via 6th Avenue



QN4 Electchester – Midtown via 6th Avenue



QM4 Electchester – Midtown

EASTBOUND to Electchester

On Street/At Street		Proposal Note
1	6Av/W36St	Кеер
2	6 Av/W 41 St	Кеер
3	6 Av/W 45 St	Кеер
4	6 Av/W 48 St	Кеер
5	6 Av/W 55 St	Кеер
6	E 57 St/Madison Av	Кеер
7	E 57 St/3 Av	Кеер
8	Jewel Av/Queens Blvd	Кеер
9	Jewel Av/108 St	Кеер
	Jewel Av/110 St	Removed to improve speed & reliability
10	Jewel Av/112 St	Кеер
	Jewel Av/Park Dr E	Removed to improve speed & reliability
11	Jewel Av/136 St	Кеер
	Jewel Av/138 St	Removed to improve speed & reliability
12	Jewel Av/Main St	Кеер
13	Jewel Av/150 St	Кеер
14	Jewel Av/Kissena Blvd	Кеер
15	Jewel Av/Parsons Blvd	Кеер
16	164 St/Jewel Av	Кеер
	164 St/67 Av	Removed to improve speed & reliability
17	164 St/Horace Harding Expwy	Кеер

WESTBOUND to Midtown

1	164 St/Horace Harding Expwy	Кеер
2	164 St/69 Av	Кеер
3	Jewel Av/161St	Кеер
4	Jewel Av/Parsons Blvd	Кеер
5	Jewel Av/Kissena Blvd	Кеер
6	Jewel Av/150 St	Кеер
7	Jewel Av/Main St	Кеер
	Jewel Av/138 St	Removed to improve speed & reliability
8	Jewel Av/136 St	Кеер
9	69 Rd/112 St	Кеер
	69 Rd/110 St	Removed to improve speed & reliability
10	69 Rd/108 St	Кеер
11	69 Rd/Queens Blvd	Кеер
12	E34St/3Av	Кеер
13	E 34 St/Park Av	Кеер

EASTBOUND to Electchester

On Street/At Street		Proposal Note
14	W 34 St/5 Av	Кеер
15	6 Av/W 36 St	Кеер
16	6 Av/W 41 St	Кеер
17	6 Av/W 45 St	Кеер
18	6Av/W48St	Кеер
19	6 Av/W 55 St	Кеер
20	E 57 St/Madison Av	Кеер
21	E57St/3Av	Кеер

QM5 Glen Oaks – Midtown via 6th Avenue

PROPOSED ROUTE SUMMARY

The QM5 will maintain its existing routing between Glen Oaks and Midtown Manhattan. Some weekday frequencies will decrease and service spans will be adjusted to match ridership patterns. Existing super express trips from Midtown will be maintained.

What's changed since the Proposed Final Plan?

Minor stop balancing

EXISTING ROUTES QM5 AVERAGE STOP SPACING

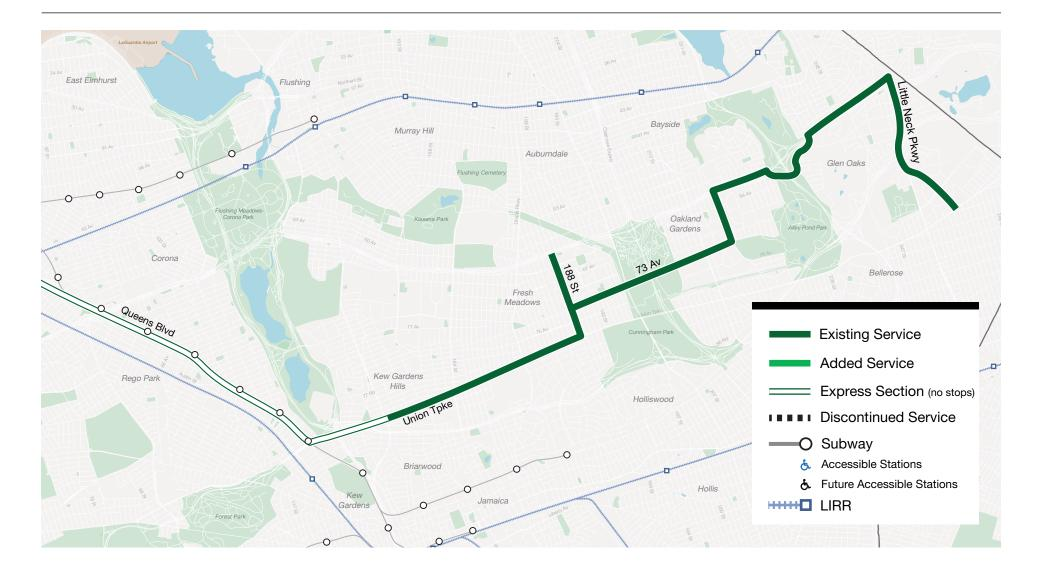
Existing: 1,310 ft Proposed: 1,590 ft

PROPOSED FREQUENCIES* AND HOURS OF OPERATION

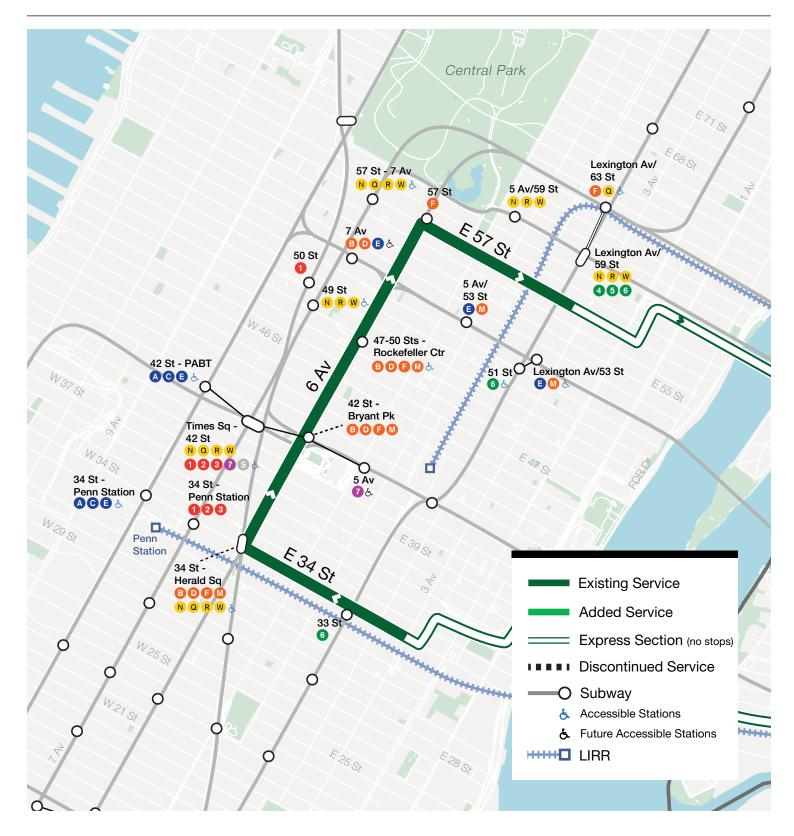
	Service Span		AM Peak	Midday	PM Peak	Evening	Late Evening
WEEKDAY			6 am - 9 am	9 am - 3 pm	3 pm - 7 pm	7 pm - 9 pm	9 pm - 12 pm
Existing	WB: 5:10 AM - 9:00 PM	EB: 8:45 AM - 12:00 AM	12	30	14	24	60
Proposed	WB: 5:00 AM - 9:00 PM	EB: 8:45 AM - 12:00 AM	13	51	14	30	60
SATURDAY							
Existing	WB: 6:30 AM - 9:30 PM	EB: 9:00 AM - 12:00 AM	60	60	60	60	60
Proposed	WB: 6:30 AM - 9:30 PM	EB: 9:00 AM - 12:00 AM	60	60	60	60	60
SUNDAY							
Existing	WB: 7:30 AM - 8:30 PM	EB: 10:00 AM - 11:00 PM	60	60	60	60	60
Proposed	WB: 7:30 AM - 8:30 PM	EB: 10:00 AM - 11:00 PM	60	60	60	60	60

*Frequencies indicate how often the bus arrives on average in the peak direction in minutes.

QN5 Glen Oaks – Midtown via 6th Avenue



QM5 Glen Oaks – Midtown via 6th Avenue



QM5 Glen Oaks – Midtown

EASTBOUND to Glen Oaks

On	Street/At Street	Proposal Note	
1	6 Av/W 37 St	Кеер	
2	6 Av/W 42 St	Кеер	
3	6 Av/W 45 St	Кеер	
4	6 Av/W 49 St	Кеер	
5	6 Av/W 55 St	Кеер	
6	E 57 St/Madison Av	Кеер	
7	E 57 St/Lexington Av	Кеер	
8	Union Tpke/Main St	Кеер	
9	Union Tpke/150 St	Кеер	
10	Union Tpke/Parsons Blvd	Кеер	
11	Union Tpke/164 St	Кеер	
12	Union Tpke/168 St	Кеер	
13	Union Tpke/Utopia Pkwy	Кеер	
14	Union Tpke/Chevy Chase St	Кеер	
	188 St/75 Av	Removed to improve speed and reliability	
15	188 St/73 Av	Кеер	
16	188 St/69 Av	Кеер	
17	188 St/64 Av	Кеер	
18	73 Av/192 St	Кеер	
19	73 Av/197 St	Кеер	
20	73 Av/210 St	Кеер	
21	73 Av/213 St	Кеер	
22	73 Av/Bell Blvd	Кеер	
23	73 Av/220 St	Кеер	
24	Springfield Blvd/69 Av	Кеер	
25	Springfield Blvd/67 Av	Кеер	
	Springfield Blvd/64 Av	Removed to improve speed & reliability	
26	Springfield Blvd/Horace Harding Expwy S	Кеер	
	Horace Harding Expwy/224 St	Removed to improve speed & reliability	
27	Horace Harding Expwy/Cloverdale Blvd	Кеер	
28	Horace Harding Expwy/231St	Кеер	
29	Douglaston Pkwy/65 Av	Кеер	
30	Douglaston Pkwy/Douglaston Plaza	Кеер	
	Horace Harding Expwy/Douglaston Pkwy	Removed to improve speed & reliability	
	Horace Harding Expwy/244 St	Removed to improve speed & reliability	

EASTBOUND to Glen Oaks

On	Street/At Street	Proposal Note
	Horace Harding Expwy/246 Pl	Removed to improve speed & reliability
31	Horace Harding Expwy/Marathon Pkwy	Кеер
	Horace Harding Expwy/251 St	Removed to improve speed & reliability
32	Horace Harding Expwy/Little Neck Pkwy	Кеер
33	Little Neck Pkwy/58 Av	Кеер
34	Little Neck Pkwy/61 Av	Кеер
35	Little Neck Pkwy/Cullman Av	Кеер
	Little Neck Pkwy/Grand Central Pkwy	Removed to improve speed & reliability
36	260 St/Little Neck Pkwy	Кеер
	260 St/73 Av	Removed to improve speed & reliability
37	260 St/74 Av	Кеер
38	Union Tpke/260 St	Кеер

WESTBOUND to Midtown

1	260 St/Union Tpke	Кеер
2	260 St/74 Av	Кеер
	260 St/73 Av	Removed to improve speed & reliability
3	260 St/Little Neck Pkwy	Кеер
	Little Neck Pkwy/Grand Central Pkwy	Removed to improve speed & reliability
4	Little Neck Pkwy/255 St	Кеер
5	Little Neck Pkwy/61Av	Кеер
6	Little Neck Pkwy/58 Av	Кеер
7	Horace Harding Expwy/Little Neck Pkwy	Кеер
8	Horace Harding Expwy/Marathon Pkwy	Кеер
9	Douglaston Pkwy/61 Av Keep	
10	Douglaston Pkwy/65 Av	Кеер
11	West Alley Rd/233 St	Кеер
12	Horace Harding Expwy/Cloverdale Blvd	Кеер
13	Springfield Blvd/Horace Harding Expwy S	Кеер
14	Springfield Blvd/67 Av	Кеер
15	Springfield Blvd/73 Av	Кеер
	73 Av/218 St	Removed to improve speed & reliability
16	73 Av/Bell Blvd	Кеер
17	73 Av/213 St	Кеер
18	73 Av/210 St	Кеер
19	73 Av/198 St	Кеер

WESTBOUND to Midtown

On Street/At Street		Proposal Note
20	73 Av/193 St	Кеер
21	188 St/64 Av	Кеер
22	188 St/186 Ln	Кеер
23	188 St/73 Av	Кеер
	188 St/75 Av	Removed to improve speed and reliability
24	Union Tpke/188 St	Кеер
25	Union Tpke/Utopia Pkwy	Кеер
26	Union Tpke/168 St	Кеер
27	Union Tpke/164 St	Кеер
28	Union Tpke/Parsons Blvd	Кеер
29	Union Tpke/153 St	Кеер
30	Union Tpke/Main St	Кеер
31	E34St/3Av	Кеер
32	E 34 St/Park Av	Кеер
33	W34St/5Av	Кеер
34	6Av/W37St	Кеер
35	6Av/W42St	Кеер
36	6 Av/W 45 St	Кеер
37	6 Av/W 49 St	Кеер
38	6 Av/W 55 St	Кеер
39	E 57 St/Madison Av	Кеер
40	E 57 St/Lexington Av	Кеер

QM6 North Shore Towers – Midtown via 6th Avenue

PROPOSED ROUTE SUMMARY

The QM6 will maintain its existing routing. On weekdays, the route will run nonstop on Union Tpke west of 188 St, where other express bus services will still stop. Service spans will be adjusted to match ridership patterns but the number of QM6 trips will stay the same.

What's changed since the Proposed Final Plan?

No changes

EXISTING ROUTES QM6 AVERAGE STOP SPACING Existing: 1,802 ft Proposed: 1,917 ft

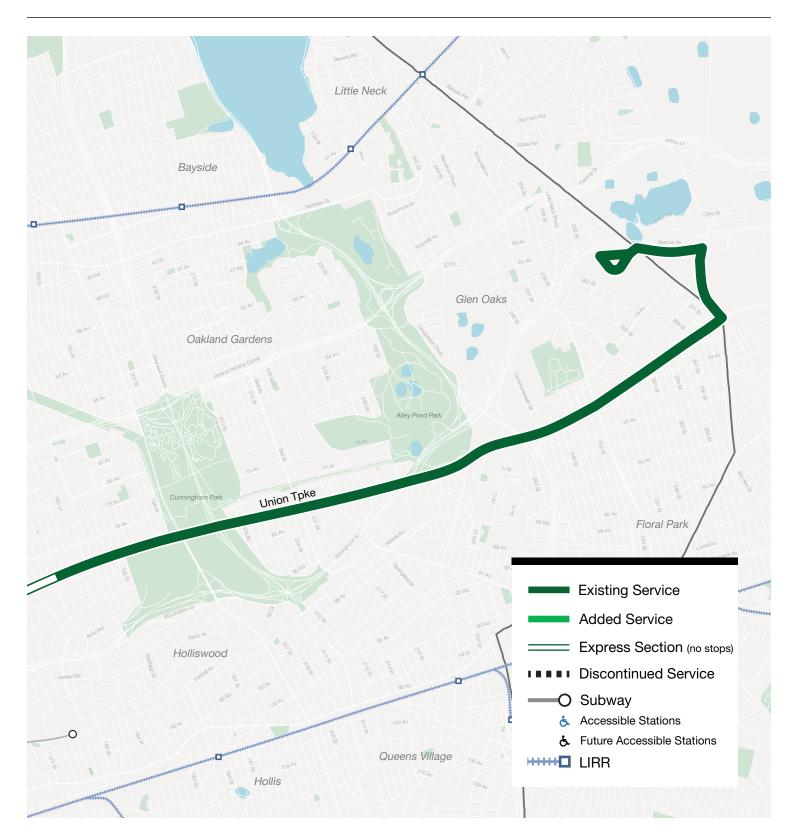
PROPOSED FREQUENCIES* AND HOURS OF OPERATION

	Servic	e Span	AM Peak	Midday	PM Peak	Evening	Late Evening
WEEKDAY			6 am - 9 am	9 am - 3 pm	3 pm - 7 pm	7 pm - 9 pm	9 pm - 12 pm
Existing	WB: 5:45 AM - 9:30 PM	EB: 8:05 AM - 12:30 AM	16	60	30	40	60
Proposed	WB: 5:45 AM - 9:30 PM	EB: 8:00 AM - 12:30 AM	16	45	30	40	60
SATURDAY					-		
Existing	WB: 7:00 AM - 10:00 PM	EB: 8:30 AM - 11:30 PM	60	60	60	60	60
Proposed	WB: 7:10 AM - 10:10 PM	EB: 8:30 AM - 11:30 PM	60	60	60	60	60
SUNDAY							
Existing	WB: 8:00 AM - 9:00 PM	EB: 9:30 AM - 10:30 PM	60	60	60	60	60
Proposed	WB: 8:15 AM - 9:15 PM	EB: 9:30 AM - 10:30 PM	60	60	60	60	60

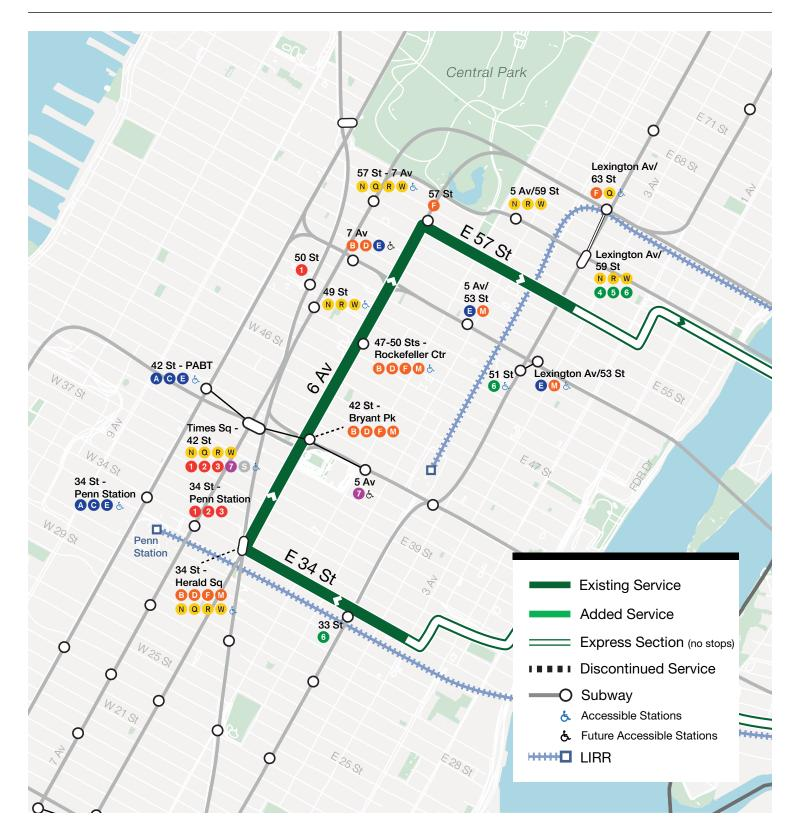
*Frequencies indicate how often the bus arrives on average in the peak direction in minutes.

no change added service reduced service

QN6 North Shore Towers – Midtown via 6th Avenue



QM6 North Shore Towers – Midtown via 6th Avenue



QM6 North Shore Towers – Midtown

EASTBOUND to North Shore Towers

On Street/At Street		Proposal Note
1	6 Av/W 36 St	Кеер
2	6 Av/W 42 St	Кеер
3	6 Av/W 45 St	Кеер
4	6Av/W49St	Кеер
5	6 Av/W 55 St	Кеер
6	E 57 St/Madison Av	Кеер
7	E 57 St/Lexington Av	Кеер
	Union Tpke/Main St	Stop will continue to be served on the weekend
	Union Tpke/150 St	Stop will continue to be served on the weekend
	Union Tpke/Parsons Blvd	Stop will continue to be served on the weekend
	Union Tpke/164 St	Stop will continue to be served on the weekend
	Union Tpke/168 St	Stop will continue to be served on the weekend
	Union Tpke/Utopia Pkwy	Stop will continue to be served on the weekend
8	Union Tpke/Chevy Chase St	Кеер
9	Union Tpke/193 St	Кеер
10	Union Tpke/211St	Кеер
11	Union Tpke/Bell Blvd	Кеер
12	Union Tpke/226 St	Кеер
13	Union Tpke/234 St	Кеер
14	Union Tpke/248 St	Кеер
15	Union Tpke/252 St	Кеер
16	Union Tpke/260 St	Кеер
17	Union Tpke/265 St	Кеер
18	Union Tpke/271St	Кеер
19	Lakeville Rd/LIJ Medical Center	Кеер
20	Grand Central Pkwy/North Shore Towers	Кеер

WESTBOUND to Midtown

1	Grand Central Pkwy/North Shore Towers	Кеер
2	Lakeville Rd/LIJ Medical Center	Кеер
3	Union Tpke/Hewlett St	Кеер
4	Union Tpke/265 St	Кеер
5	Union Tpke/260 St	Кеер
6	Union Tpke/Little Neck Pkwy	Кеер
7	Union Tpke/248 St	Кеер
	Union Tpke/Winchester Blvd	Removed to improve speed & reliability

EASTBOUND to North Shore Towers

On Street/At Street		Proposal Note
8	Union Tpke/235 St	Кеер
9	Union Tpke/226 St	Кеер
10	Union Tpke/Bell Blvd	Кеер
11	Union Tpke/211St	Кеер
12	Union Tpke/193 St	Кеер
	Union Tpke/188 St	Removed to improve speed & reliability
13	Union Tpke/187 St	Added at existing bus stop
	Union Tpke/Utopia Pkwy	Stop will continue to be served on the weekend
	Union Tpke/168 St	Stop will continue to be served on the weekend
	Union Tpke/164 St	Stop will continue to be served on the weekend
	Union Tpke/Parsons Blvd	Stop will continue to be served on the weekend
	Union Tpke/153 St	Stop will continue to be served on the weekend
	Union Tpke/Main St	Stop will continue to be served on the weekend
14	E 34 St/3 Av	Кеер
15	E 34 St/Park Av	Кеер
16	W34St/5Av	Кеер
17	6Av/W36St	Кеер
18	6 Av/W 42 St	Кеер
19	6 Av/W 45 St	Кеер
20	6 Av/W 49 St	Кеер
21	6 Av/W 55 St	Кеер
22	E 57 St/Madison Av	Кеер
23	E 57 St/Lexington Av	Кеер

QM7 Fresh Meadows – Downtown

PROPOSED ROUTE SUMMARY

The QM7 will maintain its existing routing with a new stop at E 34 St/1 Av to serve east side employment centers.

What's changed since the Proposed Final Plan?

Minor stop balancing

EXISTING ROUTES

QM7

AVERAGE STOP SPACING Existing: 1,342 ft

Proposed: 1,410 ft

PROPOSED FREQUENCIES* AND HOURS OF OPERATION

	Service	e Span	AM Peak	Midday	PM Peak	Evening	Late Evening
WEEKDAY			6 am - 9 am	9 am - 3 pm	3 pm - 7 pm	7 pm - 9 pm	9 pm - 12 pm
Existing	WB: 5:40 AM - 9:20 AM	EB: 2:15 PM - 7:15 PM	11	-	27	60	-
Proposed	WB: 5:40 AM - 9:20 AM	EB: 2:15 PM - 7:15 PM	11	-	27	60	-
SATURDAY							
Existing	-	-	-	-	-	-	-
Proposed	-	-	-	-	-	-	-
SUNDAY							
Existing	-	-	-	-	-	-	-
Proposed	-	-	-	-	-	-	-

*Frequencies indicate how often the bus arrives on average in the peak direction in minutes.

no change added service reduced service

QM7 Fresh Meadows – Downtown



QM7 Fresh Meadows – Downtown



QM7 Fresh Meadows – Downtown

EASTBOUND to Fresh Meadows

On Street/At Street		Proposal Note
1	Pearl St/Peck Slip	Кеер
2	Water St/Maiden Ln	Кеер
3	Water St/Gouverneur Ln	Кеер
4	Water St/Broad St	Кеер
5	State St/Battery Pl	Кеер
6	Trinity PI/Morris St	Кеер
7	Trinity PI/Thames St	Кеер
8	Church St/Fulton St	Кеер
9	Park Row/Beekman St	Кеер
10	Frankfort St/Pearl St	Кеер
11	E34St/1Av	Added at existing bus stop
12	Union Tpke/Main St	Кеер
13	Union Tpke/150 St	Кеер
14	Union Tpke/Parsons Blvd	Кеер
15	Union Tpke/164 St	Кеер
16	Union Tpke/168 St	Кеер
17	Union Tpke/Utopia Pkwy	Кеер
18	Union Tpke/Chevy Chase St	Кеер
	188 St/75 Av	Removed to improve speed and reliability
19	188 St/73 Av	Кеер
20	188 St/69 Av	Кеер
21	188 St/64 Av	Кеер

WESTBOUND to Downtown

1	188 St/64 Av	Кеер
2	188 St/186 Ln	Кеер
3	188 St/73 Av	Кеер
	188 St/75 Av	Removed to improve speed and reliability
4	Union Tpke/187 St	Кеер
5	Union Tpke/Utopia Pkwy	Кеер
6	Union Tpke/168 St	Кеер
7	Union Tpke/164 St	Кеер
8	Union Tpke/Parsons Blvd	Кеер
9	Union Tpke/153 St	Кеер
10	Union Tpke/Main St	Кеер
11	E34St/1Av	Added at existing bus stop
12	Pearl St/Peck Slip	Кеер
13	Water St/Maiden Ln	Кеер

WESTBOUND to Downtown

On	Street/At Street	Proposal Note
14	Water St/Gouverneur Ln	Кеер
15	Water St/Broad St	Кеер
16	State St/Battery Pl	Кеер
17	Trinity Pl/Morris St	Кеер
18	Trinity PI/Thames St	Кеер
19	Church St/Vesey St	Кеер
20	Park Row/Beekman St	Кеер
21	FrankfortSt/PearlSt	Кеер

QNB Glen Oaks – Downtown

PROPOSED ROUTE SUMMARY

The QM8 will maintain its existing routing with a new stop at E 34 St/1 Av to serve east side employment centers. Service spans will be adjusted to match ridership patterns but the number of QM8 trips will stay the same. Existing super express trips from Downtown will be maintained.

What's changed since the Proposed Final Plan?

Minor stop balancing

EXISTING ROUTES

QM8 AVERAGE STOP SPACING Existing: 1,224 ft Proposed: 1,493 ft

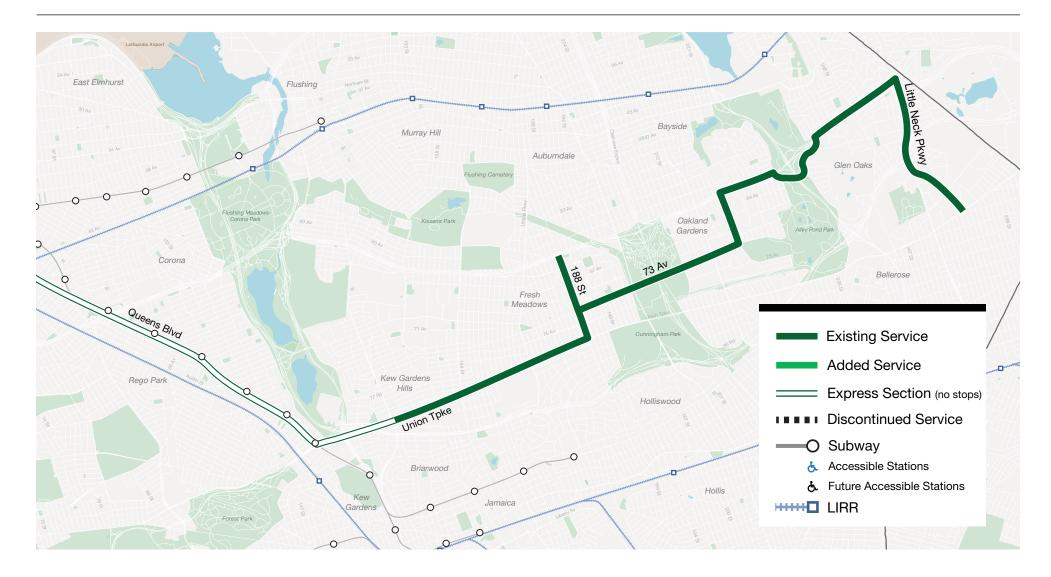
PROPOSED FREQUENCIES* AND HOURS OF OPERATION

	Service Span		AM Peak	Midday	PM Peak	Evening	Late Evening
WEEKDAY			6 am - 9 am	9 am - 3 pm	3 pm - 7 pm	7 pm - 9 pm	9 pm - 12 pm
Existing	WB: 5:57 AM - 7:37 AM	EB: 4:35 PM - 7:30 PM	15	-	18	30	-
Proposed	WB: 6:00 AM - 7:35 AM	EB: 4:35 PM - 7:30 PM	13	-	18	30	-
SATURDAY							
Existing	-	-	-	-	-	-	-
Proposed	-	-	-	-	-	-	-
SUNDAY							
Existing	-	-	-	-	-	-	-
Proposed	-	-	-	-	-	-	-

*Frequencies indicate how often the bus arrives on average in the peak direction in minutes.

no change added service reduced service

QN8 Glen Oaks – Downtown



QM8 Glen Oaks – Downtown



QM8 Glen Oaks – Downtown

EASTBOUND to Glen Oaks

On	Street/At Street	Proposal Note
1	Pearl St/Peck Slip	Кеер
2	Water St/Maiden Ln	Кеер
3	Water St/Gouverneur Ln	Кеер
4	Water St/Broad St	Кеер
5	State St/Battery Pl	Кеер
6	Trinity PI/Morris St	Кеер
7	Trinity PI/Thames St	Кеер
8	Church St/Fulton St	Кеер
9	Park Row/Beekman St	Кеер
10	Frankfort St/Pearl St	Кеер
11	E34St/1Av	Added at existing bus stop
12	Union Tpke/Main St	Кеер
13	Union Tpke/150 St	Кеер
14	Union Tpke/Parsons Blvd	Кеер
15	Union Tpke/164 St	Кеер
16	Union Tpke/168 St	Кеер
17	Union Tpke/Utopia Pkwy	Кеер
18	Union Tpke/Chevy Chase St	Кеер
	188 St/75 Av	Removed to improve speed and reliability
19	188 St/73 Av	Кеер
20	73 Av/192 St	Кеер
21	73 Av/197 St	Кеер
22	73 Av/210 St	Кеер
23	73 Av/213 St	Кеер
24	73 Av/Bell Blvd	Кеер
25	73 Av/220 St	Кеер
26	Springfield Blvd/69 Av	Кеер
27	Springfield Blvd/67 Av	Кеер
	Springfield Blvd/64 Av	Removed to improve speed & reliability
28	Springfield Blvd/Horace Harding Expwy S	Кеер
	Horace Harding Expwy/224 St	Removed to improve speed & reliability
29	Horace Harding Expwy/Cloverdale Blvd	Кеер
30	Horace Harding Expwy/231St	Кеер
31	Douglaston Pkwy/65 Av	Кеер
32	Douglaston Pkwy/Douglaston Plaza	Кеер

EASTBOUND to Glen Oaks

On	Street/At Street	Proposal Note
	Horace Harding Expwy/Douglaston Pkwy	Removed to improve speed & reliability
	Horace Harding Expwy/244 St	Removed to improve speed & reliability
	Horace Harding Expwy/246 Pl	Removed to improve speed & reliability
33	Horace Harding Expwy/Marathon Pkwy	Кеер
	Horace Harding Expwy/251 St	Removed to improve speed & reliability
34	Horace Harding Expwy/Little Neck Pkwy	Кеер
35	Little Neck Pkwy/58 Av	Кеер
36	Little Neck Pkwy/61Av	Кеер
37	Little Neck Pkwy/Cullman Av	Кеер
	Little Neck Pkwy/Grand Central Pkwy	Removed to improve speed & reliability
38	260 St/Little Neck Pkwy	Кеер
	260 St/73 Av	Removed to improve speed & reliability
39	260 St/74 Av	Кеер
40	Union Tpke/260 St	Кеер

WESTBOUND to Downtown

		1
1	260 St/Union Tpke	Кеер
2	260 St/74 Av	Кеер
	260 St/73 Av	Removed to improve speed & reliability
3	260 St/Little Neck Pkwy	Кеер
	Little Neck Pkwy/Grand Central Pkwy	Removed to improve speed & reliability
4	Little Neck Pkwy/255 St	Кеер
5	Little Neck Pkwy/61Av	Кеер
6	Little Neck Pkwy/58 Av	Кеер
7	Horace Harding Expwy/Little Neck Pkwy	Кеер
8	Horace Harding Expwy/Marathon Pkwy	Кеер
9	Douglaston Pkwy/61 Av	Кеер
10	Douglaston Pkwy/65 Av	Кеер
11	West Alley Rd/233 St	Кеер
12	Horace Harding Expwy/Cloverdale Blvd	Кеер
13	Springfield Blvd/Horace Harding Expwy S	Кеер
14	Springfield Blvd/67 Av	Кеер
15	Springfield Blvd/73 Av	Кеер
	73 Av/218 St	Removed to improve speed & reliability
16	73 Av/Bell Blvd	Кеер

WESTBOUND to Downtown

On Street/At Street		Proposal Note
17	73 Av/213 St	Кеер
18	73 Av/210 St	Кеер
19	73 Av/198 St	Кеер
20	73 Av/193 St	Кеер
21	188 St/73 Av	Кеер
	188 St/75 Av	Removed to improve speed and reliability
22	Union Tpke/187 St	Кеер
23	Union Tpke/Utopia Pkwy	Кеер
24	Union Tpke/168 St	Кеер
25	Union Tpke/164 St	Кеер
26	Union Tpke/Parsons Blvd	Кеер
27	Union Tpke/153 St	Кеер
28	Union Tpke/Main St	Кеер
29	E34St/1Av	Added at existing bus stop
30	Pearl St/Peck Slip	Кеер
31	Water St/Maiden Ln	Кеер
32	Water St/Gouverneur Ln	Кеер
33	Water St/Broad St	Кеер
34	State St/Battery Pl	Кеер
35	Trinity Pl/Morris St	Кеер
36	Trinity PI/Thames St	Кеер
37	Church St/Fulton St	Кеер
38	Park Row/Beekman St	Кеер
39	Frankfort St/Pearl St	Кеер

QM10 LeFrak City – Midtown via 6th Avenue

PROPOSED ROUTE SUMMARY

The QM10 will maintain its existing routing between LeFrak City and Midtown Manhattan. PM peak frequencies will decrease and service spans will be adjusted to match ridership patterns.

What's changed since the Proposed Final Plan?

No changes

EXISTING ROUTES

AVERAGE STOP SPACING Existing: 1,211 ft

Proposed: 1,279 ft

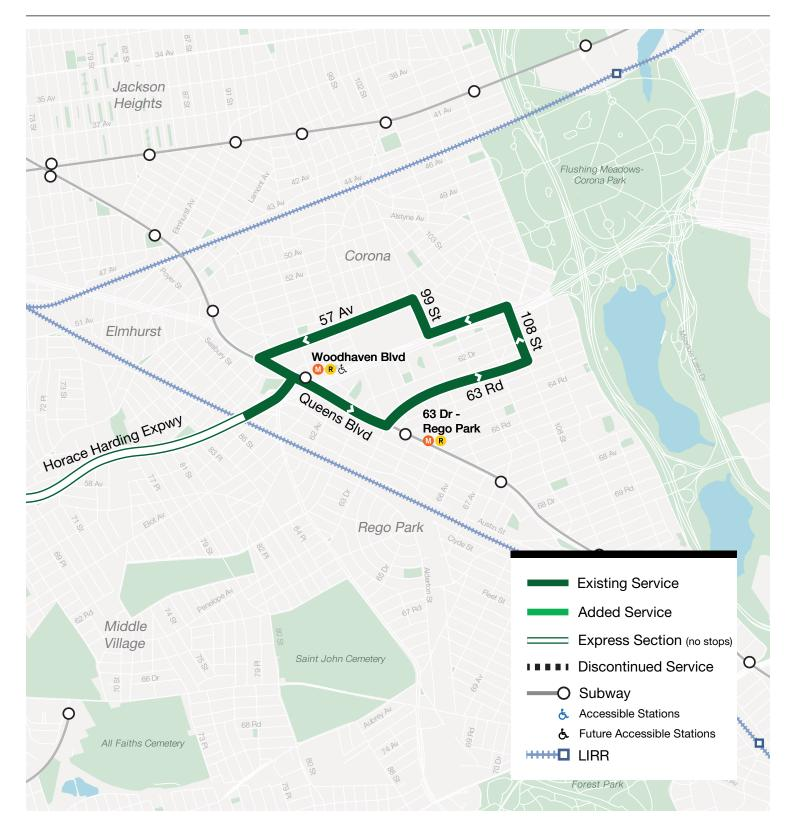
PROPOSED FREQUENCIES* AND HOURS OF OPERATION

	Service Span		AM Peak	Midday	PM Peak	Evening	Late Evening
WEEKDAY			6 am - 9 am	9 am - 3 pm	3 pm - 7 pm	7 pm - 9 pm	9 pm - 12 pm
Existing	WB: 6:30 AM - 10:00 AM	EB: 3:45 PM - 6:45 PM	36	-	34	-	-
Proposed	WB: 6:30 AM - 9:30 AM	EB: 3:45 PM - 6:45 PM	36	-	40	-	-
SATURDAY							
Existing	-	-	-	-	-	-	-
Proposed	-	-	-	-	-	-	-
SUNDAY							
Existing	-	-	-	-	-	-	-
Proposed	-	-	-	-	-	-	-

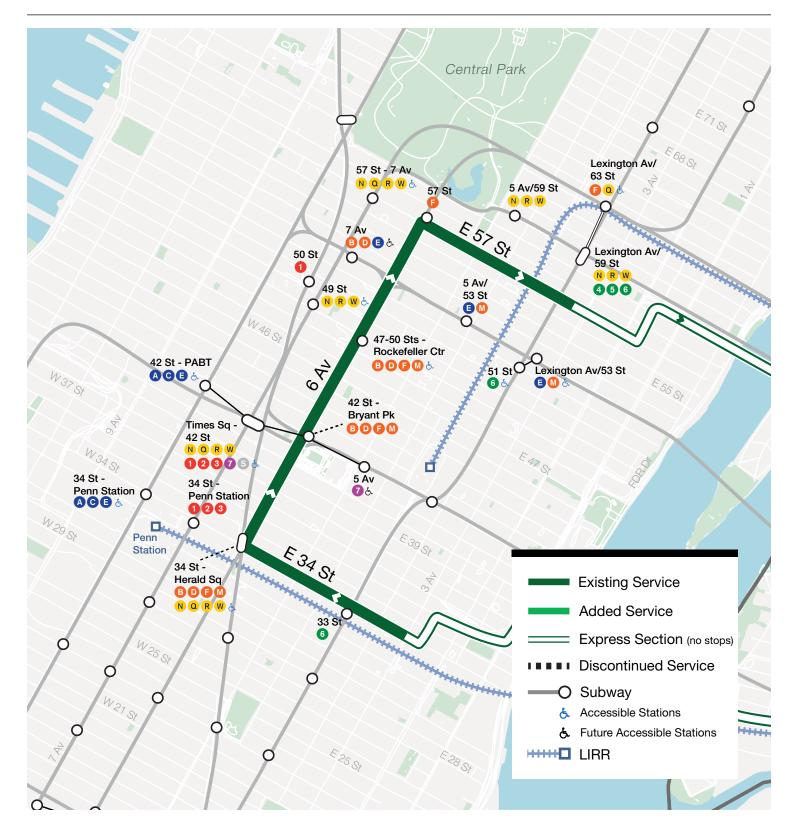
*Frequencies indicate how often the bus arrives on average in the peak direction in minutes.

no change added service reduced service

QN10 LeFrak City – Midtown via 6th Avenue



QN10 LeFrak City – Midtown via 6th Avenue



QM10 LeFrak City – Midtown

EASTBOUND to LeFrak City

On	Street/At Street	Proposal Note
1	E34St/3Av	Кеер
2	E 34 St/Park Av	Кеер
3	W34St/5Av	Кеер
4	6 Av/W 35 St	Кеер
5	6 Av/W 37 St	Кеер
6	6 Av/W 43 St	Кеер
7	6 Av/W 50 St	Кеер
8	6 Av/W 56 St	Кеер
9	E57St/5Av	Кеер
10	E57St/3Av	Кеер
11	Woodhaven Blvd/Booth St	Кеер
12	63 Rd/Queens Blvd	Кеер
13	63 Rd/98 Pl	Кеер
14	63 Rd/102 St	Кеер
15	108 St/63 Rd	Кеер
16	108 St/62 Dr	Кеер
17	Horace Harding Expwy/Westside Av	Кеер
18	99 St/60 Av	Кеер
19	57 Av/99 St	Кеер
20	57 Av/98 St	Кеер
	57 Av/97 St	Removed to improve speed & reliability
21	Junction Blvd/57 Av	Кеер

WESTBOUND to Midtown

1	63 Rd/98 Pl	Кеер
2	63 Rd/102 St	Кеер
3	108 St/63 Rd	Кеер
4	108 St/62 Dr	Кеер
5	Horace Harding Expwy/Westside Av	Кеер
6	99 St/60 Av	Кеер
7	57 Av/99 St	Кеер
8	57 Av/98 St	Кеер
	57 Av/97 St	Removed to improve speed & reliability
9	57 Av/Junction Blvd	Кеер
10	57 Av/92 St	Кеер
11	Woodhaven Blvd/Hoffman Dr	Кеер
12	E34St/3Av	Кеер
13	E 34 St/Park Av	Кеер

EASTBOUND to LeFrak City

On	Street/At Street	Proposal Note
14	W 34 St/5 Av	Кеер
15	6 Av/W 35 St	Кеер
16	6Av/W37St	Кеер
17	6 Av/W 43 St	Кеер
18	6 Av/W 50 St	Кеер
19	6 Av/W 56 St	Кеер
20	E 57 St/5 Av	Кеер
21	E57St/3Av	Кеер

QM11 Forest Hills – Downtown

PROPOSED ROUTE SUMMARY

The QM11 will maintain its existing Manhattan-bound routing. Queensbound service will be streamlined through Forest Hills to provide a more direct travel path. The route will have a new stop at E 34 St/1 Av to serve east side employment centers.

What's changed since the Proposed Final Plan?

Revised Queens-bound routing in response to public feedback

EXISTING ROUTES QM11 AVERAGE STOP SPACING Existing: 1,456 ft Proposed: 1,365 ft

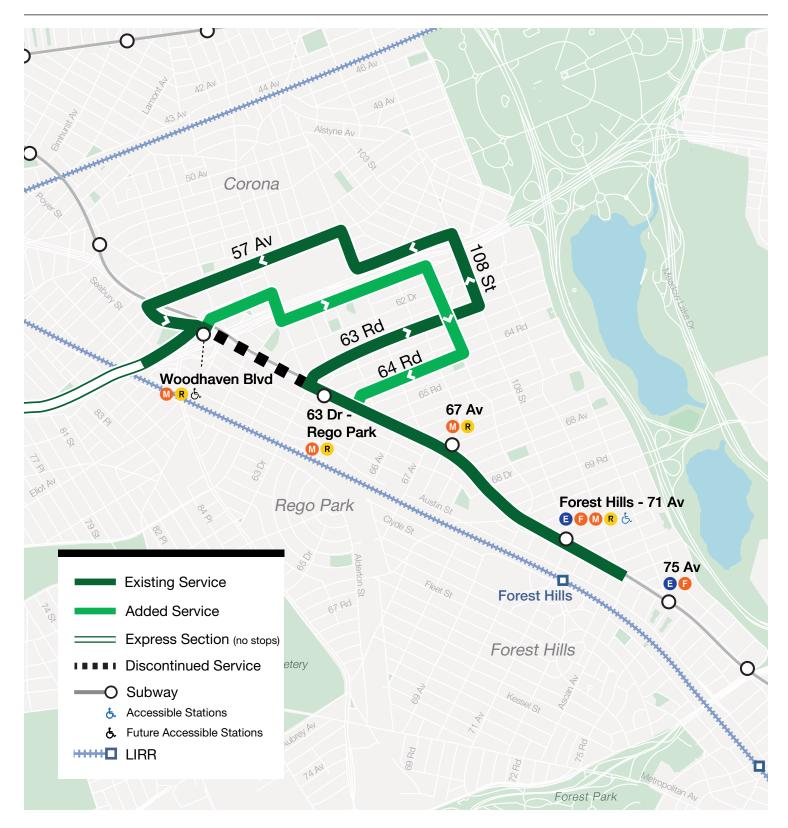
PROPOSED FREQUENCIES* AND HOURS OF OPERATION

	Service Span		AM Peak	Midday	PM Peak	Evening	Late Evening
WEEKDAY			6 am - 9 am	9 am - 3 pm	3 pm - 7 pm	7 pm - 9 pm	9 pm - 12 pm
Existing	WB: 6:30 AM - 9:30 AM	EB: 3:40 PM - 7:00 PM	18		30	60	
-				-			-
Proposed	WB: 6:30 AM - 9:30 AM	EB: 3:40 PM - 7:00 PM	18	-	30	60	-
SATURDAY	SATURDAY						
Existing	-	-	-	-	-	-	-
Proposed	-	-	-	-	-	-	-
SUNDAY							
Existing	-	-	-	-	-	-	-
Proposed	-	-	-	-	-	-	-

*Frequencies indicate how often the bus arrives on average in the peak direction in minutes.

no change added service reduced service

QM11 Forest Hills – Downtown



QM11 Forest Hills – Downtown



QM11 Forest Hills – Downtown

EASTBOUND to Forest Hills

On	Street/At Street	Proposal Note
1	Pearl St/Peck Slip	Кеер
2	Water St/John St	Кеер
3	Water St/Gouverneur Ln	Кеер
4	Water St/Broad St	Кеер
5	State St/Battery Pl	Кеер
6	Trinity PI/Morris St	Кеер
7	Trinity PI/Thames St	Кеер
8	Church St/Fulton St	Кеер
9	Park Row/Beekman St	Кеер
10	FrankfortSt/PearlSt	Кеер
11	E34St/1Av	Added at existing bus stop
12	Woodhaven Blvd/Booth St	Кеер
13	59 Av/92 St	Added at existing bus stop
14	Junction Blvd/59 Av	Added at existing bus stop
15	Horace Harding Expwy/97 St	Added at existing bus stop
16	Horace Harding Expwy/99 St	Added at existing bus stop
17	Yellowstone Blvd/62 Rd	Added at existing bus stop
18	Yellowstone Blvd/63 Dr	Added at existing bus stop
19	64 Rd/102 St	New stop location
20	98 St/65 Av	New stop location
	Queens Blvd/63 Dr	Removed due to new routing
21	Queens Blvd/67 Av	Кеер
22	Queens Blvd/Yellowstone Blvd	Added at existing bus stop
23	Queens Blvd/Ascan Av	Added at existing bus stop
	Queens Blvd/72 Dr	Removed due to new routing
	Queens Blvd/70 Av	Removed due to new routing
	63 Rd/Queens Blvd	Removed due to new routing
	63 Rd/98 Pl	Removed due to new routing
	63 Rd/102 St	Removed due to new routing
	108 St/63 Rd	Removed due to new routing
	108 St/62 Dr	Removed due to new routing
	Horace Harding Expwy/Westside Av	Removed due to new routing
	99 St/60 Av	Removed due to new routing
	57 Av/99 St	Removed due to new routing
	57 Av/98 St	Removed due to new routing
	Junction Blvd/57 Av	Removed due to new routing

WESTBOUND to Downtown

EASTBOUND to Forest Hills

On	Street/At Street	Proposal Note
1	Queens Blvd/72 Dr	Кеер
2	Queens Blvd/70 Av	Кеер
3	Queens Blvd/67 Av	Кеер
4	63 Rd/Queens Blvd	Кеер
5	63 Rd/98 Pl	Кеер
6	63 Rd/102 St	Кеер
7	108 St/63 Rd	Кеер
8	108 St/62 Dr	Кеер
9	Horace Harding Expwy/Westside Av	Кеер
10	99 St/60 Av	Кеер
11	57 Av/99 St	Кеер
12	57 Av/98 St	Кеер
	57 Av/97 St	Removed due to new routing
13	57 Av/Junction Blvd	Кеер
14	57 Av/92 St	Кеер
15	Woodhaven Blvd/Hoffman Dr	Кеер
16	E34St/1Av	Added at existing bus stop
17	Pearl St/Peck Slip	Кеер
18	Water St/John St	Кеер
19	Water St/Gouverneur Ln	Кеер
20	Water St/Broad St	Кеер
21	State St/Battery Pl	Кеер
22	Trinity PI/Morris St	Кеер
23	Trinity PI/Thames St	Кеер
24	Church St/Fulton St	Кеер
25	Park Row/Beekman St	Кеер
26	FrankfortSt/PearlSt	Кеер

QM12 Forest Hills – Midtown via 6th Avenue

PROPOSED ROUTE SUMMARY

The QM12 will be shortened to Metropolitan Av/71 Rd due to low ridership. Service on the discontinued segment will be provided by the Q23 and QM15. Frequencies will decrease slightly to match ridership patterns.

What's changed since the Proposed Final Plan?

9

Minor stop balancing

Restored service on Metropolitan Av in response to public feedback

EXISTING ROUTES

QM12

AVERAGE STOP SPACING Existing: 1,407 ft Proposed: 1,500 ft

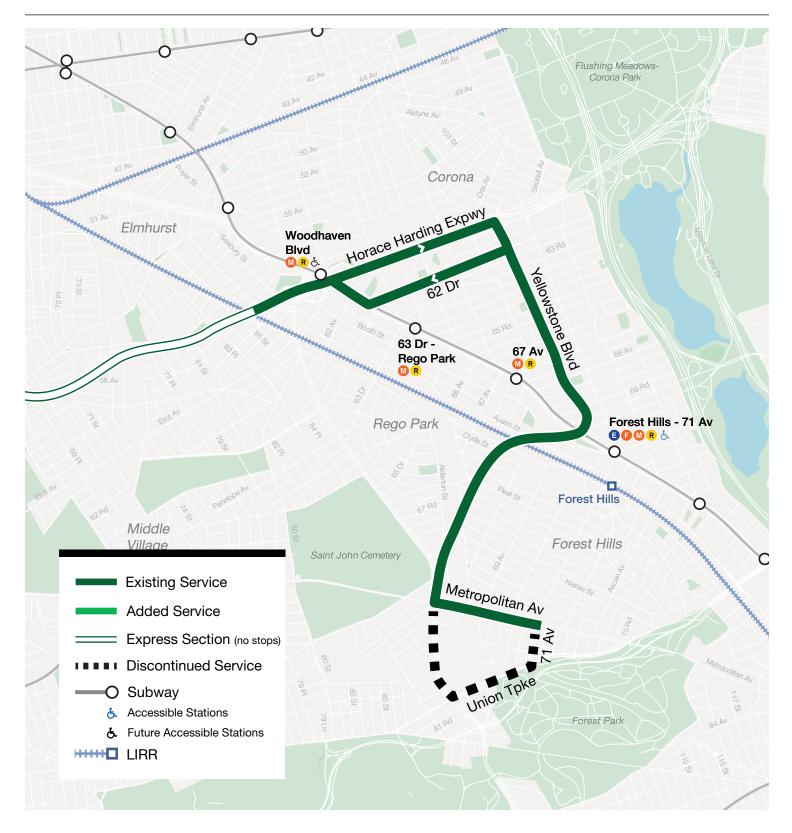
PROPOSED FREQUENCIES* AND HOURS OF OPERATION

	Service Span		AM Peak	Midday	PM Peak	Evening	Late Evening
WEEKDAY			6 am - 9 am	9 am - 3 pm	3 pm - 7 pm	7 pm - 9 pm	9 pm - 12 pm
Existing	WB: 6:30 AM - 10:00 AM	EB: 3:50 PM - 6:50 PM	26	-	34	-	-
Proposed	WB: 6:30 AM - 10:00 AM	EB: 3:50 PM - 6:50 PM	30	-	48	-	-
SATURDAY							
Existing	-	-	-	-	-	-	-
Proposed	-	-	-	-	-	-	-
SUNDAY							
Existing	-	-	-	-	-	-	-
Proposed	-	-	-	-	-	-	-

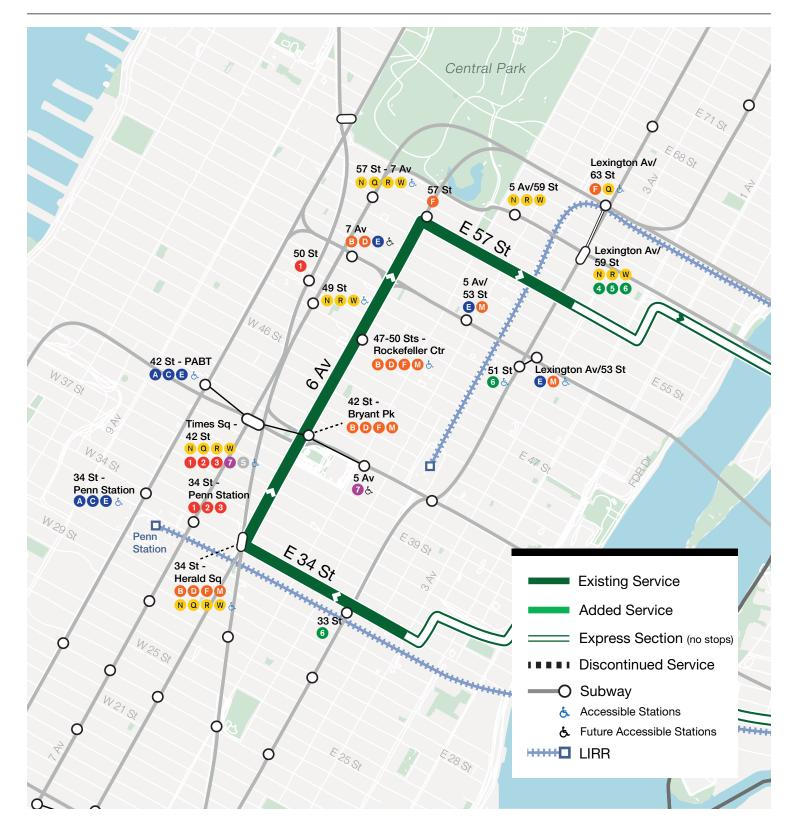
*Frequencies indicate how often the bus arrives on average in the peak direction in minutes.

no change added service reduced service

QN12 Forest Hills – Midtown via 6th Avenue



QN12 Forest Hills – Midtown via 6th Avenue



QM12 Forest Hills – Midtown

EASTBOUND to Forest Hills

On	Street/At Street	Proposal Note		
1	E34St/3Av	Кеер		
2	E34St/ParkAv	Кеер		
3	W 34 St/5 Av	Кеер		
4	6Av/W35St	Кеер		
5	6Av/W37St	Кеер		
6	6Av/W43St	Кеер		
7	6 Av/W 50 St	Кеер		
8	6 Av/W 56 St	Кеер		
9	E57St/5Av	Кеер		
10	E57St/3Av	Кеер		
11	Woodhaven Blvd/Booth St	Кеер		
12	Horace Harding Expwy/97 St	Added at existing bus stop		
	Horace Harding Expwy/98 St	Removed to improve speed & reliability		
13	Horace Harding Expwy/99 St	Added at existing bus stop		
14	Yellowstone Blvd/62 Rd	Кеер		
15	Yellowstone Blvd/63 Dr	Кеер		
16	Yellowstone Blvd/65 Av	Кеер		
17	Yellowstone Blvd/67 Av	Кеер		
18	Yellowstone Blvd/68 Av	Кеер		
19	Yellowstone Blvd/69 Av	Кеер		
20	Yellowstone Blvd/Queens Blvd	Кеер		
	Yellowstone Blvd/Austin St	Removed to improve speed & reliability		
21	Yellowstone Blvd/Burns St	Кеер		
	Yellowstone Blvd/Groton St	Removed due to new routing		
22	Yellowstone Blvd/Kessel St	Кеер		
	Yellowstone Blvd/Alderton St	Removed to improve speed & reliability		
23	Metropolitan Av/Woodhaven Blvd	Added at existing bus stop		
	Metropolitan Av/Selfridge St	Removed to improve speed & reliability		
	Metropolitan Av/70 Rd	Removed to improve speed & reliability		
24	Metropolitan Av/71Rd	Added at existing bus stop		
	Union Tpke/Crescent Apartments	Removed due to new routing		

WESTBOUND to Midtown

	Metropolitan Av/71Rd	Removed due to new routing
1	Metropolitan Av/71 Av	Added at existing bus stop
	Union Tpke/Crescent Apartments	Removed due to new routing
2	Metropolitan Av/Alderton St	Added at existing bus stop
	Woodhaven Blvd/Metropolitan Av	Removed due to new routing

EASTBOUND to Forest Hills

On Street/At Street		Proposal Note		
	Yellowstone Blvd/68 Rd	Removed due to new routing		
3	Yellowstone Blvd/Juno St	Кеер		
	Yellowstone Blvd/Groton St	Removed to improve speed & reliability		
4	Yellowstone Blvd/Clyde St	Кеер		
5	Yellowstone Blvd/Gerard Pl	Кеер		
6	Yellowstone Blvd/69 Av	Кеер		
7	Yellowstone Blvd/68 Av	Кеер		
8	Yellowstone Blvd/67 Av	Кеер		
9	Yellowstone Blvd/64 Rd	Кеер		
10	62 Dr/Yellowstone Blvd	Кеер		
11	62 Dr/98 St	Кеер		
12	Woodhaven Blvd/Hoffman Dr	Кеер		
13	E34St/3Av	Кеер		
14	E34St/ParkAv	Кеер		
15	W 34 St/5 Av	Кеер		
16	6 Av/W 35 St	Кеер		
17	6 Av/W 37 St	Кеер		
18	6 Av/W 43 St	Кеер		
19	6 Av/W 50 St	Кеер		
20	6 Av/W 56 St	Кеер		
21	E57St/5Av	Кеер		
22	E57St/3Av	Кеер		

QN15 Howard Beach – Midtown via 6th Avenue

PROPOSED ROUTE SUMMARY

The QM15 will maintain its existing routing between Howard Beach and Midtown Manhattan. Weekday frequencies will change slightly to match ridership patterns.

What's changed since the Proposed Final Plan?

Restored Manhattan-bound stop at 157 Av/Cross Bay Blvd due to operational considerations

EXISTING ROUTES

QM15

AVERAGE STOP SPACING Existing: 1.808 ft

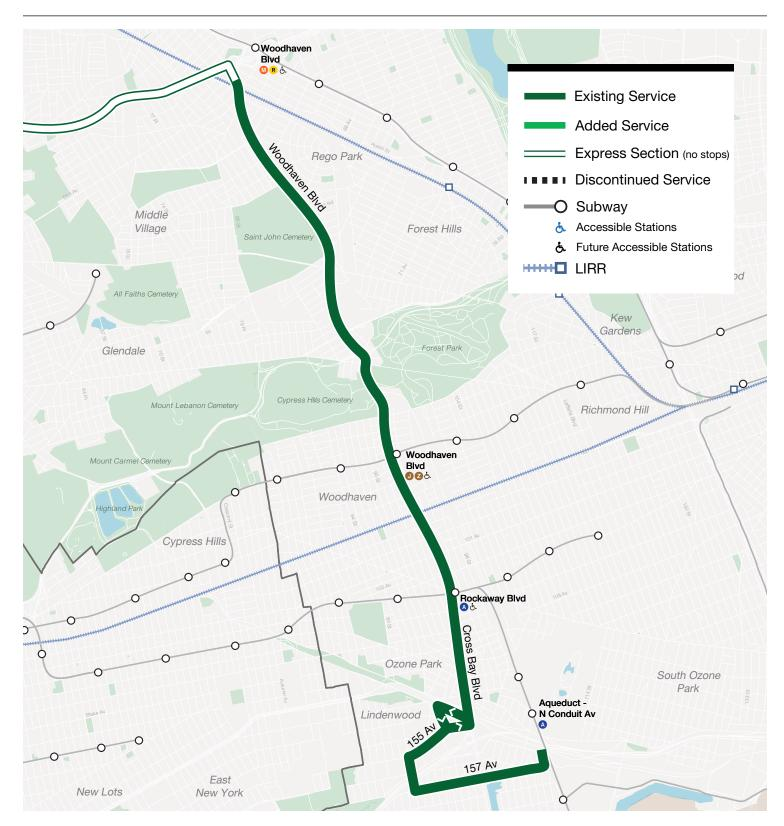
Proposed: 1,883 ft

PROPOSED FREQUENCIES* AND HOURS OF OPERATION

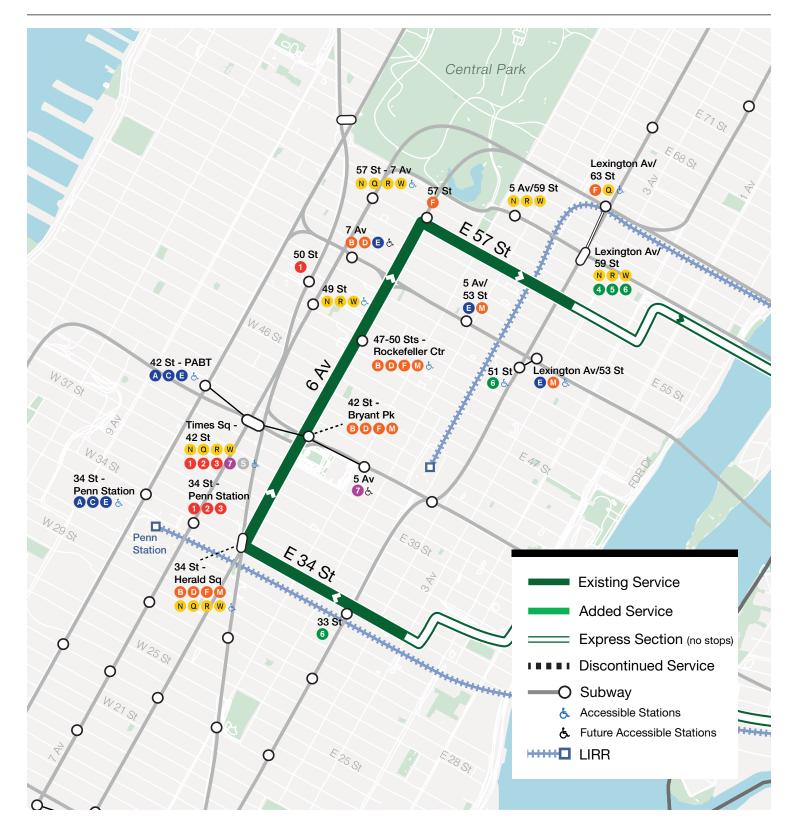
	Service Span		AM Peak	Midday	PM Peak	Evening	Late Evening
WEEKDAY			6 am - 9 am	9 am - 3 pm	3 pm - 7 pm	7 pm - 9 pm	9 pm - 12 pm
Existing	WB: 5:40 AM - 6:00 PM	EB: 10:00 AM - 11:15 PM	9	60	15	40	60
Proposed	WB: 5:40 AM - 6:00 PM	EB: 10:00 AM - 11:15 PM	9	51	18	40	60
SATURDAY							
Existing	WB: 7:00 AM - 6:00 PM	EB: 8:40 AM - 7:40 PM	60	60	60	60	-
Proposed	WB: 7:00 AM - 6:00 PM	EB: 8:40 AM - 7:40 PM	60	60	60	60	-
SUNDAY							
Existing	-	-	-	-	-	-	-
Proposed	-	-	-	-	-	-	-

*Frequencies indicate how often the bus arrives on average in the peak direction in minutes.

QN15 Howard Beach – Midtown via 6th Avenue



QN15 Howard Beach – Midtown via 6th Avenue



QM15 Howard Beach – Midtown

EASTBOUND to to Howard Beach

On	Street/At Street	Proposal Note
1	E34St/3Av	Кеер
2	E34St/ParkAv	Кеер
3	W34St/5Av	Кеер
4	6 Av/W38 St	Кеер
5	6 Av/W 44 St	Кеер
6	6 Av/W 51 St	Кеер
7	6 Av/W 57 St	Кеер
8	E 57 St/Madison Av	Кеер
9	E57St/3Av	Кеер
10	Woodhaven Blvd/61Rd	Кеер
11	Woodhaven Blvd/Penelope Av	Кеер
12	Woodhaven Blvd/Metropolitan Av	Кеер
13	Woodhaven Blvd/81Av	Кеер
14	Woodhaven Blvd/Forest Park Dr	Кеер
15	Woodhaven Blvd/Jamaica Av	Кеер
16	Woodhaven Blvd/Atlantic Av	Кеер
17	Woodhaven Blvd/101 Av	Кеер
18	Cross Bay Blvd/Liberty Av	Кеер
19	Cross Bay Blvd/Pitkin Av	Кеер
	153 Av/151 Av	Removed to improve speed & reliability
20	155 Av/89 St	Кеер
21	84 St/155 Av	Кеер
22	84 St/157 Av	Кеер
23	157 Av/89 St	Кеер
24	157 Av/Cross Bay Blvd	Кеер
25	157 Av/99 St	Кеер
26	102 St/157 Av	Кеер

1	102 St/157 Av	Кеер
2	157 Av/Cohancy St	Кеер
3	157 Av/Cross Bay Blvd	Кеер
4	157 Av/89 St	Кеер
5	157 Av/84 St	Кеер
6	84 St/155 Av	Кеер
7	155 Av/89 St	Кеер
8	89 St/151 Av	Кеер
9	Cross Bay Blvd/Pitkin Av	Кеер

EASTBOUND to to Howard Beach

On	Street/At Street	Proposal Note
10	Cross Bay Blvd/Rockaway Blvd	Кеер
11	Woodhaven Blvd/101 Av	Кеер
12	Woodhaven Blvd/Atlantic Av	Кеер
13	Woodhaven Blvd/Jamaica Av	Кеер
14	Woodhaven Blvd/Forest Park Dr	Кеер
15	Woodhaven Blvd/81Rd	Кеер
16	Woodhaven Blvd/Metropolitan Av	Кеер
17	Woodhaven Blvd/63 Dr	Кеер
18	Woodhaven Blvd/Alderton St	Кеер
19	E34St/3Av	Кеер
20	E34St/ParkAv	Кеер
21	W34St/5Av	Кеер
22	6 Av/W 38 St	Кеер
23	6 Av/W 44 St	Кеер
24	6Av/W51St	Кеер
25	6Av/W57St	Кеер
26	E 57 St/Madison Av	Кеер
27	E57St/3Av	Кеер

QN16 Rockaways West – Midtown via 6th Avenue

PROPOSED ROUTE SUMMARY

The QM16 will maintain its existing routing between the Rockaways and Midtown Manhattan. PM peak frequencies will decrease slightly due to low ridership.

What's changed since the Proposed Final Plan?

No changes

EXISTING ROUTES QM16 AVERAGE STOP SPACING Existing: 1,886 ft Proposed: 1,912 ft

PROPOSED FREQUENCIES* AND HOURS OF OPERATION

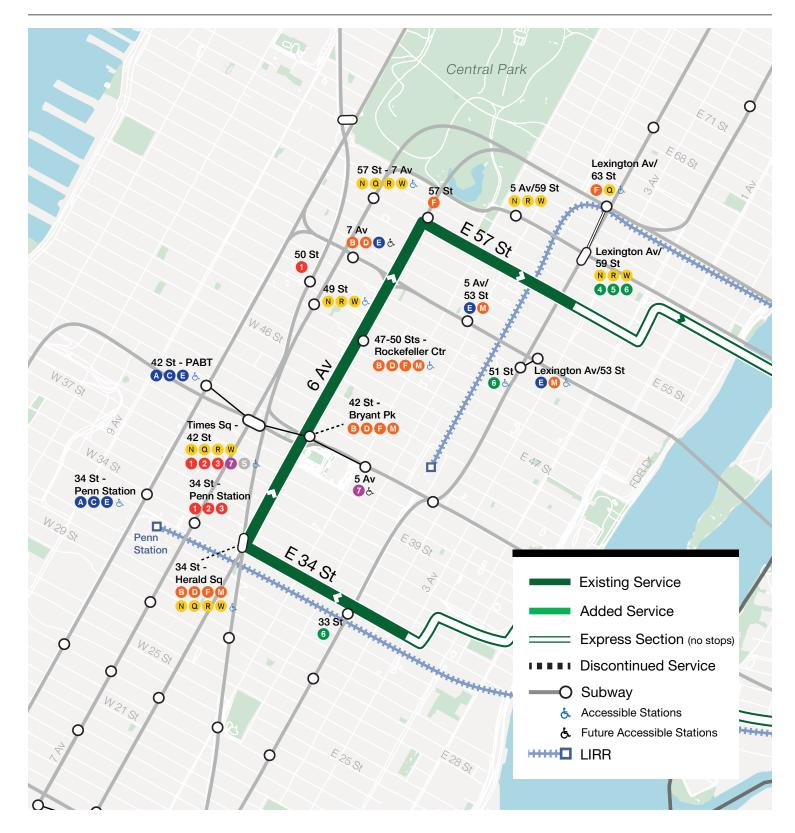
	Service Span		AM Peak	Midday	PM Peak	Evening	Late Evening
WEEKDAY			6 am - 9 am	9 am - 3 pm	3 pm - 7 pm	7 pm - 9 pm	9 pm - 12 pm
Existing	WB: 5:47 AM - 7:54 AM	EB: 3:50 PM - 6:40 PM	15	-	27	<u>-</u>	-
Proposed	WB: 5:47 AM - 7:54 AM	EB: 3:50 PM - 6:40 PM	15	-	34	-	-
SATURDAY							
Eviation							
Existing Proposed	-	-	-	-	-	-	-
SUNDAY							
Foriation of							
Existing Proposed	-	-	-	-	-	-	-

*Frequencies indicate how often the bus arrives on average in the peak direction in minutes.

QN16 Rockaways West – Midtown via 6th Avenue



QN16 Rockaways West – Midtown via 6th Avenue



QM16 Rockaways West – Midtown

EASTBOUND to Rockaways West

On	Street/At Street	Proposal Note
1	E34St/3Av	Кеер
2	E34St/ParkAv	Кеер
3	W34St/5Av	Кеер
4	6 Av/W 38 St	Кеер
5	6Av/W44St	Кеер
6	6Av/W51St	Кеер
7	6Av/W57St	Кеер
8	E 57 St/Madison Av	Кеер
9	E57St/3Av	Кеер
10	Cross Bay Blvd/159 Av	Кеер
11	Cross Bay Blvd/163 Av	Кеер
12	Cross Bay Blvd/Noel Rd	Кеер
13	Cross Bay Blvd/W 17 Rd	Кеер
14	Rockaway Beach Blvd/Cross Bay Pkwy	Кеер
15	Rockaway Beach Blvd/Beach 105 St	Кеер
16	Rockaway Beach Blvd/Beach 116 St	Кеер
17	Rockaway Beach Blvd/Beach 122 St	Кеер
18	Rockaway Beach Blvd/Beach 126 St	Кеер
19	Rockaway Beach Blvd/Beach 135 St	Кеер
20	Rockaway Beach Blvd/Beach 141 St	Кеер
21	Rockaway Beach Blvd/Beach 147 St	Кеер
22	Rockaway Beach Blvd/Jacob Riis Park	Кеер

1	Rockaway Beach Blvd/Jacob Riis Park	Кеер
2	Rockaway Beach Blvd/Beach 147 St	Кеер
3	Rockaway Beach Blvd/Beach 141 St	Кеер
4	Rockaway Beach Blvd/Beach 135 St	Кеер
5	Rockaway Beach Blvd/Beach 127 St	Кеер
6	Rockaway Beach Blvd/Beach 122 St	Кеер
7	Rockaway Beach Blvd/Beach 115 St	Кеер
8	Rockaway Beach Blvd/Beach 105 St	Кеер
9	Rockaway Beach Blvd/Beach 95 St	Кеер
10	Cross Bay Blvd/E 16 Rd	Кеер
11	Cross Bay Blvd/Noel Rd	Кеер
12	Cross Bay Blvd/163 Av	Кеер
13	Cross Bay Blvd/158 Av	Кеер

EASTBOUND to Rockaways West

On	Street/At Street	Proposal Note
14	E34St/3Av	Кеер
15	E34St/ParkAv	Кеер
16	W 34 St/5 Av	Кеер
17	6Av/W38St	Кеер
18	6 Av/W 44 St	Кеер
19	6Av/W51St	Кеер
20	6 Av/W 57 St	Кеер
21	E 57 St/Madison Av	Кеер
22	E57St/3Av	Кеер

QN17 Rockaways East – Midtown via 6th Avenue

PROPOSED ROUTE SUMMARY

The QM17 will maintain its existing routing between the Rockaways and Midtown Manhattan. Peak frequencies will decrease slightly and service spans will be adjusted to match ridership patterns.

What's changed since the Proposed Final Plan?



Restored existing routing in Arverne

EXISTING ROUTES

QM17

AVERAGE STOP SPACING

Existina: 1.868 ft

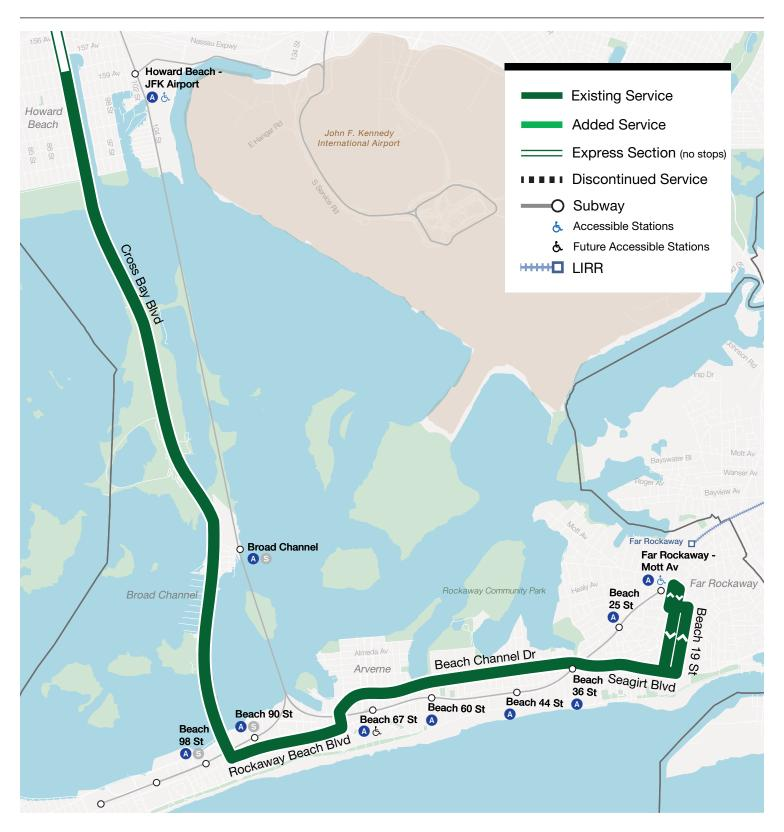
Proposed: 1,868 ft

PROPOSED FREQUENCIES* AND HOURS OF OPERATION

	Service Span		AM Peak	Midday	PM Peak	Evening	Late Evening
WEEKDAY			6 am - 9 am	9 am - 3 pm	3 pm - 7 pm	7 pm - 9 pm	9 pm - 12 pm
Existing	WB: 5:45 AM - 8:00 AM	EB: 3:30 PM - 7:00 PM	26	-	30	60	-
Proposed	WB: 5:45 AM - 8:00 AM	EB: 3:40 PM - 7:00 PM	30	-	34	60	-
SATURDAY							
Existing	-	-	-	-	-	-	-
Proposed	-	-	-	-	-	-	-
SUNDAY							
Existing	-	-	-	-	-	-	-
Proposed	-	-	-	-	-	-	-

*Frequencies indicate how often the bus arrives on average in the peak direction in minutes.

QM17 Rockaways East – Midtown via 6th Avenue



QM17 Rockaways East – Midtown via 6th Avenue



QM17 Rockaways East – Midtown

EASTBOUND to Rockaways East

On	Street/At Street	Proposal Note
1	E34St/3Av	Кеер
2	E34St/ParkAv	Кеер
3	W34St/5Av	Кеер
4	6 Av/W 38 St	Кеер
5	6 Av/W 44 St	Кеер
6	6 Av/W 51 St	Кеер
7	6 Av/W 57 St	Кеер
8	E 57 St/Madison Av	Кеер
9	E57St/3Av	Кеер
10	Cross Bay Blvd/159 Av	Кеер
11	Cross Bay Blvd/163 Av	Кеер
12	Cross Bay Blvd/Noel Rd	Кеер
13	Cross Bay Blvd/W 17 Rd	Кеер
14	Rockaway Beach Blvd/Beach 92 St	Кеер
15	Rockaway Beach Blvd/Beach 79 St	Кеер
16	Beach Channel Dr/Beach 67 St	Кеер
17	Beach Channel Dr/Beach 56 St	Кеер
18	Beach Channel Dr/Beach 44 St	Кеер
19	Beach Channel Dr/Beach 35 St	Кеер
20	Seagirt Blvd/Beach 29 St	Кеер
21	Seagirt Blvd/Crest Rd	Кеер
22	Beach 19 St/Seagirt Blvd	Кеер
23	Beach 19 St/Gateway Blvd	Кеер
24	Cornaga Av/Beach 19 St	Added at existing bus stop
25	Beach 21 St/Mott Av	Кеер

1	Beach 21 St/Mott Av	Кеер
2	Beach 20 St/Cornaga Av	Кеер
3	Beach 20 St/Brookhaven Av	Кеер
4	Beach 20 St/Seagirt Blvd	Кеер
5	Seagirt Blvd/Crest Rd	Кеер
6	Seagirt Blvd/Beach 29 St	Кеер
7	Beach Channel Dr/Beach 36 St	Кеер
8	Beach Channel Dr/Beach 44 St	Кеер
9	Beach Channel Dr/Beach 54 St	Кеер
10	Beach Channel Dr/Beach 67 St	Кеер
11	Rockaway Beach Blvd/Beach 77 St	Кеер

EASTBOUND to Rockaways East

On	Street/At Street	Proposal Note
12	Rockaway Beach Blvd/Beach 92 St	Кеер
13	Cross Bay Blvd/E 16 Rd	Кеер
14	Cross Bay Blvd/Noel Rd	Кеер
15	Cross Bay Blvd/163 Av	Кеер
16	Cross Bay Blvd/158 Av	Кеер
17	E34St/3Av	Кеер
18	E34St/ParkAv	Кеер
19	W 34 St/5 Av	Кеер
20	6 Av/W 38 St	Кеер
21	6 Av/W 44 St	Кеер
22	6 Av/W 51 St	Кеер
23	6Av/W57St	Кеер
24	E 57 St/Madison Av	Кеер
25	E 57 St/3 Av	Кеер



QN18 South Ozone Park – Midtown via 6th Avenue

PROPOSED ROUTE SUMMARY

The QM18 will maintain its existing routing between South Ozone Park and Midtown Manhattan.

What's changed since the Proposed Final Plan?

Revised stops on Lefferts Blvd to complement updated local services

EXISTING ROUTES

QM18

AVERAGE STOP SPACING Existing: 1,577 ft

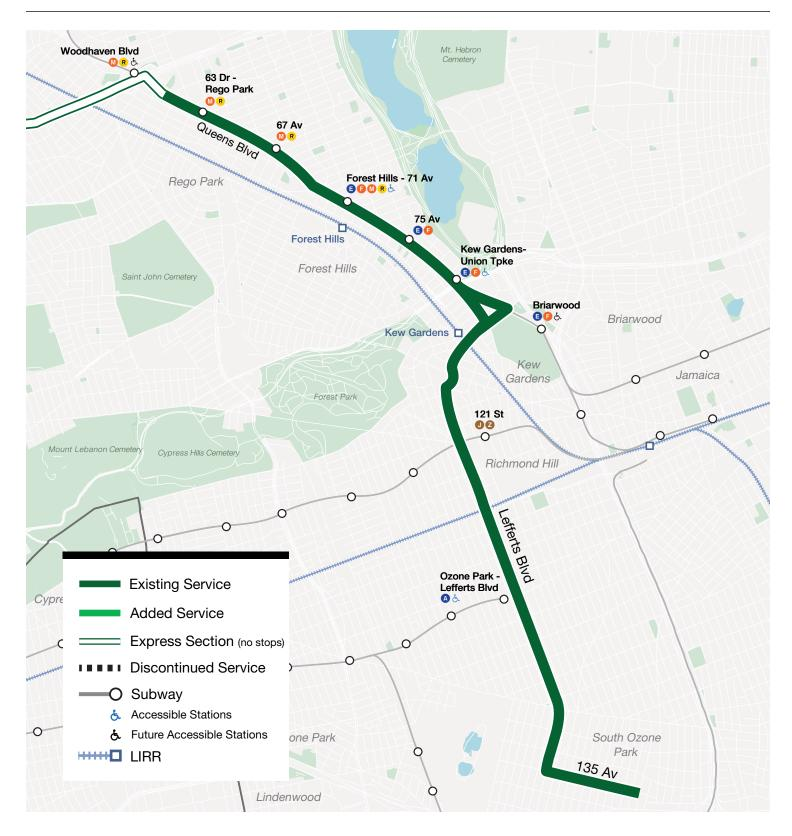
Proposed: 1,746 ft

PROPOSED FREQUENCIES* AND HOURS OF OPERATION

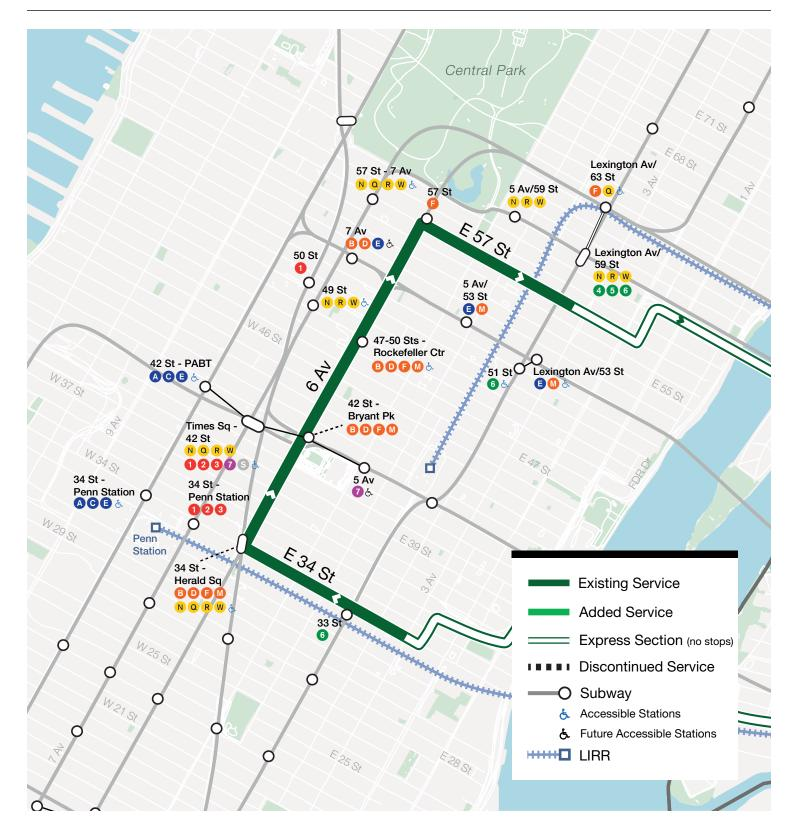
	Service Span		AM Peak	Midday	PM Peak	Evening	Late Evening
WEEKDAY			6 am - 9 am	9 am - 3 pm	3 pm - 7 pm	7 pm - 9 pm	9 pm - 12 pm
Existing	WB: 6:30 AM - 8:30 AM	EB: 4:35 PM - 6:35 PM	36	-	36	-	-
Proposed	WB: 6:30 AM - 8:30 AM	EB: 4:35 PM - 6:35 PM	36	-	36	-	-
SATURDAY							
Existing	-	-	-	-	-	-	-
Proposed	-	-	-	-	-	-	-
SUNDAY							
Existing	-	-	-	-	-	-	-
Proposed	-	-	-	-	-	-	-

*Frequencies indicate how often the bus arrives on average in the peak direction in minutes.

QN18 South Ozone Park – Midtown via 6th Avenue



QN18 South Ozone Park – Midtown via 6th Avenue



QM18 South Ozone Park – Midtown

EASTBOUND to South Ozone Park

On	Street/At Street	Proposal Note
1	E34St/3Av	Кеер
2	E 34 St/Park Av	Кеер
3	W34St/5Av	Кеер
4	6 Av/W38 St	Кеер
5	6 Av/W 44 St	Кеер
6	6 Av/W 51 St	Кеер
7	6 Av/W 57 St	Кеер
8	E57St/Madison Av	Кеер
9	E57St/3Av	Кеер
10	Queens Blvd/63 Dr	Кеер
	Queens Blvd/66 Av	Removed to improve speed & reliability
11	Queens Blvd/67 Av	Added at existing bus stop
12	Queens Blvd/Yellowstone Blvd	Кеер
13	Queens Blvd/71 Av	Кеер
	Queens Blvd/72 Av	Removed to improve speed & reliability
14	Queens Blvd/Ascan Av	Added at existing bus stop
	Queens Blvd/75 Av	Removed to improve speed & reliability
15	Queens Blvd/Union Tpke	Кеер
16	Kew Gardens Rd/Mowbray Dr	Кеер
	Lefferts Blvd/Austin St	Removed to improve speed & reliability
17	Lefferts Blvd/83 Av	Added at existing bus stop
18	Lefferts Blvd/Metropolitan Av	Кеер
19	Lefferts Blvd/Jamaica Av	Кеер
20	Lefferts Blvd/Atlantic Av	Кеер
21	Lefferts Blvd/101 Av	Кеер
22	Lefferts Blvd/Liberty Av	Кеер
23	Lefferts Blvd/109 Av	Added at existing bus stop
	Lefferts Blvd/111 Av	Removed to improve speed & reliability
24	Lefferts Blvd/115 Av	Кеер
25	135 Av/Lefferts Blvd	Кеер
26	135 Av/122 Pl	Кеер
27	135 Av/126 St	Кеер
28	130 St/135 Av	Кеер

1	130 St/135 Av	Кеер
	135 Av/129 St	Removed to improve speed & reliability
2	135 Av/127 St	Кеер

EASTBOUND to South Ozone Park

On	Street/At Street	Proposal Note
3	135 Av/123 St	Кеер
4	Lefferts Blvd/135 Av	Кеер
5	Lefferts Blvd/Rockaway Blvd	Кеер
	Lefferts Blvd/111 Av	Removed to improve speed & reliability
6	Lefferts Blvd/109 Av	Added at existing bus stop
7	Lefferts Blvd/Liberty Av	Кеер
8	Lefferts Blvd/101 Av	Кеер
9	Lefferts Blvd/94 Av	Кеер
10	Lefferts Blvd/Jamaica Av	Кеер
11	Lefferts Blvd/Metropolitan Av	Кеер
12	Lefferts Blvd/Austin St	Кеер
13	Queens Blvd/Hoover Av	Кеер
14	Queens Blvd/78 Av	Кеер
	Queens Blvd/75 Av	Removed to improve speed & reliability
15	Queens Blvd/72 Dr	Added at existing bus stop
	Queens Blvd/72 Av	Removed to improve speed & reliability
	Queens Blvd/108 St	Removed to improve speed & reliability
16	Queens Blvd/70 Av	Кеер
17	Queens Blvd/67 Av	Кеер
18	Queens Blvd/63 Dr	Кеер
19	E34St/3Av	Кеер
20	E34St/ParkAv	Кеер
21	W34St/5Av	Кеер
22	6 Av/W 38 St	Кеер
23	6 Av/W 44 St	Кеер
24	6 Av/W 51St	Кеер
25	6 Av/W 57 St	Кеер
26	E57St/MadisonAv	Кеер
27	E 57 St/3 Av	Кеер

QN20 Bay Terrace – Midtown via Willets Point Boulevard/6th Avenue

PROPOSED ROUTE SUMMARY

The QM20 will maintain its existing routing between Bay Terrace and Midtown Manhattan. Peak and midday frequencies will decrease to match ridership patterns. Existing super express trips from Midtown will be maintained.

What's changed since the Proposed Final Plan?

Minor stop changes to match new local service on Willets Point Blvd

Restored existing routing along 59 St in Manhattan

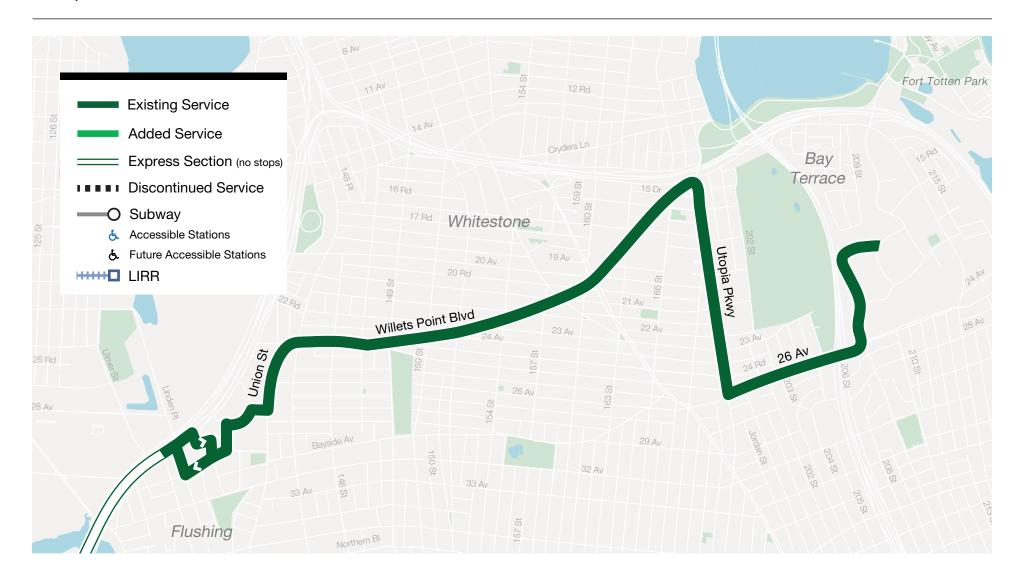
EXISTING ROUTES QM20 AVERAGE STOP SPACING Existing: 1,245 ft Proposed: 1,466 ft

PROPOSED FREQUENCIES* AND HOURS OF OPERATION

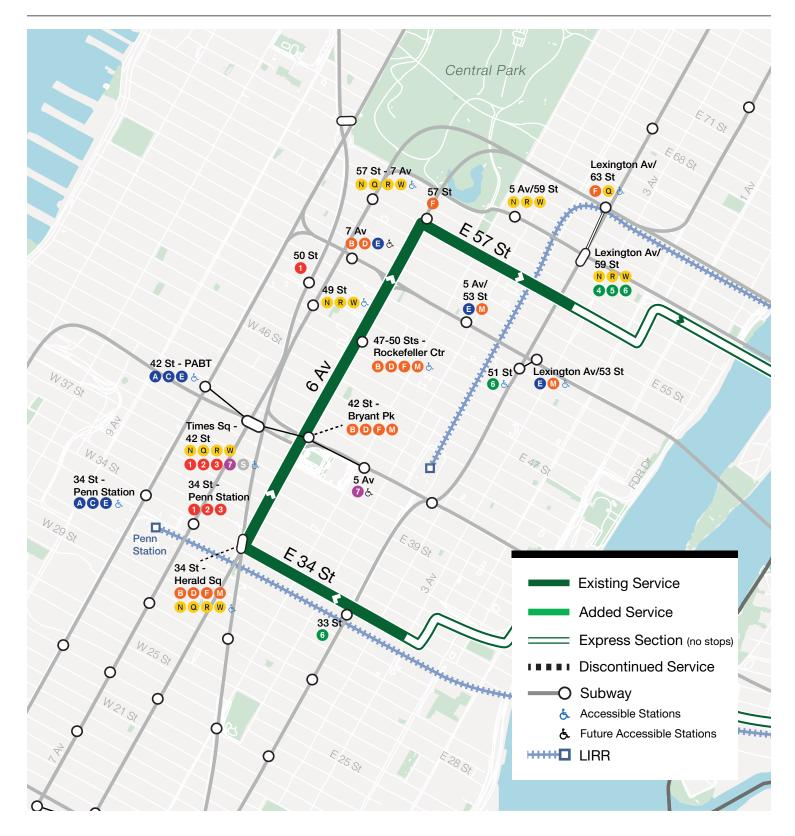
	Service Span		AM Peak	Midday	PM Peak	Evening	Late Evening
WEEKDAY			6 am - 9 am	9 am - 3 pm	3 pm - 7 pm	7 pm - 9 pm	9 pm - 12 pm
Existing	WB: 5:45 AM - 8:30 PM	EB: 9:00 AM - 11:30 PM	11	40	16	40	60
Proposed	WB: 5:45 AM - 8:30 PM	EB: 9:00 AM - 11:30 PM	13	51	18	40	60
SATURDAY							
Existing	-	-	-	-	-	-	-
Proposed	-	•	-	-	-	-	-
SUNDAY							
Existing	-	-	-	-	-	-	-
Proposed	-	•	-	-	-	-	-

*Frequencies indicate how often the bus arrives on average in the peak direction in minutes.

QN20 Bay Terrace – Midtown via Willets Point Boulevard/6th Avenue



QN20 Bay Terrace – Midtown via Willets Point Boulevard/6th Avenue



QM20 Bay Terrace – Midtown

EASTBOUND to Bay Terrace

On	Street/At Street	Proposal Note
1	6 Av/W 35 St	Кеер
2	6 Av/W 41St	Кеер
3	6Av/W44St	Кеер
4	6 Av/W 48 St	Кеер
5	6 Av/W 55 St	Кеер
6	E 59 St/Madison Av	Кеер
7	E 59 St/Lexington Av	Кеер
8	Whitestone Expwy/Linden Pl	Кеер
9	31Rd/138St	Кеер
	28 Rd/139 St	Removed to improve speed & reliability
10	28 Av/141 St	Кеер
11	Union St/Parsons Blvd	Added at existing bus stop
	Union St/26 Av	Кеер
	Willets Pt Blvd/146 St	Removed to improve speed and reliability
12	Willets Pt Blvd/149 St	Кеер
13	Willets Pt Blvd/154 St	Кеер
14	Willets Pt Blvd/19 Av	Кеер
	Willets Pt Blvd/17 Av	Removed to improve speed & reliability
15	Willets Pt Blvd/15 Dr	Кеер
16	Utopia Pkwy/16 Av	Кеер
	Utopia Pkwy/169 St	Removed to improve speed & reliability
17	Utopia Pkwy/19 Av	Кеер
18	Utopia Pkwy/21 Rd	Кеер
19	Utopia Pkwy/25 Av	Кеер
20	26 Av/203 St	Кеер
21	Corporal Kennedy St/26 Av	Кеер
22	Corporal Kennedy St/23 Av	Кеер
23	211St/18Av	Кеер

1	23 Av/Corporal Kennedy St	Кеер
2	Corporal Kennedy St/26 Av	Кеер
3	26 Av/204 St	Кеер
4	Utopia Pkwy/26 Av	Кеер
5	Utopia Pkwy/22 Av	Кеер
	Utopia Pkwy/21 Av	Removed to improve speed & reliability
6	Utopia Pkwy/19 Av	Кеер
	Utopia Pkwy/17 Av	Removed to improve speed & reliability

EASTBOUND to Bay Terrace

On	Street/At Street	Proposal Note
7	Utopia Pkwy/16 Av	Кеер
8	Willets Pt Blvd/16 Av	Кеер
9	Willets Pt Blvd/17 Av	Кеер
	Willets Pt Blvd/19 Av	Removed to improve speed & reliability
10	Willets Pt Blvd/Francis Lewis Blvd	Кеер
11	Willets Pt Blvd/154 St	Кеер
12	Willets Pt Blvd/149 St	Кеер
	Willets Pt Blvd/146 St	Removed to improve speed and reliability
13	Willets Pt Blvd/Parsons Blvd	Added at existing bus stop
14	Union St/26 Av	Кеер
	28 Rd/28 Av	Removed to improve speed & reliability
15	139 St/28 Rd	Кеер
16	31Rd/138St	Кеер
17	Whitestone Expwy/Linden Pl	Кеер
18	E34St/3Av	Кеер
19	E34St/ParkAv	Кеер
20	W 34 St/5 Av	Кеер
21	6 Av/W 35 St	Кеер
22	6 Av/W 41 St	Кеер
23	6 Av/W 44 St	Кеер
24	6 Av/W 48 St	Кеер
25	6 Av/W 55 St	Кеер
26	E 57 St/Madison Av	Кеер
27	E 57 St/Lexington Av	Кеер

QN21 Rochdale – Midtown via Madison Avenue

PROPOSED ROUTE SUMMARY

The QM21 will maintain its existing routing between Rochdale and Midtown Manhattan. Peak frequencies will decrease slightly to match ridership patterns.

What's changed since the Proposed Final Plan?

No changes

EXISTING ROUTES

QM21

AVERAGE STOP SPACING Existing: 1,709 ft

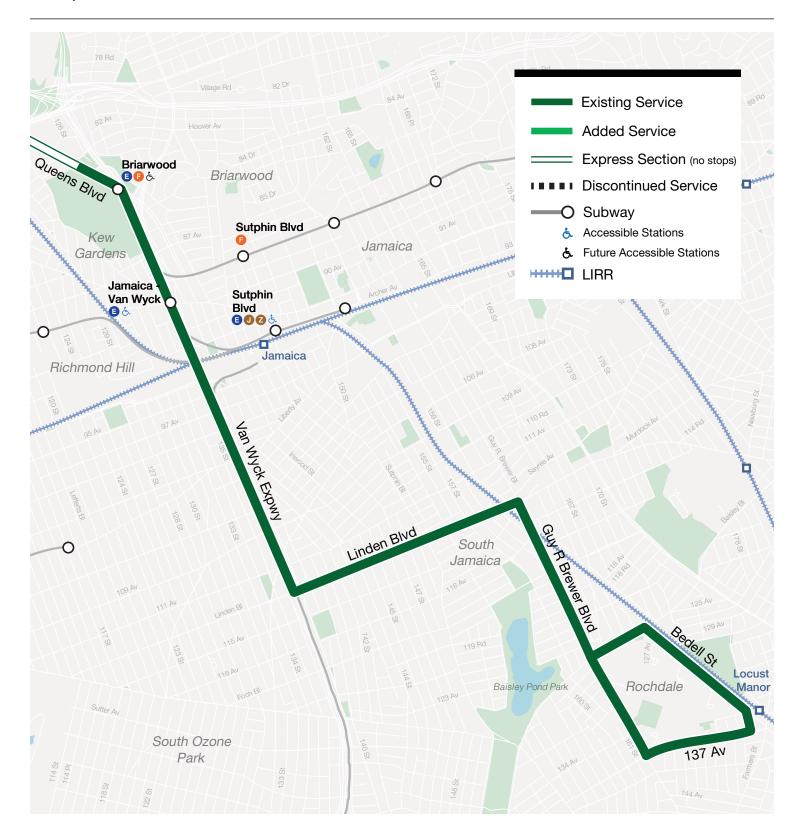
Proposed: 1,832 ft

PROPOSED FREQUENCIES* AND HOURS OF OPERATION

	Service Span		AM Peak	Midday	PM Peak	Evening	Late Evening
WEEKDAY			6 am - 9 am	9 am - 3 pm	3 pm - 7 pm	7 pm - 9 pm	9 pm - 12 pm
F oriation of			30		30	60	<u></u>
Existing	WB: 6:00 AM - 9:00 AM	EB: 4:10 PM - 9:10 PM	30	-	30	60	60
Proposed	WB: 6:00 AM - 9:00 AM	EB: 4:10 PM - 9:10 PM	36	-	36	60	60
SATURDAY							
Existing	-	-	-	-	-	-	-
Proposed	-	-	-	-	-	-	-
SUNDAY							
Existing	-	-	-	-	-	-	-
Proposed	-	-	-	-	-	-	-

*Frequencies indicate how often the bus arrives on average in the peak direction in minutes.

QN21 Rochdale – Midtown via Madison Avenue



QN21 Rochdale – Midtown via Madison Avenue



QM21 Rochdale – Midtown

EASTBOUND to Rochdale

On	Street/At Street	Proposal Note
1	E23St/MadisonAv	Кеер
2	Madison Av/E 27 St	Кеер
3	Madison Av/E 33 St	Кеер
4	Madison Av/E38St	Кеер
5	Madison Av/E 45 St	Кеер
6	Madison Av/E 49 St	Кеер
7	Madison Av/E 55 St	Кеер
	E 57 St/Park Av	Removed to improve speed & reliability
8	E57St/3Av	Кеер
9	Queens Blvd/83 Av	Кеер
10	Queens Blvd/Main St	Кеер
11	Linden Blvd/142 St	Кеер
12	Linden Blvd/Sutphin Blvd	Кеер
13	Guy R Brewer Blvd/Foch Blvd	Кеер
14	Bedell St/127 Av	Кеер
15	Bedell St/130 Av	Кеер
16	Bedell St/133 Av	Кеер
17	Bedell St/134 Rd	Кеер
18	176 St/137 Av	Кеер
19	Guy R Brewer Blvd/137 Av	Кеер
20	Guy R Brewer Blvd/130 Av	Кеер

1	Bedell St/127 Av	Кеер
2	Bedell St/130 Av	Кеер
3	Bedell St/133 Av	Кеер
4	Bedell St/134 Rd	Кеер
5	176 St/137 Av	Кеер
6	Guy R Brewer Blvd/137 Av	Кеер
7	Guy R Brewer Blvd/130 Av	Кеер
8	Guy R Brewer Blvd/Foch Blvd	Кеер
9	Linden Blvd/Sutphin Blvd	Кеер
10	Linden Blvd/142 St	Кеер
11	Queens Blvd/Main St	Кеер
12	Queens Blvd/Hoover Av	Кеер

On	Street/At Street	Proposal Note	
13	E23St/MadisonAv	Кеер	
14	Madison Av/E 27 St	Кеер	
15	Madison Av/E33 St	Кеер	
16	Madison Av/E38St	Кеер	
17	Madison Av/E 45 St	Кеер	
18	Madison Av/E 49 St	Кеер	
19	Madison Av/E 55 St	Кеер	
	E 57 St/Madison Av	Removed to improve speed & reliability	
20	E57St/3Av	Кеер	

QN24 Glendale – Midtown via 6th Avenue

PROPOSED ROUTE SUMMARY

The QM24 will maintain its existing routing between Glendale and Midtown Manhattan. Frequencies and service spans will change slightly to match ridership patterns.

What's changed since the Proposed Final Plan?

Removed Queens-bound Fresh Pond Rd/Eliot Av stop to improve speed and reliability

EXISTING ROUTES QM24 AVERAGE STOP SPACING

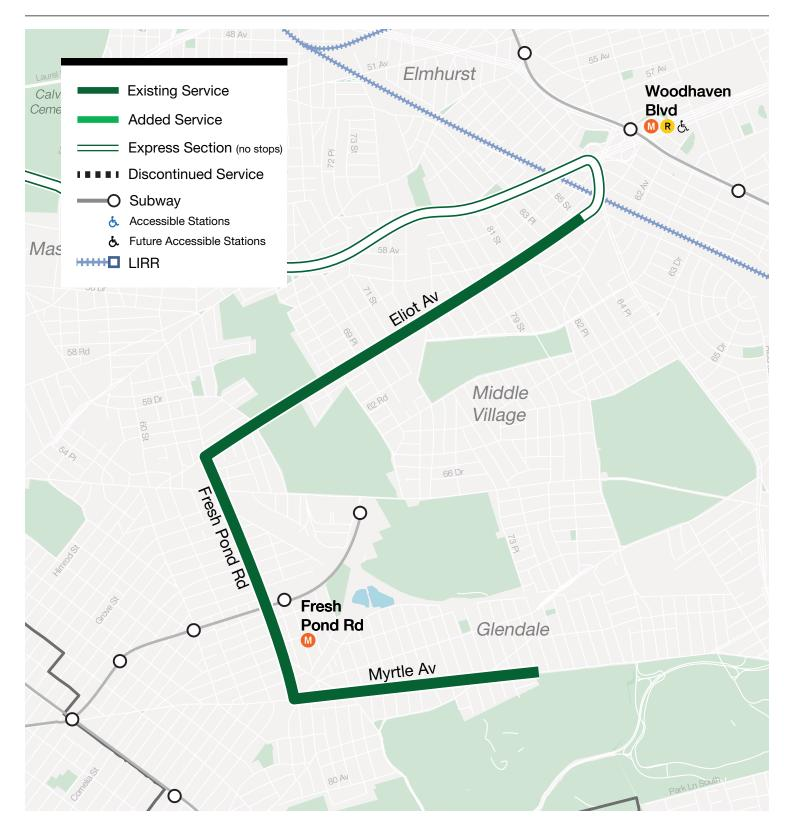
Existing: 1,316 ft Proposed: 1,354 ft

PROPOSED FREQUENCIES* AND HOURS OF OPERATION

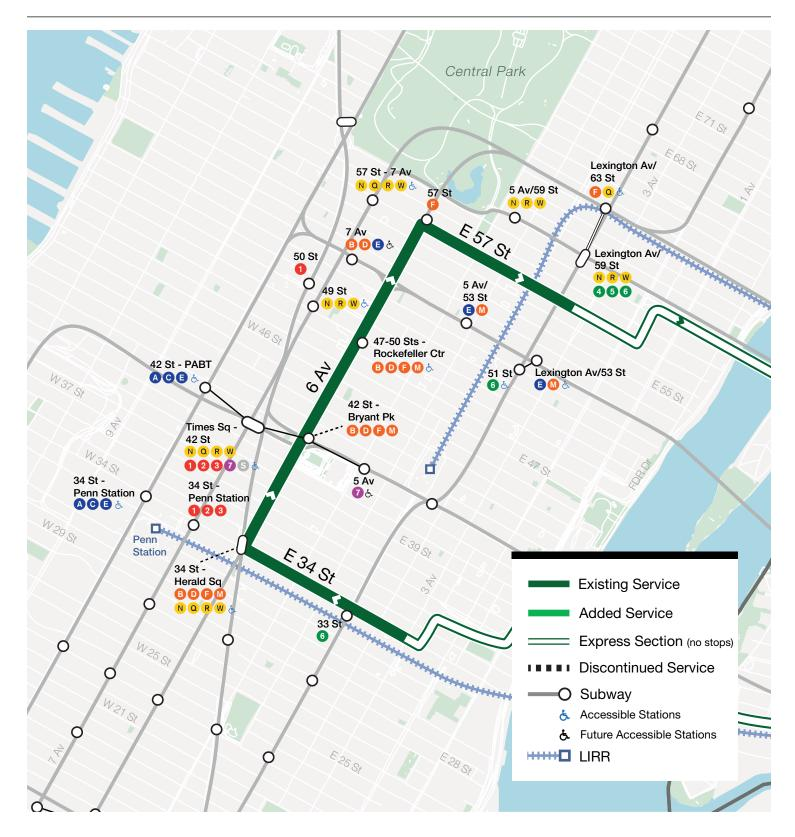
	Service Span		AM Peak	Midday	PM Peak	Evening	Late Evening
WEEKDAY			6 am - 9 am	9 am - 3 pm	3 pm - 7 pm	7 pm - 9 pm	9 pm - 12 pm
Existing	WB: 6:08 AM - 8:48 AM	EB: 3:00 PM - 7:00 PM	14	-	34	60	-
Proposed	WB: 6:08 AM - 8:53 AM	EB: 3:00 PM - 7:00 PM	15	-	30	60	-
SATURDAY							
Existing	-	-	-	-	-	-	-
Proposed	-	-	-	-	-	-	-
SUNDAY							
Existing	-	-	-	-	-	-	-
Proposed	-	-	-	-	-	-	-

*Frequencies indicate how often the bus arrives on average in the peak direction in minutes.

QM24 Glendale – Midtown via 6th Avenue



QM24 Glendale – Midtown via 6th Avenue



QM24 Glendale – Midtown

EASTBOUND to Glendale

On Street/At Street		Proposal Note				
1	E34St/3Av	Кеер				
2	E34St/ParkAv	Кеер				
3	W34St/5Av	Кеер				
4	6 Av/W 35 St	Кеер				
5	6 Av/W 37 St	Кеер				
6	6Av/W43St	Кеер				
7	6 Av/W 51 St	Кеер				
8	6 Av/W 56 St	Кеер				
9	E57St/5Av	Кеер				
10	E57St/3Av	Кеер				
11	Eliot Av/85St	Кеер				
12	Eliot Av/83 Pl	Кеер				
13	Eliot Av/80 St	Кеер				
14	Eliot Av/77 St	Кеер				
15	Eliot Av/74 St	Кеер				
16	Eliot Av/69 St	Кеер				
	Fresh Pond Rd/Eliot Av	Removed to improve speed & reliability				
17	Fresh Pond Rd/Metropolitan Av	Кеер				
18	Fresh Pond Rd/Grove St	Кеер				
19	Fresh Pond Rd/Palmetto St	Кеер				
20	Fresh Pond Rd/Catalpa Av	Кеер				
21	Fresh Pond Rd/Myrtle Av	Кеер				
22	Myrtle Av/Cypress Hills St	Кеер				
23	Myrtle Av/69 St	Кеер				
24	Myrtle Av/72 St	Кеер				
25	Myrtle Av/73 Pl	Кеер				

1	Myrtle Av/73St	Кеер
2	Myrtle Av/71Pl	Кеер
3	Myrtle Av/68 St	Кеер
4	Myrtle Av/Cypress Hills St	Кеер
5	Myrtle Av/Fresh Pond Rd	Кеер
6	Fresh Pond Rd/Catalpa Av	Кеер
7	Fresh Pond Rd/Putnam Av	Кеер
8	Fresh Pond Rd/Linden St	Кеер
9	Fresh Pond Rd/Bleecker St	Кеер
10	Eliot Av/Fresh Pond Rd	Кеер

EASTBOUND to Glendale

On Street/At Street		Proposal Note
11	Eliot Av/69 St	Кеер
12	Eliot Av/74 St	Кеер
13	Eliot Av/77 Pl	Кеер
14	Eliot Av/80 St	Кеер
15	Eliot Av/83 Pl	Кеер
16	Eliot Av/85 St	Кеер
17	E34St/3Av	Кеер
18	E34St/ParkAv	Кеер
19	W 34 St/5 Av	Кеер
20	6 Av/W 35 St	Кеер
21	6 Av/W 37 St	Кеер
22	6 Av/W 43 St	Кеер
23	6Av/W50St	Кеер
24	6 Av/W 56 St	Кеер
25	E 57 St/5 Av	Кеер
26	E 57 St/Lexington Av	Кеер

QM25 Glendale – Downtown

PROPOSED ROUTE SUMMARY

The QM25 will maintain its existing routing between Glendale and Downtown Manhattan. A new stop will be added at E 34 St/1 Av to serve east side employment centers. AM peak frequencies will decrease slightly and service spans will change to match ridership patterns.

What's changed since the Proposed Final Plan?

Removed Queens-bound Fresh Pond Rd/Eliot Av stop to improve speed and reliability

EXISTING ROUTES

QM25

AVERAGE STOP SPACING

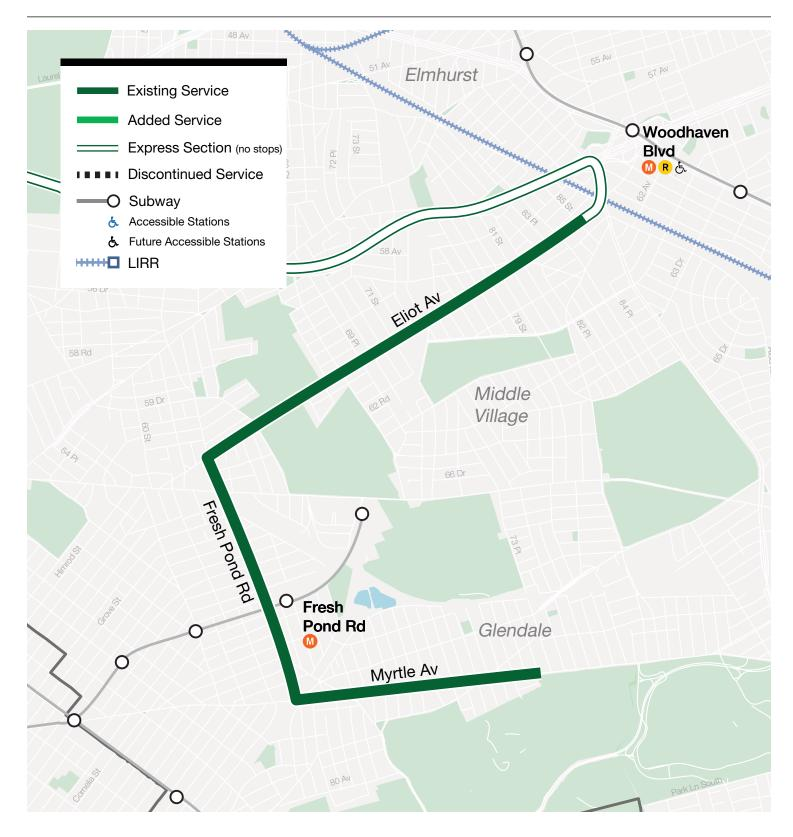
Existing: 1,291 ft Proposed: 1,304 ft

PROPOSED FREQUENCIES* AND HOURS OF OPERATION

	Service Span		AM Peak	Midday	PM Peak	Evening	Late Evening
WEEKDAY			6 am - 9 am	9 am - 3 pm	3 pm - 7 pm	7 pm - 9 pm	9 pm - 12 pm
Existing	WB: 6:00 AM - 8:25 AM	EB: 3:30 PM - 7:00 PM	18	-	34	60	-
Proposed	WB: 6:00 AM - 8:20 AM	EB: 3:25 PM - 6:55 PM	20	-	30	-	-
SATURDAY							
Existing	-	-	-	-	-	-	-
Proposed	-	-	-	-	-	-	-
SUNDAY							
Existing	-	-	-	-	-	-	-
Proposed	-	-	-	-	-	-	-

*Frequencies indicate how often the bus arrives on average in the peak direction in minutes.

QM25 Glendale – Downtown



QM25 Glendale – Downtown



QM25 Glendale – Downtown

EASTBOUND to Glendale

On	Street/At Street	Proposal Note
1	Pearl St/Peck Slip	Кеер
2	Water St/John St	Кеер
3	Water St/Gouverneur Ln	Кеер
4	Water St/Broad St	Кеер
5	State St/Battery Pl	Кеер
6	Trinity PI/Morris St	Кеер
7	Trinity PI/Thames St	Кеер
8	Church St/Fulton St	Кеер
9	Park Row/Beekman St	Кеер
10	Frankfort St/Pearl St	Кеер
11	E34St/1Av	Added at existing bus stop
12	Eliot Av/85 St	Кеер
13	Eliot Av/83 Pl	Кеер
14	Eliot Av/80 St	Кеер
15	Eliot Av/77 St	Кеер
16	Eliot Av/74 St	Кеер
17	Eliot Av/69 St	Кеер
	Fresh Pond Rd/Eliot Av	Removed to improve speed & reliability
18	Fresh Pond Rd/Metropolitan Av	Кеер
19	Fresh Pond Rd/Grove St	Кеер
20	Fresh Pond Rd/Palmetto St	Кеер
21	Fresh Pond Rd/Catalpa Av	Кеер
22	Fresh Pond Rd/Myrtle Av	Кеер
23	Myrtle Av/Cypress Hills St	Кеер
24	Myrtle Av/69 St	Кеер
25	Myrtle Av/72St	Кеер
26	Myrtle Av/73 Pl	Кеер

WESTBOUND to Downtown

1	Myrtle Av/73 St	Кеер
2	Myrtle Av/71 Pl	Кеер
3	Myrtle Av/68 St	Кеер
4	Myrtle Av/Cypress Hills St	Кеер
5	Myrtle Av/Fresh Pond Rd	Кеер
6	Fresh Pond Rd/Catalpa Av	Кеер
7	Fresh Pond Rd/Putnam Av	Кеер
8	Fresh Pond Rd/Linden St	Кеер
9	Fresh Pond Rd/Bleecker St	Кеер

WESTBOUND to Downtown

On	Street/At Street	Proposal Note
10	Eliot Av/Fresh Pond Rd	Кеер
11	Eliot Av/69 St	Кеер
12	Eliot Av/74 St	Кеер
13	Eliot Av/77 Pl	Кеер
14	Eliot Av/80 St	Кеер
15	Eliot Av/83 Pl	Кеер
16	Eliot Av/85 St	Кеер
17	E34St/1Av	Added at existing bus stop
18	Pearl St/Peck Slip	Кеер
19	Water St/John St	Кеер
20	Water St/Gouverneur Ln	Кеер
21	Water St/Broad St	Кеер
22	State St/Battery Pl	Кеер
23	Trinity PI/Morris St	Кеер
24	Trinity PI/Thames St	Кеер
25	Church St/Vesey St	Кеер
26	Park Row/Beekman St	Кеер
27	Frankfort St/Pearl St	Кеер

QN31 Fresh Meadows – Midtown via 3rd Avenue

PROPOSED ROUTE SUMMARY

The QM31 will maintain its existing routing between Fresh Meadows and Midtown Manhattan.

What's changed since the Proposed Final Plan?

Minor stop balancing **EXISTING ROUTES**

QM31

AVERAGE STOP SPACING Existina: 1.445 ft Proposed: 1,618 ft

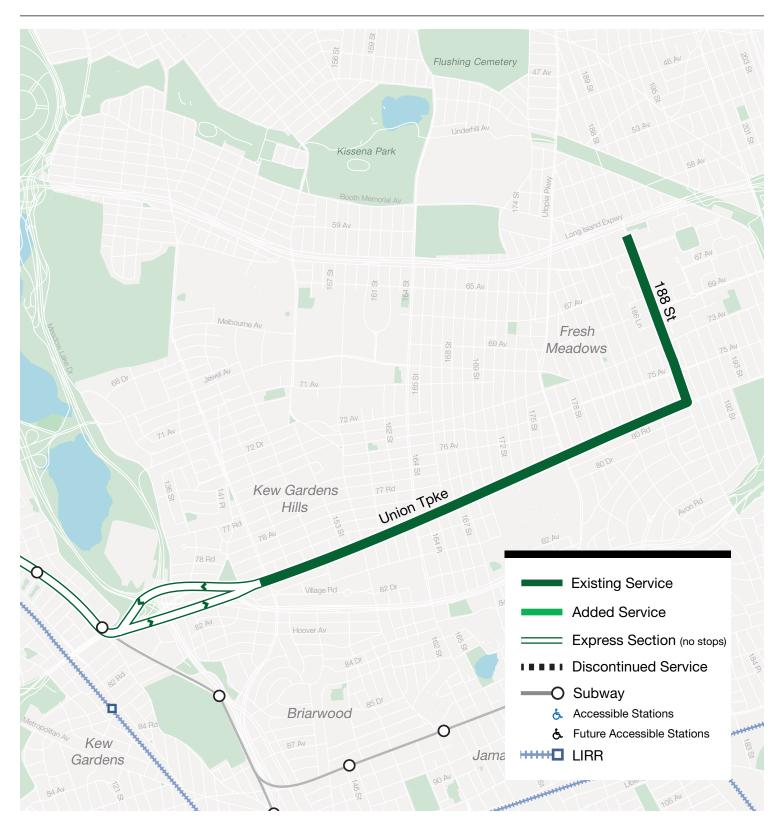
PROPOSED FREQUENCIES* AND HOURS OF OPERATION

	Service Span		AM Peak	Midday	PM Peak	Evening	Late Evening
WEEKDAY			6 am - 9 am	9 am - 3 pm	3 pm - 7 pm	7 pm - 9 pm	9 pm - 12 pm
Existing	WB: 7:05 AM - 8:45 AM	EB: 4:15 PM - 6:45 PM	20	-	30	-	-
Proposed	WB: 7:05 AM - 8:45 AM	EB: 4:15 PM - 6:45 PM	20	-	30	-	-
SATURDAY							
Existing	-	-	-	-	-	-	
Proposed	-	-	-	-	-	-	-
SUNDAY							
Existing	-	-	-	-	-	-	-
Proposed	-	-	-	-	-	-	-

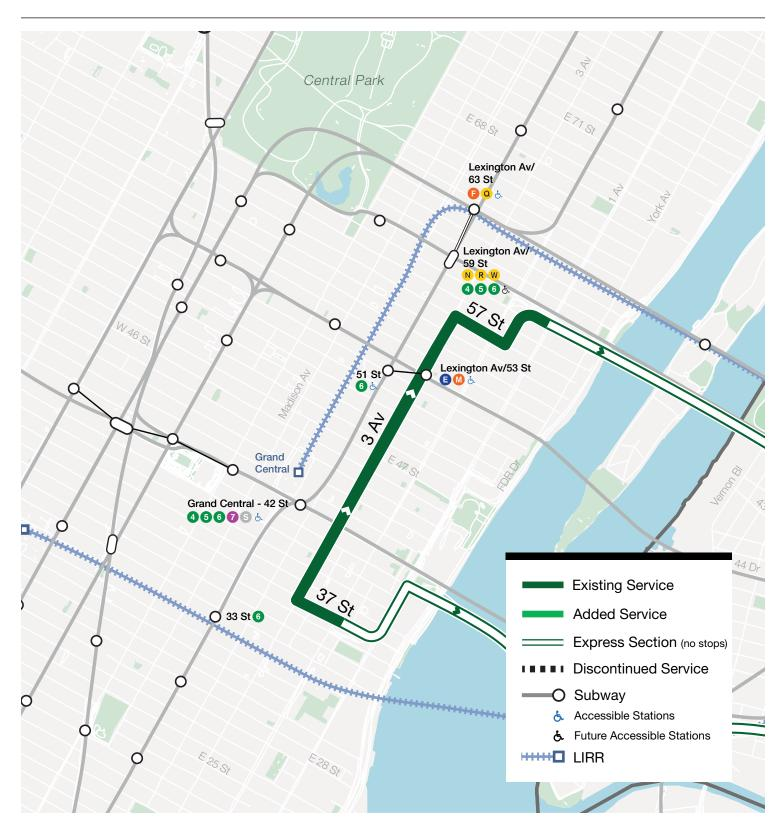
*Frequencies indicate how often the bus arrives on average in the peak direction in minutes.

no change added service reduced service

QN31 Fresh Meadows – Midtown via 3rd Avenue



QN31 Fresh Meadows – Midtown via 3rd Avenue



QM31 Fresh Meadows – Midtown

EASTBOUND to Fresh Meadows

On	Street/At Street	Proposal Note
1	3 Av/E38 St	Кеер
2	3Av/E43St	Кеер
3	3Av/E51St	Кеер
4	3Av/E55St	Кеер
5	Union Tpke/Main St	Кеер
6	Union Tpke/150 St	Кеер
7	Union Tpke/Parsons Blvd	Кеер
8	Union Tpke/164 St	Кеер
9	Union Tpke/168 St	Кеер
10	Union Tpke/Utopia Pkwy	Кеер
11	Union Tpke/Chevy Chase St	Кеер
	188 St/75 Av	Removed to improve speed & reliability
12	188 St/73 Av	Кеер
13	188 St/69 Av	Кеер
14	188 St/64 Av	Кеер

1	188 St/Horace Harding Expwy	Кеер
2	188 St/186 Ln	Кеер
3	188 St/73 Av	Кеер
	188 St/75 Av	Removed to improve speed and reliability
	Union Tpke/188 St	Removed to improve speed & reliability
4	Union Tpke/187 St	Added at existing bus stop
5	Union Tpke/Utopia Pkwy	Кеер
6	Union Tpke/168 St	Кеер
7	Union Tpke/164 St	Кеер
8	Union Tpke/Parsons Blvd	Кеер
9	Union Tpke/153 St	Кеер
10	Union Tpke/Main St	Кеер
11	3 Av/E 38 St	Кеер
12	3 Av/E 43 St	Кеер
13	3 Av/E 51 St	Кеер
14	3 Av/E55 St	Кеер

QN32 Bay Terrace – Midtown via Cross Island Parkway/3rd Avenue

PROPOSED ROUTE SUMMARY

The QM32 will maintain its existing routing between Bay Terrace and Midtown Manhattan. Peak frequencies and spans will change to match ridership patterns. Queens-bound service in the AM peak will be discontinued.

What's changed since the Proposed Final Plan?

No changes

EXISTING ROUTES

QM32

AVERAGE STOP SPACING

Existina: 1.778 ft Proposed: 1,820 ft

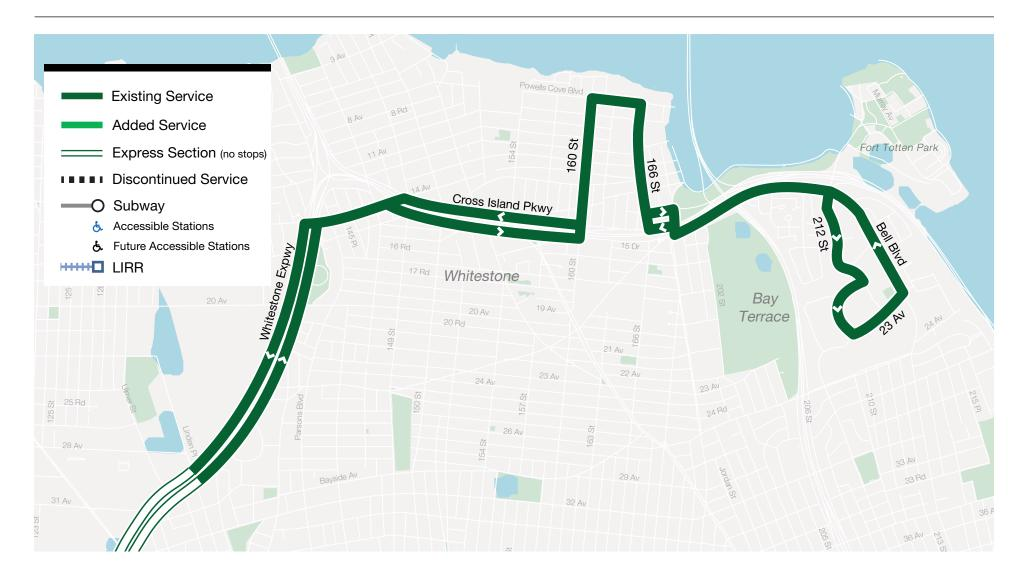
PROPOSED FREQUENCIES* AND HOURS OF OPERATION

	Service Span		AM Peak	Midday	PM Peak	Evening	Late Evening
WEEKDAY			6 am - 9 am	9 am - 3 pm	3 pm - 7 pm	7 pm - 9 pm	9 pm - 12 pm
Existing	WB: 6:30 AM - 9:30 AM	EB: 8:00 AM - 7:00 PM	16	-	23	60	-
Proposed	WB: 6:30 AM - 9:30 AM	EB: 4:05 PM - 7:00 PM	23	-	20	60	
•	WB. 0.30 AW - 9.30 AW	EB. 4.03 PW - 7.00 PW	25	-	20	00	-
SATURDAY							
Existing	-	-	-	-	-	-	-
Proposed	-	-	-	-	-	-	-
SUNDAY							
Existing	-	-	-	-	-	-	-
Proposed	-	-	-	-	-	-	-

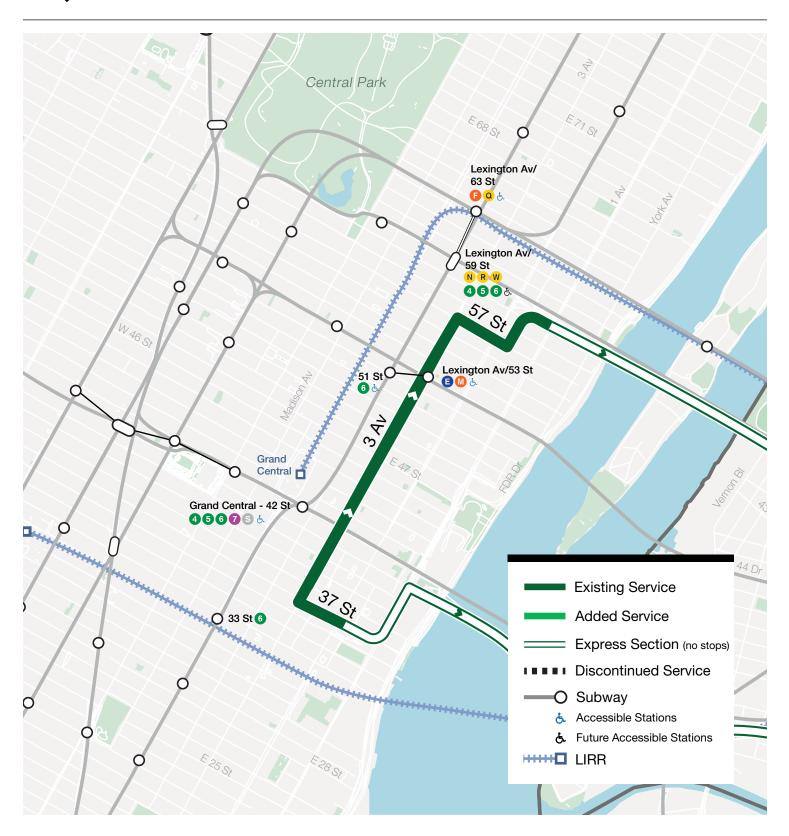
*Frequencies indicate how often the bus arrives on average in the peak direction in minutes.

no change added service reduced service

QN32 Bay Terrace – Midtown via Cross Island Parkway/3rd Avenue



QN32 Bay Terrace – Midtown via Cross Island Parkway/3rd Avenue



QM32 Bay Terrace – Midtown

EASTBOUND to Bay Terrace

On	Street/At Street	Proposal Note
1	3Av/E39St	Кеер
2	3Av/E44St	Кеер
3	3Av/E51St	Кеер
4	3 Av/E 55 St	Кеер
5	Whitestone Expwy/Linden Pl	Кеер
6	Whitestone Expwy/25 Rd	Кеер
7	Whitestone Expwy/20 Av	Кеер
8	Whitestone Expwy/14 Av	Кеер
9	14 Av/146 Pl	Кеер
10	Cross Island Pkwy/Clintonville St	Кеер
11	160 St/Cross Island Pkwy	Кеер
12	Powells Cove Blvd/162 St	Кеер
13	166 St/9 Av	Кеер
14	Cross Island Pkwy/201St	Кеер
15	Cross Island Pkwy/Estates Ln	Кеер
16	Bell Blvd/212 St	Кеер
	Bell Blvd/14 Av	Removed to improve speed & reliability
17	Bell Blvd/16 Av	Кеер
	Bell Blvd/18 Av	Removed to improve speed & reliability
18	Bell Blvd/23 Av	Кеер
19	211 St/23 Av	Кеер
20	211 St/18 Av	Кеер
21	18 Av/212 St	Кеер
22	212 St/15 Av	Кеер

1	Bell Blvd/23 Av	Кеер
2	211St/23Av	Кеер
3	211 St/18 Av	Кеер
4	18 Av/212 St	Кеер
5	212 St/15 Av	Кеер
6	Cross Island Pkwy/212 St	Кеер
7	Cross Island Pkwy/Estates Ln	Кеер
8	Cross Island Pkwy/Utopia Pkwy	Кеер
9	166 St/Powells Cove Blvd	Кеер
10	Powells Cove Blvd/162 St	Кеер
11	Cross Island Pkwy/160 St	Кеер
12	Cross Island Pkwy/Clintonville St	Кеер

On	Street/At Street	Proposal Note
13	14 Av/147 St	Кеер
14	Whitestone Expwy/14 Av	Кеер
15	Whitestone Expwy/20 Av	Кеер
16	Whitestone Expwy/Linden Pl	Кеер
17	3Av/E39St	Кеер
18	3Av/E44St	Кеер
19	3Av/E51St	Кеер
20	3Av/E55St	Кеер

QN34 Glendale – Midtown via 3rd Avenue

PROPOSED ROUTE SUMMARY

The QM34 will maintain its existing routing between Glendale and Midtown Manhattan. Peak frequencies will decrease slightly due to low ridership.

What's changed since the Proposed Final Plan?

Removed Queens-bound Fresh Pond Rd/Eliot Av stop to improve speed and reliability

EXISTING ROUTES QM34 AVERAGE STOP SPACING Existing: 1,350 ft Proposed: 1,392 ft

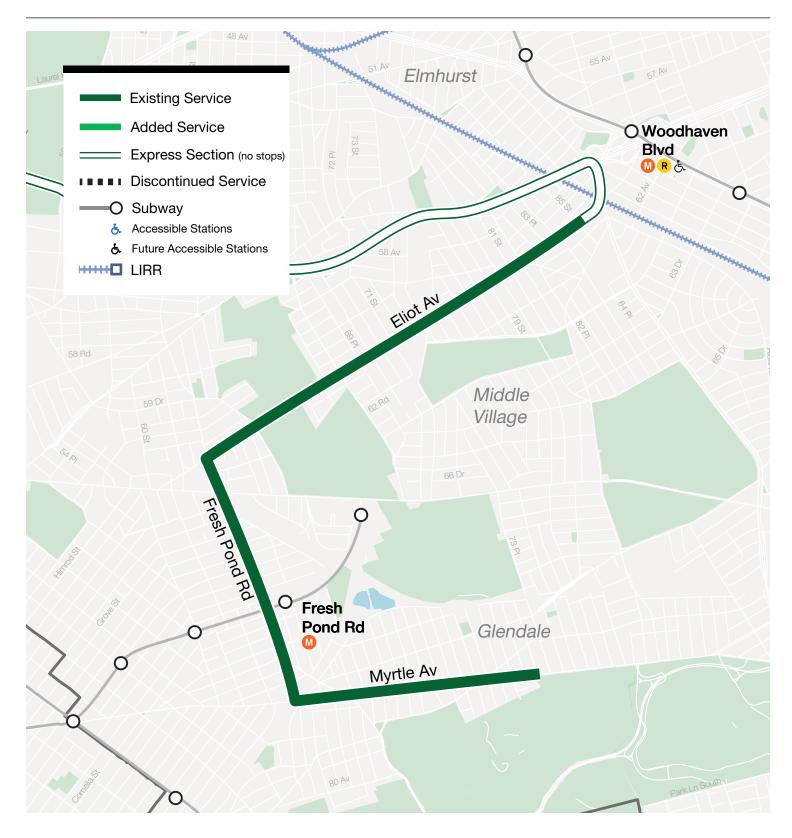
PROPOSED FREQUENCIES* AND HOURS OF OPERATION

	Service Span		AM Peak	Midday	PM Peak	Evening	Late Evening
WEEKDAY			6 am - 9 am	9 am - 3 pm	3 pm - 7 pm	7 pm - 9 pm	9 pm - 12 pm
Existing	WB: 6:05 AM - 9:00 AM	EB: 3:30 PM - 7:00 PM	16		22	60	
Existing	WB: 0:05 AW - 9:00 AW	ED: 3:30 PIVI - 7:00 PIVI	10	-	22	00	-
Proposed	WB: 6:05 AM - 9:00 AM	EB: 3:30 PM - 7:00 PM	18	-	27	60	-
SATURDAY							
Existing	-	-	-	-	-	-	-
Proposed	-	-	-	-	-	-	-
SUNDAY							
Existing	-	-	-	-	-	-	-
Proposed	-	-	-	-	-	-	-

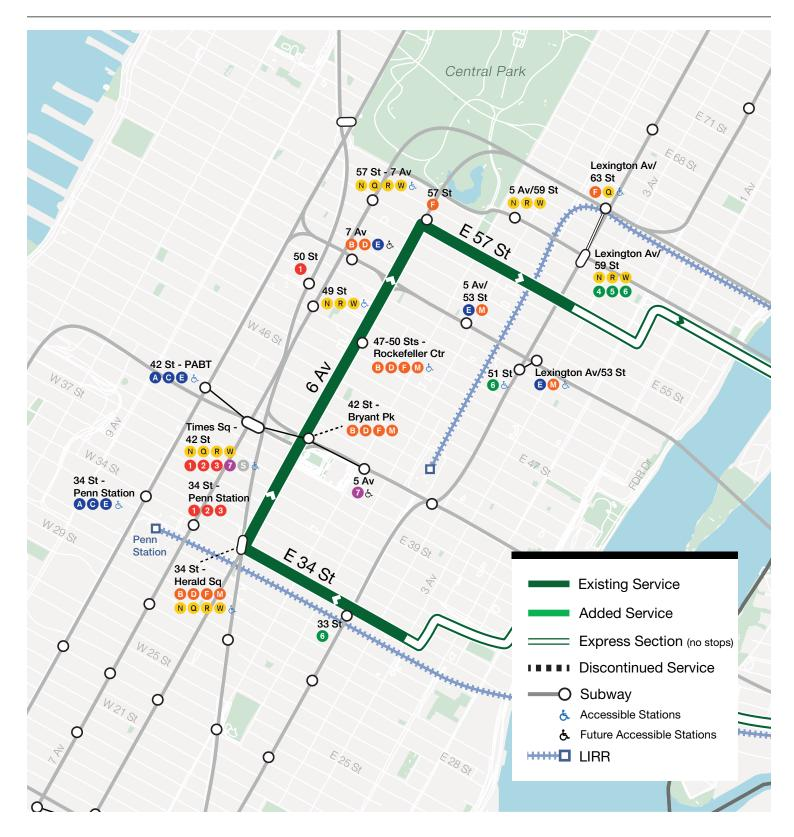
*Frequencies indicate how often the bus arrives on average in the peak direction in minutes.

no change added service reduced service

QN34 Glendale – Midtown via 3rd Avenue



QN34 Glendale – Midtown via 3rd Avenue



QM34 Glendale – Midtown

EASTBOUND to Glendale

On	Street/At Street	Proposal Note
1	3Av/E38St	Кеер
2	3Av/E44St	Кеер
3	3 Av/E 50 St	Кеер
4	3 Av/E 55 St	Кеер
5	Eliot Av/85 St	Кеер
6	Eliot Av/83 Pl	Кеер
7	Eliot Av/80 St	Кеер
8	Eliot Av/77 St	Кеер
9	Eliot Av/74 St	Кеер
10	Eliot Av/69 St	Кеер
	Fresh Pond Rd/Eliot Av	Removed to improve speed & reliability
11	Fresh Pond Rd/Metropolitan Av	Кеер
12	Fresh Pond Rd/Grove St	Кеер
13	Fresh Pond Rd/Palmetto St	Кеер
14	Fresh Pond Rd/Catalpa Av	Кеер
15	Fresh Pond Rd/Myrtle Av	Кеер
16	Myrtle Av/Cypress Hills St	Кеер
17	Myrtle Av/69 St	Кеер
18	Myrtle Av/72 St	Кеер
19	Myrtle Av/73 Pl	Кеер

1	Myrtle Av/73St	Кеер
2	Myrtle Av/71Pl	Кеер
3	Myrtle Av/68 St	Кеер
4	Myrtle Av/Cypress Hills St	Кеер
5	Myrtle Av/Fresh Pond Rd	Кеер
6	Fresh Pond Rd/Catalpa Av	Keep
7	Fresh Pond Rd/Putnam Av	Кеер
8	Fresh Pond Rd/Linden St	Кеер
9	Fresh Pond Rd/Bleecker St	Keep
10	Eliot Av/Fresh Pond Rd	Keep
11	Eliot Av/69 St	Кеер
12	Eliot Av/74 St	Кеер
13	Eliot Av/77 Pl	Кеер
14	Eliot Av/80 St	Кеер
15	Eliot Av/83 Pl	Кеер
16	Eliot Av/85 St	Кеер

On Street/At Street		Proposal Note
17	3Av/E38St	Кеер
18	3Av/E44St	Кеер
19	3 Av/E50 St	Кеер
20	3Av/E55St	Кеер

QN35 Glen Oaks – Midtown via 3rd Avenue

PROPOSED ROUTE SUMMARY

The QM35 will maintain its existing routing between Glen Oaks and Midtown Manhattan.

What's changed since the Proposed Final Plan?

Minor stop balancing

EXISTING ROUTES

QM35

AVERAGE STOP SPACING Existing: 1,255 ft

Proposed: 1,584 ft

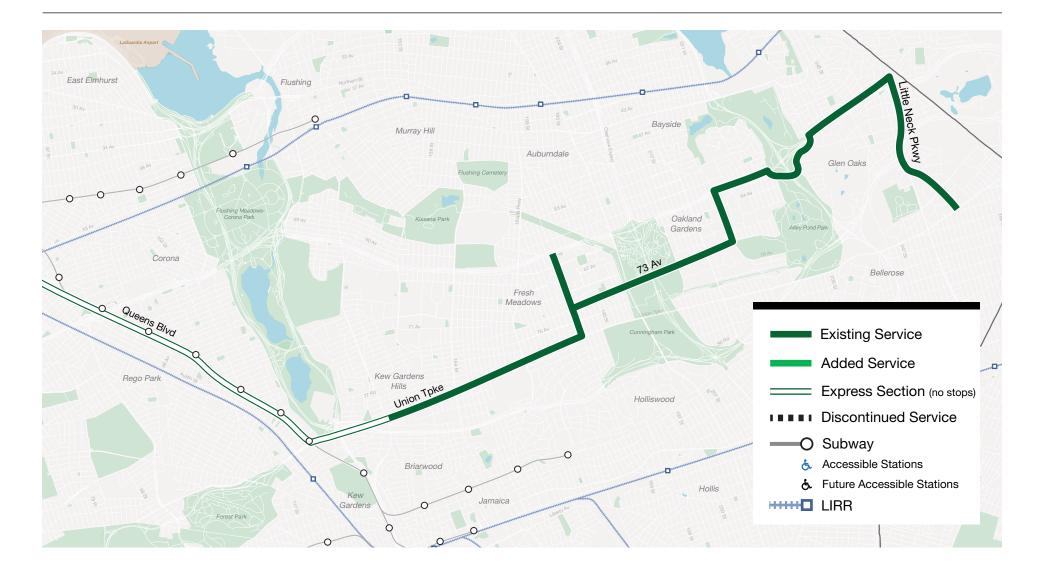
PROPOSED FREQUENCIES* AND HOURS OF OPERATION

	Service Span		AM Peak	Midday	PM Peak	Evening	Late Evening
WEEKDAY			6 am - 9 am	9 am - 3 pm	3 pm - 7 pm	7 pm - 9 pm	9 pm - 12 pm
Existing	WB: 6:10 AM - 8:55 AM	EB: 4:00 PM - 7:00 PM	13	-	30	60	-
Proposed	WB 6:10 AM - 8:55 AM	EB: 4:00 PM - 7:00 PM	13	-	30	60	-
SATURDAY							
Existing	-	-	-	-	-	-	-
Proposed	-	-	-	-	-	-	-
SUNDAY							
Existing	-	-	-	-	-	-	-
Proposed	-	-	-	-	-	-	-

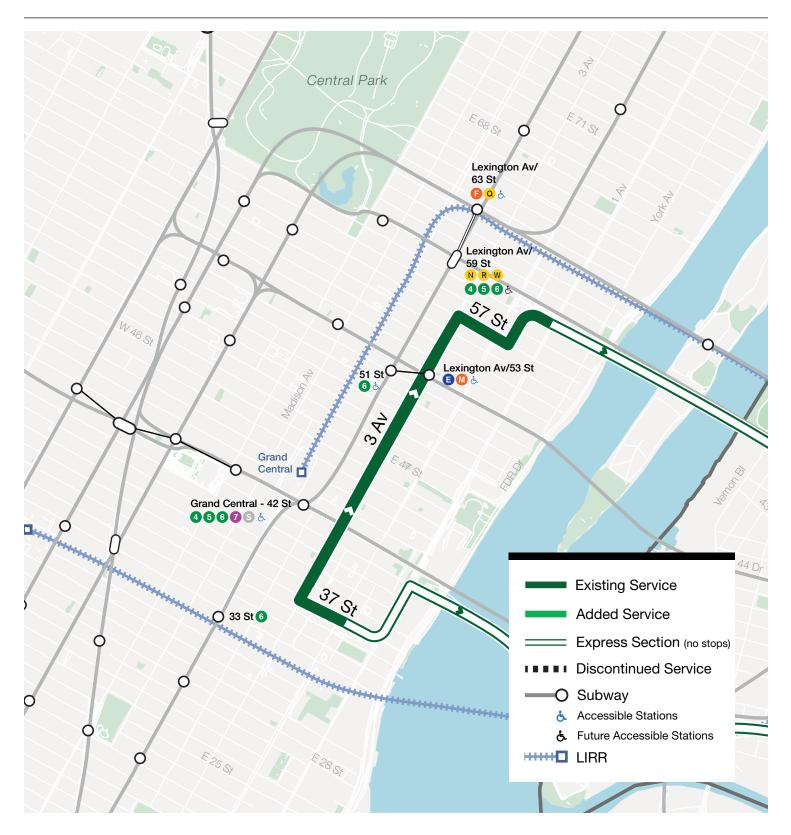
*Frequencies indicate how often the bus arrives on average in the peak direction in minutes.

no change added service reduced service

QN35 Glen Oaks – Midtown via 3rd Avenue



QN35 Glen Oaks – Midtown via 3rd Avenue



QM35 Glen Oaks – Midtown

EASTBOUND to Glen Oaks

On	Street/At Street	Proposal Note
1	3Av/E38St	Кеер
2	3Av/E43St	Кеер
3	3Av/E51St	Кеер
4	3Av/E55St	Кеер
5	Union Tpke/Main St	Кеер
6	Union Tpke/150 St	Кеер
7	Union Tpke/Parsons Blvd	Кеер
8	Union Tpke/164 St	Кеер
9	Union Tpke/168 St	Кеер
10	Union Tpke/Utopia Pkwy	Кеер
11	Union Tpke/Chevy Chase St	Кеер
	188 St/75 Av	Removed to improve speed & reliability
12	188 St/73 Av	Кеер
13	73 Av/192 St	Кеер
14	73 Av/197 St	Кеер
15	73 Av/210 St	Кеер
16	73 Av/213 St	Кеер
17	73 Av/Bell Blvd	Кеер
18	73 Av/220 St	Кеер
19	Springfield Blvd/69 Av	Кеер
20	Springfield Blvd/67 Av	Кеер
	Springfield Blvd/64 Av	Removed to improve speed & reliability
21	Springfield Blvd/Horace Harding ExpwyS	Кеер
	Horace Harding Expwy/224 St	Removed to improve speed & reliability
22	Horace Harding Expwy/Cloverdale Blvd	Кеер
23	Horace Harding Expwy/231St	Кеер
24	Douglaston Pkwy/65 Av	Кеер
25	Douglaston Pkwy/Douglaston Plaza	Кеер
	Horace Harding Expwy/Douglaston Pkwy	Removed to improve speed & reliability
	Horace Harding Expwy/244 St	Removed to improve speed & reliability
	Horace Harding Expwy/246 Pl	Removed to improve speed & reliability
26	Horace Harding Expwy/Marathon Pkwy	Кеер
	Horace Harding Expwy/251 St	Removed to improve speed & reliability
27	Horace Harding Expwy/Little Neck Pkwy	Кеер

EASTBOUND to Glen Oaks

On	Street/At Street	Proposal Note
28	Little Neck Pkwy/58 Av	Кеер
29	Little Neck Pkwy/61 Av	Кеер
30	Little Neck Pkwy/Cullman Av	Кеер
	Little Neck Pkwy/Grand Central Pkwy	Removed to improve speed & reliability
31	31 260 St/Little Neck Pkwy Keep	
	260 St/73 Av	Removed to improve speed & reliability
32	260 St/74 Av	Кеер
33	Union Tpke/260 St	Кеер

1	260 St/Union Tpke	Кеер
2	260 St/74 Av	Кеер
	260 St/73 Av	Removed to improve speed & reliability
3	260 St/Little Neck Pkwy	Кеер
	Little Neck Pkwy/Grand Central Pkwy	Removed to improve speed and reliability
4	Little Neck Pkwy/255 St	Кеер
5	Little Neck Pkwy/61 Av	Кеер
6	Little Neck Pkwy/58 Av	Кеер
7	Horace Harding Expwy/Little Neck Pkwy	Кеер
8	Horace Harding Expwy/Marathon Pkwy	Кеер
9	Douglaston Pkwy/61 Av	Кеер
10	Douglaston Pkwy/65 Av	Кеер
11	W Alley Rd/233 St	Кеер
12	Horace Harding Expwy/Cloverdale Blvd	Кеер
13	Springfield Blvd/Horace Harding Expwy S	Кеер
14	Springfield Blvd/67 Av	Кеер
15	Springfield Blvd/73 Av	Кеер
	73 Av/218 St	Removed to improve speed & reliability
16	73 Av/Bell Blvd	Кеер
17	73 Av/213 St	Кеер
18	73 Av/210 St	Кеер
19	73 Av/198 St	Кеер
20	73 Av/193 St	Кеер
	188 St/64 Av	Removed to improve speed & reliability
	188 St/186 Ln	Removed to improve speed & reliability
21	188 St/73 Av	Кеер
	188 St/75 Av	Removed to improve speed & reliability

On	Street/At Street	Proposal Note
22	Union Tpke/188 St	Кеер
23	Union Tpke/Utopia Pkwy	Кеер
24	Union Tpke/168 St	Кеер
25	Union Tpke/164 St	Кеер
26	Union Tpke/Parsons Blvd	Кеер
27	Union Tpke/153 St	Кеер
28	Union Tpke/Main St	Кеер
29	3Av/E38St	Кеер
30	3Av/E43St	Кеер
31	3Av/E51St	Кеер
32	3 Av/E 55 St	Кеер



QN36 North Shore Towers – Midtown via 3rd Avenue

PROPOSED ROUTE SUMMARY

The QM36 will maintain its existing routing between North Shore Towers and Midtown Manhattan. The route will no longer make stops west of 188 St, where other express bus services will still stop. AM peak frequencies will increase and service spans will change.

What's changed since the Proposed Final Plan?

No changes

EXISTING ROUTES QM36 AVERAGE STOP SPACING Existing: 1,930 ft Proposed: 2,146 ft

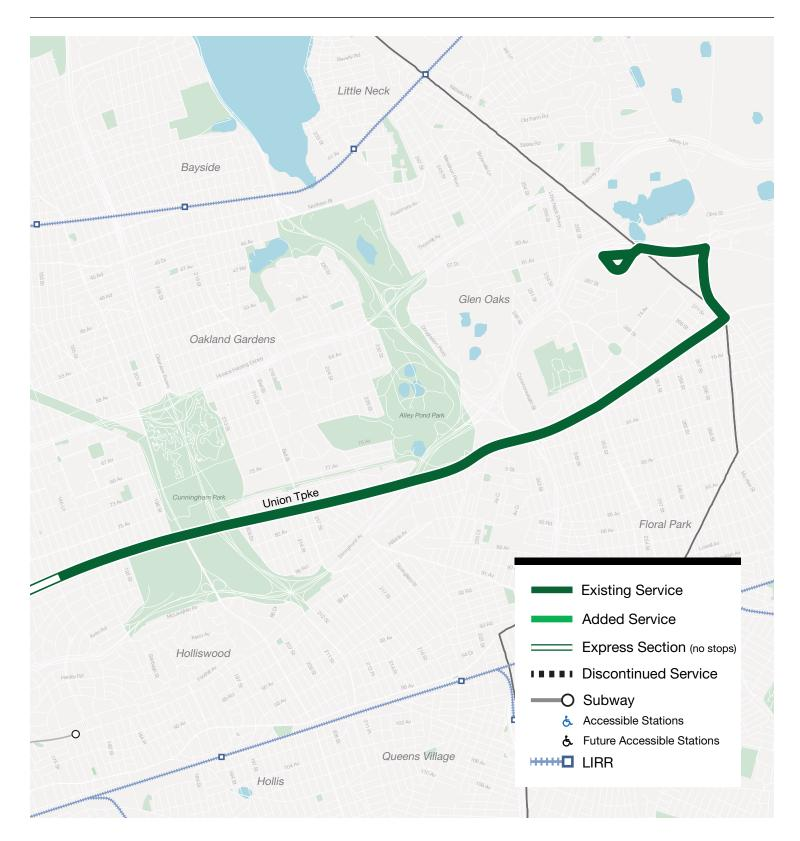
PROPOSED FREQUENCIES* AND HOURS OF OPERATION

	Service Span		AM Peak	Midday	PM Peak	Evening	Late Evening
WEEKDAY			6 am - 9 am	9 am - 3 pm	3 pm - 7 pm	7 pm - 9 pm	9 pm - 12 pm
Existing	WB: 6:40 AM - 7:45 AM	EB: 5:15 PM - 6:20 PM	24	-	30	_	-
Proposed	WB: 6:40 AM - 7:45 AM	EB: 5:20 PM - 6:30 PM	20	-	30	-	-
SATURDAY							
Existing	-	-	-	-	-	-	-
Proposed	-	-	-	-	-	-	-
SUNDAY							
Existing	-	-	-	-	-	-	-
Proposed	-	-	-	-	-	-	-

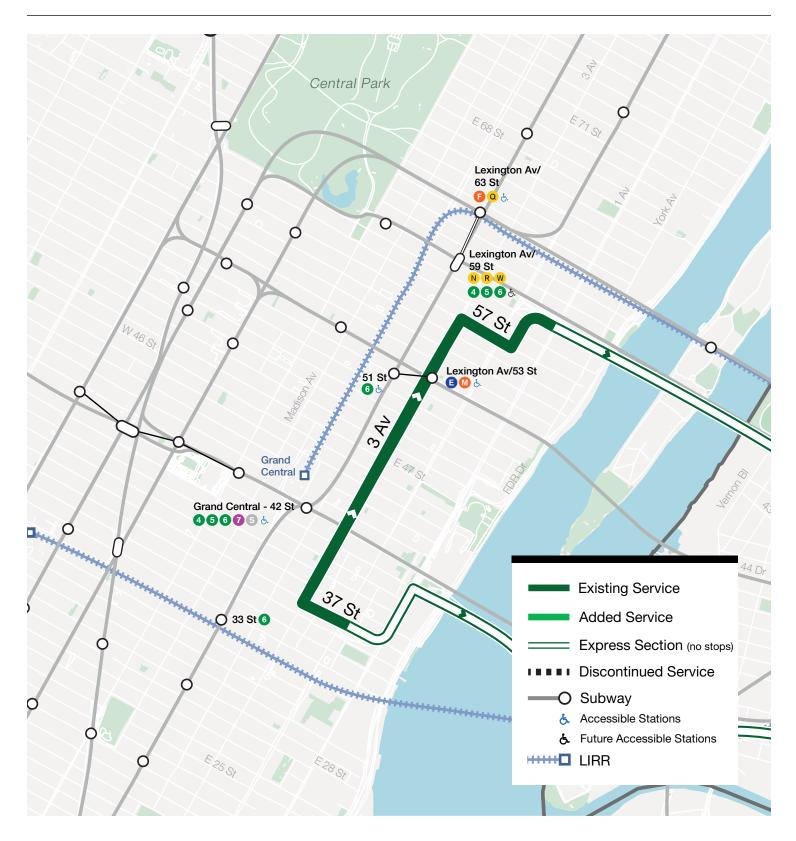
*Frequencies indicate how often the bus arrives on average in the peak direction in minutes.

no change added service reduced service

QN36 North Shore Towers – Midtown via 3rd Avenue



QN36 North Shore Towers – Midtown via 3rd Avenue



QM36 North Shore Towers – Midtown

EASTBOUND to North Shore Towers

On	Street/At Street	Proposal Note
1	3Av/E38St	Кеер
2	3Av/E43St	Кеер
3	3Av/E51St	Кеер
4	3 Av/E 55 St	Кеер
	Union Tpke/Main St	Removed to improve speed & reliability
	Union Tpke/150 St	Removed to improve speed & reliability
	Union Tpke/Parsons Blvd	Removed to improve speed & reliability
	Union Tpke/164 St	Removed to improve speed & reliability
	Union Tpke/168 St	Removed to improve speed & reliability
	Union Tpke/Utopia Pkwy	Removed to improve speed & reliability
5	Union Tpke/Chevy Chase St	Кеер
6	Union Tpke/193 St	Кеер
7	Union Tpke/211St	Кеер
8	Union Tpke/Bell Blvd	Кеер
9	Union Tpke/226 St	Кеер
10	Union Tpke/234 St	Кеер
	Union Tpke/Winchester Blvd	Removed to improve speed & reliability
11	Union Tpke/248 St	Кеер
12	Union Tpke/252 St	Кеер
13	Union Tpke/260 St	Кеер
14	Union Tpke/265 St	Кеер
15	Union Tpke/271St	Кеер
	Lakeville Rd/Union Tpke	Removed to improve speed & reliability
16	Lakeville Rd/LIJ Medical Center	Кеер
17	Grand Central Pkwy/North Shore Towers	Кеер

1	Grand Central Pkwy/North Shore Towers	Кеер
2	Lakeville Rd/LIJ Medical Center	Кеер
3	Union Tpke/Hewlett St	Кеер
4	Union Tpke/265 St	Кеер
5	Union Tpke/260 St	Кеер
6	Union Tpke/Little Neck Pkwy	Кеер
7	Union Tpk/248 St	Кеер
	Union Tpke/Winchester Blvd	Removed to improve speed & reliability
8	Union Tpke/235 St	Кеер

On	Street/At Street	Proposal Note
9	Union Tpke/226 St	Кеер
10	Union Tpke/Bell Blvd	Кеер
11	Union Tpke/211St	Кеер
12	Union Tpke/193 St	Кеер
	Union Tpke/188 St	Removed to improve speed & reliability
13	Union Tpke/187 St	Added at existing bus stop
	Union Tpke/Utopia Pkwy	Removed to improve speed & reliability
	Union Tpke/168 St	Removed to improve speed & reliability
	Union Tpke/164 St	Removed to improve speed & reliability
	Union Tpke/Parsons Blvd	Removed to improve speed & reliability
	Union Tpke/153 St	Removed to improve speed & reliability
	Union Tpke/Main St	Removed to improve speed & reliability
14	3Av/E38St	Кеер
15	3Av/E43St	Кеер
16	3Av/E51St	Кеер
17	3Av/E55St	Кеер

QN40 LeFrak City – Midtown via 3rd Avenue

PROPOSED ROUTE SUMMARY

The QM40 will maintain its existing routing between LeFrak City and Midtown Manhattan.

What's changed since the Proposed Final Plan?

No changes

EXISTING ROUTES

QM40

AVERAGE STOP SPACING Existing: 1,208 ft

Proposed: 1,302 ft

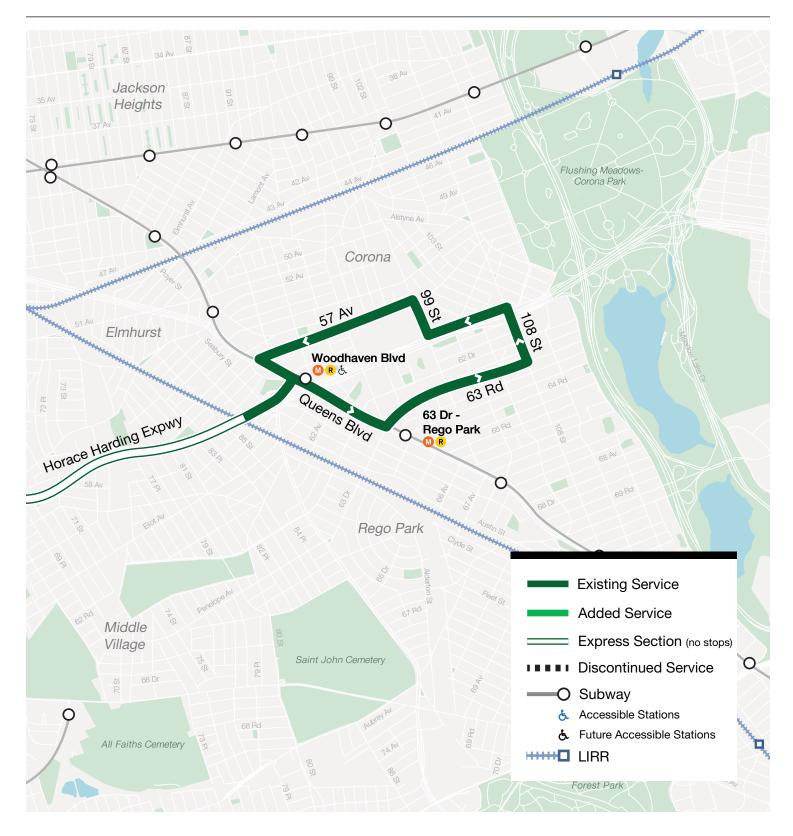
PROPOSED FREQUENCIES* AND HOURS OF OPERATION

	Service Span		AM Peak	Midday	PM Peak	Evening	Late Evening
WEEKDAY			6 am - 9 am	9 am - 3 pm	3 pm - 7 pm	7 pm - 9 pm	9 pm - 12 pm
F uisting		FD: 4:00 DM - 7:00 DM	00		00	<u></u>	
Existing	WB: 6:45 AM - 8:45 AM	EB: 4:00 PM - 7:00 PM	36	-	30	60	-
Proposed	WB: 6:45 AM - 8:45 AM	EB: 4:00 PM - 7:00 PM	36	-	45	60	-
SATURDAY	SATURDAY						
Existing	-	-	-	-	-	-	-
Proposed	-	-	-	-	-	-	-
SUNDAY							
Existing	-	-	-	-	-	-	-
Proposed	-	-	-	-	-	-	-

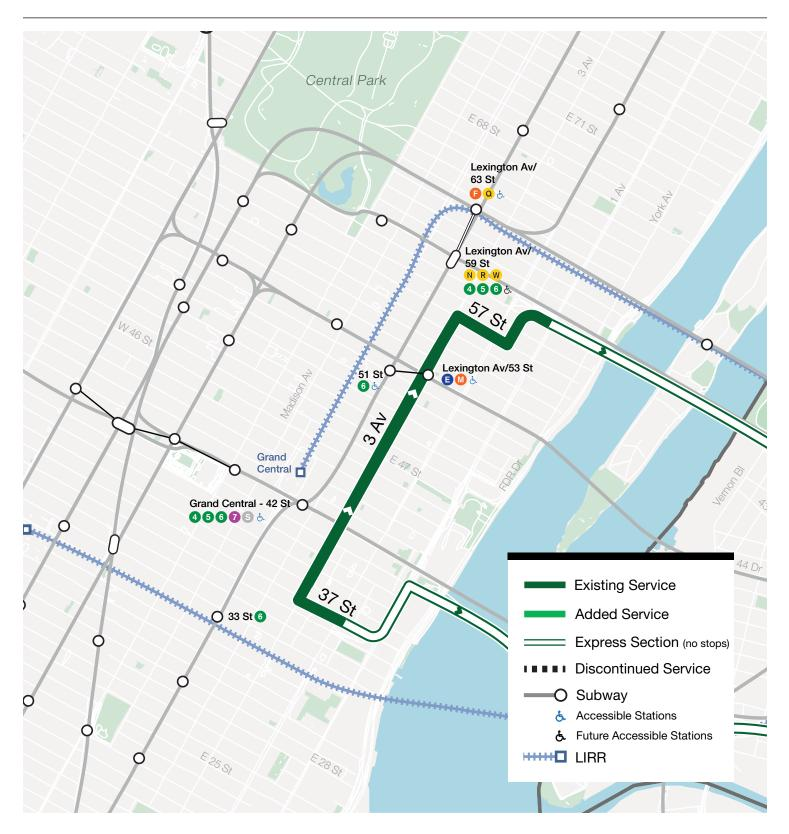
*Frequencies indicate how often the bus arrives on average in the peak direction in minutes.

no change i added service i reduced service

QN40 LeFrak City – Midtown via 3rd Avenue



QN40 LeFrak City – Midtown via 3rd Avenue



QM40 LeFrak City – Midtown

EASTBOUND to LeFrak City

On Street/At Street		Proposal Note			
1	3Av/E38St	Кеер			
2	3Av/E44St	Кеер			
3	3Av/E50St	Кеер			
4	3Av/E55St	Кеер			
5	Woodhaven Blvd/Booth St	Кеер			
6	63 Rd/Queens Blvd	Кеер			
7	63 Rd/98 Pl	Кеер			
8	63 Rd/102 St	Кеер			
9	108 St/63 Rd	Кеер			
10	108 St/62 Dr	Кеер			
11	Horace Harding Expwy/Westside Av	Кеер			
12	99 St/60 Av	Кеер			
13	57 Av/99 St	Кеер			
14	57 Av/98 St	Кеер			
	57 Av/97 St	Removed to improve speed & reliability			
15	Junction Blvd/57 Av	Кеер			

1	63 Rd/98 Pl	Кеер
2	63 Rd/102 St	Кеер
3	108 St/63 Rd	Кеер
4	108 St/62 Dr	Кеер
5	Horace Harding Expwy/Westside Av	Кеер
6	99 St/60 Av	Кеер
7	57 Av/99 St	Кеер
8	57 Av/98 St	Кеер
	57 Av/97 St	Removed to improve speed & reliability
9	57 Av/Junction Blvd	Кеер
10	57 Av/92 St	Кеер
11	Woodhaven Blvd/Hoffman Dr	Кеер
12	3Av/E38St	Кеер
13	3Av/E44St	Кеер
14	3Av/E50St	Кеер
15	3Av/E55St	Кеер

QN42 Forest Hills – Midtown via 3rd Avenue

PROPOSED ROUTE SUMMARY

The QM42 will be shortened to Metropolitan Av/71 Rd due to low ridership. Service on the discontinued segment will be provided by the Q23 and QM15. Peak frequencies will decrease and service spans will change due to low ridership.

What's changed since the Proposed Final Plan?

Minor stop balancing

Restored service on Metropolitan Av in response to public feedback

EXISTING ROUTES

QM42

AVERAGE STOP SPACING Existina: 1.471 ft

Proposed: 1,601ft

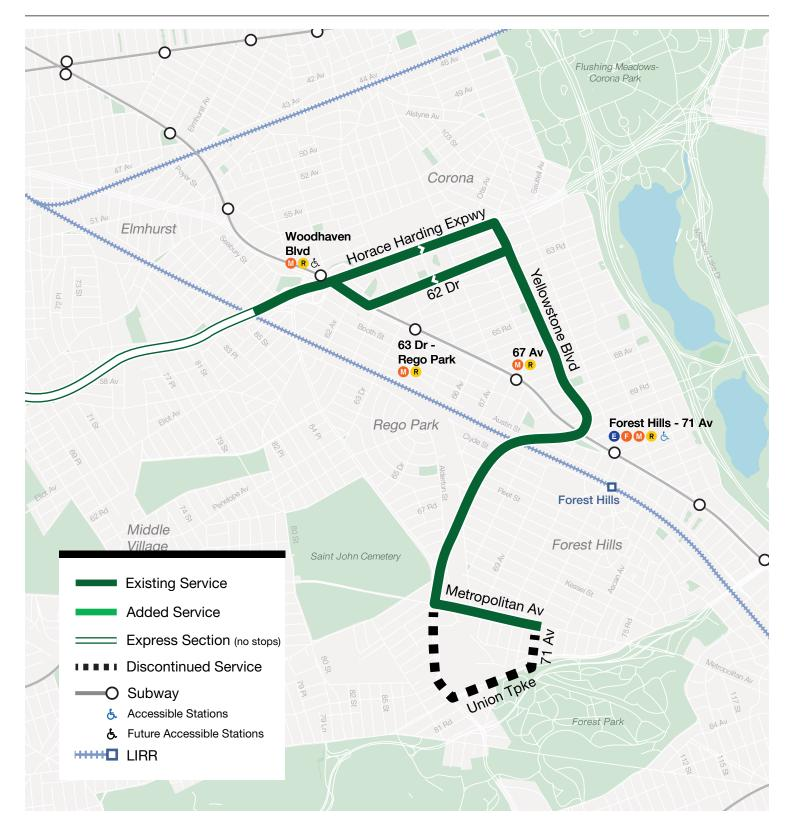
PROPOSED FREQUENCIES* AND HOURS OF OPERATION

	Service Span		AM Peak	Midday	PM Peak	Evening	Late Evening
WEEKDAY			6 am - 9 am	9 am - 3 pm	3 pm - 7 pm	7 pm - 9 pm	9 pm - 12 pm
Existing	WB: 7:00 AM - 8:45 AM	EB: 4:40 PM - 7:10 PM	20	-	36	60	-
Proposed	WB: 7:00 AM - 8:50 AM	EB: 4:40 PM - 7:10 PM	24		45	60	
SATURDAY							
Existing	-	-	-	-	-	-	-
Proposed	-	-	-	-	-	-	-
SUNDAY							
Existing	-	-	-	-	-	-	-
Proposed	-	-	-	-	-	-	-

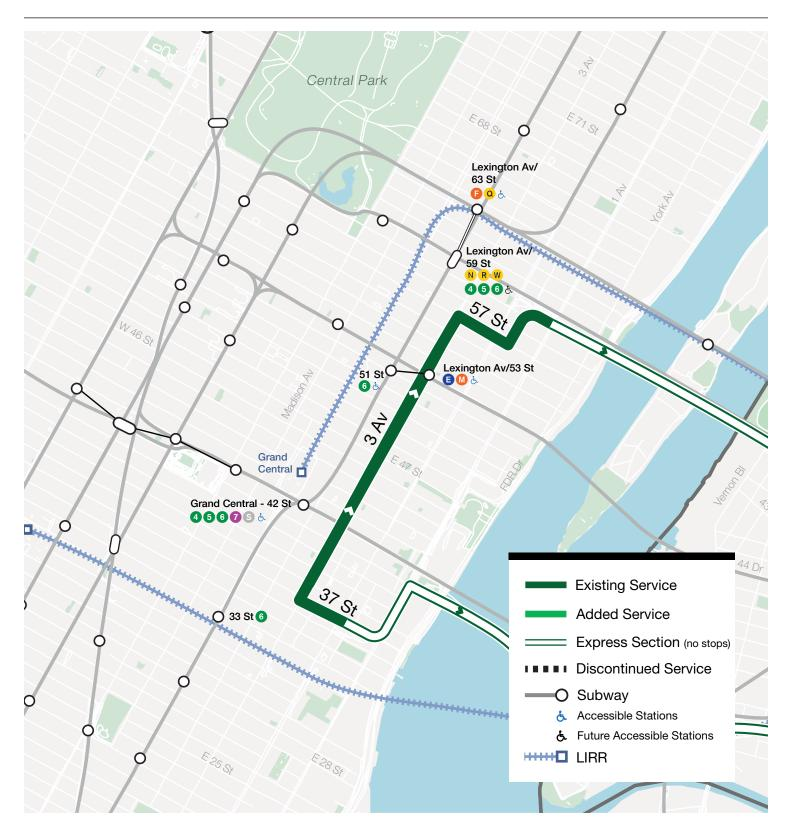
*Frequencies indicate how often the bus arrives on average in the peak direction in minutes.

no change added service reduced service

QN42 Forest Hills – Midtown via 3rd Avenue



QN42 Forest Hills – Midtown via 3rd Avenue



QM42 Forest Hills – Midtown

EASTBOUND to Forest Hills

On	Street/At Street	Proposal Note
1	3 Av/E38 St	Кеер
2	3Av/E44St	Кеер
3	3 Av/E 50 St	Кеер
4	3 Av/E55 St	Кеер
5	Woodhaven Blvd/Booth St	Кеер
6	Horace Harding Expwy/97 St	Added at existing bus stop
	Horace Harding Expwy/98 St	Removed to improve speed & reliability
7	Horace Harding Expwy/99 St	Added at existing bus stop
8	Yellowstone Blvd/62 Rd	Кеер
9	Yellowstone Blvd/63 Dr	Кеер
10	Yellowstone Blvd/65 Av	Кеер
11	Yellowstone Blvd/67 Av	Кеер
12	Yellowstone Blvd/68 Av	Кеер
13	Yellowstone Blvd/69 Av	Кеер
14	Yellowstone Blvd/Queens Blvd	Кеер
	Yellowstone Blvd/Austin St	Removed to improve speed & reliability
15	Yellowstone Blvd/Burns St	Кеер
	Yellowstone Blvd/Groton St	Removed to improve speed & reliability
16	Yellowstone Blvd/Kessel St	Кеер
	Yellowstone Blvd/Alderton St	Removed to improve speed & reliability
17	Metropolitan Av/Woodhaven Blvd	Added at existing bus stop
	Metropolitan Av/Selfridge St	Removed to improve speed & reliability
	Metropolitan Av/70 Rd	Removed to improve speed & reliability
18	Metropolitan Av/71 Rd	Added at existing bus stop
	Union Tpke/Crescent Apartments	Removed due to new routing
	Metropolitan Av/71 Rd	Removed due to new routing
1	Metropolitan Av/71 Av	Added at existing bus stop
	Union Tpke/Crescent Apartments	Removed due to new routing
2	Metropolitan Av/Alderton St	Added at existing bus stop
	Woodhaven Blvd/Metropolitan Av	Removed due to new routing
	Yellowstone Blvd/68 Rd	Removed due to new routing
3	Yellowstone Blvd/Juno St	Кеер
	Yellowstone Blvd/Groton St	Removed to improve speed & reliability
4	Yellowstone Blvd/Clyde St	Кеер
5	Yellowstone Blvd/Gerard Pl	Кеер

WESTBOUND to Midtown

On	Street/At Street	Proposal Note
6	Yellowstone Blvd/69 Av	Кеер
7	Yellowstone Blvd/68 Av	Кеер
8	Yellowstone Blvd/67 Av	Кеер
9	Yellowstone Blvd/64 Rd	Кеер
10	62 Dr/Yellowstone Blvd	Кеер
11	62 Dr/98 St	Кеер
12	Woodhaven Blvd/Hoffman Dr	Кеер
13	3Av/E38St	Кеер
14	3Av/E44St	Кеер
15	3 Av/E 50 St	Кеер
16	3 Av/E 55 St	Кеер

QN44 Electchester – Midtown via 3rd Avenue

PROPOSED ROUTE SUMMARY

The QM44 will maintain its existing routing between Electchester and Midtown Manhattan. AM peak frequencies will decrease due to low ridership.

What's changed since the Proposed Final Plan?

No changes

EXISTING ROUTES

QM44

AVERAGE STOP SPACING Existina: 1.090 ft Proposed: 1,295 ft

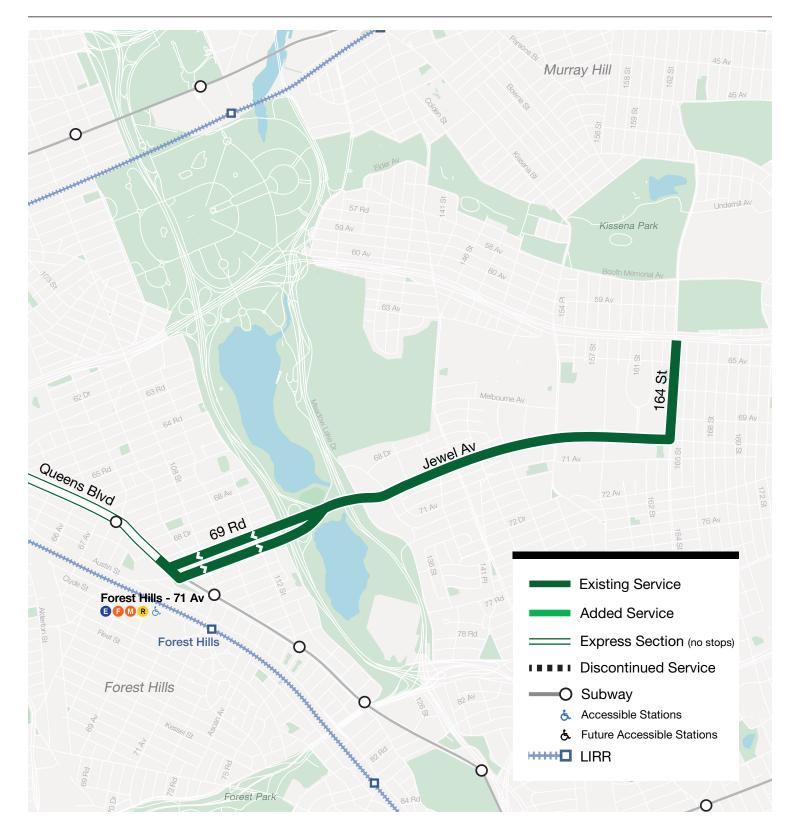
PROPOSED FREQUENCIES* AND HOURS OF OPERATION

	Service Span		AM Peak	Midday	PM Peak	Evening	Late Evening
WEEKDAY			6 am - 9 am	9 am - 3 pm	3 pm - 7 pm	7 pm - 9 pm	9 pm - 12 pm
Existing	WB: 6:50 AM - 9:20 AM	EB: 4:35 PM - 6:05 PM	30	-	45	-	-
Proposed	WB: 6:50 AM - 9:20 AM	EB: 4:35 PM - 6:05 PM	36	-	45	-	-
SATURDAY					-		
Existing	-	-	-	-	-	-	-
Proposed	-	-	-	-	-	-	-
SUNDAY							
Existing	-	-	-	-	-	-	-
Proposed	-	-	-	-	-	-	-

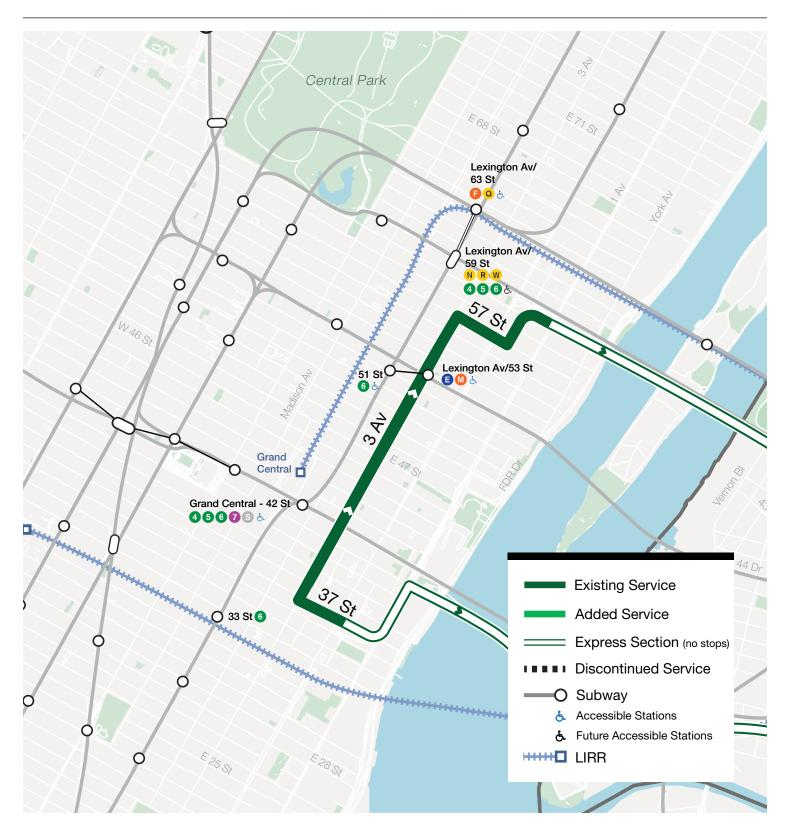
*Frequencies indicate how often the bus arrives on average in the peak direction in minutes.

no change added service reduced service

QN44 Electchester – Midtown via 3rd Avenue



QN44 Electchester – Midtown via 3rd Avenue



Queens Bus Network Redesign

QM44 Electchester – Midtown

EASTBOUND to Electchester

On	Street/At Street	Proposal Note
1	3 Av/E39 St	Кеер
2	3Av/E43St	Кеер
3	3Av/E51St	Кеер
4	3 Av/E55 St	Кеер
5	Jewel Av/Queens Blvd	Кеер
6	Jewel Av/108 St	Кеер
	Jewel Av/110 St	Removed to improve speed & reliability
7	Jewel Av/112 St	Кеер
	Jewel Av/Park Dr E	Removed to improve speed & reliability
8	Jewel Av/136 St	Кеер
	Jewel Av/138 St	Removed to improve speed & reliability
9	Jewel Av/Main St	Кеер
10	Jewel Av/150 St	Кеер
11	Jewel Av/Kissena Blvd	Кеер
12	Jewel Av/Parsons Blvd	Кеер
13	164 St/Jewel Av	Кеер
	164 St/67 Av	Removed to improve speed & reliability
14	164 St/Horace Harding Expwy	Кеер

WESTBOUND to Midtown

1	164 St/Horace Harding Expwy	Кеер
2	164 St/69 Av	Кеер
3	Jewel Av/161St	Кеер
4	Jewel Av/Parsons Blvd	Кеер
5	Jewel Av/Kissena Blvd	Кеер
6	Jewel Av/150 St	Кеер
7	Jewel Av/Main St	Кеер
	Jewel Av/138 St	Removed to improve speed & reliability
8	Jewel Av/136 St	Кеер
9	69 Rd/112 St	Кеер
	69 Rd/110 St	Removed to improve speed & reliability
10	69 Rd/108 St	Кеер
11	69 Rd/Queens Blvd	Кеер
12	3 Av/E 39 St	Кеер
13	3 Av/E 43 St	Кеер
14	3Av/E51St	Кеер
15	3Av/E55St	Кеер

QM63 Rosedale – Midtown via Madison Avenue

PROPOSED ROUTE SUMMARY

The X63 will be renamed the QM63. In Queens, the QM63 will be rerouted to use 249 St instead of Sunrise Hwy in both directions to avoid a difficult turn. Midtown-bound QM63 trips will make stops on 23 St, Madison Av, and 57 St. Service on 3 and 5 Avs will be discontinued. The Queens-bound QM63 routing in Manhattan will not change. Peak frequency will decrease slightly, and service spans will change in response to low ridership.

What's changed since the Proposed Final Plan?

Minor stop balancing

Revised routing in Rosedale in response to public feedback

EXISTING ROUTES X63 AVERAGE STOP SPACING Existing: 1,358 ft Proposed: 1,382 ft

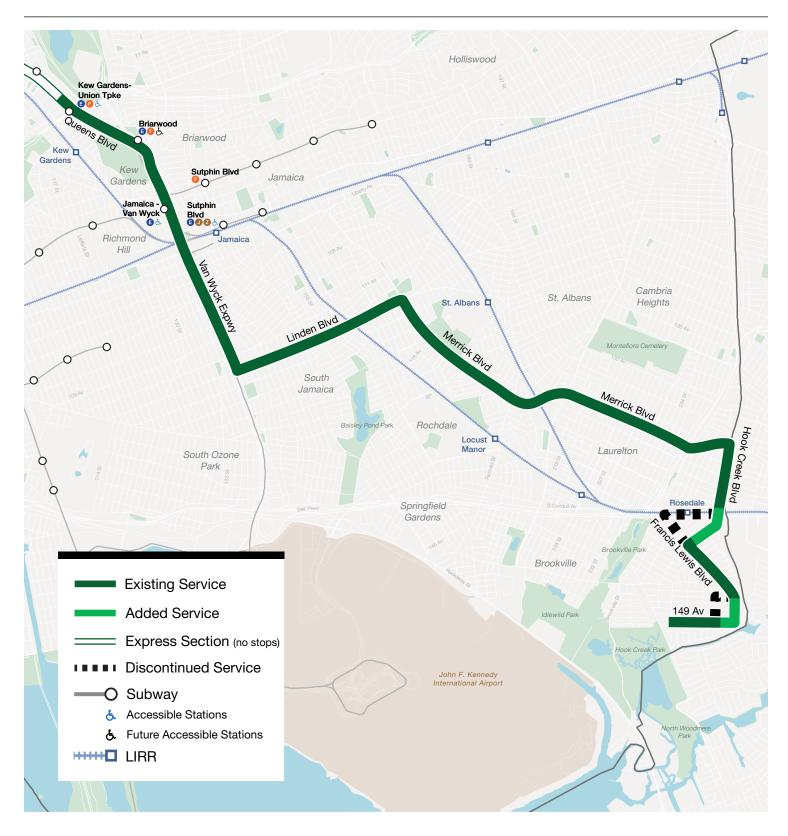
PROPOSED FREQUENCIES* AND HOURS OF OPERATION

	Service Span		AM Peak	Midday	PM Peak	Evening	Late Evening
WEEKDAY			6 am - 9 am	9 am - 3 pm	3 pm - 7 pm	7 pm - 9 pm	9 pm - 12 pm
Existing	WB: 5:21 AM - 8:10 AM	EB: 3:49 PM - 7:00 PM	20	-	18	60	-
Proposed	WB: 5:20 AM - 8:15 AM	EB: 3:50 PM - 7:00 PM	23	-	20	60	-
SATURDAY							
Existing	-	-	-	-	-	-	-
Proposed	-	-	-	-	-	-	-
SUNDAY							
Existing	-	-	-	-	-	-	-
Proposed	-	-	-	-	-	-	-

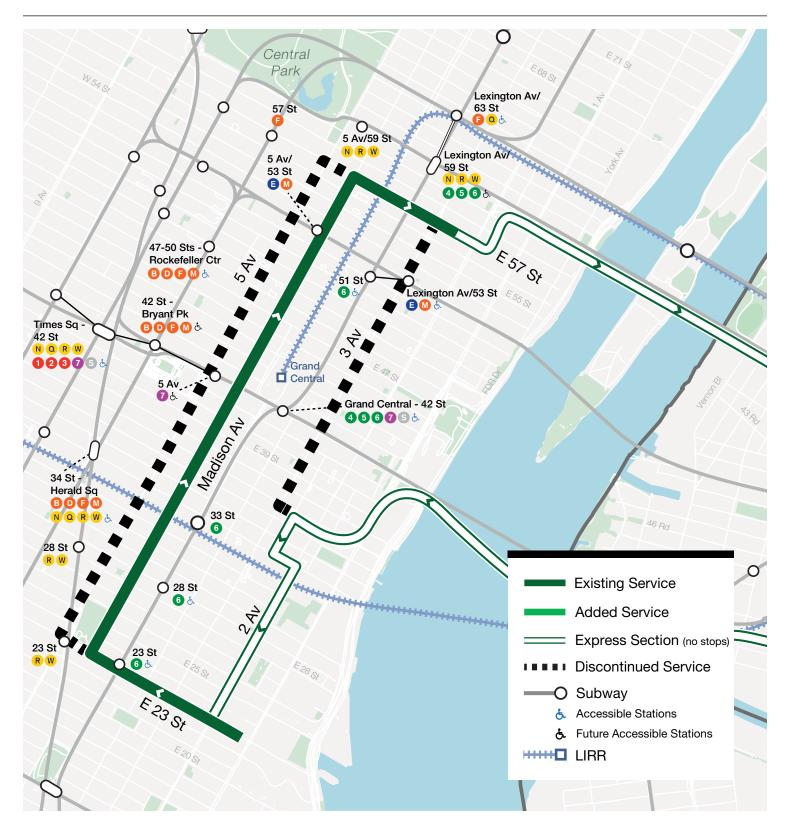
*Frequencies indicate how often the bus arrives on average in the peak direction in minutes.

no change added service reduced service

QN63 Rosedale – Midtown via Madison Avenue



QN63 Rosedale – Midtown via Madison Avenue



QM63 Rosedale – Midtown

EASTBOUND to Rosedale

On	Street/At Street	Proposal Note
1	E23St/1Av	Кеер
2	E 23 St/Lexington Av	Кеер
3	Madison Av/E 25 St	Кеер
4	Madison Av/E 29 St	Кеер
5	Madison Av/E33St	Кеер
6	Madison Av/E 40 St	Кеер
7	Madison Av/E49St	Кеер
8	Madison Av/E54St	Кеер
9	E57St/3Av	Кеер
10	Queens Blvd/Woodhaven Blvd	Added at existing bus stop
11	Queens Blvd/Union Tpke	Кеер
12	Queens Blvd/83 Av	Added at existing bus stop
13	Linden Blvd/Van Wyck Expwy	Кеер
14	Linden Blvd/Sutphin Blvd	Кеер
15	Linden Blvd/Guy R Brewer Blvd	Кеер
16	Merrick Blvd/Linden Blvd	Кеер
17	Merrick Blvd/Baisley Blvd	Кеер
18	Merrick Blvd/130 Rd	Кеер
19	Merrick Blvd/Springfield Blvd	Кеер
20	Merrick Blvd/224 St	Кеер
21	Merrick Blvd/233 St	Кеер
22	Merrick Blvd/243 St	Кеер
23	Merrick Blvd/Hook Creek Blvd	Кеер
24	Hook Creek Blvd/136 Av	Added at existing bus stop
25	Hook Creek Blvd/Sunrise Hwy	Added at existing bus stop
	Francis Lewis Blvd/South Conduit Av	Removed due to new routing
26	Francis Lewis Blvd/Caney Ln	Newstoplocation
27	Francis Lewis Blvd/255 St	Кеер
28	Francis Lewis Blvd/148 Av	Кеер
	148 Av/259 St	Removed due to new routing
	259 St/149 Av	Removed due to new routing
29	149 Av/257 St	Кеер
30	253 St/149 Av	Кеер

WESTBOUND to Midtown

1	149 Av/253 St	Кеер	
2	149 Av/257 St	Кеер	
	259 St/149 Av	Removed due to new routing	

EASTBOUND to Rosedale

On	Street/At Street	Proposal Note
	148 Av/259 St	Removed due to new routing
3	Francis Lewis Blvd/147 Dr	Кеер
4	Francis Lewis Blvd/256 St	Кеер
5	Francis Lewis Blvd/249 St	Newstoplocation
	Francis Lewis Blvd/245 St	Removed due to new routing
6	Hook Creek Blvd/N Conduit Av	Кеер
7	Hook Creek Blvd/136 Av	Added at existing bus stop
8	Merrick Blvd/Hook Creek Blvd	Кеер
9	Merrick Blvd/242 St	Кеер
10	Merrick Blvd/233 St	Кеер
11	Merrick Blvd/224 St	Кеер
12	Merrick Blvd/Ridgedale St	Кеер
13	Merrick Blvd/Farmers Blvd	Кеер
14	Merrick Blvd/Baisley Blvd	Кеер
15	Linden Blvd/Merrick Blvd	Кеер
16	Linden Blvd/Guy R Brewer Blvd	Кеер
17	Linden Blvd/Sutphin Blvd	Кеер
18	Linden Blvd/Van Wyck Expwy	Кеер
19	Queens Blvd/Hoover Av	Кеер
20	Queens Blvd/78 Av	Кеер
	E37St/3Av	Removed due to new routing
	3 Av/E 42 St	Removed due to new routing
	3 Av/E 47 St	Removed due to new routing
	3 Av/E 55 St	Removed due to new routing
	E 57 St/Lexington Av	Removed due to new routing
	E 57 St/Park Av	Removed due to new routing
	5 Av/W 56 St	Removed due to new routing
	5 Av/W 52 St	Removed due to new routing
	6 Av/W 52 St	Removed due to new routing
	5 Av/W 45 St	Removed due to new routing
	5 Av/W 37 St	Removed due to new routing
	5 Av/32 St	Removed due to new routing
	5 Av/W 26 St	Removed due to new routing
	E23St/Broadway	Removed due to new routing
	E 23 St/Lexington Av	Removed due to new routing
	E23St/3Av	Removed due to new routing
	1Av/23St	Removed due to new routing
21	E23St/2Av	Added at existing bus stop
22	E 23 St/Lexington Av	Added at existing bus stop
23	Madison Av/E 25 St	Added at existing bus stop

WESTBOUND to Midtown

On	Street/At Street	Proposal Note
24	Madison Av/E 29 St	Added at existing bus stop
25	Madison Av/E33St	Added at existing bus stop
26	Madison Av/E 40 St	Added at existing bus stop
27	Madison Av/E 49 St	Added at existing bus stop
28	Madison Av/E54St	Added at existing bus stop
29	E57St/3Av	Added at existing bus stop

QN64 Elmont – Midtown via Madison Avenue

PROPOSED ROUTE SUMMARY

The X64 will be renamed the QM64. The route will be extended into Elmont to a new stop at Elmont Rd/Dutch Broadway to improve connections. Midtown-bound QM64 trips will make stops on 23 St, Madison Av, and 57 St. Service on 3 and 5 Avs will be discontinued. The Queens-bound QM64 routing in Manhattan will not change. AM peak frequencies will decrease slightly due to low ridership.

What's changed since the Proposed Final Plan?

Added eastbound stop at Queens Blvd/83 Av to match westbound

EXISTING ROUTES X64 AVERAGE STOP SPACING Existing: 2,021 ft Proposed: 2,238 ft

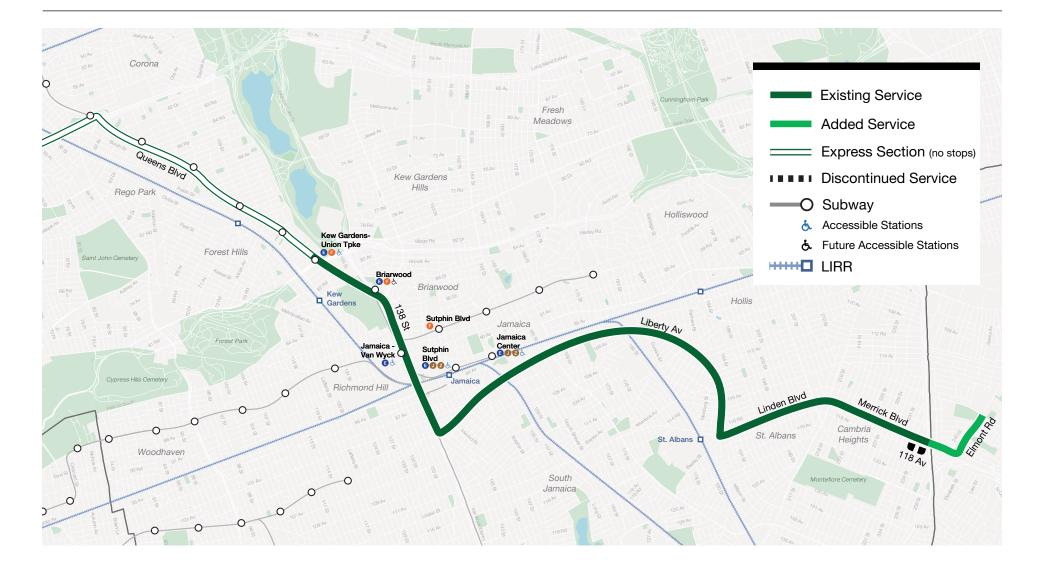
PROPOSED FREQUENCIES* AND HOURS OF OPERATION

	Service	e Span	AM Peak	Midday	PM Peak	Evening	Late Evening
WEEKDAY			6 am - 9 am	9 am - 3 pm	3 pm - 7 pm	7 pm - 9 pm	9 pm - 12 pm
Existing	WB: 5:50 AM - 8:15 AM	EB: 4:15 PM - 6:40 PM	26	-	30	-	-
Proposed	WB: 5:50 AM - 8:10 AM	EB: 4:15 PM - 6:40 PM	30	-	30	-	-
SATURDAY							
Existing	-	-	-	-	-	-	-
Proposed	-	-	-	-	-	-	-
SUNDAY							
Existing	-	-	-	-	-	-	-
Proposed	-	-	-	-	-	-	-

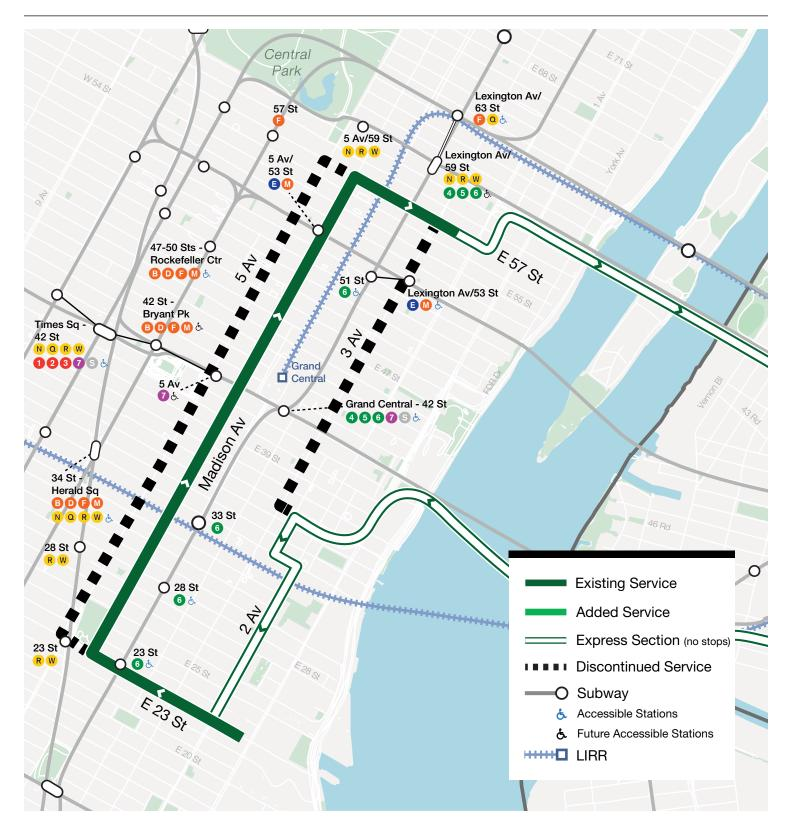
*Frequencies indicate how often the bus arrives on average in the peak direction in minutes.

no change added service reduced service

QN64 Elmont – Midtown via Madison Avenue



QN64 Elmont – Midtown via Madison Avenue



QM64 Elmont – Midtown

EASTBOUND to Elmont

On	Street/At Street	Proposal Note
1	E23St/1Av	Кеер
2	E 23 St/Lexington Av	Кеер
3	Madison Av/E 25 St	Кеер
4	Madison Av/E 29 St	Кеер
5	Madison Av/E33St	Кеер
6	Madison Av/E 40 St	Кеер
7	Madison Av/E 49 St	Кеер
8	Madison Av/E 54 St	Кеер
9	E57St/3Av	Кеер
10	Queens Blvd/Union Tpke	Кеер
11	Queens Blvd/83 Av	Added at existing bus stop
12	Liberty Av/Remington St	Кеер
	Liberty Av/Sutphin Blvd	Removed to improve speed & reliability
	Liberty Av/Union Hall St	Removed to improve speed & reliability
13	Liberty Av/168 Pl	Кеер
14	Liberty Av/177 St	Кеер
15	Liberty Av/Arcade Av	Кеер
16	Liberty Av/Hilburn Av	Кеер
17	Farmers Blvd/113 Av	Кеер
18	Linden Blvd/Farmers Blvd	Кеер
19	Linden Blvd/197 St	Кеер
20	Linden Blvd/Francis Lewis Blvd	Кеер
21	Linden Blvd/222 St	Кеер
22	Linden Blvd/228 St	Кеер
23	Linden Blvd/235 St	Кеер
24	Elmont Rd/Dutch Broadway	Added at existing bus stop

WESTBOUND to Midtown

1	Elmont Rd/Dutch Broadway	Added at existing bus stop
2	Linden Blvd/234 St	Newstoplocation
	235 St/Linden Blvd	Removed due to new routing
3	Linden Blvd/228 St	Кеер
4	Linden Blvd/222 St	Кеер
5	Linden Blvd/Francis Lewis Blvd	Кеер
6	Linden Blvd/197 St	Кеер
7	Farmers Blvd/Linden Blvd	Кеер
8	Farmers Blvd/113 Rd	Кеер
9	Brinkerhoff Av/189 St	Кеер

EASTBOUND to Elmont

On	Street/At Street	Proposal Note
10	Liberty Av/184 St	Кеер
11	Liberty Av/177 St	Кеер
12	Liberty Av/Merrick Blvd	Кеер
13	Liberty Av/Remington St	Кеер
14	Queens Blvd/Hoover Av	Кеер
15	Queens Blvd/78 Av	Кеер
16	E23St/2Av	Added at existing bus stop
17	E 23 St/Lexington Av	Added at existing bus stop
18	Madison Av/E 25 St	Added at existing bus stop
19	Madison Av/E 29 St	Added at existing bus stop
20	Madison Av/E33 St	Added at existing bus stop
21	Madison Av/E40 St	Added at existing bus stop
22	Madison Av/E49St	Added at existing bus stop
23	Madison Av/E54St	Added at existing bus stop
24	E57St/3Av	Added at existing bus stop
	E37St/3Av	Removed due to new routing
	3Av/E42St	Removed due to new routing
	3Av/E47St	Removed due to new routing
	3Av/E55St	Removed due to new routing
	E 57 St/Lexington Av	Removed due to new routing
	E 57 St/Park Av	Removed due to new routing
	5 Av/W 56 St	Removed due to new routing
	5 Av/W 52 St	Removed due to new routing
	5 Av/W 45 St	Removed due to new routing
	5 Av/W 37 St	Removed due to new routing
	5 Av/32 St	Removed due to new routing
	5 Av/W 26 St	Removed due to new routing
	E23St/Broadway	Removed due to new routing
	E23St/Lexington Av	Removed due to new routing
	E23St/3Av	Removed due to new routing
	1Av/23St	Removed due to new routing

QN65 Laurelton – Downtown via Rochdale

PROPOSED ROUTE SUMMARY

The new QM65 will connect Laurelton to Downtown Manhattan via Rochdale and South Jamaica.

What's changed since the Proposed Final Plan?

Minor stop balancing

EXISTING ROUTES

N/A

AVERAGE STOP SPACING Existing: N/A Proposed: 1,896 ft

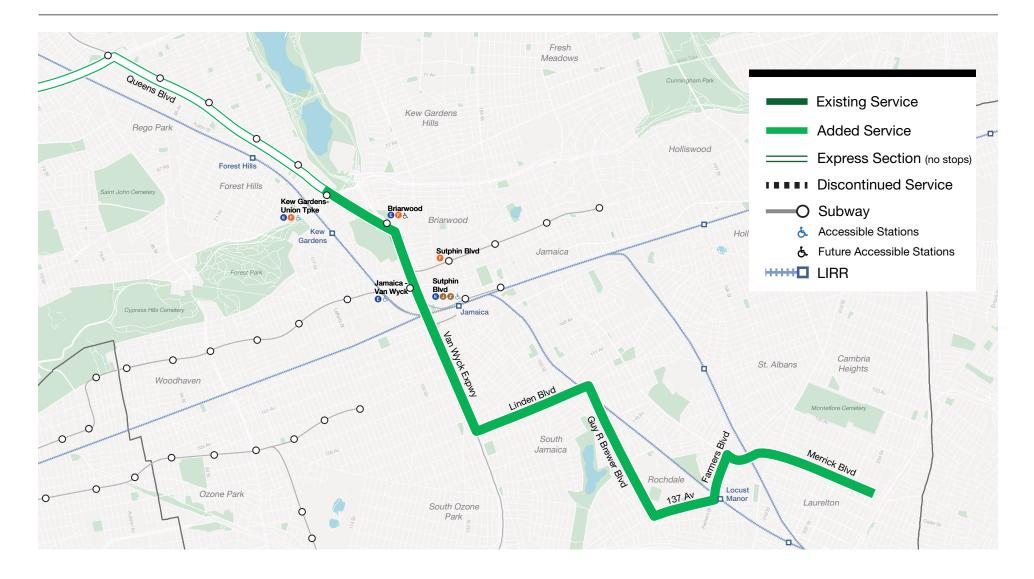
PROPOSED FREQUENCIES* AND HOURS OF OPERATION

	Service Span		AM Peak	Midday	PM Peak	Evening	Late Evening
WEEKDAY			6 am - 9 am	9 am - 3 pm	3 pm - 7 pm	7 pm - 9 pm	9 pm - 12 pm
Existing	-	-	-	-	-	-	-
Proposed	WB: 5:40 AM - 8:40 AM	EB: 4:00 PM - 6:30 PM	30	-	26	-	-
SATURDAY							
Existing	-	-	-	-	-	-	-
Proposed	-	-	-	-	-	-	-
SUNDAY							
Existing	-	-	-	-	-	-	-
Proposed	-	-	-	-	-	-	-

*Frequencies indicate how often the bus arrives on average in the peak direction in minutes.

no change added service reduced service

QN65 Laurelton – Downtown via Rochdale



QN65 Laurelton – Downtown via Rochdale



QM65 Laurelton – Downtown

EASTBOUND to Laurelton

On	Street/At Street	Proposal Note
1	Pearl St/Peck Slip	Added at existing bus stop
2	Water St/Maiden Ln	Added at existing bus stop
3	Water St/Gouverneur Ln	Added at existing bus stop
4	Water St/Broad St	Added at existing bus stop
5	State St/Battery Pl	Added at existing bus stop
6	Trinity PI/Morris St	Added at existing bus stop
7	Trinity PI/Thames St	Added at existing bus stop
8	Church St/Fulton St	Added at existing bus stop
9	Park Row/Beekman St	Added at existing bus stop
10	Frankfort St/Pearl St	Added at existing bus stop
11	E34St/1Av	Added at existing bus stop
12	Queens Blvd/Union Tpke	Added at existing bus stop
13	Queens Blvd/83 Av	Added at existing bus stop
14	Queens Blvd/Main St	Added at existing bus stop
15	Linden Blvd/142 St	Added at existing bus stop
16	Linden Blvd/Sutphin Blvd	Added at existing bus stop
17	Guy R Brewer Blvd/Foch Blvd	Added at existing bus stop
18	Guy R Brewer Blvd/132 Av	Added at existing bus stop
19	Farmers Blvd/Westgate St	Added at existing bus stop
20	Farmers Blvd/Bennett Ct	Added at existing bus stop
21	Merrick Blvd/Springfield Blvd	Added at existing bus stop
22	Merrick Blvd/224 St	Added at existing bus stop
23	Merrick Blvd/233 St	Added at existing bus stop

WESTBOUND to Downtown

1	Merrick Blvd/233 St	Added at existing bus stop
2	Merrick Blvd/224 St	Added at existing bus stop
3	Merrick Blvd/Ridgedale Av	Added at existing bus stop
4	Farmers Blvd/131 Av	Added at existing bus stop
5	Farmers Blvd/Garrett St	Added at existing bus stop
6	Guy R Brewer Blvd/137 Av	Added at existing bus stop
7	Guy R Brewer Blvd/130 Av	Added at existing bus stop
8	Guy R Brewer Blvd/Foch Blvd	Added at existing bus stop
9	Linden Blvd/Sutphin Blvd	Added at existing bus stop
10	Linden Blvd/142 St	Added at existing bus stop
11	Queens Blvd/Main St	Added at existing bus stop
12	Queens Blvd/Hoover Av	Added at existing bus stop
13	Queens Blvd/78 Av	Added at existing bus stop

WESTBOUND to Downtown

On	Street/At Street	Proposal Note
14	E34St/1Av	Added at existing bus stop
15	Pearl St/Peck Slip	Added at existing bus stop
16	Water St/Maiden Ln	Added at existing bus stop
17	Water St/Gouverneur Ln	Added at existing bus stop
18	Water St/Broad St	Added at existing bus stop
19	State St/Battery Pl	Added at existing bus stop
20	Trinity PI/Morris St	Added at existing bus stop
21	Trinity PI/Thames St	Added at existing bus stop
22	Church St/Fulton St	Added at existing bus stop
23	Park Row/Beekman St	Added at existing bus stop
24	FrankfortSt/PearlSt	Added at existing bus stop

QM68 Floral Park – Midtown via Madison Avenue

PROPOSED ROUTE SUMMARY

The X68 will be renamed the QM68. All Midtown-bound QM68 trips will make stops on 23 St, Madison Av, and 57 St. Service on 34 St, 42 St, 3 Av, and 5 Av will be discontinued. The Queens-bound QM68 routing in Manhattan will not change. AM peak frequencies will decrease slightly and service spans will change due to low ridership.

What's changed since the Proposed Final Plan?

Minor stop balancing

EXISTING ROUTES

X68

AVERAGE STOP SPACING

Existing: 2,374 ft Proposed: 2,200 ft

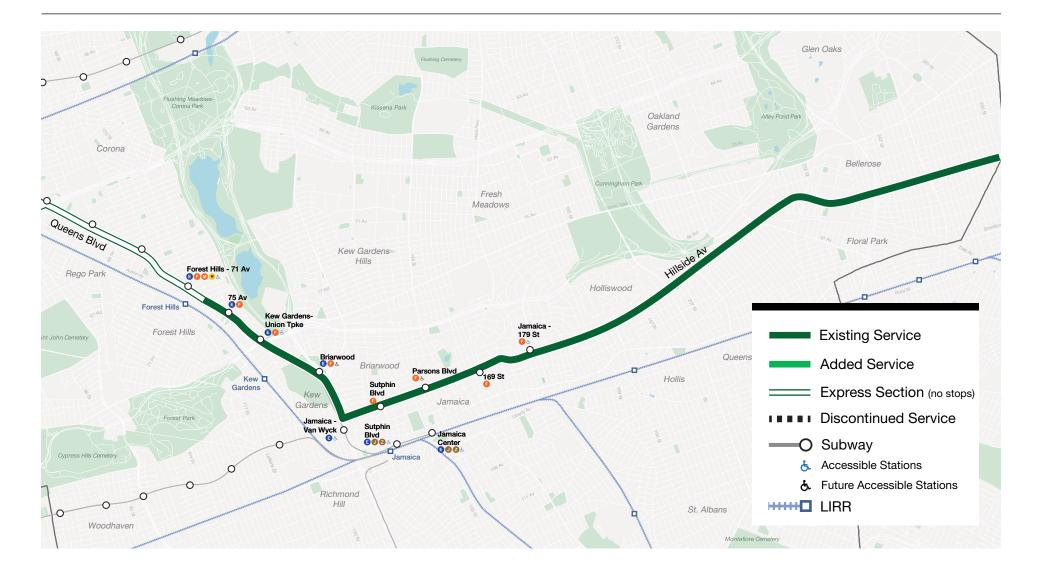
PROPOSED FREQUENCIES* AND HOURS OF OPERATION

	Service Span		AM Peak	Midday	PM Peak	Evening	Late Evening
WEEKDAY			6 am - 9 am	9 am - 3 pm	3 pm - 7 pm	7 pm - 9 pm	9 pm - 12 pm
Existing	WB: 6:02 AM - 9:00 AM	EB: 4:05 PM - 7:30 PM	16	-	23	30	-
Proposed	WB: 6:00 AM - 9:00 AM	EB: 4:05 PM - 7:30 PM	18	-	23	30	-
SATURDAY	SATURDAY						
Existing	-	-	-	-	-	-	-
Proposed	-	-	-	-	-	-	
SUNDAY							
Existing	-	-	-	-	-	-	-
Proposed	-	-	-	-	-	-	-

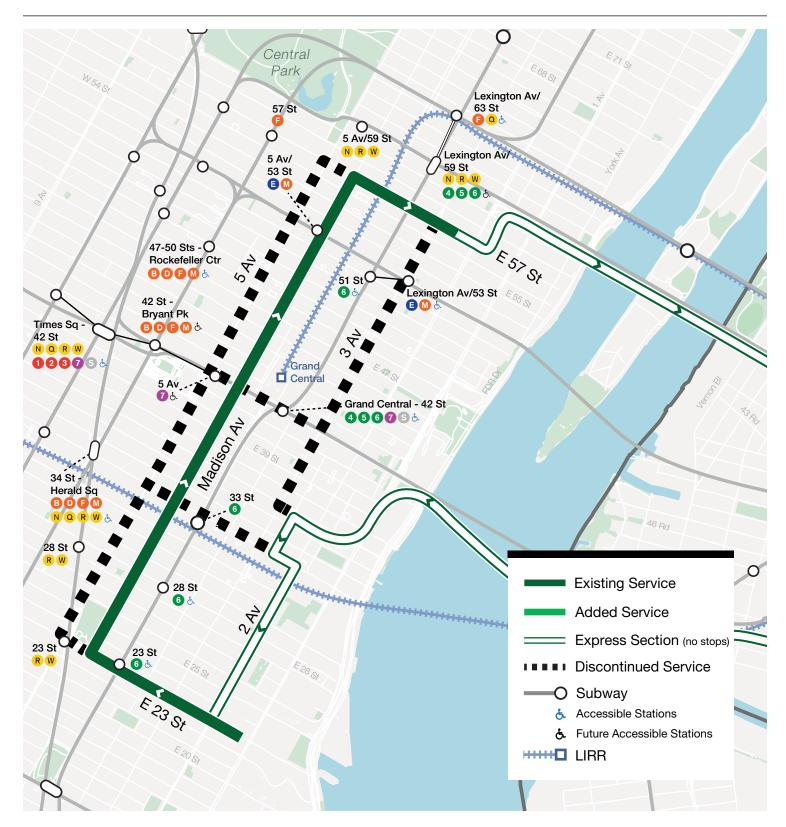
*Frequencies indicate how often the bus arrives on average in the peak direction in minutes.

no change added service reduced service

QN68 Floral Park – Midtown via Madison Avenue



QN68 Floral Park – Midtown via Madison Avenue



QM68 Floral Park – Midtown

EASTBOUND to Floral Park


On	Street/At Street	Proposal Note	
1	E23St/1Av	Кеер	
2	E 23 St/Lexington Av	Кеер	
3	Madison Av/E 25 St	Кеер	
4	Madison Av/E 29 St	Кеер	
5	Madison Av/E33St	Кеер	
6	Madison Av/E 40 St	Кеер	
7	Madison Av/E49St	Кеер	
8	Madison Av/E54St	Кеер	
9	E57St/3Av	Кеер	
10	Queens Blvd/Union Tpke	Кеер	
11	Queens Blvd/Main St	Кеер	
12	Hillside Av/165 St	Кеер	
13	Hillside Av/180 St	Кеер	
14	Hillside Av/187 St	Кеер	
	Hillside Av/199 St	Removed to improve speed & reliability	
15	Hillside Av/Francis Lewis Blvd	Кеер	
16	Hillside Av/210 St	Кеер	
17	Hillside Av/215 Pl	Кеер	
18	Hillside Av/Springfield Blvd	Кеер	
19	Hillside Av/Winchester Blvd	Кеер	
20	Hillside Av/Commonwealth Blvd	Кеер	
21	Hillside Av/Little Neck Pkwy	Кеер	
	Hillside Av/256 St	Removed to improve speed & reliability	
22	Hillside Av/261St	Added at existing bus stop	
23	Hillside Av/267 St	Кеер	

WESTBOUND to Midtown

1	Hillside Av/267 St	Кеер
2	Hillside Av/261St	Added at existing bus stop
	Hillside Av/258 St	Removed to improve speed & reliability
3	Hillside Av/Little Neck Pkwy	Кеер
4	Hillside Av/Commonwealth Blvd	Кеер
5	Hillside Av/Winchester Blvd	Кеер
6	Hillside Av/Springfield Blvd	Кеер
7	Hillside Av/215 Pl	Кеер
8	Hillside Av/211St	Кеер
9	Hillside Av/205 St	Кеер
10	Hillside Av/198 St	Кеер

WESTBOUND to Midtown

On Street/At Street		Proposal Note	
	Hillside Av/187 St	Removed to improve speed & reliability	
11	Hillside Av/Chelsea St	Newstoplocation	
12	Hillside Av/Midland Pkwy	Кеер	
13	Hillside Av/172 St	Кеер	
14	Hillside Av/166 St	Кеер	
15	Queens Blvd/Main St	Кеер	
16	Queens Blvd/Hoover Av	Кеер	
17	Queens Blvd/78 Av	Кеер	
	E37St/3Av	Removed due to new routing	
	3Av/E42St	Removed due to new routing	
	3Av/E47St	Removed due to new routing	
	3Av/E55St	Removed due to new routing	
	E57St/3Av	Removed due to new routing	
	E 57 St/Lexington Av	Removed due to new routing	
	E 57 St/Park Av	Removed due to new routing	
	5 Av/W 56 St	Removed due to new routing	
	5 Av/W 52 St	Removed due to new routing	
	5 Av/W 50 St	Removed due to new routing	
	5 Av/W 44 St	Removed due to new routing	
	5 Av/W 45 St	Removed due to new routing	
	5 Av/W 37 St	Removed due to new routing	
	5 Av/32 St	Removed due to new routing	
	5 Av/W 42 St	Removed due to new routing	
	5 Av/W 33 St	Removed due to new routing	
	5 Av/W 26 St	Removed due to new routing	
	E23St/Broadway	Removed due to new routing	
	E23St/Lexington Av	Removed due to new routing	
	1Av/23St	Removed due to new routing	
18	E23St/2Av	Кеер	
19	E 23 St/Lexington Av	Кеер	
20	Madison Av/E 25 St	Кеер	
21	Madison Av/E 29 St	Кеер	
22	Madison Av/E33St	Кеер	
23	Madison Av/E 40 St	Кеер	
24	Madison Av/E 49 St	Keep	
25	Madison Av/E 54 St	Кеер	
26	E57St/3Av	Added at existing bus stop	



Route (PFP)	Comment Themes	Addressed?	What was changed
Q1	Requests for revised stops	Yes	Revised stops to improve access, speed, and reliability
Q2	Requests for increased frequency	No	Not possible due to resource constraints
Q3	Requests for revised stops	No	Proposed stops maintain access while improving speed and reliability
Q4	Requests for revised stops and routing	Yes	Stops revised; routing revised approaching Jamaica
Q5	Requests for revised stops	Yes	Stopsrevised
Q6	Requests for increased frequency and articulated buses	Partially	Frequency returned to existing, articulated buses to be evaluated with fleet needs
Q7	Positive feedback on extension to Jamaica Av, some stop concerns	Yes	Extension maintained in Addendum; stop revisions
Q8	Concerns over loss of direct service to Gateway Center	Partially	Brooklyn changes to the Q8 will be part of the Brooklyn Bus Network Redesign
Q9	Concerns from South Ozone Park residents about replacement of Q10 service	Yes	Q9 maintains existing routing
Q10	Concerns over replacement of Local branch service with Q7, Q9, and Q37	Yes	Local branch restored as Q10 Rush
Q11	Excitement over new connections across Cross Bay Blvd with combined Q11/Q21	Yes	Combined Q11/Q21 moving forward in Addendum
Q12	Requests for revised stops and concerns over service replacement on Sanford Av	Partially	Stops revised
Q13	Requests for revised stops	Yes	Stops revised
Q14	Concerns over direct southern M train connection provided on today's Q38	Yes	Q14 now connects to Forest Av M train
Q15	Concerns over replacement of Beechhurst service with Q62	Yes	Q15 service to Beechhurst via 150 St restored
Q16	Concerns over loss of service on Francis Lewis Blvd	No	Alternative service will be provided by the new Q61 and existing Q76
Q17	Requests for revised stops	Yes	Stops revised
Q18	Concerns over replacement of service on 69 St	Yes	69 St service maintained, B57 extension to be explored in Brooklyn Bus Network Redesign
Q19	Interest in increased frequency	No	Existing service levels maintained
Q20	Concerns over replacement of service to 20 Av in College Point	Yes	Q20 service to 20 Av restored
Q22	Concerns over replacement with Q35 west of B 116 St; interest in Bayswater service	Partially	Two peak Q22 trips to Bayswater added

Route (PFP)	Comment Themes	Addressed?	What was changed
Q23	Requests for revised routing in Forest Hills and retained service north of Roosevelt Av	Yes	Q23 now uses Yellowstone Blvd and 108 St/ Ditmars Blvd to its existing terminal
Q24	Concerns over revised turnaround in Jamaica	Partially	Major destinations on today's Q24 will continue to be served but on new streets
Q25	Requests for revised stops, concern over consolidation with Q34	Partially	Stops revised; Q34 service north of Northern Blvd replaced with Q61
Q26	Concerns over replacement of Q65 service in College Point	Partially	Improved Flushing transfer to Q65
Q27	Requests for revised stops, frequency, and routing	Partially	Stops revised
Q28	Requests for revised stops	Yes	Stops revised
Q29	Interest in alternative routings and extensions	No	Q29 retains existing routing
Q30	Concerns over replacement of Little Neck service with Q75	Yes	Q30 retains existing routing and weekend/ overnight service
Q31	Concerns over loss of service on Bell Blvd	Yes	Q31 now runs the length of Bell Blvd from 23 Av to 48 Av
Q32	Concerns over stop consolidations in Manhattan	Yes	Revised stops to improve access
Q33	Some concerns over proposed stops, realignment through Jackson Heights	Yes	Q33 will continue to run on 83 St, revised stops to improve access
Q35	Realignment in Rockaways generally well- received, request for revised layover	Yes	PFP advanced with revised turnaround and layover
Q36	Requests for weekend service	Yes	Q36 now has weekend service
Q37	Concerns from South Ozone Park residents about replacement of Q10 service	Yes	Q37 retains existing southern terminal in South Ozone Park
Q38	Positive response to existing routing along Juniper Valley Rd	Yes	Q38 retains existing routing on Juniper Valley Rd
Q39	Stop concerns around LaGuardia Community College	Yes	Revised stops to improve access
Q40	Requests for revised stops and increased frequency	No	Stops and frequency remain as proposed in PFP
Q41	Concerns over stop consolidations, realignment in South Richmond Hill	Partially	Revised stops
Q42	Requests for revised stops and schedules	Partially	Q83 now serves local stops along Liberty Av
Q43	Requests for extension to Long Island Jewish Medical Center	No	Extension not feasible to resource constraints
Q44	Continued interest in extension to Fordham Plaza or Bronx High School of Science	No	Not possible due to resource constraints and congestion on Whitestone Bridge

Route (PFP)	Comment Themes	Addressed?	What was changed
Q45	Approval of Union Tpke changes, requests for revised stops	Partially	Maintained PFP routing and stops
Q46	Requests for revised stops	Yes	Stopsrevised
Q47	Positive response to Jackson Heights routing change	Yes	Maintained PFP routing
Q48	Requests for revised stops	Yes	Stopsrevised
Q49	Concerns over stop consolidations, particularly those at 35 Av/84 St	Yes	New stops proposed at 35 Av/83 St to improve access, among other revisions
Q50	Concerns over reliability with extension to LGA and stops along Ditmars Blvd	Yes	Q50 retains existing Flushing terminal; Q23 Ditmars Blvd local service retained
Q51	Request for extension to Gateway Center	No	To be reevaluated if resources become available
Q52	Interest in eastward extension into Edgemere and Far Rockaway	Partially	Extended Q52 to Beach 51 St in Edgemere
Q53	Requests for increased frequency, revised stops	No	Limited ability to change SBS routes due to resource constraints
Q54	Requests for revised stops	Yes	Revised stops to improve access, speed, and reliability
Q55	Interest in extension to Jamaica	No	Jamaica extension not possible due to resource constraints
Q56	Requests for revised stops	Yes	Revised stops to improve access, speed, and reliability
Q58	Concerns over reduction in frequency on Corona Av segment	Yes	Moved some trips back from Q98
Q59	Concerns about stops and revised routing in Williamsburg	Yes	Revised stops; Brooklyn changes will be part of Brooklyn Bus Network Redesign
Q60	Interest in revised stop locations	Partially	Stops under review with NYC DOT's Queens Blvd Capital Project
Q61	Requests for weekend service on Willets Pt Blvd	Yes	Combination with PFP Q62 adds weekend service to part of Willets Pt Blvd
Q62	Concerns over trip times between Beechhurst and Flushing	Yes	Q62 withdrawn, Q61 now connects Beechhurst to Flushing
Q63	Concerns over loss of frequency on 35 Av, support for proposal	Yes	Added Q102 service along 34 Av, PFP advanced with swaped route numbers
Q64	Requests for revised stops, extensions	Partially	Added new Q74 with connections to Horace Harding Expwy and QCC
Q65	Concerns over replacement of service in College Point	Partially	Improved Flushing transfer to Q25
Q66	Support for proposal	Yes	PFP advanced with swaped route numbers

Route (PFP)	Comment Themes	Addressed?	What was changed
Q67	Requests for revised stops, increased frequency	Yes	Stops revised to improve access; PFP frequency increase maintained
Q68	Interest in revised stops and schedules	N/A	Follow Brooklyn Bus Network Redesign for updates on B24-related proposals
Q69	Concerns over replacement of Q100 service	Yes	Q100 restored
Q70	Interest in revised stop locations at LGA Airport	No	Q70 LGA improvements are ongoing in collaboration with the Port Authority
Q72	Interest in revised stops and increased frequency	Partially	Revised stops to improve access
Q75	Interest in a different Queens Blvd subway connection	Yes	New Q74 will connect Forest Hills subway/ LIRR to Queens College and QCC
Q76	Requests for revised routing in Whitestone	Yes	Service along Cross Island Pkwy maintained
Q77	Requests for revised stops and revised Springfield Blvd services	Partially	PFP extension maintained; some stop revisions
Q82	Concerns over connections to Queens Village LIRR	Partially	Queens Village LIRR will be served by the Q110
Q83	Requests to retain stops along Liberty Av	Yes	Q83 now serves local stops along Liberty Av
Q84	Requests for revised stops	Yes	Stops revised
Q85	Requests for revised stops in Rochdale	Yes	Stopsrevised
Q86	Requests for revised extension into Rosedale	Yes	New Rosedale routing proposed via Brookville Blvd and 149 Av
Q87	Some requests for revised routings	No	Q87 proposal improves Merrick Blvd service
Q88	Requests for revised stops and schedules, approval of retained existing routing	Partially	Stops revised; existing routing largely maintained
Q98	Excitement over faster connection between Ridgewood and Flushing	Yes	PFP maintained
Q101	Concerns over loss of service to Manhattan	Partially	Improved transfers to ADA subway stations in Long Island City
Q103	Interest in extension to Manhattan via Queens-Midtown Tunnel	No	Not possible due to resource constraints
Q104	Concerns over combination with Q102	Yes	Q102 restored with more direct routing to Queens Plaza
Q105	Concerns over replacement of Q100 service to Rikers Island	Yes	Q100 restored. Service on 31 St provided by N/W trains
Q110	Concerns over use of LIRR station for turnaround and layover	Yes	Q110 now uses existing MTA turnaround and layover in Queens

Route (PFP)	Comment Themes	Addressed?	What was changed
Q111	Requests for revised stops	No	Stops remain as proposed
Q112	Concerns over certain stop consolidations	Yes	Revised stops to improve access, speed, and reliability
Q114	Concerns over combination with Q113	Yes	Q113 restored with some stop changes
Q115	Most in favor of additional service on Guy R Brewer Blvd	Yes	PFP maintained
B57	Positive feedback on extension to Jackson Heights	No	Extension to Queens to be pursued with Brooklyn Bus Network Redesign
B62	Enthusiasm about extension, concerns over reroute in Greenpoint	Yes	Extension maintained; Brooklyn changes part of Brooklyn Bus Network Redesign
QM1	Requests for revised stops	No	Proposed stops maintain access while improving speed and reliability
QM2	Requests for revised stops and routing	Yes	Reverted to existing routing in Manhattan
QM4	Requests for revised stops, schedules, and routing	No	Revised some stops
QM5	Requests for revised stops, schedules, and routing	No	Revised some stops
QM6	Requests for revised stops	No	PFP maintained
QM7	Requests for revised stops	No	Revised some stops
QM8	Requests for revised routings and schedules	No	Revised some stops
QM10	Positive response to existing routing	Yes	Retained existing routing
QM11	Interest in revised eastbound routing in Queens and increased frequency	Partially	Revised eastbound routing in Queens
QM12	Concerns over routing change in Parkside	Partially	Restored service along Metropolitan Av
QM15	Requests for increased frequency and service spans, weekend Rockaways service	No	Maintained PFP schedules
QM16	Requests for revised schedules	No	Maintained PFP schedules
QM17	Requests for existing routing in Arverne, weekend service	Partially	Restored existing routing and maintained PFP schedules
QM18	Support for proposal	Yes	PFP maintained
QM20	Requests for revised stops	Partially	Some stops revised

Appendix A

Route (PFP)	Comment Themes	Addressed?	What was changed
QM21	Request for additional stops on Queens Blvd	No	No Queens Blvd stops added
QM24	Requests for revised stops	No	Existing stops largely maintained
QM25	Requests for revised stops, schedules, and routing	No	Removed one Queens-bound stop
QM31	Request for additional stops on Queens Blvd	No	No Queens Blvd stops added
QM32	Requests for revised stops, schedules, and routing	No	PFP maintained
QM34	Requests for revised stops and schedules	No	Removed one Queens-bound stop
QM35	Requests for revised stops, schedules, and routing	No	Some stops revised
QM36	Requests for revised stops on Union Tpke	No	PFP maintained
QM40	Approval of PFP changes, requests for revised schedules	Partially	Maintained PFP
QM42	Concerns over routing change in Parkside	Partially	Restored service along Metropolitan Av
QM44	Requests for revised stops and schedules	No	Maintained PFP schedules and stops
QM63	Concerns over routing change in Rosedale	Yes	Retained routing on Francis Lewis Blvd with minor change
QM64	Requests for revised stops and schedules	No	Maintained PFP schedules, added one eastbound stop
QM65	Support for proposal	Yes	Maintained PFP
QM68	Requests for existing Manhattan routing	No	Maintained PFP due to operational advantages

Route	New Draft Plan v. Existing Proposed Final Plan v. Existing		Proposed Final Plan Addendum v. Existing
Q1	Combined with Q6	Extended west to Sutphin Blvd/ Jamaica Av	Extended west to Sutphin Blvd/ Jamaica Av
Q2	Rush route with existing routing	Rush route with existing routing	Rush route with existing routing
Q3	No routing changes	No routing changes	No routing changes
Q4	Extended into Nassau County	Rush route with existing routing	Rush route with existing routing
Q5	Rush route extended into Rosedale, no longer serving Green Acres Mall	Limited route serving Merrick Blvd between Laurelton and Jamaica	Limited route serving Merrick Blvd between Laurelton and Jamaica
Q6	Number retired, combined with Q1	No routing changes	No routing changes
Q7	Extended on both ends to Nassau County and Jamaica Av	Shortened to JFK Travel Plaza, extended to Jamaica Av	Shortened to JFK Travel Plaza, extended to Jamaica Av
Q8	Shortened and rerouted to New Lots Av 3 train	Shortened and rerouted to New Lots Av 3 train	No routing changes, Brooklyn changes to be explored in BkBNR
Q9	Extended south along 130 St	Extended south along 130 St	No routing changes
Q10	Limited branch combined with Q64, local branch discontinued	Local branch discontinued and replaced with Q7, Q9, and Q37	Rush route along existing local branch routing
Q11	Shortened and rerouted to Rockaway Blvd A train	Combined with Q21	Combined with Q21
Q12	Rerouted to Northern Blvd from Sanford Av	Rerouted to Northern Blvd from Sanford Av	Rerouted to Northern Blvd from Sanford Av
Q13	Rerouted to Sanford Av from Northern Blvd	Rerouted to Sanford Av from Northern Blvd	Rerouted to Sanford Av from Northern Blvd
Q14	Took northern half of Q38 and northern section of Q23	Took northern half of Q38 and northern section of Q23	Took northern half of Q38 and northern section of Q23 to Astoria Blvd
Q15	Number retired, sections picked up by Q19 and Q20	Shortened in Whitestone	Uses existing Q15A routing with minor reroute in Whitestone
Q16	Shortened to the east and extended to the west	Kept existing Utopia Pkwy routing only	Kept existing Utopia Pkwy routing only
Q17	Extended to College Point and shortened to Fresh Meadows	No routing changes	No routing changes
Q18	Straightened along 65 Pl, southern turnaround adjusted	Straightened along 65 Pl, southern turnaround adjusted	Southern turnaround adjusted, B57 changes to be explored in BkBNR
Q19	Combined with Q15A	No routing changes	No routing changes
Q20	Rerouted from College Point to Beechhurst, shortened to Briarwood	Kept Q20B routing on 14 Av, rerouted through Linden Hill in Flushing	Kept Q20A routing on 20 Av, Q76 serves 14 Av
Q21	Extended to Roosevelt Av and rerouted in Howard Beach	Discontinued, combined with Q11	Discontinued, combined with Q11

Route	New Draft Plan v. Existing Proposed Final Plan v. Existing		Proposed Final Plan Addendum v. Existing	
Q22	Extended to Meadowmere, shortened to Rockaway Park	Extended to Far Rockaway LIRR, shortened to Rockaway Park	Extended to Far Rockaway LIRR/Bayswater, shortened to Rockaway Park	
Q23	Rerouted in Corona and extended along Union Tpke to 188 St	Shortened to Roosevelt Av	Rerouted in Corona and Forest Hills	
Q24	Rerouted in Jamaica and shortened to Broadway Junction	Rerouted in Jamaica and shortened to Broadway Junction	Rerouted in Jamaica, Brooklyn changes to be part of BkBNR	
Q25	Shortened from College Point and extended along Merrick Blvd	No routing changes	No routing changes	
Q26	Rush route extended south on Springfield Blvd to Cambria Heights	Extended to College Point along existing Q65 routing	Extended to College Point along existing Q65 routing	
Q27	Extended to College Point and shortened to Oakland Gardens	Rush route with new approach to Flushing	Rush route with new approach to Flushing	
Q28	Rush route with existing routing	Rush route with existing routing	Rush route with existing routing	
Q29	Number retired, replaced with Q21 and Q80	No routing changes	No routing changes	
Q30	Number retired, replaced with Q31 and Q75	Rush route shortened to QCC	Rush route restored Little Neck branch with minor reroute near Jamaica	
Q31	Extended to College Point and rerouted onto Utopia Pkwy	Rerouted north onto Utopia Pkwy instead of Bell Blvd	Rerouted to serve more of Bell Blvd	
Q32	No routing changes	Minor reroute approaching Queensboro Bridge	Minor reroute approaching Queensboro Bridge	
Q33	No routing changes	Rerouted to LGA Terminal A and from 83 St to 81 St	Rerouted to LGA Terminal A	
Q34	Route number retired, replaced with Q20 and Q61	Route number retired, replaced with Q20 and Q61	Route number retired, replaced with Q61 in Linden Hill	
Q35	Extended to ferry, rerouted from Newport Av to Rockaway Beach Blvd	Extended to ferry, rerouted from Newport Av to Rockaway Beach Blvd	Extended to ferry, rerouted from Newport Av to Rockaway Beach Blvd	
Q36	Number retired, replaced with Q45, Q57, and Q82	Rush route with reroute from 212 PI/St to Springfield Blvd	Rush route with reroute from 212 PI/St to Springfield Blvd	
Q37	Rerouted in South Ozone Park	Rerouted in South Ozone Park and extended to JFK Airport Rerouted in South Ozo		
Q38	Split into Q14 and Q38, rerouted through Middle Village	Split into Q14 and Q38 Split into Q14 and Q38		
Q39	Extended on Vernon Blvd, rerouted and shortened in Maspeth	Rerouted northern turnaround Rerouted northern turnarou		
Q40	Rush route with minor reroute on 143 St	Rush route with existing routing	Rush route with existing routing	

Route	New Draft Plan v. Existing	Proposed Final Plan v. Existing	Proposed Final Plan Addendum v. Existing
Q41	Number retired, partially replaced with Q109	Rerouted through South Richmond Hill and South Jamaica	Rerouted through South Richmond Hill and South Jamaica
Q42	Extended to Jamaica Hospital	No routing changes	No routing changes
Q43	Rush route extended to LIJ Hospital	Rush route with existing routing	Rush route with existing routing
Q44	Extended to Fordham Plaza	No routing changes	No routing changes
Q45	New Rush route connecting Little Neck to Jamaica via Hillside Av	New Limited route on Union Tpke from 188 St to Kew Gardens	New Limited route on Union Tpke from 188 St to Kew Gardens
Q46	Rush route with existing routing only serving LIJ Hospital	Rush route with existing routing only serving LIJ Hospital	Rush route with existing routing only serving LIJ Hospital
Q47	Rerouted in Jackson Heights and through Middle Village along 69 St	Rerouted through Woodside and Jackson Heights	Rerouted through Woodside and Jackson Heights
Q48	Number reassigned to new route along existing Q46 Glen Oaks routing	Number reassigned to new route along existing Q46 Glen Oaks routing	Number reassigned to new route along existing Q46 Glen Oaks routing
Q49	Extended east along Astoria Blvd	No routing changes	No routing changes
Q50	Extended to LGA Airport	Extended to LGA Airport	No routing changes
Q51	New route along Linden Blvd between Cambria Heights and Gateway Center	New route along Linden Blvd between Cambria Heights and Ozone Park	New route along Linden Blvd between Cambria Heights and Ozone Park
Q52	Extended to Jackson Heights	No routing changes	Extended to Edgemere
Q53	Shortened to Jackson Heights	No routing changes	No routing changes
Q54	No routing changes	No routing changes	No routing changes
Q55	Extended to Jamaica	Extended to 121 St J train	No routing changes
Q56	No routing changes	No routing changes	No routing changes
Q57	New route combining sections of the Q36, Q110, and Q112	N/A	N/A
Q58	Rerouted to Roosevelt Av and 111 St	No routing changes	No routing changes
Q59	Rerouted on eastern end, shortened on western end	Rerouted on eastern end, shortened on western end	No routing changes
Q60	No routing changes	Minor reroute approaching Queensboro Bridge	Minor reroute approaching Queensboro Bridge
Q61	New route on Willets Point Blvd between Fort Totten and Flushing	New route on Willets Point Blvd between Fort Totten and Flushing New route on Willets Point Blvd between Beechl and Flushing. Serves discor Q34 service in Linden Hill	
Q62	New route on Utopia Pkwy between Fort Totten and Flushing	New route from Beechhurst to Flushing via Whitestone and College Point	N/A

Route	New Draft Plan v. Existing Existing		Proposed Final Plan Addendum v. Existing	
Q63	New route along Broadway and 35 Av	New route along existing Q66 routing	New Rush route along Northern Blvd	
Q64	Route number retired, replaced with Q10	No routing changes	No routing changes	
Q65	Shortened to Flushing and extended along Liberty Av east of Jamaica	Shortened to Flushing	Shortened to Flushing	
Q66	Rerouted along Northern Blvd and extended to Hunters Point	Rush route rerouted along Northern Blvd	No routing changes	
Q67	Rerouted to Ridgewood along path of existing Q39	Shortened to Court Square	Shortened to Court Square	
Q68	New interborough route connecting Astoria to Williamsburg	New interborough route connecting Jackson Heights to Williamsburg	To be explored in Brooklyn Bus Network Redesign	
Q69	Rush route extended to Hunters Point via Vernon Blvd	Rush route with new southern turnaround	Rush route with new southern turnaround	
Q70	No routing changes	No routing changes	No routing changes	
Q72	Changed southern turnaround	No routing changes	No routing changes	
Q73	New route on 73 Av between Forest Hills and QCC	N/A	N/A	
Q74	N/A	N/A	New route between QCC and Forest Hills via Horace Harding Expwy	
Q75	New route connecting QCC to Jamaica	New Rush route between Little Neck and Briarwood	New Rush route between QCC and Jamaica	
Q76	Rerouted in Whitestone from Cross Island Pkwy to 20 Av	Rerouted in Whitestone from Cross Island Pkwy to 20 Av	Rerouted in College Point from 20 Av to 14 Av. Restored service on Cross Island Pkwy	
Q77	Rush route shortened to Springfield Blvd/Merrick Blvd	Rush route extended to Farmers Blvd/Rockaway Blvd	Rush route extended to Farmers Blvd/Rockaway Blvd	
Q78	New route connecting Bayside to Laurelton via Bell and Springfield Blvds	N/A	N/A	
Q80	New route combining sections of the Q29 and Q47	N/A	New route replacing existing Q10 Limited branch service	
Q82	New route combining sections of the Q36 and Q110	New route combining sections of the Q36 and Q110New route combining sections the Q36 and Q110		
Q83	Rush route with minor terminal change in Jamaica	Rush route with existing routing No routing changes		
Q84	Rush route with minor reroute in Jamaica	Rush route with minor reroute in Jamaica	Rush route with existing routing	

Route	New Draft Plan v. Existing Existing		Proposed Final Plan Addendum v. Existing
Q85	Rush route with existing routing to Green Acres only	Rush route with existing routing to Green Acres only	Rush route with existing routing to Rosedale only
Q86	New Rush route with existing Q5 Green Acres branch routing	New Rush route from Rosedale to Jamaica	New Rush route combining existing Q5 and Q85 Rosedale branches
Q87	N/A	New rush route on existing Q5 Green Acres branch	New Rush route replacing existing Q5 Green Acres branch
Q88	Rerouted to serve Horace Harding Expwy from Little Neck to Queens Blvd	No routing changes	Minor western turnaround change
Q89	N/A	N/A	New Rush route replacing existing Q85 Green Acres branch
Q90	N/A	N/A	New Limited route between Flushing and LGA Airport via Willets Point
Q98	New route connecting Flushing to Ridgewood via Horace Harding Expwy	New route connecting Flushing to Ridgewood via Horace Harding Expwy	New route connecting Flushing to Ridgewood via Horace Harding Expwy
Q100	Number retired, replaced with Q69 and Q105	Number retired, replaced with Q69 and Q105	Rush route rerouted from 20 to 21 Av in Astoria
Q101	Number retired, replaced with Q32, Q60, and Q68	Shortened to the north and rerouted from Manhattan to Hunters Point	Shortened to the north and rerouted from Manhattan to Hunters Point
Q102	Number retired, replaced with Q104 and Q105	Number retired, replaced with Q104 and Q105	Rerouted in Long Island City and shortened in Roosevelt Island
Q103	Number retired, replaced with Q39 and Q69	Rerouted to 21St and extended to Hunters Point	Rerouted to 21St and extended to Hunters Point
Q104	Extended to Roosevelt Island	Extended to Roosevelt Island	No routing changes
Q105	New route along 31 St between Rikers Island and Queensboro Plaza	New route along 31 St between Rikers Island and Court Square	N/A
Q109	New route combining sections of the Q7, Q41, and Q112	N/A	N/A
Q110	Number retired, replaced with Q57 and Q82	 Extended east to Floral Park LIRR and rerouted in Jamaica Extended east to Floral Park LIRR rerouted in Jamaica 	
Q111	Rush route with existing routing	Rush route with existing routing	Rush route with existing routing
Q112	Number retired, replaced with Q57 and Q109	7 Extended to Brooklyn via existing Q7 routing Q7 routing Q7 routing	
Q113	Number retired, replaced with Q114	Number retired, replaced with Q114	Minor reroute near Jamaica
Q114	Rush route with reroute away from Five Towns	Rush route with existing routing	Rush route with minor reroute near Jamaica

Route	New Draft Plan v. Existing	Proposed Final Plan v. Existing	Proposed Final Plan Addendum v. Existing
Q115	New route on Guy R Brewer Blvd between Jamaica and Farmers Blvd	New route on Guy R Brewer Blvd between Jamaica and Farmers Blvd	New route on Guy R Brewer Blvd between Jamaica and Farmers Blvd
B53	New route between Broadway Junction and Sunnyside via Williamsburg	New route between Broadway Junction and Sunnyside via Williamsburg	To be explored in Brooklyn Bus Network Redesign
B57	Extended to Jackson Heights and shortened to Downtown Brooklyn	Extended to Jackson Heights and shortened to Downtown Brooklyn	No routing changes, Brooklyn changes to be explored in BkBNR
B62	Extended to Astoria, rerouted through Brooklyn	Extended to Astoria, rerouted through Brooklyn	Extended to Astoria, Brooklyn changes to be explored in BkBNR
QM1	Express section rerouted to LIE, local sections remain as existing	No routing changes	No routing changes
QM2	Express section rerouted to LIE, local sections remain as existing	No routing changes	No routing changes
QM3	Routediscontinued	Routediscontinued	Routediscontinued
QM4	Express section rerouted to LIE, local sections remain as existing	No routing changes	No routing changes
QM5	Rerouted from Union Tpke to LIE in both directions	No routing changes	No routing changes
QM6	No routing changes, no local stops west of 188 St	No routing changes, no local stops west of 188 St	No routing changes, no local stops west of 188 St
QM7	No routing changes	No routing changes	No routing changes
QM8	Rerouted from Union Tpke to LIE in both directions	No routing changes	No routing changes
QM10	Route discontinued, combined with QM12	No routing changes	No routing changes
QM11	Streamlined in Queens	No routing changes	Queens-bound service rerouted through LeFrak City
QM12	Shortened and rerouted in Queens to serve existing QM10	Shortened to Yellowstone Blvd/ Juno St	Shortened to Metropolitan Av/71 Rd
QM15	Shortened in Queens to 157 Av/ Cross Bay Blvd	No routing changes	No routing changes
QM16	No routing changes	No routing changes	No routing changes
QM17	Rerouted in Rockaways	Rerouted through Arverne	No routing changes
QM18	No routing changes	No routing changes No routing changes	
QM20	Express section rerouted to LIE, local sections remain as existing	No routing changes No routing changes	
QM21	No routing changes	No routing changes	No routing changes
QM24	No routing changes	No routing changes No routing changes	
QM25	No routing changes	No routing changes	No routing changes

Route	New Draft Plan v. Existing	Proposed Final Plan v. Existing	Proposed Final Plan Addendum v. Existing	
QM31	Express section rerouted to LIE, local sections remain as existing	No routing changes	No routing changes	
QM32	Express section rerouted to LIE, local sections remain as existing	No routing changes	No routing changes	
QM34	No routing changes	No routing changes	No routing changes	
QM35	Rerouted from Union Tpke to LIE in both directions	No routing changes	No routing changes	
QM36	No routing changes, no local stops west of 188 St	No routing changes, no local stops west of 188 St	No routing changes, no local stops west of 188 St	
QM40	Route discontinued, combined with QM42	No routing changes	No routing changes	
QM42	Shortened and rerouted in Queens to serve existing QM40	Shortened to Yellowstone Blvd/ Juno St	Shortened to Metropolitan Av/71 Rd	
QM44	Express section rerouted to LIE, local sections remain as existing	No routing changes	No routing changes	
QM63	Relabeled from X63, rerouted in Manhattan	Relabeled from X63, rerouted in Rosedale and Manhattan	Relabeled from X63, rerouted in Rosedale and Manhattan	
QM64	Relabeled from X64, extended into Elmont, rerouted in Manhattan	o Relabeled from X64, extended into Elmont, rerouted in Manhattan Elmont, rerouted in Manhattan		
QM65	New route from Laurelton to Downtown Manhattan	New route from Laurelton to Downtown ManhattanNew route from Laurelton to Downtown Manhattan		
QM68	Relabeled from X68, rerouted in Manhattan	Relabeled from X68, rerouted in Manhattan Relabeled from X68, rerouted in Manhattan		

Route Conversion Chart

Existing	Suggested	Nete	Existing	Suggested	Nete
Route	Route(s)	Note	Route	Route(s)	Note
Q1	Q1		Q33	Q33,Q47	
Q2	Q2,Q1		Q34	Q25,Q61	Q34 route label
Q3	Q3			Q20,Q01	retired
Q4	Q4,Q5		Q35	Q35	
Q5	Q5, Q86, Q87		Q36	Q36, Q82, Q110	
Q6	Q6,Q7		Q37	Q37	
Q7	Q7, Q112		Q38	Q38,Q14	
Q8	Q8		Q39	Q39	
Q9	Q9, Q41, Q60		Q40	Q40	
Q10	Q10, Q80		Q41	Q41	
Q11	Q11		Q42	Q42	
Q12	Q12, Q13, Q65		Q43	Q43,Q1	
Q13	Q13,Q12		Q44	Q44	
Q15	Q15,Q61		Q46	Q46, Q48, Q45	
Q15A	Q15	Q15A label retired	Q47	Q47, Q33	
Q16	Q16, Q76, Q61		Q48	Q23, Q90	Q48 route label re- purposed
Q17	Q17		Q49	Q49	
Q18	Q18		Q50	Q50	
Q19	Q19		Q52	Q52	
Q20A	Q20	Q20 A/B labels retired	Q53	Q53	
		Q20 A/Blabels	Q54	Q54	
Q20B	Q20, Q76	retired	Q55	Q55	
001	011	Q21 route label	Q56	Q56	
Q21	Q11	retired	Q58	Q58, Q98	
Q22	Q22, Q35		Q59	Q59	
Q23	Q23, Q14		Q60	Q60	
Q24	Q24		Q64	Q64, Q74	
Q25	Q25		Q65	Q65, Q26	
Q26	Q26, Q65		Q66	Q66,Q63	
Q27	Q27, Q26, Q17, Q25		Q67	Q67	
Q28	Q28,Q12		Q69	Q69	
Q29	Q29		Q70	Q70	
Q29 Q30	Q30, Q75, Q74		Q72	Q72	
	Q31, Q16, Q28,		Q76	Q76, Q20	
Q31	Q76		Q77	Q77,Q1	
Q32	Q32		Q83	Q83	

Route Conversion Chart

Existing	Suggested	Note
Route	Route(s)	Note
Q84	Q84,Q5	
Q85	Q85, Q86, Q89, Q5	
Q88	Q88	
Q100	Q100	
Q101	Q101, Q32, Q60, B62	
Q102	Q102,Q18, Q103	
Q103	Q103	
Q104	Q104	
Q110	Q110, Q82	
Q111	Q111,Q115	
Q112	Q112	
Q113	Q113, Q115	
Q114	Q114, Q115	
B57	B57	
B62	B62,Q101	
QM1	QM1	
QM2	QM2	
QM3		QM3 label retired
QM4	QM4	
QM5	QM5	
QM6	QM6	
QM7	QM7	
QM8	QM8	
QM10	QM10	
QM11	QM11	
QM12	QM12	
QM15	QM15	
QM16	QM16	
QM17	QM17	
QM18	QM18	
QM20	QM20	
QM21	QM21	
QM24	QM24	
QM25	QM25	

Existing Route	Suggested Route(s)	Note
QM31	QM31	
QM32	QM32	
QM34	QM34	
QM35	QM35	
QM36	QM36	
QM40	QM40	
QM42	QM42	
QM44	QM44	
X63	QM63	
X64	QM64	
X68	QM68	



Proposed Final Plan Addendum | December 2024